



Mariners Weather Log

Vol. 44, No. 1

April 2000



Jack Tar

(Completed by Jeremiah Dodge of New York. Courtesy Independence Seaport Museum, Philadelphia, Pennsylvania.)

This seven foot tall wooden Carving is considered an accurate rendition of the typical American merchant seaman of about 1845. See related article on page 14.



Mariners Weather Log

Mariners Weather Log





U.S. Department of Commerce William M. Daley, Secretary

National Oceanic and Atmospheric Administration Dr. D. James Baker, Administrator

National Weather Service John J. Kelly, Jr., Assistant Administrator for Weather Services

> Editorial Supervisor Martin S. Baron

Editor Mary Ann Burke

The Secretary of Commerce has determined that the publication of this periodical is necessary in the transaction of the public business required by law of this department. Use of funds for printing this periodical has been approved by the director of the Office of Management and Budget through December 1999.

The Mariners Weather Log (ISSN: 0025-3367) is published by the National Weather Service, Office of Meteorology, Integrated Hydrometeorological Services Core, Silver Spring, Maryland, (301) 713-1677, Ext. 134. Funding is provided by the National Weather Service, and the National Environmental Satellite, Data, and Information Service Navy. Data is provided by the National Climatic Data Center.

Articles, photographs, and letters should be sent to:

Mr. Martin S. Baron, Editorial Supervisor Mariners Weather Log National Weather Service, NOAA 1325 East-West Highway, Room 14108 Silver Spring, MD 20910

Phone: (301) 713-1677 Ext. 134 Fax: (301) 713-1598 E-mail: martin.baron@noaa.gov

From the Editorial Supervisor

The Mariners Weather Log web site now contains six complete issues (including this one), beginning with the August 1998 issue. The web site receives the magazine several weeks before it is actually in print and contains color photographs. See web address below.

This issue contains a mail-in questionnaire. We would greatly appreciate your cooperation in filling this out and mailing it to us. The business reply form on the back of the questionnaire is postage free if mailed in the United States.

<u>Very Important</u>: Please keep us informed about changes to your mailing address. Voluntary Observing Ships may contact any United States Port Meteorological Officer (PMO) to update or change an address.

The La Niña phenomenon (cooler than normal water over the mid Pacific), present for the past two years, is reducing in strength. As it continues weakening, its enhancing effect on hurricane formation in the Atlantic Basin will diminish (La Niña is associated with weaker Atlantic area upper level winds [reduced wind shear], a condition favorable for tropical storm development). However, hurricane experts believe that current global atmospheric circulation patterns are still conducive to an above-average Atlantic hurricane season in 2000, and total activity is expected to exceed the long-term annual average of 5.7 Atlantic basin hurricanes. The renowned Colorado State hurricane forecast team is calling for eight named Atlantic hurricanes in 2000 (there were eight in 1999 and ten in 1998). Sustained wind must be at least 74 mph to qualify as a hurricane. On the other hand, El Niño years are associated with fewer than normal Atlantic tropical storms (because of greater wind shear aloft). For more information see http://tropical.atmos. colostate.edu/ and http://www.ncep.noaa.gov.

Martin S. Baron J

Some Important Webpage Addresses

NOAA

Notina National Weather Service AMVER Program VOS Program SEAS Program Mariners Weather Log

Marine Dissemination

http://www.noaa.gov http://www.nws.noaa.gov http://www.amver.com http://www.vos.noaa.gov http://seas.nos.noaa.gov/seas/ http://www.nws.noaa.gov/om/ mwl/mwl.htm http://www.nws.noaa.gov/om/ marine/home.htm

See these webpages for further links.



Mariners Weather Log (MWL) Readers' Questionnaire

We want to hear from you!

So we can better serve you in the future, please let us know how we're doing by completing this short questionnaire. Thank you for your feedback.

Please rate MWL on the following features:

What's your least fa								
□ They're all good				e to be this	s one:			
Is the content of MV □ Strongly Agree				isagree		Strongly Disagree		No Opinio
Ease of reading the	articles: 1 □	(1=poor, 5 2 □	5=exceller 3	nt) 4 □	5 □			
Organization/Layou	it: (1=po 1 □	oor, 5=exce 2 □	llent) 3 □	4 □	5 □			
How did you first h U Word-of-mouth Saw it aboard sh Search engine on Other	ip or othe	er place of l				Library Article in newspaper/mag Conference/trade show	azine	
Please rank the MV	L depar	tments in o	order of i	mportance	: (5=m	ost valuable)		
AMVER Article Great Lakes Wrecks Physical Oceanograp Marine Biology National Data Buoy O VOS Program VOS Coop. Ship Rep Buoy Climatological Marine Weather Revi Marine Weather Revi Marine Weather Revi Climate Prediction C On The Bridge Marine History Artic Special Feature articl Meteorological Servi Meteorological Servi	Center Data Data iew N. At iew N. Pa iew Tropic ienter Cha les es ces (Obse	cific cs rts rvations)						4
Overall, how satisfie	ed are yo	u with MV 2	VL? (1=)	2 poor, 5=ex	cellent) 5			
How can we improv	e the MV	VL?						

Thank you for taking the time to complete this questionnaire.

5 □

Mariners Weather Log

NO POSTAGE NECESSARY IF MAILED IN THE UNITED STATES



Fold Here and Seal with Tape at Bottom

US DEPARTMENT OF COMMERCE NOAA, NATIONAL WEATHER SERVICE, W/OM12 1325 EAST-WEST HIGHWAY, ROOM 14108 SILVER SPRING MD 20910-3282

OFFICIAL BUSINESS PENALTY FOR PRIVATE USE \$300

BUSINE	SS	RE	EPL	.Y	MA	IL
FIRST-CLASS MAIL	PERM		9132	WA	SHINGTO	N DC

POSTAGE WILL BE PAID BY NOAA

EDITORIAL SUPERVISOR, MARINERS WEATHER LOG NOAA, NATIONAL WEATHER SERVICE 1325 EAST WEST HIGHWAY RM 14108 SILVER SPRING MD 20997-1011



Table of Contents

Dynamic Fetch:	Some Insight Into Rapid Increa	ase in Sea Wave Height 6

endezvous with Mitch

Departments:

AMVER
Marine Weather Review 2000 Hurricane and Cyclone Names
North Atlantic, September–December 1999
North Pacific, September–December 1999
Tropical Atlantic and Tropical East Pacific, September–December 1999
VOS Program
VOS Cooperative Ship Reports
Buoy Climatological Data Summary
Meteorological Services
Observations



Dynamic Fetch Some Insight Into Rapid Increase in Sea Wave Height

Michael Carr Maritime Institute of Technology & Graduate Studies Linthicum Heights, Maryland

Editors Note: The author has based this article on research conducted by Scott Prosise, meteorologist with the National Weather Service Marine Prediction Center in Camp Springs, Maryland.

n 26 March 1997 meteorologist Scott Prosise was standing the evening watch at the Marine Prediction Center in Camp Springs, Maryland, monitoring development of a strong low-pressure system located in the Eastern Pacific. Winds associated with this low were increasing rapidly, shown by ship reports and readings from buoy **46003**, located off the California-Oregon coast near the center of the low.

Scott observed the wind speed associated with this low increasing from gale to storm force in a short three-hour period. But what Scott found most fascinating about this storm was the increase in wave height. During the same three hours that winds increased from Gale to Storm force, wave height increased by 3 meters (10 feet), from 5.5 to 9 meters (18 to 28 feet)!

According to guidance provided by the wave development models, the wave height should have increased by, at most, 1 to 1.5 meters (4 to 5 feet), not by 3 meters (10 feet). Scott remembers saying to himself, "Wow! What is going on here?" He was amazed. "I was very anxious to see what the next several hours would bring."

During the next hour wind speed peaked at fifty knots and sea height increased from 9 to 11 meters (28 to 35 feet)! "This was a tremendous jump," said Scott, "and I could hardly wait for the next set of buoy reports." He was not disappointed, for during the following hour seas increased again, rising from 12 to 14 meters (37 to 43 feet; see chart for buoy **46003** on 26-27 March. Scott was facinated by this dramatic increase in sea height. During his more than ten years as a marine meteorologist he had never seen seas increase so rapidly. He quickly hypothesized that some type of "wave front" development was occurring instigated by a rapidly developing low pressure system, for which few observations were available. Scott searched archived data for repeats of this rapid wave development to determine if what occurred on 26 March was a "fluke" or a valid phenomena. He soon found substantiating data.

Scott identified ten instances in the Eastern Pacific during 1997-98 where seas associated with strong low pressure systems increased 3 meters (10 feet) in 3 hours, the criteria he had decided on using to define rapidly developing seas.

One example was a storm that occurred off the Oregon coast 18-



Dynamic Fetch Continued from Page 6

19 November 1997. Buoy **46002**, located 250 miles west of the Oregon coast measured an increase in sea wave height from 7 to 11.5 meters (22 to 36 feet) in two hours! Winds during this same period changed little, hovering around 50 knots. Wave models all predicted a sea wave height increase from 7 to 8 meters (22 to 25 feet) with a maximum significant height of 9 meters (28 feet). The actual height exceeded the predicted height by 2.5 meters (8 feet).

After consulting with other meteorologists and wave model developers within the Marine Prediction Center, as well as researchers at the University Corporation for Atmospheric Research (UCAR), Scott discovered that there was a familiarity with this rapidly developing sea state phenomenon, and that the term "Dynamic Fetch" had been used to describe it. According to the wave model developers, the wave models can identify Dynamic Fetch conditions and forecast the associated wave heights, but only when enough accurate observed data is available as initial model input. Also, the wave models obtain important data from other models, especially the Aviation (AVN) model, and depend on the AVN to accurately represent various initial meteorological conditions, such as the speed of movement of weather systems. Because of the scarcity of observed data over the oceans, the available data as model input

is sometimes insufficient. The two critical times of day for the models are 0000 UTC and 1200 UTC, when they are initialized with fresh data to produce new guidance products.

Examination of all available data in the ten incidents he identified brought Scott to conclude that these rapid rises in wave height are brought on by three critical factors:

- 1. Surface wind speed is equal to the speed of the wave group. This allows wind to be "in sync" or "in-step" with direction and speed of developing waves, permitting wind to quickly and efficiently move energy into wave development. Wave group velocity is equal to one-half the speed of individual waves (we are not measuring the speed of individual waves, but the movement of an entire wave train). Individual wave speed is equal to three times wave period.
- 2. A rapidly intensifying storm is occurring on the surface, indicated by a 1 mb per hour drop in barometric pressure and 100 knot winds within a digging trough (see the beginning of the monthly weather review section for a definition) at the 500-mb level. (A detailed explanation of rapidly intensifying lows is found in "Weather Predicting Simplified: How to Read Weather Charts and Satellite Images" published by International Marine).

 This rapidly intensifying storm is increasing in forward speed, which is significant because as a storm increases in speed it can stay in step with developing seas.

These three factors enable wave height and wave period to steadily increase, with no "leveling out" or arrival at a maximum sea height, as would be expected. Dynamic Fetch allows maximum energy from winds associated with a strong low-pressure system to build extreme waves, with these waves increasing very rapidly in height. If a swell is already present in an area of developing seas this increase is often accelerated, with breaking seas occurring well before expected.

Dynamic Fetch is most likely a contributing element in other seasate phenomena such as rogue (freak waves of exceptional height) and wave convergence (large seas created when faster moving waves overtake other waves and come into phase with them). Dynamic Fetch also provides an explanation for wave development when wave decay would traditionally be expected. It is easy to see how Dynamic Fetch factors into Gulf Stream North Wall events and other cases where large seas are associated with interaction of low-pressure systems and strong ocean currents.

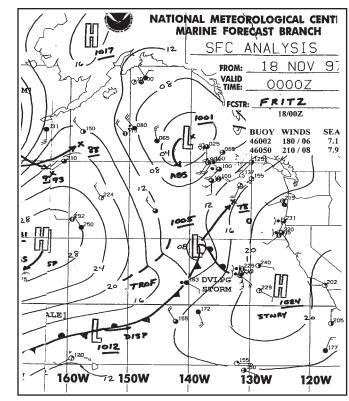
Marine Prediction Center meteorologists are now considering annotating surface weather charts with the words "**Seas Rapidly**



Dynamic Fetch Continued from Page 7

Increasing" when conditions supporting Dynamic Fetch are detected. Mariners should add the Dynamic Fetch phenomena to their "weather checklist," and learn to recognize the factors that lead to its occurrence. Though Dynamic Fetch episodes are unusual events, seasonal in nature, and of short duration, they result in conditions dangerous to all vessels.

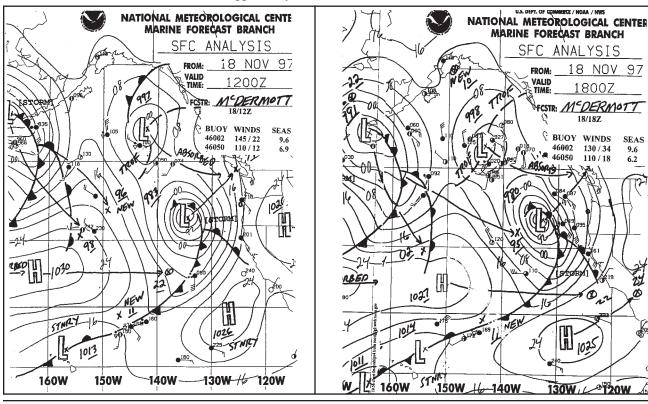
Remember to be on the lookout for these conditions which may cause seas to build rapidly: a rapidly intensifying low, increasing forward speed of the low, and upper-air charts supporting increasing intensity for the low pressure system (indicated by a digging, amplifying trough). U

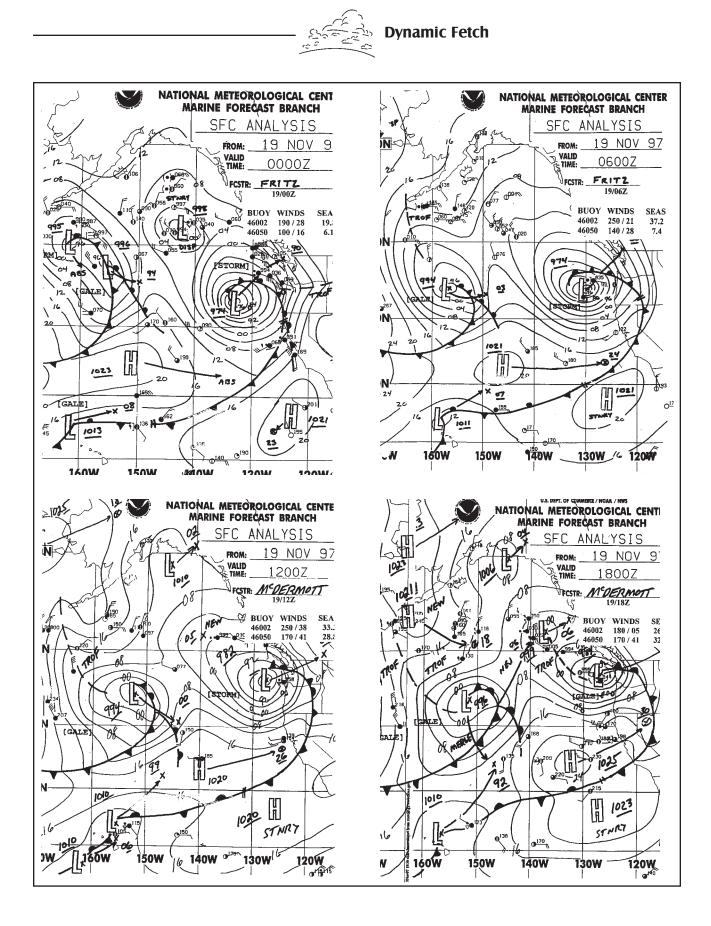


Charts for period 18-19 November 97: A sequence of 7 surface analysis charts shows a developing storm near 38N/138W at 0000 UTC 18 November, which quickly moves NE and deepens, going from a central pressure of 1005 to 974 mb in 24 hours (a drop of 31 mb in 24 hours). The storm's strength and rapid movement to the NE supported dynamic fetch conditions.

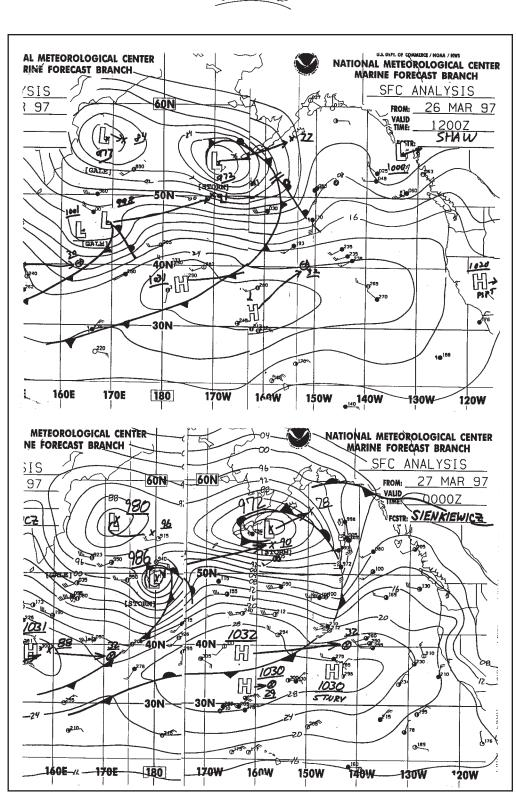
21

1Ġ



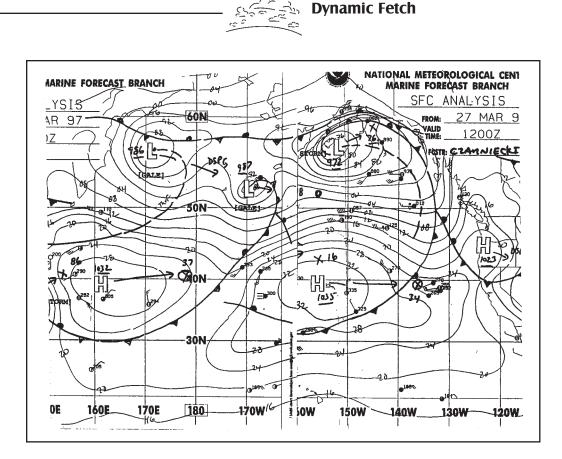


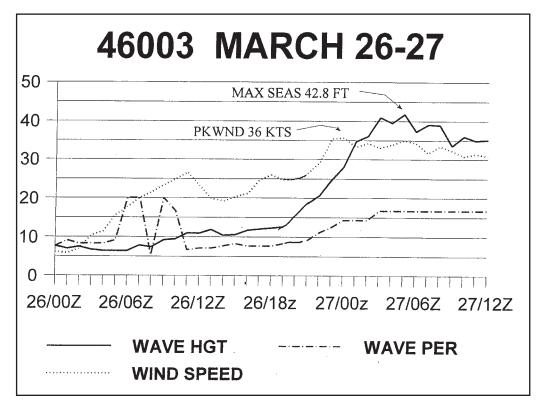
19/12z MAX SEAS 37 FT PK WND 51 KT Ì 46002 NOVEMBER 18-19 WAVE PER. **Z90** 19/00Z WIND SPEED WAVE HGT Ì 18Z * 18/12Z 60 50 40 30 20 10 0

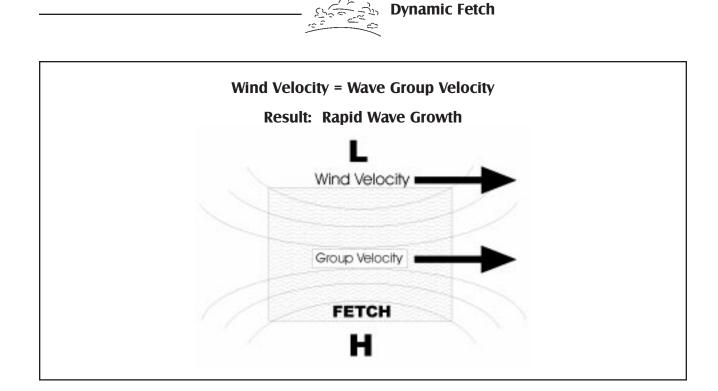


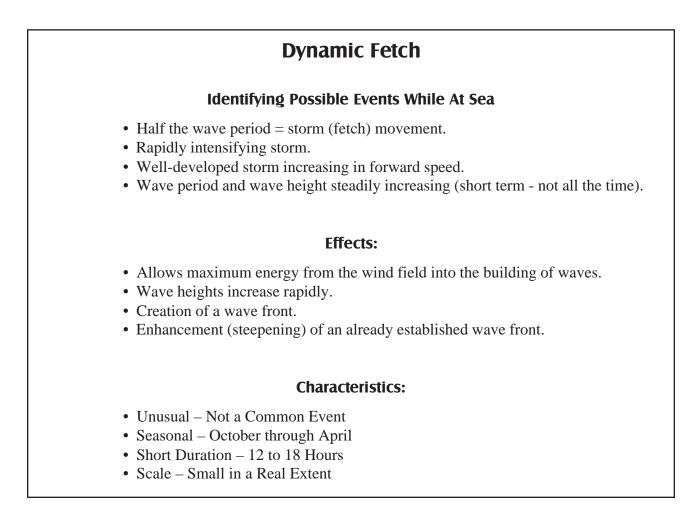
Dynamic Fetch

<u>Charts for period of 26-27 March 97:</u> A sequence of 3 surface analysis charts shows a low pressure system moving across the north pacific and into the Gulf of Alaska. Dynamic Fetch conditions developed south of low's center where tight and parallel isobar lines provided the strong, consistent and progressing winds needed for rapid seas state development.











The Life of a Sailor: A Collector's Vision

Tania Karpinich J. Welles Henderson Independence Seaport Museum Philadelphia, Pennsylvania

Editors Note: This exhibit is on display at Independence Seaport Museum through September 2000. It provides thought-provoking insights and observations about the men and women who chose a life aboard ship during the 18th and 19th century from 1750-1910. The museum is located on the Penn's Landing Waterfront at 211 S. Columbus Boulevard and Walnut Street in Philadelphia.

To pursue insights into the life of the sailor, the exhibit begins where sailors began, on shore, motivated to sail but reluctant to depart from their loved ones. It is a story marked by hardship, loneliness, physical labor, heartache, a zest for life on the high seas, as well as hearty binges ashore. It is a story of the ordinary sailor drawn to distant horizons, stirred by the romance of the sea.

A broad spectrum of objects such as hand illustrated diaries, journals, log books, tattoo designs, sketches, models, wood carvings, scrimshaw, uniforms, embroidery, photographs, paintings, prints, and related material highlight aspects of a sailor's life aboard ship and ashore from mid 18th to early 20th century. All of the materials shown in this new exhibit are drawn from the extensive collection of Philadelphia native, J. Welles Henderson, Independence Seaport Museum's Founder and Chairman Emeritus, who has spent a lifetime gathering what is generally regarded as the most comprehensive treasury of material relating to the life of a sailor. Henderson, a retired lawyer, began his collection very early in life when his first precious acquisition spawned a life-long passion for building a collection of nautical art, artifacts, journals and documents. As a seven year old in 1927, Henderson gave fifty cents to save America's most historic ship, the USS Constitution-"Old Ironsides." For that donation. Henderson received a small anchor made of metal and wood salvaged from the ship.

According to Henderson, "This event changed my life. It was as if

I was inoculated with salt water. My quest as a collector had begun for all things relating to the sea..." As Henderson collected, he noticed that artists in the early days of sail generally were not interested in the life of the common sailor, rather the important admirals and naval battles were of interest. Expeditions to exotic and remote regions of the world had artists accompany them, but little of the everyday life aboard ship was portrayed. And so the hunt began, one piece at a time.

Today, over 70 years after the acquisition of the anchor, the collection has flourished. The exhibit, features 475 maritime artifacts on display in 42 exhibit cases, many oil paintings, and 90 framed visuals including prints, drawings, and watercolor paintings. To convey the flavor and feel of life aboard ship, simple questions that come out of the themes of the gathered materials are posed to the visitor: Why did boys, men and sometimes even women go to





This scene captures a sailor dancing the Hornpipe while a civilian plays the fiddle, to the amusement of five of his fellow sailors and their lady friends. Painted in 1878 by British artist George Green.

The Life of a Sailor Continued from Page 14

sea? Who exactly were these people of the sea and what sort of vessels did they sail? How did seamen spend the workday? What kinds of tools and instruments did sailors use? What did sailors do in their idle time? From such questions, the visitor is guided through an exhibit rich in maritime history, focusing on the sailor as a person.

As any collector, Henderson does have his favorite pieces that are highlighted in the exhibit. Welcoming visitors to the exhibit is the focal piece of his collection, the seven-foot tall American woodcarving, "Jack Tar," described by experts as one of the 100 finest pieces of American folk art (Jack Tar, not an actual person, represented the general sailor of the time, who would tar his hat and hair to waterproof them). Also

highly prized is an oil painting by Philadelphia painter Thomas Eakins, "Rear Admiral Charles D. Sigsbee," who was captain of the USS Maine when she blew up in Havana Harbor in 1898. The naval engagement painting by Thomas Birch, "U.S. Frigate United States defeating HMS Macedonian on October 25, 1812" is significant to Henderson's collection as he once loaned it to former President John F. Kennedy for display in the Oval Office at the White House during the years 1961-1963.

The exhibit is based on Henderson's book, Marine Art and Antiques/JACK TAR/A Sailor's Life/1750-1910, published by Antique Collector's Club of England.

The book is a complementary resource for those viewing the

exhibit as the storyline and labels closely follow the book. Each chapter focuses on separate aspects of a seaman's life aboard ship and ashore in the age of sail and early steam, and conveys the flavor and feel of life aboard.

Searching for the life of a sailor through marine art and antiques was challenging. But by diligent collecting over the decades, Welles Henderson has put together a wide range of materials of different genres and media that give insights into the human side of the challenge of the sea. With its depth and breadth, this private collection of extraordinary contemporaneous materials offers a remarkably fresh view of the sailor's life.

For more information about the Independence Seaport Museum, visit http://www.libertynet.org/ seaport.↓





Pages from tattoo books like these help identify the popular themes of the era. From an American Tattoo Design Book c. 1890.



Sailors sewing box decorated with stars, diamonds, hearts, etc. From the private collection of J. Welles Henderson.



Great Lakes Wrecks — The Loss of the Eastland

Skip Gillham Vineland, Ontario, Canada


he worst marine accident in the history of the Great Lakes was the sinking of the steamer **Eastland** dockside at Chicago, Illinois, on July 24, 1915.

The vessel was one of several that had been chartered to the Western Electric Company for their annual picnic at Michigan City, Indiana. There were 2,500 people on board and they were in a festive mood for their scheduled afternoon of fun and sun.

Before **Eastland** could depart the dock it rolled over on its side, dumping many people into the water and trapping scores inside the hull.

Frantic rescue efforts were not enough and between 812 and 835 people lost their lives.

The 265 foot long **Eastland** was only 38.2 feet wide and some believed this caused a tendency to roll in heavy seas. She may have become top heavy that fateful day and when



The Eastland sank on July 24, 1915, while along a dock in Chicago, Illinois. Over 800 people lost their lives.

many of the passengers went to the rail to observe a passing steamer it was enough to cause the disaster.

Eastland had been built by the Jenks Shipbuilding Company and launched at Port Huron, Michigan, on May 6, 1903. The vessel initially operated between Chicago and South Haven, Michigan. carrying passengers and freight, particularly fresh fruit in season. For a time it also worked on Lake Erie between Cleveland the resorts at Cedar Point.

The sunken hull was refloated and rebuilt in 1917 for the U.S. Navy. It was used as a training ship on the Great Lakes during two World Wars and was known as the **USS Wilmette**.

The ship was broken up for scrap at Chicago in 1948.

Skip Gillham is the author of 18 books, most related to Great Lakes ships and shipping. \$



AMVER Ship Rescues Survivors From Plane's Maiden Flight

Rick Kenney AMVER Maritime Relations Officer United States Coast Guard



Editors Note: This article is taken from an account by PA3 Eric Hedaa, United States Coast Guard.

ne aspect of AMVER that is often overlooked is its usefulness in aviation emergencies over the ocean. Just recently, AMVER played a key role in the rescue of two Australians who survived a plane ditching at sea in the middle of the night! A ferry flight of a brand new, \$170,000 single-engine Piper Archer III airplane from Vero Beach, Florida, to Hilo, Hawaii, made an unexpected landing in the Pacific Ocean, 305 nm northeast of Hawaii. Pilot Raymond Clamback, a flight instructor from Sydney, Australia had made more than 150 uneventful ocean crossings ferrying planes. He invited his friend, Dr. Shane Wiley, along as company for the ride. The last leg of the trip would take them from Santa Barbara, California, to Hilo, Hawaii, a distance of 2,400 miles.

About 1,700 miles into the trip, an oil pressure light provided the first clue of a possible problem. Clamback initiated search and rescue procedures by notifying the Federal Aviation Administration in Oakland, Caalifornia, that he



AMVER Ship Rescues Survivors Continued from Page 18

was experiencing a potentially serious problem. As per procedure, the FAA notified the Joint Rescue Coordination Center (JRCC) in Honolulu, staffed jointly by the U.S. Air Force and U.S. Coast Guard.

Upon notification, the Coast Guard Search and Rescue (SAR) Coordinator's first reaction was to find a nearby ship and have the plane ditch close to it, a scenario called a "controlled ditch." The **USCGC KISKA** got underway from Hilo at best speed for a recovery effort. Since it was such a distance from the flight path of the small plane, the JRCC turned to the Automated Mutual-assistance VEssel Rescue (AMVER) system to locate ships under the plane's heading. Three ships were identified, contacted and requested to divert and assist. M/V LIHUE, a 720-foot container ship belonging to Matson Navigation of San Francisco, was the ship closest to the plane at that point. After passing on-scene weather conditions to the JRCC, the ship was asked to stand by as the target for the controlled ditch.

Meanwhile a Coast Guard C-130 aircraft was launched from the air station at Barber's Point, Hawaii, to rendezvous with, and provide an escort for, the disabled aircraft. When he heard the aircraft was en route, Clamback decided not to ditch immediately. Three hours later, the C-130 was within visual sight of the Piper plane. The pilots exchanged information on the Piper's status: oil pressure was continuing to drop, but the plane was still flying. There were only two options, fly toward the nearest ship and ditch the plane, with power in daylight; or, try to complete the flight and face the worst-case scenario of a poweroff, nighttime ditch at some unplanned point along the route. Commercial airline pilots, listening to the dramatic exchanges as they flew overhead on their way to and from Hawaii, offered the benefit of their experiences and encouragement.

Clamback decided to roll the dice and gamble that the plane would make it. He and the Coast Guard pilot agreed on emergency contingency procedures, and everyone held their breath. At that point, the AMVER ship M/V Lihue was stood down and released from the case by JRCC SAR coordinators. Almost 200 miles later, as the planes flew into a rain squall, a loud banging from the engine signaled that no oil remained in the engine and the plane would go down. With radio contact suddenly lost, the C-130's pilot put the ditching plan into action, diving below the Piper and ahead of it. In the back of the Coast

Guard plane, crewmen began dropping a string of flares to create a "runway in the sea" on top of 10-foot swells.

Using the flares as a frame of reference to judge the plane's altitude, the Piper plunged into the water just 30 feet from a flare. The impact was substantial, but seatbelts held the two occupants in place, with no major injuries. The two men climbed out onto one of the wings and threw the plane's life raft into the water, only to find it wouldn't inflate. The plane sank within minutes of impact, and the two survivors jumped from the wing into the roiling water, with only their life jackets as they struggled against the waves.

Unable to find the survivors in the dark and short on fuel, the C-130 dropped a data marker buoy and departed the scene. Rescue coordinators sent TELEX messages to the two closest AMVER vessels, asking them to assist. M/ V Nyon, a 743-foot bulk carrier belonging to Suisse-Atlantique Societe de Navigation Maritime S.A. of Lausanne, Switzerland, acknowledged that it had changed course and was en route to the scene. In the interim, a second C-130 had launched from Barbers Point and headed for the crash area. This aircraft came equipped with night vision goggles (NVGs)



AMVER Ship Rescues Survivors Continued from Page 19

to assist in the search, and that proved to be the lifesaver for the two survivors.

As that C-130 arrived on scene. the rain squall had passed and the moon was now providing optimum visibility. Only ten minutes into the search, the plane's drop master spotted two traces of light through the NVG's. The plane dropped flares and circled around awaiting the arrival of **M/V Nyon**. The ship, on a voyage from New Orleans to Inchon, South Korea, was 70 nm from the position of the ditch at the time it was contacted by the Coast Guard. It arrived at 3:15 am and was guided by the C-130 to the sources of the light.

Lookouts posted on the M/V NYON heard the two survivors yelling from the water. The ship's master reported to the Coast Guard that they heard somebody screaming and were maneuvering into position to pick them up. The lights ultimately turned out to be two small personal marker lights attached to the life jackets. The ship's crew threw life rings out to the two exhausted men as they swam toward the ship, and used them to haul them aboard. They were dehydrated and suffering from hypothermia after their ninehour ordeal in the water, but otherwise they were in good condition considering what they'd been through. Several hours later, they were transferred to the **USCGC KISKA** and brought safely to Hilo.



Editor's Note

We encourage all mariners to participate in the AMVER program. Now in its 40th year, AMVER has 12,000 participating ships from 143 nations. Over the last 5 years alone, AMVER has rescued over 1,500 people, most of whom would have perished were it not for this extraordinary program. It's very easy to join AMVER—by completing a SAR Questionnaire (SAR-Q), available by fax from the AMVER Maritime Relations Office. You then provide AMVER with your sail plan before leaving port and update your position once every 48 hours while underway. Should

you require assistance at sea, alert the nearest rescue coordination center in one of several ways, including INMARSAT, SITOR, EPIRB, or the distress button on your satellite or DSC terminal.

For Voluntary Observing Ships, the special AMVER/SEAS software is now available to simplify preparation of weather and AMVER messages. When COMSAT receives weather messages formatted by this software, your vessel call sign and position is forwarded to the AMVER center (eliminating the need to send a separate AMVER position update), while the weather message goes to the National Weather Service. There is no cost to vessels using AMVER/SEAS software.

For more information about AMVER, contact Mr. Rick Kenney, U.S. Coast Guard Maritime Relations Officer. For more information about the AMVER/ SEAS software, contact Mr. Gregg Thomas, SEAS Program Manager. Both are listed in the back of this publication. Port Meteorological Officers and SEAS Field Representatives can also provide information about these valuable programs. You can also download this software from the web at http://seas.nos.noaa.gov/ seas.html.



2000 Hurricane and Cyclone Names

Atlantic, Gulf of Mexico, and Caribbean Sea

Alberto	Helene	Oscar
Beryl	Isaac	Patty
Chris	Joyce	Rafael
Debby	Keith	Sandy
Ernesto	Leslie	Tony
Florence	Michael	Valerie
Gordon	Nadine	William

Eastern North Pacific (east of 140W)

Aletta	Ileana	Rosa
Bud	John	Sergio
Carlotta	Kristy	Tara
Daniel	Lane	Vincente
Emilia	Miriam	Willa
Fabio	Norman	Xavier
Gilma	Olivia	Yolanda
Hector	Paul	Zeke

Central North Pacific (from the dateline to 140W)*

Akoni	Aka	Alika	Ana
1 monii	1 11111		1 11100
Ema	Ekeka	Ele	Ela
Hana	Hali	Huko	Halola
Io	Iolana	Ioke	Iune
Keli	Keoni	Kika	Kimo
Lala	Li	Lana	Loke
Moke	Mele	Maka	Malia
Nele	Nona	Neki	Niala
Oka	Oliwa	Oleka	Oko
Peke	Paka	Peni	Pali
Uleki	Upana	Ulia	Ulika
Wila	Wene	Wali	Walaka

Western North Pacific (west of the dateline)*

Contributed by	: I	II	III	IV	\mathbf{V}
Cambodia	Damrey	Kong-rey	Nakri	Krovanh	Sarika
China	Longwang	Yutu	Fengshen	Dujuan	Haima
DPR Korea	Kirogi	Toraji	Kalmaegi	Maemi	Meari
HK, China	Kai-Tak	Man-yi	Fung-wong	Choi-wan	Ma-on
Japan	Tenbin	Usagi	Kanmuri	Koppu	Tokage
Lao PDR	Bolaven	Pabuk	Phanfone	Ketsana	Nock-ten
Macau	Chanchu	Wutip	Vongfong	Parma	Muifa
Malaysia	Jelawat	Sepat	Rusa	Melor	Merbok
Micronesia	Ewinlar	Fitow	Sinlaku	Nepartak	Nanmadol
Philippines	Bilis	Danas	Hagupit	Lupit	Talas
RO Korea	Gaemi	Nari	Changmi	Sudal	Noru
Thailand	Prapiroon	Vipa	Megkhla	Nida	Kularb
U.S.A.	Maria	Francisco	Higos	Omais	Roke
Vietnam	Saomai	Lekima	Bavi	Conson	Sonca
Cambodia	Bopha	Krosa	Maysak	Chanthu	Nesat
China	Wukong	Haiyan	Haishen	Dianmu	Haitang
DPR Korea	Sonamu	Podul	Pongsona	Mindule	Nalgae
HK, China	Shanshan	Lingling	Yanyan	Tingting	Banyan
Japan	Yagi	Kaziki	Kuzira	Kompasu	Washi
Lao PDR	Xangsane	Faxai	Chan-hom	Namtheun	Matsa
Macau	Bebinca	Vamei	Linfa	Malou	Sanvu
Malaysia	Rumbia	Tapah	Nangka	Meranti	Mawar
Micronesia	Soulik	Mitag	Soudelor	Rananin	Guchol
Philippines	Cimaron	Hagibis	Imbudo	Malakas	Talim
RO Korea	Chebi	Noguri	Koni	Megi	Nabi
Thailand	Durian	Ramasoon	Hanuman	Chaba	Khanun
U.S.A.	Utor	Chataan	Etau	Kodo	Vicete
Vietnam	Trami	Halong	Vamco	Songda	Saola

* Each year in the Central and Western North Pacific, the next name is just the one following the last from the previous year. Once through a list, the next name will be off the top of the next list. The first names to be used this year for the Central North Pacific and Western North Pacific will be Upana and Kirogi, respectively. A name will be utilized once determined that a tropical storm as 35 knot or greater sustained winds. The National Weather Service defines sustained winds over a one-minute average. I



Some Technical Terms Used in This Month's Marine Weather Reviews

Isobars: Lines drawn on a surface weather map which connect points of equal atmospheric pressure.

Trough: An area of low pressure in which the isobars are elongated instead of circular. Inclement weather often occurs in a trough.

Short Wave Trough: Specifies a moving low or front as seen in upper air (constant pressure) weather charts. They are recog-nized by characteristic short wavelength (hence short wave) and wavelike bends or kinks in the constant pressure lines of the upper air chart.

Digging Short Wave: Upper air short waves and waves of longer wavelength (long waves) interact with one another and have a major impact on weather systems. Short waves tend to move more rapidly than longer waves. A digging short wave is one that is moving into a slower moving long wave. This often results in a develop-ing or strengthening low pressure or storm system.

Closed Low: A low which has developed a closed circulation with one or more isobars encircling the low. This is a sign that the low is strengthening.

Cutoff Low: A closed low or trough which has become detached from the prevailing flow it had previously been connected to (becoming cutoff from it).

Blocking High Pressure: A usually well developed, stationary or slow moving area of high pressure which can act to deflect or obstruct other weather systems. The motion of other weather systems can be impeded, stopped completely, or forced to split around the blocking High Pressure Area.

Frontal Low Pressure Wave: refers to an area of low pressure which has formed along a front.

Tropical Wave or Depression: An area of low pressure that originates over the tropical ocean and may be the early stage of a hurricane. Often marked by thunderstorm or convective cloud activity. Winds up to 33 knots.

Wind Shear: Refers to sharp changes in wind speed and/or direction over short distances, either vertically or horizontally. It is a major hazard to aviation. Wind shear above Tropical depressions or storms will impede their development into hurricanes.

Closed off Surface Circulation: Similar to a closed low. Refers to a surface low with one or more closed isobars. When there are falling pressures, the low is considered to be strengthening.



Marine Weather Review—North Atlantic Area September through December 1999

George P. Bancroft Meteorologist Marine Prediction Center

Tropical Activity

Unlike the North Pacific, the North Atlantic was much more active, with several named tropical cyclones moving north of 31N. As September began, the area was entering the most active part of the hurricane season. The main belt of westerly flow (westerlies) aloft was north of 50N, with a high pressure ridge aloft dominating the area south of 50N. This ridge of high pressure steered tropical cyclones westward south of the ridge, and then northward until they were picked up by the westerlies and became extratropical. As the westerlies shifted south in October and became more energetic, some of the tropical systems became intense extratropical storms.

In early September, tropical storm Dennis stalled off the North Carolina coast, and the extratropical remains of Hurricane Cindy southeast of Newfoundland cut off from the westerlies, drifted southeast, and weakened. By 5 September, Dennis moved inland over North Carolina and weakened. Other information on Dennis and Cindy may be found in the December 1999 issue of MWL (see References).

Hurricane Floyd moved near 30N, 78W on 15 September (Figure 1) with maximum sustained winds of 105 kts with gusts to 130 kts. The ship Jo Bried (LAVQ2) reported from 31N 79W at 1800 UTC 15 September just north of the center with an east wind of 65 kts, highest among ships. Frying Pan Shoals (FPSN7), a C-MAN station off Cape Fear, North Carolina, reported a southeast wind of 87 kts with a peak gust of 97 kts at 0500 UTC 16 September, and pressure of 958.6 mb one hour later, as Floyd passed nearby. Diamond Shoals (DSLN7) off Cape Hatteras reported a southwest wind 70 kts with gusts to 82

kts at 1300 UTC 16 September. Buoy 41004 (32.5N 79.1W) reported a northwest wind of 54 kts with gusts to 72 kts, highest among moored buoys, along with seas to 11 meters (36 feet). Floyd then moved across eastern North Carolina, to near the Delmarva coast at 1800 UTC 16 September. The Ever Gaining (BKJO) at 35N 72W encountered south winds of 60 kts at that time. Six hours later, Floyd weakened to a tropical storm over Long Island (Figure 1). The **Heidelberg** Express (DEDI) reported a southeast wind of 50 kts near 40N 71W. Seas reached 11.5 meters (38 feet) at the Nantucket Shoals buoy (44008), accompanied by a southwest wind 37 kts with gusts to 49 kts, at 0500 UTC 17 September. Floyd became extratropical on the Maine coast by 1200 UTC 17 September and then moved over the Canadian Maritimes as a weakening gale by 18 September.



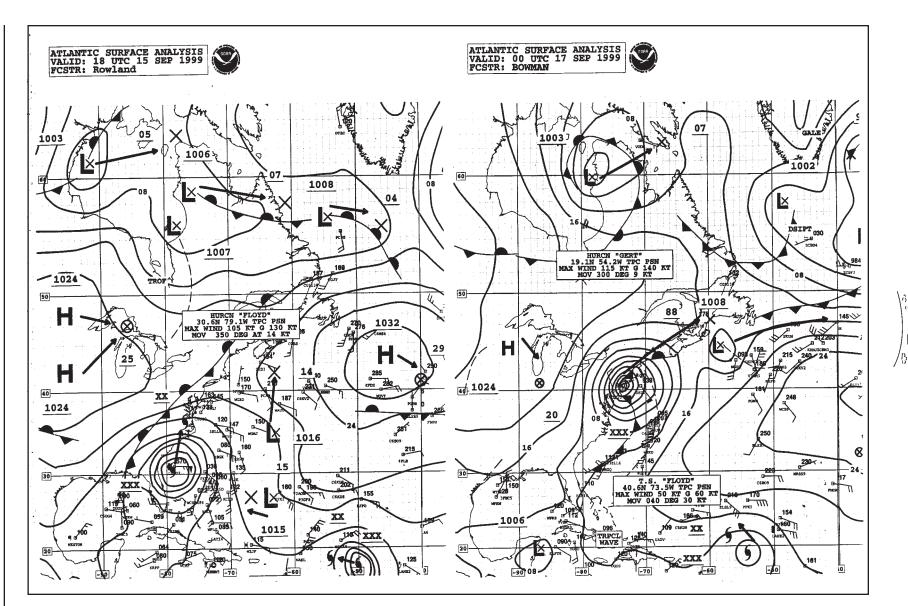


Figure 1. MPC Atlantic Part 2 Surface Analyses for 18 UTC 15 September and 00 UTC 17 September 1999.

المعنية Marine Weather Review

610

Marine Weather Review




Figure 2. GOES8 infrared satellite image of Hurricanes Floyd and Gert valid 0345 UTC 16 September 1999. Also see Figure 1.

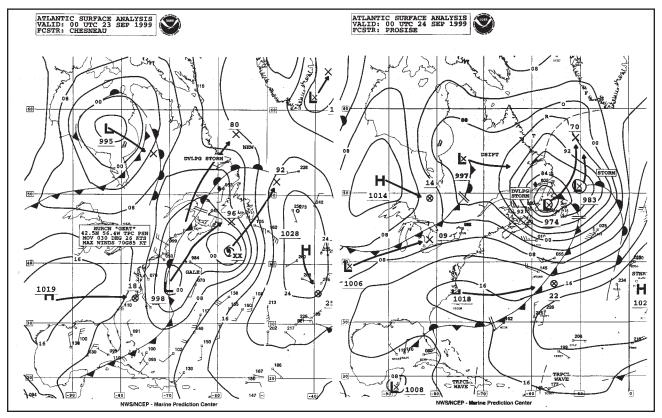
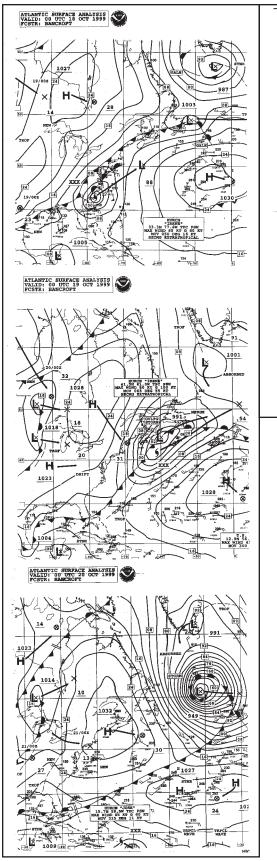


Figure 3. MPC Atlantic Part 2 Surface Analyses valid 00 UTC September 23 and 24, 1999.



Marine Weather Review



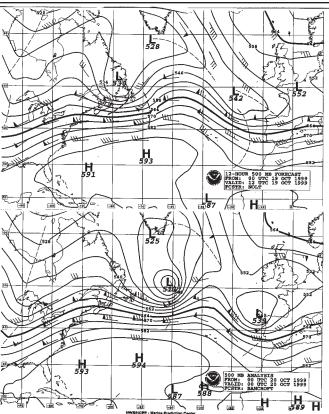


Figure 4. MPC Atlantic Part 2 Surface Analysis valid 00 UTC October 18, 19, and 20, 1999; 500-Mb charts valid 12 UTC 19 October and 00 UTC 20 October 1999.




Figure 5. GOES8 infrared satellite images valid 1045 UTC 18 October and 0015 UTC 20 October 1999, the first showing Hurricane Irene and the second showing Irene as an intense extratropical storm. Also see Figure 4.

Marine Weather Review



Marine Weather Review

North Atlantic Area Continued from Page 23

Figure 2 is a GOES 8 infrared satellite image showing Hurricane Floyd approaching Cape Fear, North Carolina, and a frontal zone extending from the eastern states northeast past Newfoundland.

Also in Figure 2, Hurricane Gert is shown entering the lower right corner of the picture, with a welldefined "eye." Gert crossed 31N southeast of Bermuda at 1200 21 September, following a track east of Floyd's, with maximum sustained winds 95 kts with gusts to 115 kts. Gert recurved to the northeast while slowly weakening (Figure 3), becoming an extratropical storm at 48N 49W at 1800 UTC 23 September. The Liberty Wave (KRHZ) reported from 35N 56W east of Gert at 1200 UTC 22 September with a south wind of 55 kts. With the passage of Gert just to the west, buoy 44141 (42N 56W) reported an east wind of 52 kts at 2100 UTC 22 September, which shifted to a southwest wind 45 kts with a peak gust of 54 kts at 0200 UTC 23 September. At 0000 UTC 23 September, the pressure at this buoy dropped to 966.2 mb, and seas increased from 7 meters (23 feet) to 14 meters (45 feet) in six hours. The second part of Figure 3 shows Gert as an extratropical storm at 51N 50W becoming absorbed by the developing storm over Newfoundland. The combined system developed into a 968 mb storm in the Labrador Sea late on 24 September before drifting east and weakening.

Hurricane Irene was perhaps the most significant event of the fourmonth period because it was a hurricane off the U.S. East Coast, and then maintained hurricane force winds as it recurved south of the Canadian Maritimes and became an intense extratropical storm. The first surface analysis of Figure 4 shows Irene as a minimal hurricane at 0000 UTC 18 October close to where Floyd was in the satellite image of Figure 2. The Galaxy Ace (VRUI2) was northeast of the center near 35N 73W reporting a southeast wind of 50 kts. The ship 9PIU (name not known) reported a south wind of 55 kts near 34N 73W six hours later. Irene actually re-intensified after passing Cape Hatteras. The second surface analysis of Figure 4 shows the hurricane recurved with winds up to 80 kts with gusts to 100 kts. Irene became extratropical at 0600 UTC 19 October just south of Newfoundland. As the intensifying storm passed to the north at 1200 UTC 19 October, Hibernia Oil Platform (44145) at 46.7N 48.7W reported a maximum sustained wind 80 kts from the southwest. At this time the Colby (FNBC) reported from 43N 45W with southwest wind 60 kts and seas 9.5 meters (31 feet). To the west, the OOCL Innovation (WPWH) reported a west wind of 55 kts near 42N 55W and seas 23 meter (75 feet), (a check of the completed log sheets from the vessel could not confirm this extreme wave height; nearby buoy 44141 about 60 nm to the northwest reported seas of only 6 meters [20 feet]). The extratropical storm Irene deepened to 949

mb near 51N 41W (third surface analysis in Figure 4) at 0000 UTC 20 October before continuing east and beginning a slow weakening trend. The two 500 mb charts in Figure 4 covering the 12-hour period ending at 0000 UTC 20 October show a short wave trough associated with the storm crossing 50W, combining with another to the northwest to form a closed low and intense short wave. The **Iron** Bridge (ZCCY9), eastbound north of the center, reported a northeast wind of 50 kts at 0000 UTC 20 October, which increased to northwest 65 kts at 1800 UTC 20 October near 52N 41W, with seas 8 meters (26 feet). This was the highest wind report from a ship. Satellite estimated winds of 75 kts south and southwest of the center at 2100 UTC 19 October were recorded. The storm later weakened to a gale near Ireland on 23 October. The two GOES 8 infrared satellite images of Figure 5 show Irene as a hurricane in the first image, and as an intense extratropical storm at 0000 UTC 20 October when it was at maximum intensity. Ship and buoy data are plotted.

Hurricane Jose moved to near 60W by 1800 UTC 24 October as a minimal hurricane, the last tropical cyclone of the season to affect the North Atlantic. Jose followed a recurving track a little east of Gert's track. Figure 6 shows Jose merging with a front and becoming a rapidly intensifying storm or "bomb" at 45N 48W (second part of Figure 6). At 1800 UTC 25 October, the **Aya II**



North Atlantic Area Continued from Page 28

(**D5HD**) east of the center encountered south winds of 55 kts. By 1800 UTC 26 October this system was east of Greenland with a pressure of 944 mb ([27.88 in.], third part of Figure 6), down 47 mb (1.39 in.) from the previous 24 hours. The storm then drifted east and began to weaken. The **Nuka Arctica** (**OXYH2**) reported from 61N 35W southeast of the center with a southwest wind of 60 kts.

Other Significant Weather

In September, with the westerlies still displaced to the north near the summer position, most of the action other than the tropical activity noted above was north of 50N. The first intense low pressure system of the fall season, without tropical origins, formed on a front in near 52N on 7 September and moved northeast, dropping 34 mb in a 24 hour period to become a 958 mb storm 60N 16W at 1800 UTC 8 September. An unnamed ship at 58N 12W reported a southwest wind of 50 kts at that time. The storm then turned north toward Iceland, where it weakened. Another developing storm moved off the Labrador coast at 0000 UTC 16 September just as Floyd was moving up the East Coast. This system became almost as intense as the first one mentioned above. dropping 31 mb in the 24 hour period ending at 0000 UTC 18 September, and reached maximum intensity of 962 mb six hours later. The Atlantic Cartier (C6MS4)

reported a northwest wind of 50 kts near 49N 26W at 0000 UTC 18 September, and again near 49N 22W 12 hours later.

Some systems moved from the west or northeast from the Canadian Maritimes and re-formed east of Greenland from September into October. The strongest of these formed east of Greenland at 0000 UTC 29 September and dropped from 998 mb to 965 mb 18 hours later. The ship **UAIS** (name unknown) reported from 59N 29W with a west wind of 50 kts at 1200 UTC 30 September. The center moved inland over Norway by 4 October.

October brought a gradual shift south in the westerlies, forming more of a trough aloft, near the east coast. Just before Irene came north, the first significant development near the East Coast occurred in mid-October. Figure 7 shows this development. Low pressure centers over the St. Lawrence Valley and near Cape Hatteras combined to form a storm in the Labrador Sea over a 48-hour period ending at 0000 UTC 16 October, which then stalled before drifting east and weakening. Much of this intensification occurred in the first 24 hours with pressure down to 975 mb in the Gulf of St. Lawrence by 0000 UTC 15 October, a drop of 27 mb. The Eastern Bridge (C6JY9) at 1800 UTC 14 October reported a south wind of 55 kts near 44N 62W. At 0900 UTC 15 October. Hibernia Platform (44145) near 47N 49W reported a southeast wind of 65 kts. The Concert

Express (SKOZ) reported a west wind of 45 kts and seas of 9 meters (30 feet) near 45N 56W at 1800 UTC 15 October. Then, with the storm at maximum intensity at 0000 UTC 16 October, the Teleost (C6CB) encountered north winds of 55 kts at 59N 60W, while another ship (unidentified) reported a west wind of 55 kts at 47N 49W.

The last major storm of October formed on the trailing front left by former Hurricane Jose, near 31N 62W at 0000 UTC 28 October. It traveled rapidly northeast and intensified rapidly after 1200 UTC 29 October. The central pressure fell 50 mb (1.48 in.) in 24 hours before the storm reached a maximum intensity of 950 mb at 1200 UTC 30 October. Figure 8 shows the development of this system into a "dangerous storm" with hurricane force winds. At 1200 UTC 29 October, the Galveston Bay (WPKD) reported from 50N 30W with a northwest wind 65 kts, and the Nuernberg Express (9VBK) encountered northwest winds of 55 kts at 48N 29W, which increased to 65 kts six hours later. At 0000 UTC 30 October, the **Sealand Quality** (**KRNJ**) reported a northwest wind of 65 kts. This storm later moved northeast past Iceland as the month ended.

The upper air pattern became more blocked early in November, as a massive ridge formed over the eastern Atlantic and a deep trough formed off the east coast by 9 November. This supported a track



Marine Weather Review

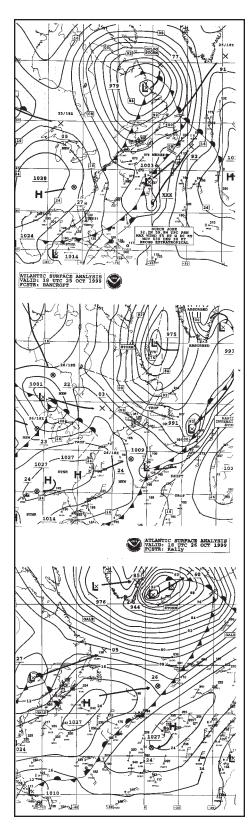


Figure 6. MPC Atlantic Part 2 Surface Analysis Charts valid 18 UTC October 24, 25, and 26, 1999.

North Atlantic Area Continued from Page 29

of low pressure systems moving from the Canadian Maritimes north toward Greenland or the Davis Strait. Some of these developed storm force winds. The strongest of these formed near 42N 54W at 1200 UTC 16 November and reached 960 mb near 60N 61W before weakening. The blocking pattern abated later in November as the high amplitude Atlantic ridge and trough flattened out (decreased in amplitude). This led to a southwest to northeast flow across the Atlantic and set the stage for December.

December was very active with a strong westerly or southwest flow aloft, leading to a series of strong low pressure systems moving into western Europe beginning 3 December. By the beginning of the month a deep upper trough developed off the U.S. East Coast, leading to the rapid development of a storm relatively far south, shown in Figure 9. The 500 mb charts in Figure 9 are valid 6 hours before and after the valid time of the first surface analysis in Figure 9, and show a strong short wave trough moving off the coast. This triggered rapid development of the surface low (24 mb in 18 hours as indicated in Figure 9). This is an impressive deepening for so far south.

At 1200 UTC 1 December the Newark Bay (WPKS) at 37N 65W reported a northwest wind of 50 kts, while the Sealand Quality (KRNJ) to the north of the center at 43N 66W reported north winds 50 kts. Nearer the center and along the Gulf Stream, winds were likely stronger. Twelve hours later the center was near 43N 64W with pressure down to 972 mb. By this time the system was vertically stacked and cut off from the westerlies, and it began to drift southeast and weaken.

From 2 December almost until the end of the month, a series of developing storms moved east off the Canadian Maritimes and then across the British Isles and the North Sea. Later, toward Christmas, they would slam into France. Figure 10 shows a storm which developed from a frontal wave near 52N 33W at 1200 UTC 2 December and moved east with rapid speed and intensification, becoming a 966 mb in the North Sea at 1200 UTC 3 December. This was a remarkable 49 mb (1.45 in.) drop in central pressure in 24 hours, including 14 mb (0.41 in.) in the final 6 hours. The 500 mb analysis valid 0000 UTC 3 December shows the short wave trough, which amplified or came into phase with the upper low east of Iceland, supporting this development. At 1200 UTC 3 December there were numerous reports of winds in the 45 to 65 kt range in the Great Britain area and North Sea. The Walther Herwig 3 (DBFR) reported a west wind 65 kts near 55N 2E at that time.

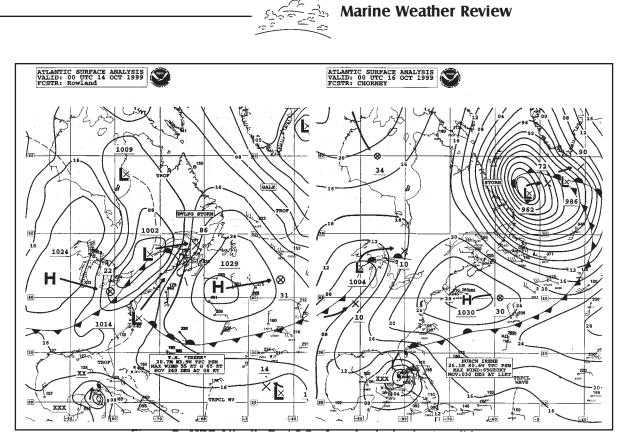


Figure 7. MPC Atlantic Part 2 Surface Analysis charts valid at 00 UTC October 14 and 16, 1999.

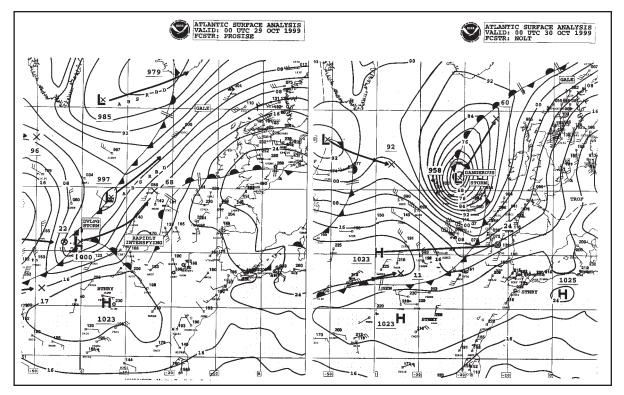
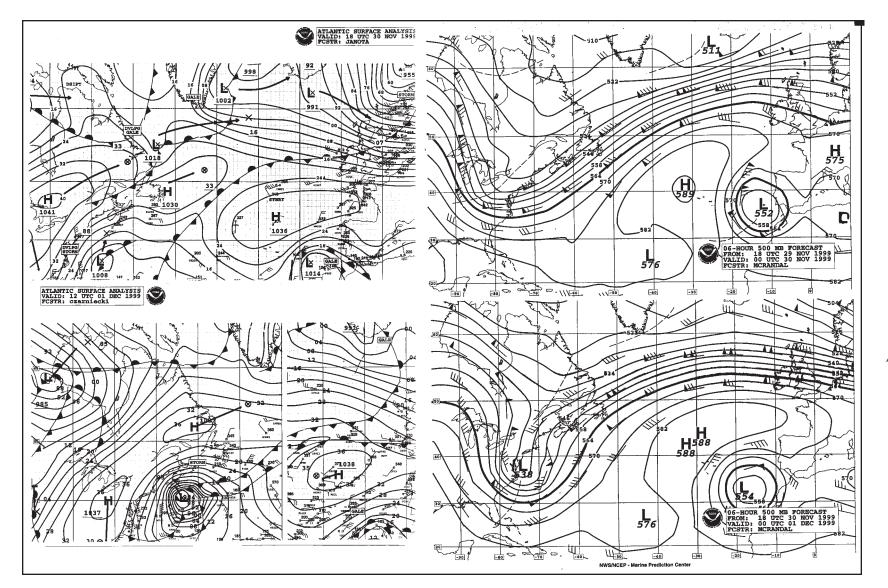


Figure 8. MPC Atlantic Part 1 Surface Analysis charts valid at 00 UTC October 29 and 30, 1999.





رانم' جا

Marine Weather Review

Figure 9. MPC Atlantic Surface Analysis charts valid 18 UTC 30 November and 12 UTC 01 December 1999; 500-Mb charts (6 hour computer model forecasts) valid 00 UTC 30 November and 00Z 01 December 1999.

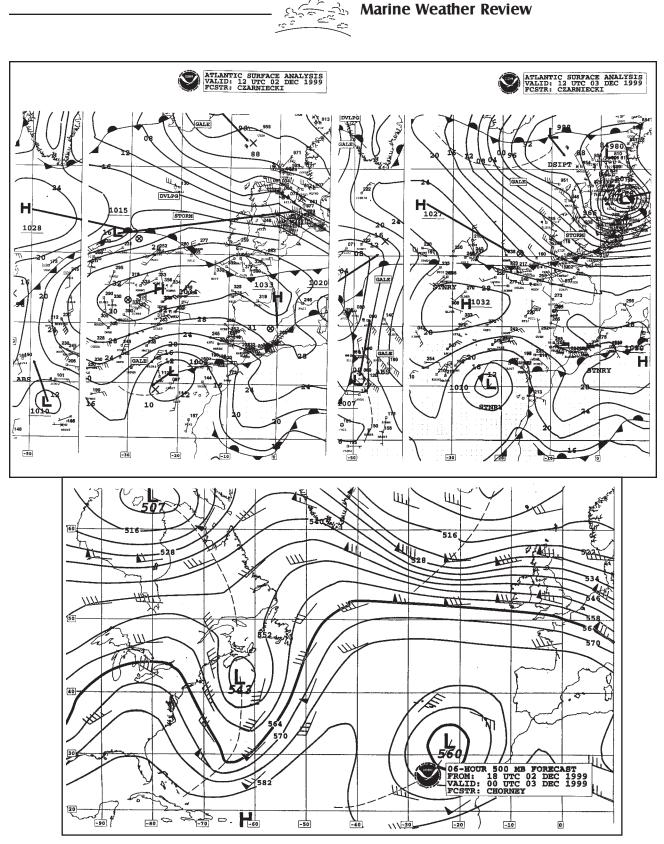


Figure 10. MPC Atlantic Part 1 Surface Analysis charts valid 12 UTC December 2 and 3, 1999; 500-Mb chart (actually 6 hour computer model forecast) valid 00 UTC 03 December 1999, or halfway between valid times of surface analysis charts.

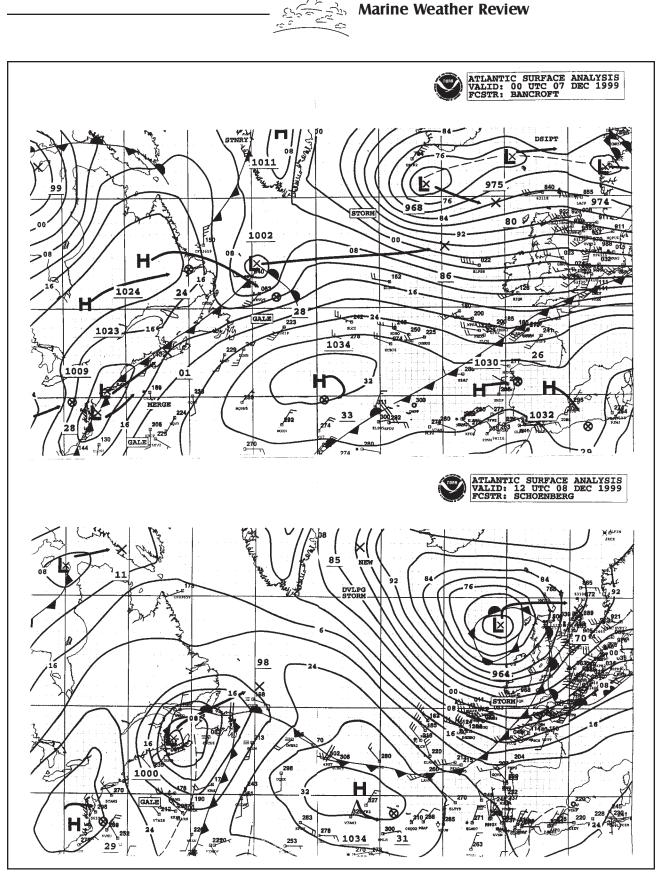


Figure 11. MPC Atlantic Surface Analysis charts valid 00 UTC 07 December and 12 UTC 08 December 1999.






Figure 12. MPC Atlantic Surface Analysis charts valid 12 UTC December 24, 25, and 26, and 18 UTC December 27, 1999.




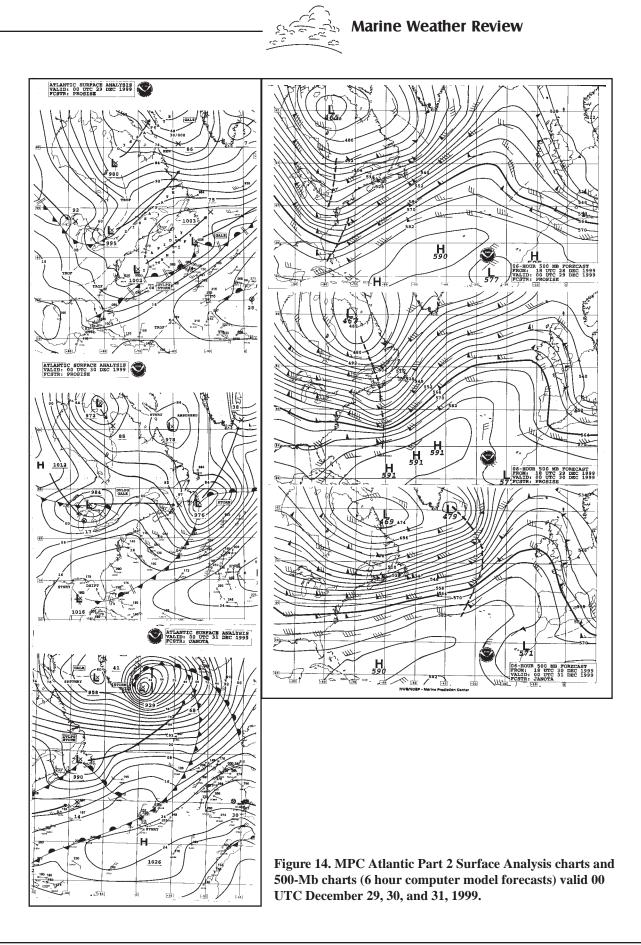


Figure 13. Meteosat7 infrared satellite image of first storm in Figure 12, valid 09 UTC 25 December 1999, or three hours prior to valid time of second surface analysis of Figure 12.





North Atlantic Area Continued from Page 30

The next major system moved off the Canadian Maritimes on 6 December and moved east northeast, absorbing the old storm center near Iceland by 1200 UTC 8 December (Figure 11), before passing through the northern British Isles on 8 December. Unlike the storm in the preceding paragraph, this storm reached maximum intensity (962 mb) at 1800 UTC 8 December before reaching the British Isles. The strongest winds and highest seas were over the open ocean southwest of the center. The ship SKPE (name unknown), heading southwest, saw its winds increase from west 35 kts at 0600 UTC 8 December to 70 kts six hours later. near 50N 16W. Reported seas built from 7 meters (22 feet) to 14.5 meters (47 feet) in the 12 hour period ending 1800 UTC 8 December. Buoy 62108 at 54N 19W reported a west wind of 35 kts and seas of 11 meters (36 feet) at 0600 UTC 08 December.

The Christmas Storms

Strong southwest flow aloft continued into late December. Low pressure systems moving from the west or southwest rapidly intensified as they approached Europe. The strongest of these turned out to be the second most intense storm of the September to December period in terms of central pressure. Figure 12 shows the low, already a storm (wind 52 knot or greater), approaching Great Britain, with gale to storm force winds actually extending west to the Newfoundland and Labrador coast. Further deepening to 940 mb occurred in the next 24 hours, a drop of 31 mb. Figure 13 is a Meteosat 7 infrared satellite image of the storm near maximum intensity. The center of this very intense low is well defined by ring clouds around an "eye" near 60N 01E. The highest sustained wind was from buoy 62166 at 57N 2E, which reported a southwest wind of 70 kts at 0300 UTC 25 December. Buov 63113 (61N 1.7E) reported a lowest pressure of 937.6 mb (27.69 in) at 1300 UTC 25 December. Among ships, the strongest wind report was a southwest wind of 63 kts from the Mark C (8PNL) in the English Channel near 50N 03W at 0000 UTC 25 December. The ship ZCBJ6 (name unknown) encountered seas up to 13 meters (42 feet) near 49N 08W at 1800 UTC 24 December.

As the main storm system moved to the north, two significant secondary developments occurred along the front to the south (Figure 12, parts 2 to 4). The first, shown near 47N 31W in the second part of Figure 12, intensified to 981 mb as it moved inland over northern France at 0600 UTC 26 December, and is shown in the third part of Figure 12 on the eastern edge of the chart. The second, near 43N 40W at 1200 UTC 26 December, is shown in the fourth part of Figure 12 slamming into France 30 hours later with a pressure of 963 mb, a drop of 41 mb. The Mark C

(**8PNL**) reported a north wind of 65 kts at 48N 5W as this system was moving ashore. These two fast-moving systems produced extensive wind damage inland as they moved into France.

Finale

Figure 14 shows an explosive development of a storm off the East Coast, the final event of the vear. The formation of a massive upper low and trough near the East Coast helped fuel this development. The three 500 mb charts in Figure 14 show two short wave troughs merging off the East Coast. The surface low is shown deepening by 26 mb in the first 24 hours and another 47 mb in the second 24 hour period. The resulting storm east of Greenland with 929 mb (27.43 in.) central pressure was the most intense of the four-month period, not only for the North Atlantic, but for both oceans. The ship 3FFE8 (name not known) near the center reported a southwest wind 70 kts near 59N 35W at 1200 UTC 31 December, 12 hours after the storm reached peak intensity.

References

Sienkiewicz, J. and Chesneau, L., Mariner's Guide to the 500-Millibar Chart (Mariners Weather Log, Winter 1995).

Bancroft, G., *Marine Weather Review, April to August 1999* (Mariners Weather Log, December 1999).↓



Marine Weather Review North Pacific Area—September to December 1999

George P. Bancroft Meteorologist Marine Prediction Center

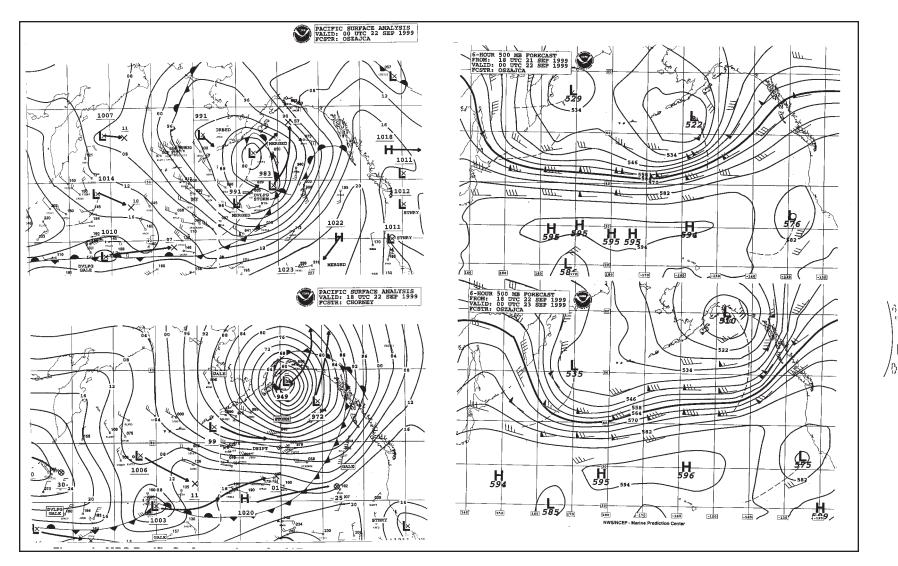
The main storm track across the North Pacific for most of September was from near Japan northeastward into the Gulf of Alaska and southwest mainland Alaska. By late September, as the season advanced into fall, storm developments became more intense. The two most significant storms occurred in the latter half of September, with the second or stronger event illustrated in Figures 1 and 2.

The first storm formed from the merger of gale centers from the Bering Sea and from south of the Aleutians on 16 September. This formed a storm in the southwest Gulf of Alaska with central pressure of 968 mb at 1200 UTC 17 September. The system strengthened to 962 mb just south of Kodiak Island, before moving into southwest Alaska and weakening that same day. Ship 3FLU7 (name not available) reported a southwest wind of 60 kts and seas of 11 meters (35 feet) at 1200 UTC 17 September near 52N 156W (south of the center), while the Hyundai Explorer (3FTG4) just to the south had a west wind of 50 kts. The World Spirit (ELWG7) east of the center at 1800 UTC 17 September, reported a south wind of 40 kts and seas of 9 meters (31 feet).

The second storm followed a similar track. It formed on a front near 49N 151W 22 September (in

the first surface analysis at 0000 UTC) and deepened by 34 mb in the following 18 hours. The central pressure reached 949 mb at maximum intensity in the northern Gulf of Alaska. This was the second most intense system in the North Pacific for this fourmonth period, qualifying as a meteorological "bomb." The series of two 500-mb charts in Figure 1 show a strong 500-mb jet stream of 105 kts and associated short wave trough supporting this development (See Mariner's Guide to the 500-Millibar Chart in References section). The resulting low pressure system near the Alaska coast became vertically stacked to 500 mb by 0000





RI

Marine Weather Review

Figure 1. MPC Pacific Surface Analyses for 00 UTC and 18 UTC 22 September 1999; 500-Mb analysis charts (actually 6 hour computer model forecast) for 00 UTC 22 September and 00 UTC 23 September 1999.




Figure 2. GOES10 infrared satellite image of Gulf of Alaska storm valid 15 UTC 22 September 1999. Also see Figure 1.

April 2000 41



North Pacific Area Continued from Page 39

UTC 23 September and started to weaken. Figure 2 is a GOES-9 infrared satellite image of the storm at 1500 UTC 22 September near maximum intensity, revealing a well-defined center at 59N 146W. The highest wind reported from a ship was a west wind of 45 kts from the Sealand Explorer (WGJF) located at 51.5N 150.2W at 1800 UTC 22 September. The vessel reported seas of 9 meters (31 feet). The Chevron Mississippi (WXBR) also reported 9 meter seas, along with a west wind of 35 kts, near 55N 149W at 0000 UTC 23 September. The wind at buoy 46003 (53N 146W) was southwesterly at 41 kts with gusts to 58 kts at 0900 UTC 22 September after the center passed. The Northern Lights (WFJK) reported a pressure of 951.5 mb at 58N 149W as the center passed nearby at 1800 UTC 22 September.

The storm track shifted south in October, and was directed toward the eastern Gulf of Alaska and the British Columbia coast. What may have been the strongest storm in terms of reported seas in the fourmonth period occurred off the U.S. Pacific Northwest coast late in October. This system was also the most intense for October in terms of central pressure. Figure 3 depicts the development of this storm from a frontal wave of low pressure at 42N 159W. The storm is shown at maximum intensity, 959 mb (28.29 in.), near 46N 135W at 1800 UTC 27 October in the second part of Figure 3. The

third part of Figure 3 is a 500 mb chart valid 0000 UTC 27 October showing a vigorous short wave trough and 85 kt jet stream supporting this development. Pressure dropped 28 mb between 1200 UTC 26 October and 1200 UTC 27 October. Satellite-sensed winds for this area indicated wind up to 70 kts at 0300 UTC 27 October. The buoy 46006 at 40N 138W south of the center reported a west wind of 50 kts with gusts to 68 kts at 1500 UTC 27 October (buoys provide 8-minute averages for wind). Seas at the buoy rose from 10 meters (34 feet) to 16 meters (53 feet) in the three-hour period ending at 1500 UTC 27 October. In Figure 3, the ships Taiko (LAOT4) and 3FIO7 (name not available) were off Vancouver Island at 1800 UTC 27 October reporting east winds of 50 kts, the strongest wind reported. Figure 4 is an infrared satellite image of the storm at maximum intensity, showing extensive deep frontal cloudiness north and east of the center and some frontal clouds wrapping around the center.

This storm then weakened before moving inland near Vancouver Island on October 28. On October 29, another storm developed and took a course more northward toward the southeast panhandle of Alaska. Figure 5 shows this system as it reached storm strength (52 kts) before moving inland. There were two noteworthy ship reports from the **Sealand Kodiak (KGTZ)**—a southeast wind of 60 kts near the warm front at 1200 UTC 29 October, and a southwest wind of 70 kts in the tight pressure gradient south of the center at 0000 UTC 30 October.

In November and early December, some of the low pressure systems went northeast into the Bering Sea. One of these, developed east of Japan and moved into the Bering Sea on November 6. attaining a central pressure of 960 mb near 55N 178E at 1800 UTC 6 November. The Sealand Endurance (KGJX) reported near 51N 178W south of the center with west winds of 55 to 60 kts at 0600 and 1800 UTC 6 November. This system moved east and weakened, redeveloping as a gale on 8 November.

The strongest of these Bering Sea storms had tropical origins. Typhoon Gloria passed south of Japan on 15 November and turned northeast, merging with a polar front and the developing storm depicted in the first surface analysis of Figure 6 east of Japan. By 0000 UTC 17 November the developing storm had absorbed Gloria and deepened by 34 mb to form the storm in the western Bering Sea shown in the second analysis of Figure 6. The central pressure deepened to 940 mb (27.76 in.) in the central Bering Sea (third surface analysis in Figure 6), the lowest pressure of the year in the North Pacific. The ship Ever Union (3FFG7) reported a pressure of 949.0 mb with east wind of 38 kts north of the center near 59N 176E at 0000 UTC 18 November. At 1800 UTC 18 November the Arctic Sun (ELQB8) reported a southwest



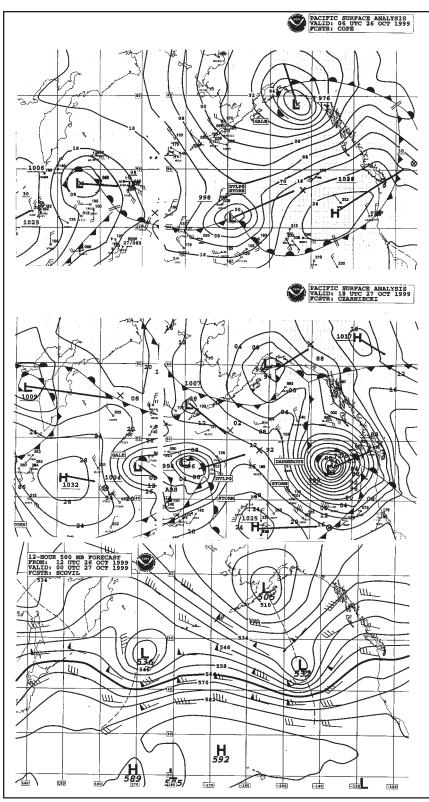


Figure 3. MPC Pacific Surface Analyses valid 06 UTC 26 October and 18 UTC 27 October 1999; 500-Mb chart (12 hour computer model forecast) valid 00 UTC 27 October, or halfway between valid times of surface charts.

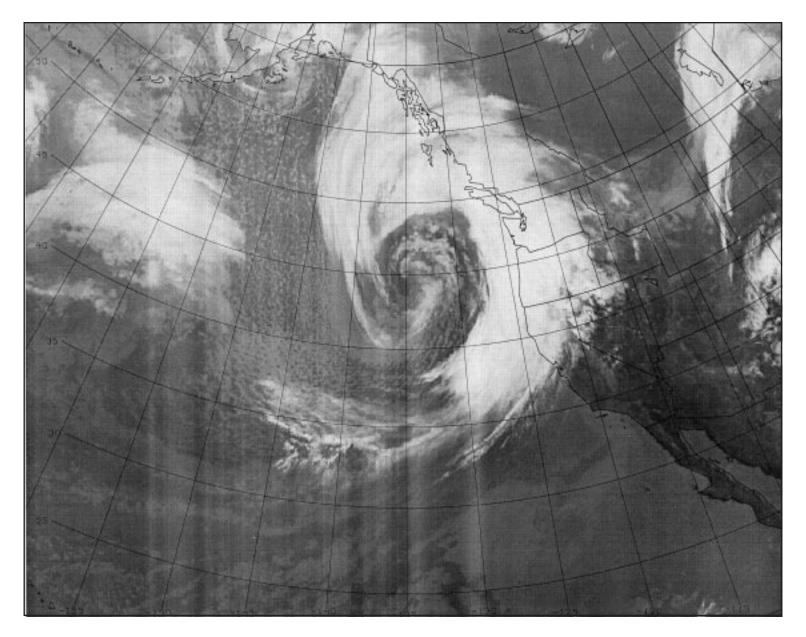


Figure 4. GOES10 infrared satellite image of intense storm off U.S. West Coast valid 18 UTC 27 October 1999. Valid time is same as that of second surface analysis in Figure 3.

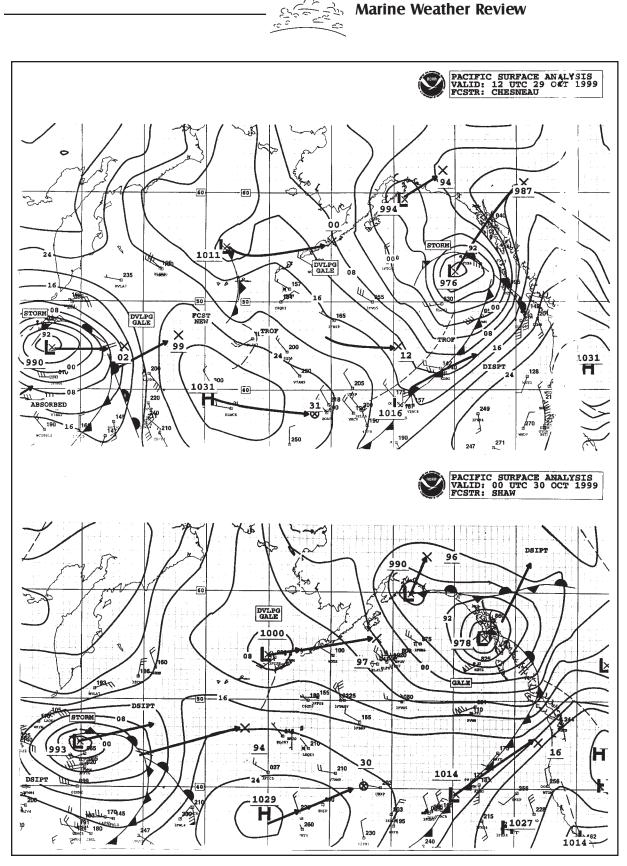


Figure 5. MPC Pacific Surface Analyses valid 12 UTC 29 October and 00 UTC 30 October 1999.





Figure 6. MPC Pacific Surface Analyses valid at 00 UTC November 16, 17, and 18, 1999; 500-Mb analysis charts (actually 6 hour computer model forecasts) valid 00 UTC November 17 and 18, 1999, and third surface analyses.



Marine Weather Review

Figure 7. Composite of GOES10 and GMS infrared satellite imagery valid 1145 UTC 17 November 1999. Also see Figure 6.

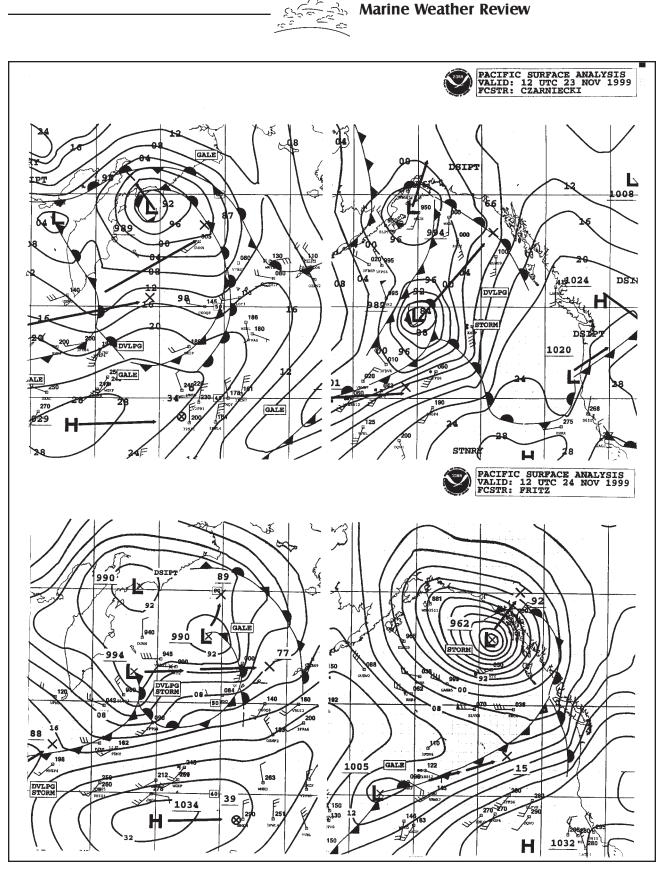


Figure 8. MPC Pacific Surface Analysis charts valid 12 UTC November 23 and 24, 1999.

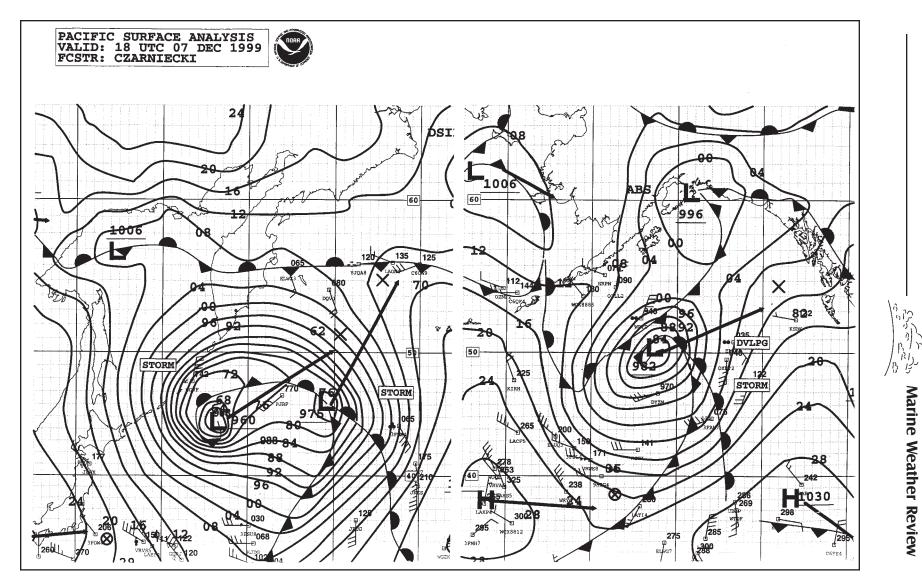


Figure 9. MPC Pacific Surface Analysis valid 18 UTC 7 December 1999.

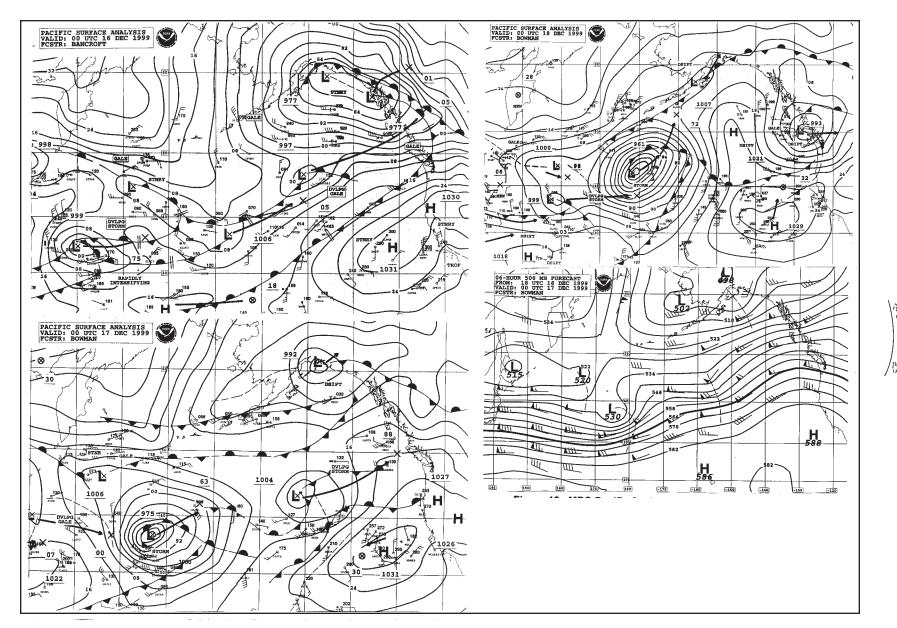


Figure 10. MPC Pacific Surface Analysis charts valid 00 UTC December 16, 17, and 18, 1999; 500-Mb analysis (6 hour computer model forecast) valid 00 UTC 17 December 1999. Valid time of 500-Mb chart is same as that of second surface analysis.

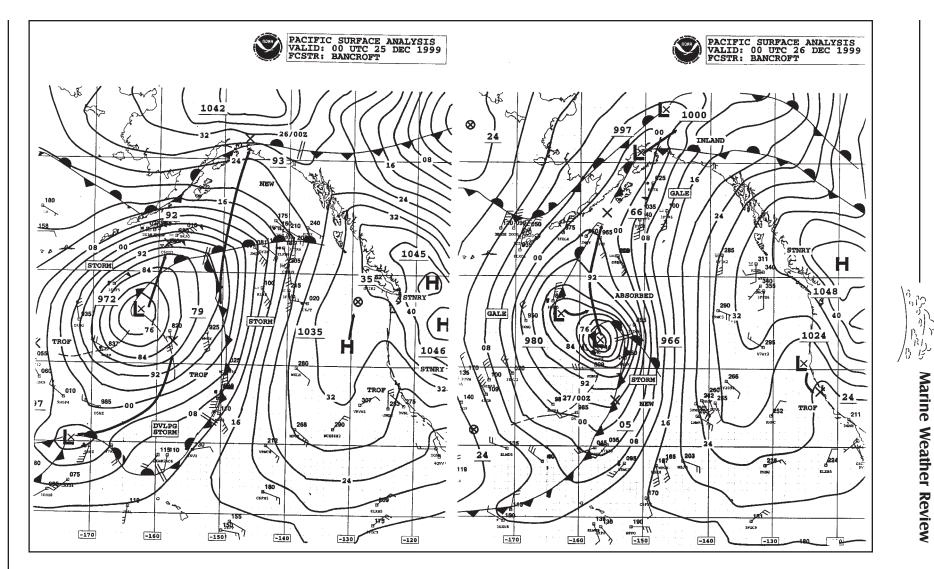


Figure 11. MPC Pacific Surface Analysis charts valid 00 UTC December 25 and 26, 1999.



Marine Weather Review

Figure 12. GOES10 infrared satellite image of storm in Figure 11, valid 06 UTC 26 December 1999, or six hours later than valid time of second surface analysis of Figure 11.

North Pacific Area Continued from Page 42

wind of 55 kts at 54N 174W. From 0000 UTC to 0600 UTC 18 November, there were several ships south of the central Aleutians reporting winds of 40 to 45 kts and seas up to 11 meters (35 feet). In the Bering Sea the **Niitaka Maru (JBGY)** had west winds 45 to 50 kts and seas to 11 meters (35 feet) near 55N 168W on 19 November. The storm moved to the Gulf of Alaska and weakened on 19 November, but storm force winds persisted until 20 November south of the center.

Also as indicated in Figure 6, this energetic upper air pattern supported a second storm south of the Gulf of Alaska. This system originated south of 30N near 170E and reached a maximum intensity of 965 mb at 0000 UTC 17 November. Although smaller and less intense then the system to the west, it had a strong pressure gradient around the south and west sides. Maximum winds were at least 55 kts as reported from the **Chesapeake Bay (DIOB)** northwest of the center at 0000 UTC 17 November. The **President Adams (WRYW)** reported a southwest wind of 45 kts and seas



North Pacific Area Continued from Page 52

of 14 meters (44 feet) near 43N 143W at 0000 UTC 18 November, the highest seas reported in this storm. This system weakened as it moved east, but still produced south winds up to 55 kts near the British Columbia coast at 0600 UTC 19 November. The infrared composite satellite image (Figure 7) shows this storm and the Bering Sea storm near maximum intensity.

Another storm developed on 23 November, and Figure 8 shows the final 24 hours of development to maximum intensity (962 mb). A "bomb", it's central pressure dropped 25 mb (0.74 in.) in the 24 hour period ending at 0000 UTC 24 November. The **Sealand Kodiak (KGTZ)** is shown in Figure 8 south of the center with a 75 kt southwest wind at 0000 UTC 24 November. The **Star Harmonia (LAGB5)** reported a west wind 55 kts at 53N 144W 1800 UTC 23 November.

In early December two more strong systems formed northeast of Japan and moved toward the western Aleutians and southern Bering Sea before turning east and weakening. One of these formed a compact 960 mb center near the Kurile Islands at 1800 UTC 07. Ship data was scarce, but at 0000 UTC 08 December Tower Bridge (ELJL3) reported northeast winds of 61 kts at 50N 157E and seas of 8.5 meters (28 feet). Twelve hours later, the ship C6QF (name not available) reported a southeast wind of 55 kts near 54N 175W.

The Pacific Sandpiper (GDRJ)

reported the highest seas, 12 meters (38 feet) near 34N 151E at 0000 UTC 08 December, and northwest wind of 50 kts.

A blocking high developed by mid-December over the Bering Sea, forcing the main storm track south to the latitude of Japan. During the third week of December strong high pressure at the surface and aloft formed near the West Coast, deflecting low pressure systems coming from the west northward into the Gulf of Alaska. The most significant of these developed as shown in Figure 10, east of Japan, over a two-day period ending at 0000 UTC 18 December, as the system reached maximum intensity. It developed hurricane force winds southwest of the center. The **Nedlloyd Yantian (ELUC3)** encountered a west wind 65 kts near 34N 175E. Six hours later the same ship reported a northwest wind of 85 kts. Satellite sensed winds confirmed these wind speeds. The ship **DQVM** (name not available) reported a west wind 60 kts and seas of 12 meters (39 feet) at 33N 180E. The 500 mb chart in Figure 10 valid for 0000 UTC 17 December shows the strong short wave trough and jet supporting this storm development, and the blocking high mentioned earlier. The upper ridge shown near 130W strengthened after the gale center near Vancouver Island (third surface chart) moved inland.

This storm and others that followed late in the month were forced north by the building high pressure to the east. Figure 11 shows one of these storms at 972 mb heading north toward western Alaska where it weakened. Several ships reported winds of 45 to 55 kts in the southwest Gulf of Alaska. The **Jinsei Maru** (**JNNB**) reported from near 54N 160E with a northeast wind of 55 kts at 1800 UTC 24 December. Seas were reported up to 8 meters (27 feet).

The final significant storm of this period was a smaller but more potent low that formed near 30N 173W (Figure 11). The second surface analysis in Figure 11 shows the storm near maximum intensity absorbing the old system to the northwest. This system had deepened an impressive 14 mb (0.41 in.) in the preceding 6 hours. At 0000 UTC 26 December, the Sealand Liberator (KHRP) reported a west wind 60 kts at 42N 157W after passage of the center, and seas of 8 Meters (26 feet). To the east the Stellar Image (3FDO6) at 45N 151W reported a south wind of 55 kts and seas of 12 meters (39 feet). By 1200 UTC 26 December the center was in the Gulf of Alaska and beginning to weaken, but the Westwood Marianne (C6QD3) east of the center reported a south wind 45 kts and seas of 12.5 meters (41 feet). Figure 12 is a GOES 10 infrared satellite image of this storm at maximum intensity, with central pressure of 963 mb. Deep frontal clouds wrap around the west and south sides. The strong ridge at the surface and aloft to the east (denoted by the relatively cloud-free dark area) is shown forcing the storm north.

Marine Weather Review



Marine Weather Review Tropical Atlantic and Tropical East Pacific Areas—September through December 1999

Dr. Jack Beven National Hurricane Center Daniel Brown Tropical Analysis and Forecast Branch Tropical Prediction Center Miami, Florida

I. Introduction

The last four months of 1999 were busy for the Tropical Prediction Center (TPC). Above normal hurricane activity occurred in the tropical Atlantic, with belownormal activity in the eastern Pacific. As the hurricane season closed, winter weather systems produced several gale events in the Atlantic and Gulf of Tehuantepec in the Pacific.

II. Gulf of Tehuantepec Wind Events

Strong northerly wind events or surges are regular occurrences in the Gulf of Tehuantepec during the late fall and winter months. The winds pose a significant hazard to mariners, especially those in smaller fishing vessels in and near the Gulf. Over the last few years, improved remote sensing technologies, such as scatterometer and Special Sensor Microwave Imager (SSM/I) data, have made it easier for forecasters to monitor the development and progress of Tehuantepec events.

The Gulf of Tehuantepec is a unique geographical area located just south of the Isthmus of Tehuantepec. The Isthmus is a narrow land area, about 120 nm wide, between the Gulf of Mexico and the tropical Pacific Ocean. The unique feature is the Chivela Pass, a 20 nm wide gap in the 2000-3000 meter high Sierra Madre range. The pass, which is 250 meters above sea level, allows strong northerly winds to be funneled from the Gulf of Mexico into the tropical Eastern Pacific.

Gulf of Tehuantepec wind events develop when strong high pressure builds over the eastern and central United States and the Gulf of Mexico. As pressures build over

the western Gulf of Mexico, a strong pressure gradient develops along the northeast side of the Sierra Madres. The result is cold dense air funneling into the Gulf of Tehuantepec (Stumpf, 1975) through the Chivela Pass. As the northerly wind surge moves through the Gulf of Tehuantepec, the wind direction changes to northeast or sometimes east, and the surge can extend several hundred nautical miles downwind. The events can last several days, and several events reach gale force each season. Stronger Tehuantepec events can produce winds as high as 50 to 60 kts. Sea heights in the Gulf of Tehuantepec are somewhat limited due to the small fetch, but sea heights can build significantly well offshore in the pacific ocean.

From a marine forecaster's point of view, Tehuantepec events are



usually easily forecast, but there are occasional difficulties. Global forecast models generally do well in predicting the start of an event, but they do not always get the intensity right. Experience with previous events can be very helpful in forecasting the strength of similar events when the numerical models get it wrong. There is a lack of marine surface data in the area. Ship observations in or near the Gulf are sporadic, although they are a great asset when available. Fortunately, satellite scatterometer (ERS-2 and OuikScat) and SSM/I data have become available in near real time and are great diagnostic and forecasting tools for Tehuantepec events. Figure 1 shows an example of a QuikScat overpass of a Tehuantepec event at 1220 UTC 8 February 2000. The data indicate an area of 30 to 40 kt northerly winds over the Gulf. At approximately the same time, the **Koeln Express** reported northerly winds of 38 kts and 40 kts at 1200 and 1500 UTC respectively (providing ground truth verification of the satellite data).

Since the waters are rather shallow in the Gulf of Tehuantepec, the strong winds produce upwelling and entrainment of subsurface water into the surface layer (Steenburgh et al. 1998). This can significantly cool the sea surface temperature in and downwind of the Gulf. Observations indicate sea surface temperatures (SSTs) can cool by as much as 8C in only a few hours (Steenburgh et al., 1998). During an event in November 1999, the Bonn Express reported hourly SST observations during a northwest-tosoutheast traverse across the Gulf. At 1000 UTC 6 November, the ship reported a 30C SST along the Mexican coast just west of the Gulf. Six hours later, the ship was in the core of the strong winds reporting northerly winds of 36 kts and a 22C SST. By 0100 UTC November 7, the ship had exited the Gulf and reported northwest winds of only 5 kts and the SST back to 30C. This example not only highlights the changes in SST, but also how hourly ship observations in such situations are critical to the marine forecaster.

During the 8-9 February 2000 event mentioned above, the Koeln **Express** provided three-hourly observations during its southeastto-northwest traverse of the Gulf. At 0600 UTC 8 February, the ship reported an SST of 28C and northwest winds of 10 kts. Six hours later, the ship reported northerly winds of 38 kts and an SST of 20C. By 2100 UTC the ship was west of the Gulf with the SST at 25C and the winds at 10 kts. Just after this event, infrared satellite imagery clearly detected the large area of upwelling and cooling which had occurred. A seven-day composite SST chart (Figure 2) ending 10 February indicates SSTs on either side of the Gulf of about 28C with 21-22C SSTs in the middle of the Gulf. The upwelling and cooling causes locally higher concentrations of phytoplankton which results in increased fishing productivity (Steenburgh et al,

1998; Stumpf, 1975). Another effect of the upwelling is the formation of stratus and sea fog over the area of cool SSTs. These have been observed in the days following an event as warmer and humid air moves north over the cool sea surface. While satellite imagery indicates the fog can be quite dense, the areal coverage is usually small.

In summary, Gulf of Tehuantepec wind surges are interesting events which are enhanced by the local geography. The events can be hazardous to smaller marine vessels during the often-produced gale-force winds. The events not only affect the winds, but also significantly reduce sea surface temperatures in the area. Hopefully, future Gulf of Tehuantepec events will be better understood. monitored, and forecast thanks to timely ship reports and scatterometer/microwave imager technology.

III. Significant Weather of the Period

<u>A. Tropical Cyclones:</u> Hurricane Dennis was ongoing in the Atlantic at the start of the period. Ten other tropical cyclones developed over the Atlantic during the period, including five hurricanes, two tropical storms, and three tropical depressions. Three of the hurricanes (Floyd, Gert, and Lenny) reached Category 4 status (winds of 114 to 135 kts) on the Saffir-Simpson Hurricane Scale (SSHS). Three tropical cyclones



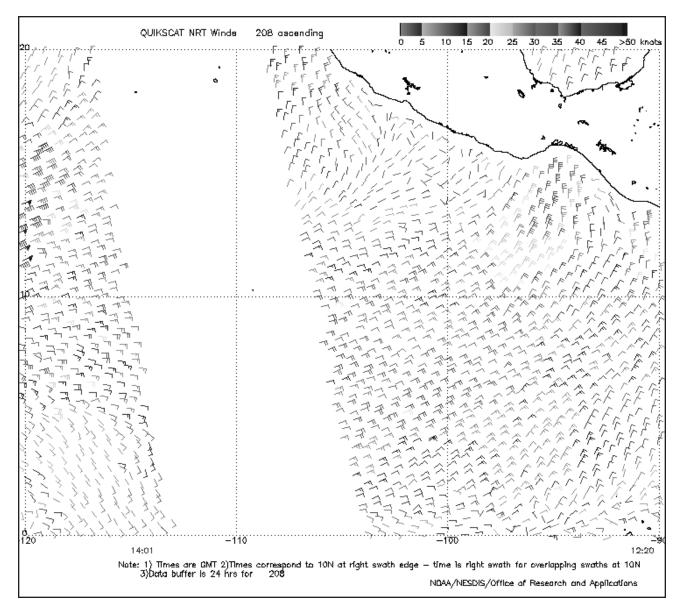


Figure 1. QuikScat scatterometer data for 1220 UTC and 1401 UTC 8 February 2000. Image courtesy of NOAA/ NESDIS/Office of Research and Applications.

formed over the eastern Pacific basin, including two hurricanes and one tropical storm.

<u>1. Atlantic</u>

Hurricane Dennis: At the start of the period, Dennis was stalled

about 110 nm east of Cape Hatteras, North Carolina (Figure 3). An erratic drift would persist into 2 September. A combination of vertical wind shear and cooler, drier air weakened Dennis to a tropical storm on 1 September. The 45 kt storm began a southward drift late on 2 September, followed by a northwestward turn the next day. This motion continued on 4 September, bringing the center of Dennis to the North Carolina coast just east of Harkers Island at 2100 UTC that day. Some re-intensification occurred as the storm approached the coast and sustained winds at landfall were estimated at 60 kts. Dennis moved west-northwest into central

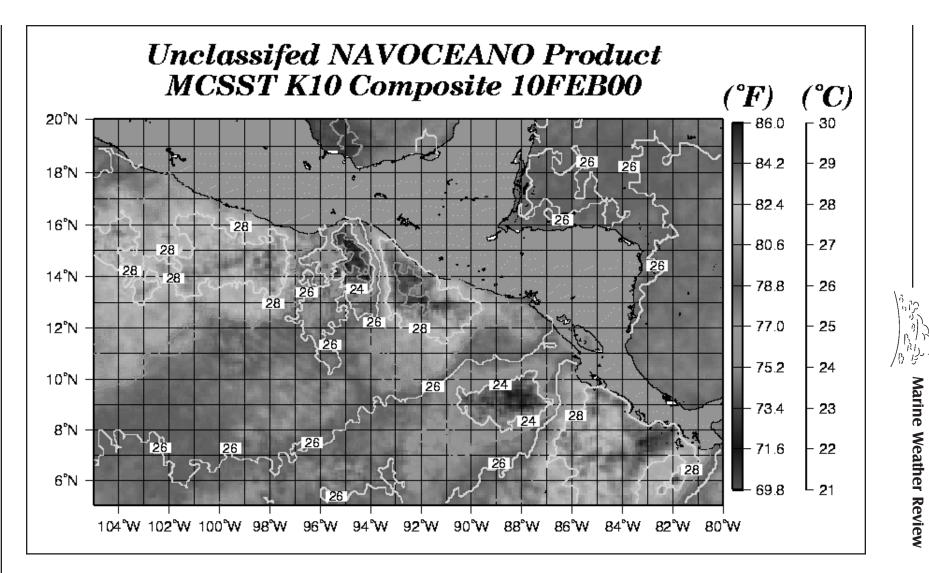


Figure 2. Sea surface temperature analysis for the Gulf of Tehuantepec, 10 February 2000. Isotherms in degrees Celsius. Image courtesy of the U.S. Naval Oceanographic Command.



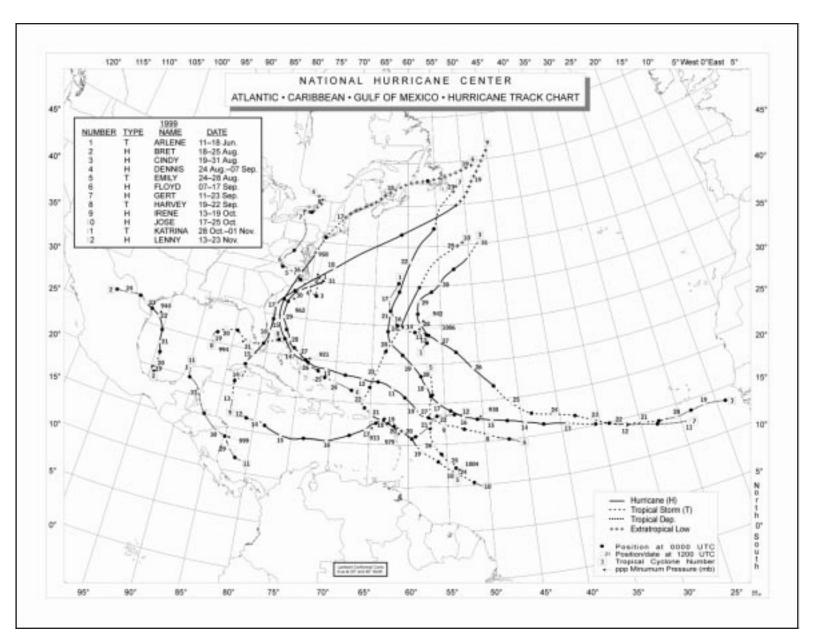


Figure 3. Atlantic hurricane and tropical storm tracks of 1999.

ر Marine Weather Review



North Carolina on 5 September and weakened to a depression. The cyclone then moved erratically northward through the mid-Atlantic states until becoming extratropical over northern New York on 7 September.

The landfall of Dennis caused tropical-storm force winds over portions of eastern North Carolina and coastal southeastern Virginia. Langley Air Force Base, Virginia, reported 45 kt sustained winds with gusts to 66 kts, while Cherry Point Marine Corp Air Station, North Carolina, reported 41 kt sustained winds with gusts to 53 kts.

Dennis continued to affect shipping in this period (ship observations included in Table 1). The **OOCL Friendship** reported 45 kt winds on 2 September, and a 993.6 mb pressure. The **Mette Maersk** also reported 45 kt winds. The **Hoegh Dene** passed close to the center, reporting 40 kt winds and a 987.3 mb pressure.

Four deaths were reported in Florida due to high surf generated by Dennis. The estimated damage in the United States is \$157 million.

Tropical Depression Seven: A

tropical wave interacting with a monsoon-type wind flow spawned a tropical depression on 5 September about 65 nm east-southeast of Tampico, Mexico. The cyclone moved northwestward and made landfall near La Pesca, Mexico the next day. It dissipated over land on 7 September.

Although satellite and radar data indicate the depression was near tropical storm strength as it made landfall, there are no reports of damage or casualties.

Hurricane Floyd: A large tropical wave moved westward off the coast of Africa on 2 September. It gradually organized and became a tropical depression on 7 September about 850 nm east of the Lesser Antilles (Figure 3). The depression became Tropical Storm Floyd the next day as it moved west-northwestward. Floyd did not reach hurricane strength until 10 September, when it turned northwestward and continued this motion into 11 September. Maximum sustained winds on this day varied between 85 and 95 kts.

Floyd turned westward on 12 September and strengthened rapidly. Maximum sustained winds increased to 135 kts on 13 September (Figure 4) with an aircraft-measured minimum pressure of 921 mb at 1121 UTC. This made Floyd a strong Category 4 hurricane on the Saffir-Simpson Hurricane Scale. Floyd turned west-northwest on 14 September and weakened slightly before passing over Eleuthera and the Abaco island group in the Bahamas. This was followed by a gradual northward turn on 15 September and a north-northeastward motion on 16 September, which brought the center of Floyd to the North Carolina coast at Cape Fear around 0630 UTC that

day. Some further weakening occurred before landfall, and Floyd was a Category 2 hurricane when it crossed the coast. It weakened to a tropical storm later on 16 September while near the New Jersey coast, and it became extratropical over New England the next day. Extratropical Floyd crossed the Canadian Maritime and Atlantic provinces before merging with another low on 19 September.

Floyd possessed a large circulation that affected much of the western Atlantic and the United States eastern seaboard. Hurricane-force winds occurred over portions of the Bahamas, as well as portions of eastern North Carolina. The strongest reported winds on land were sustained 83 kts with gusts to 106 kts near Topsail Beach, North Carolina. Additionally, tropical storm-force winds affected the remainder of the U.S. coast from central Florida to New Hampshire, as well as many other islands in the Bahamas.

Many ships encountered the outer portions of Floyd (ship observations included in Table 2). The **Ever Gaining** reported 60 kt winds at 1800 UTC 16 September, while the **Heidelberg Express** reported 50 kt winds and a 993.3 mb pressure at 0000 UTC 17 September. The Coastal Marine Automated Network (C-MAN) station at **Frying Pan Shoals**, North Carolina, reported sustained winds of 86 kts over a 20 minute



Ship	Date/Time (UTC)	Lat. (N)	Lon. (W)	Wind dir/speed (deg/kt)	Pressure (mb)
Stonewall Jackson	02/0000	33.5	75.1	300/36	1010.0
Trojan Star	02/0000	36.8	70.7	110/38	1010.1
Shanghai Senator	02/0900	37.6	75.1	040/35	1011.0
V2PE1	02/1200	35.0	72.1	200/43	1005.2
OOCL Friendship	02/1800	34.1	74.7	300/45	999.2
V2PE1	02/1800	35.6	72.9	140/42	1004.5
OOCL Friendship	02/2100	34.1	73.5	200/45	993.6
Chemical Pioneer	03/1500	34.3	76.3	320/40	1004.7
Hoegh Dene	04/1800	34.4	75.6	150/40	987.3
Mette Maersk	04/1800	35.4	74.4	110/45	1002.9

Table 1. Selected ship observations of tropical storm force or greater winds associated with Hurricane Dennis, 1 through 7 September 1999.

period with gusts to 97 kts at 0512 UTC 16 September, and a 958.7 mb pressure at 0600 UTC. Additionally, the eye of Floyd passed over NOAA **buoy 41010** located about 105 nm east-northeast of Cape Canaveral. The buoy reported 72 kt sustained winds with gusts to 91 kts at 0700 UTC 15 September and a 939.6 mb pressure two hours later. The buoy also reported 17 meter (54 ft) seas.

The combination of Floyd and a frontal system produced widespread heavy rains over portions of the mid-Atlantic States and New England. The resultant flooding was responsible for much of the \$3-\$6 billion estimated damage in the U.S. Fifty-seven deaths were blamed on Floyd, 56 in the U.S. (primarily from inland freshwater flooding) and one in the Bahamas.

Hurricane Gert: A tropical wave that moved off the west coast of Africa on 10 September organized into a tropical depression about 140 nm south of the Cape Verde Islands the next day (Figure 3). The system moved west-northwest on 12 September as it became a tropical storm, and this motion persisted for the next four days. Gert reached hurricane strength on 13 September and an estimated peak intensity of 130 kts on 16 September. Some fluctuations in intensity occurred on 17 September as Gert turned northwest. This motion continued for two days as

the hurricane maintained 105 to 115 kt winds. Gert turned northnorthwest on 20 September (Figure 5) and north-northeast on 21 September, passing about 115 nm east of Bermuda. The hurricane continued north-northeast and weakened to a tropical storm on 23 September, becoming extratropical later that day just southeast of Newfoundland.

Bermuda reported 65-70 kt sustained winds with gusts to 76 kts on 21 September. Gert, like Floyd, had a large circulation that affected many ships (observations included in Table 3). The **Liberty Wave** reported 60 kt winds at 0900 UTC 22 September, and drifting **buoy 44521** reported a






Figure 4. GOES-8 visible image of Hurricane Floyd at 1845 UTC 13 September 1999 just past its peak intensity of 135 kt. Image courtesy of CIMMS University of Wisconsin.



Table 2. Selected ship observations of tropical storm force or greater winds associated with Hurricane Floyd, 7-17 September 1999.

Ship	Date/Time (UTC)	Lat. (N)	Lon. (W)	Wind dir/speed (deg/kt)	Pressure (mb)
Elandsgracht	08/1500	19.0	52.6	070/39	1011.1
Husky Racer	09/1500	16.6	55.4	180/45	1005.5
Northern Progress	12/1800	24.9	63.1	130/58	1009.3
Sea Lynx	13/0000	24.5	69.9	040/45	994.8
Sea Lynx	13/0600	25.6	70.5	040/52	998.5
CCNI Potrerillos	13/1200	24.9	53.1	170/37	1013.9
Sea Lynx	13/1200	27.0	71.0	090/52	1002.9
Sealand Developer	13/1800	19.5	74.7	360/50	994.0
Sealand Crusader	13/1800	21.3	66.9	135/35	1009.5
Copacabana	14/0000	30.6	74.3	070/50	1001.0
El Yunque	14/0900	22.0	73.5	180/35	998.2
lver Pride	14/1500	26.7	70.6	120/37	1009.2
SHIP	15/0300	30.3	74.3	100/45	1006.5
Hong Kong Express	15/1200	28.9	73.8	130/47	1003.5
Koningsgracht	15/1200	30.6	74.0	120/38	1004.4
Jeb Stuart	16/0000	31.5	75.4	160/46	N/A
Jeb Stuart	16/0600	31.2	75.2	200/41	1001.0
SHIP	16/0600	36.8	73.0	140/36	1006.8
La Seine	16/1200	32.0	72.5	200/36	1007.2
Ever Gaining	16/1800	34.7	72.2	190/60	1005.0
Mayaguez	16/1800	32.1	72.3	210/52	1009.6
SHIP	16/2100	36.6	69.5	180/47	1007.0
Heidelberg Express	17/0000	40.4	70.8	140/50	993.3
SHIP	17/0000	36.6	68.4	190/40	1009.5
Endurance	17/0000	36.0	68.5	190/46	1009.7

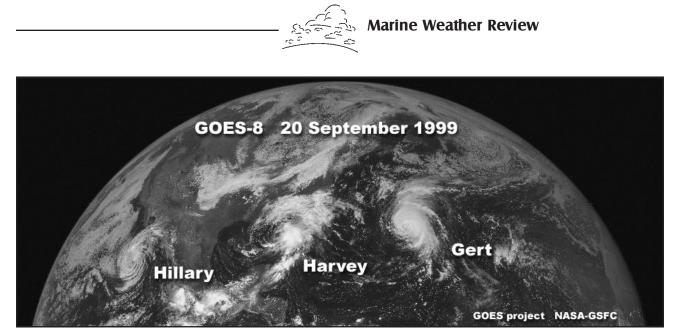


Figure 5. GOES-8 visible image of Hurricanes Gert (right) and Hilary (left) and Tropical Storm Harvey (center) on 20 September 1999. Image courtesy of NASA-Goddard Space Flith Center, data from NOAA GOES.

964.6 mb pressure at 0000 UTC 23 September.

Although there are no reports of damage or casualties from the winds and rains of Gert, large swells reportedly generated by the hurricane caused two deaths on the Maine coast.

Tropical Storm Harvey: A tropical wave that moved off the west coast of Africa on 4 September moved into the western Caribbean on 16 September. It gradually organized as it moved northwest and became a tropical depression over the eastern Gulf of Mexico on 19 September (Figure 3). The cyclone turned east-northeastward and reached tropical storm strength on 20 September (Figure 5). Harvey turned east-southeast on 21 September as it reached a peak intensity of 50 kts and a minimum pressure of 994 mb. The storm

turned eastward and made landfall later that day near Everglades City, Florida. It then moved eastnortheastward and merged with an extratropical cyclone forming off the southeast U.S. coast on 22 September.

Harvey produced tropical-storm force winds over the eastern Gulf of Mexico and southern Florida (ship observations included in Table 4). The **Liberty Sun** reported 47 kt winds at 1800 UTC 20 September and a 1000.5 mb pressure. Additionally, the C-MAN station at Molasses Reef, Florida, reported 47 kt sustained winds with gusts to 59 kts at 1743 UTC 21 September.

There are no reports of casualties from Harvey. The estimated damage in the United States is \$15 million.

Tropical Depression Eleven: A tropical wave which moved off the west coast of Africa on 22 September spawned a broad low over

the northwest Caribbean Sea on 30 September. Further development was slow as the system moved westward, and the low took until 4 October to become a tropical depression over the Bay of Campeche about 120 nm eastnortheast of Veracruz, Mexico. The cyclone meandered erratically through its lifetime, which ended on 6 October when it merged with a trough about 130 nm northeast of Veracruz.

Ship and aircraft observations indicated gale-force winds over the western part of the system on 6 October. These appear to have been associated with a wind surge moving southward over the western Gulf of Mexico.

Although this depression was poorly organized, it contributed to widespread and prolonged heavy rains over the Mexican states of Puebla, Tabasco, and Veracruz. The Mexican government reported



Table 3. Selected ship observations of tropical storm force or greaterwinds associated with Hurricane Gert, 11-23 September 1999.

Ship	Date/Time (UTC)	Lat. (N)	Lon. (W)	Wind dir/speed (deg/kt)	Pressure (mb)
Polar Chile	17/1800	18.1	53.4	160/46	1009.0
Maracas Bay	17/2100	19.5	52.8	130/40	1010.8
1 st Lt. Alex Bonnyman	18/0000	18.1	54.3	150/40	1010.0
Arctic Goose	18/1800	22.5	54.6	170/55	1006.2
Tiber	18/1800	23.1	54.1	120/52	1013.0
UAZV	19/0000	26.0	59.0	050/49	1002.6
UAZV	19/0600	26.2	58.1	080/49	997.3
Drifting Buoy 41521	20/0000	26.2	61.2	350/36	964.6
Cape Vincente	20/1200	27.4	65.3	000/37	1003.2
Ltc. Calvin P. Titus	20/1800	23.0	60.2	220/44	1009.0
Cape Vincente	20/1800	26.1	64.5	330/37	999.4
ARCO Sag River	20/2200	26.3	56.7	180/35	1010.0
ARCO Sag River	21/0000	26.2	57.2	210/35	1010.9
Bess	21/1800	31.2	56.9	170/36	1011.5
Liberty Wave	22/0900	35.3	56.6	180/60	1005.6
Drifting Buoy 41505	22/1100	38.5	59.6	N/A	967.9
3FSN8	22/1200	43.9	60.2	090/40	1009.3
Westerburg	22/1800	43.3	57.4	110/35	1002.5
WASX	22/1800	44.0	59.6	090/37	1003.0
Buoy 44141	22/2100	42.1	56.2	100/52	981.2
Argonaut	22/2200	36.4	56.9	190/35	1007.0
WASX	23/0000	44.0	59.6	040/36	997.0
Mayview Maersk	23/0000	45.0	49.8	130/35	1016.2
Atlantic Concert	23/0000	45.8	52.5	110/37	1010.5
Buoy 44141	23/0000	42.1	56.2	200/23	966.2
Buoy 44139	23/0200	44.3	57.4	070/37	989.9
3FPK7	23/0600	46.4	48.4	140/38	1013.6
C6IF9	23/0600	46.8	48.0	140/37	1014.6
Traviata	23/0600	47.0	50.0	120/37	1010.0
Buoy 44145	23/0600	46.7	48.7	140/42	1017.6
Buoy 44251	23/0800	46.4	53.4	130/37	986.1
Buoy 44138	23/0900	44.3	53.6	260/39	983.3

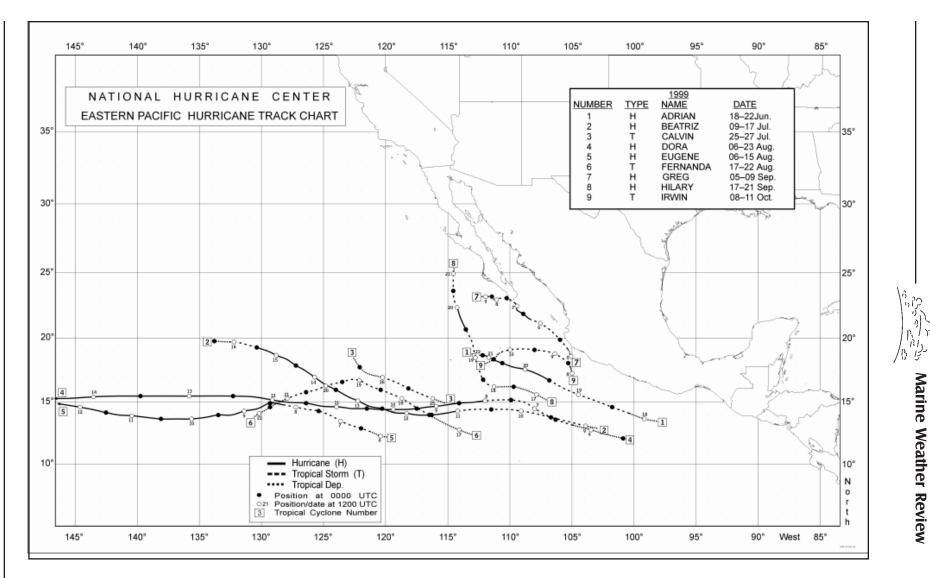


Figure 6. Eastern Pacific hurricane and tropical storm tracks of 1999.



that the resulting severe flooding was responsible for 384 deaths.

Tropical Depression Twelve: A

tropical wave that moved off the African coast on 30 September organized into a tropical depression on 6 October about 950 nm east of the Lesser Antilles. The cyclone moved generally westnorthwest until it dissipated on 8 October about 750 nm east of the Lesser Antilles. There are no reports of damage or casualties.

Hurricane Irene: A broad low pressure area developed over the southwest Caribbean Sea on 8 October. The low slowly developed at it drifted north, and a tropical depression formed just east on Swan Island, Honduras, on

13 October (Figure 3). The depression became Tropical Storm Irene later that day. Irene started an erratic north-northeast motion on 14 October that would continue for two days. Irene crossed Cuba as a tropical storm later that day, then reached hurricane intensity while crossing the Florida Straits. The center passed over the lower Florida Keys and south Florida on 15 October as a Category 1 hurricane on the Saffir-Simpson Hurricane Scale. The hurricane moved into the Atlantic and turned northward on 16 October, followed by a northeastward turn the next day. Irene accelerated northeastward on 18 October passing 40-60 nm offshore of the North Carolina Outer Banks. At this time, the hurricane reached its maximum strength with 95 kt winds and an aircraft-measured minimum pressure of 958 mb.

Irene continued rapidly northeast and became extratropical about 130 nm south-southeast of Cape Race, Newfoundland, on 19 October.

Irene produced hurricane-force winds over portions of the lower Florida Keys, and tropical-storm force winds elsewhere over the Keys, southern Florida, and western Cuba. Havana, Cuba, reported gusts to 68 kts at 2020 UTC 14 October. Big Pine Key (in the Florida keys near key West) reported sustained winds of 69 kts with gusts to 89 kts on 15 October, while Tropical-storm force gusts were also reported along parts of the North Carolina coast.

The C-MAN station at Fowey Rocks, Florida, reported 57 kt

Continued on Page 68

torm Harvey, 19-22 September 1999.						
Ship	Date/Time (UTC)	Lat. (N)	Lon. (W)	Wind dir/speed (deg/kt)	Pressure (mb)	
Liberty Spirit	19/2300	25.6	86.7	180/40	1004.0	
PFFV	20/1200	25.3	85.8	230/40	1003.2	
Sealand Consumer	20/1500	25.0	84.8	200/40	1004.8	
Liberty Sun	20/1800	25.7	85.2	210/47	1003.0	
Carnival Cruise Line	20/2200	26.2	83.6	/40	N/A	
ELXB9	21/0000	24.3	83.2	230/35	1007.0	
Tropicale	21/0600	25.7	83.6	210/40	N/A	
Liberty Sun	21/1800	25.5	79.7	210/45	1000.5	

Table 4. Selected ship observations of tropical storm force winds associated with Tropical Storm Harvey, 19-22 September 1999.



Table 5. Selected ship observations of tropical storm force or greater winds associated
with Hurricane Irene, 13-19 October 1999.

Ship	Date/Time (UTC)	Lat, (N)	Lon. (W)	Wind dir/speed (deg/kt)	Pressure (mb)
U.S. Navy Minesweeper	15/1300	24.5	80.5	125/50	996.3
Sealand Peformance	15/2100	25.0	80.1	190/35	992.5
Columbus Canterbury	16/0000	26.3	79.6	080/49	995.0
Columbus Canterbury	16/0300	26.0	79.6	140/65	996.2
Sealand Peformance	16/0300	27.1	79.8	080/50	995.8
Maersk Colorado	16/0600	26.1	77.8	160/42	1001.1
Majesty of the Seas	16/1100	26.0	78.1	180/39	1005.0
Sealand Spirit	16/1200	28.9	79.1	050/68	997.5
SHIP	16/1200	30.7	76.1	110/36	1013.5
Newark Bay	16/1500	26.3	78.5	200/35	1004.0
Overseas New Orleans	17/0000	30.5	77.4	090/54	1003.0
SHIP	17/0000	27.6	76.4	170/38	1006.5
3FFM8	17/1200	28.9	77.2	180/34	1006.0
Zim Jamaica	17/1800	31.0	76.7	150/40	1004.0
SHIP	18/0000	29.8	79.6	260/34	1005.0
Galaxy Ace	18/0600	33.8	72.3	170/47	1001.5
Star Skarven	18/0600	34.7	73.4	180/49	995.3
City of Alberni	18/0600	34.1	73.2	170/56	994.0
SHIP	18/0600	30.7	79.5	270/35	1006.0



sustained winds with gusts to 73 kts at 2200 UTC 15 October. Irene also affected many ships (observations included in Table 5). The **Sealand Performance** reported a 992.5 mb pressure from the Florida Straits at 2100 UTC 15 October. The **Columbus Canterbury** reported 65 kt winds in the Florida Straits at 0300 UTC 16 October.

No deaths are directly attributed to Irene, although eight deaths in Florida were indirectly related to the storm (five people were electrocuted from downed wires, and three people drowned in their cars when swept by floodwaters into drainage canals). Damage estimates in the U.S. are \$800 million. No damage estimates are available from Cuba.

Hurricane Jose: A tropical wave which moved off the west coast of Africa on 8 October organized into a tropical depression on 17 October about 600 nm east of the southern Windward Islands (Figure 3). Moving west-northwestward, the cyclone became Tropical Storm Jose the following day. Jose turned northwestward and reached hurricane intensity the following day, then it again moved west-northwestward on 20 October as it reached a peak intensity of 85 kts. This motion brought the center near or over Antigua, St. Martin, and St. Barthelemy on 20-21 October. The cyclone turned northwest and weakened to a tropical storm on 21 October, recurving to the northnortheast the next day. A gradual acceleration and intensification occurred on 23 October, and Jose regained hurricane status on 24 October. This was short-lived, as Jose weakened to a tropical storm before becoming extratropical about 400 nm south of Cape Race on 25 October.

Jose brought hurricane-force winds to Antigua and St. Martin, and tropical storm force winds to most of the other Leeward and Virgin Islands. Antigua reported 70 kt sustained winds with gusts to 89 kts at 1523 UTC 20 October, and a minimum pressure of 982.0 mb at 1600 UTC. Ships generally avoided Jose, as the only significant observation was a 44 kt wind and 1005 mb pressure from the **9HII6** (name unknown) at 1200 UTC 24 October.

Two deaths are blamed on Jose, one in Antigua and one in St. Maarten. Damage is reported to be minor to minimal with no monetary figures available.

Tropical Storm Katrina: A broad area of low pressure formed over the western Caribbean Sea on 22 October. The system slowly organized and became a tropical depression on 28 October about 150 nm east of Bluefields, Nicaragua (Figure 3). The cyclone moved northwest and became a 35 kt tropical storm just before making landfall near Puerto Cabezas, Nicaragua, early on 30 October. Katrina continued northwest across Honduras and the Gulf of Honduras as a tropical depression, then dissipated over

the Yucatan Peninsula on 1 November.

There are no reports of damage, casualties, or tropical-storm force winds associated with Katrina.

Hurricane Lenny: Yet another broad area of low pressure formed over the southwest Caribbean on 8 November. As with its predecessors, development was slow and the low did not become a tropical depression until 13 November (Figure 3). The depression became Tropical Storm and then Hurricane Lenny the next day while moving eastward. A general, and very unusual, eastward motion continued into 16 November as maximum sustained winds varied between 70-85 kts. An eastnortheastward turn and steady intensification occurred late on 16 November, and Lenny reached a peak intensity of 135 kts while passing just southeast of St. Croix the next day. The aircraft-measured minimum pressure was 933 mb. The forward motion slowed to a drift near St. Maarten on 18 November, followed by a southeastward motion the next day as the cyclone weakened to a tropical storm. Lenny turned northeastward on 20 November, followed by an eastward turn the next day as it weakened to a depression. The eastward motion continued until Lenny dissipated on 23 November about 600 nm east of the Leeward Islands.

Lenny affected many ships (selected observations included in



Table 6). The most significant ship report was from the **V7BV7** (name unknown), which reported 50 kt winds and a 996.6 mb pressure at 0000 UTC 17 November. Lenny also brought hurricane-force winds to portions of the Virgin and Leeward Islands, and tropicalforce winds to other northeastern Caribbean islands. St. Maarten reported a minimum pressure of 972.1 mb at 1730 UTC 18 November, and 73 kt sustained winds with gusts to 90 kts at 0200 UTC 19 November.

Seventeen deaths were associated with Lenny, including 3 in Dutch St. Maarten, 2 in Colombia, 5 in Guadeloupe, 1 in Martinique, and 6 offshore. Two of the offshore deaths occurred when the sailing yacht **VIDAR** was lost in the southern Caribbean. Damage in the U.S. Virgin Islands and Puerto Rico is estimated at \$330 million. While considerable damage occurred on other islands affected by Lenny, no monetary damage figures are available.

The size, intensity, and unpredictable (unclimatological) motion of Lenny caused unusual problems for mariners in the central and eastern Caribbean. Many towns and harbors in the Lesser Antilles are built on the west sides of islands to protect them from strong easterly winds and waves. Lenny created strong westerly winds and waves throughout the region which affected the towns and harbors, contributing to the deaths and damage mentioned above.

2. Eastern Pacific

Hurricane Greg: Part of the tropical wave that spawned Atlantic Tropical Storm Emily moved into the eastern Pacific on 31 August. This system developed into a tropical depression just offshore from Manzanillo, Mexico on 5 September, becoming Tropical Storm Greg later that day (Figure 6). The cyclone tracked northwestward and reached minimal hurricane strength the next day. At that time, Mexican coastal radar data indicated that Greg had an eye. Strong vertical wind shear weakened Greg to a tropical storm before it made landfall over Cabo San Lucas, Mexico, on 7 September. It then tracked west-northwestward and dissipated about 150 nm westnorthwest of Cabo San Lucas on 9 September.

Greg produced heavy rains over portions of western and northwestern Mexico, with nearly 9 inches in Manzanillo, 8 inches in Colima, and 5 inches in the Islas Marias. Reports from the Mexican government indicate the associated flooding caused two deaths. San Jose Del Cabo, Mexico, reported 35 kt sustained winds with gusts to 40 kts and a 995 mb pressure at 2100 UTC 7 September. The ship Hume Highway reported 42 kt winds and a 1006.5 mb pressure at 1800 UTC 5 September, which was the basis for upgrading Greg to a tropical storm.

Hurricane Hilary: Hilary formed from a tropical wave that left the African coast on 29 August and moved into the eastern Pacific on 11-12 September. The wave organized into a tropical depression about 280 nm south-southwest of Manzillo, Mexico, on 17 September (Figure 6). It became a tropical storm the next day while moving west-northwestward. Hilary turned north-northwestward on 19 September and became a 65 kt hurricane the next day (Figure 5). The cyclone eventually dissipated about 130 nm west of central Baja California on 22 September.

Few ships encountered Hilary, and the only significant surface observation from Hilary was from the **Salus**. It reported 37 kt winds about 120 nm from the center at 0000 UTC 1320 September.

Tropical Storm Irwin: The tropical wave which spawned Tropical Depression Eleven in the Bay of Campeche produced disturbed weather near Acapulco, Mexico, on 5 October. This system slowly organized and formed into a tropical depression on 8 October about 125 nm southsouthwest of Manzanillo, Mexico (Figure 6). The cyclone moved northwestward and became a tropical storm later that day. Irwin turned west-northwestward the following day as it reached an estimated peak intensity of 50 kts. The cyclone passed near Socorro Island on 10 October as a weakening depression, and it dissipated the following day about 350 nm



southwest of the southern tip of Baja California.

The **Lincoln Spirit** reported 45 kt winds at 1800 UTC 9 October, which is the only known observation of tropical storm force winds. There are no reports of damage or casualties.

B. Other Significant Events:

1. Atlantic, Caribbean, and Gulf of Mexico

Southwest Gulf of Mexico Gale of 20-22 October: A cold front moved southeastward into the northwest Gulf of Mexico on 19 October. The front became stationary on 20 October from the Florida big bend (Apalachee Bay) across the central Gulf to the Bay of Campeche. High pressure built over Texas and the Gulf of Mexico northwest of the front. The strongest pressure gradient was over the southwest Gulf of Mexico just west of the cold front. At 1200 UTC 20 October, a gale warning was issued for the southwest Gulf. At 0000 UTC 21 October, the President Arthur reported 48 kt winds in the extreme southwest Bay of Campeche. This was confirmed by an ERS satellite scatterometer pass from 1646 UTC 20 October, which showed 40-45 kt winds in the area. Gale conditions continued until 0000 UTC 22 October, when the high pressure over Texas weakened and the stationary front began to dissipate.

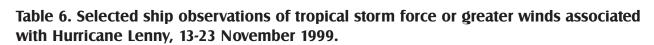
Eastern Atlantic Gale of 17-19 November: On 15 November, a 1006 mb low developed near 20N 51W at the tail end of a central Atlantic cold front and trough. The low moved east-northeastward at 15 kts for the next two days. By 1200 UTC 17 November the low was a 1010 mb gale near 22N 41W. Although the central pressure of the newly developed gale center had actually risen, strong high pressure over the northeast Atlantic helped create a tight pressure gradient over the northeast quadrant of the gale center. As the low drifted northward over the next two days, several ships reported 30-35 kt winds. The Jarikaba, reported 34 kt winds at 0000 UTC 18 November. The Foylebank observed 6 meter (19 ft) combined seas including a 5 meter (16 ft) southeast swell at 1800 UTC 18 November. The gale weakened by 0600 UTC 19 November, but moderate to strong southeast winds continued across the area for the next two days.

Western Atlantic Gale of 19-21 November: During 19-21 November, a large area of 20-30 kt northeast winds covered much of the western Atlantic in response to the pressure gradient between weakening Tropical Storm Lenny over the extreme northeastern Caribbean and strong high pressure over the northern Atlantic. Late on 19 November, a small gale area developed from 25N to 30N between 63W and 67W. At 0000 UTC 20 November. the Polar Ecuador reported northeast winds of 33 kts within the gale area.

Twelve hours later, the area of gale force winds expanded and shifted slightly eastward and was located north of 25N between 60W and 68W. Gale conditions ended at 0600 UTC 21 November as Lenny continued to weaken and the pressure gradient relaxed. However, moderate to strong northeast to east winds continued over the western Atlantic for several days.

Eastern Atlantic Gale of 25 November - 2 December: A large and complex low pressure system, elongated northeast-southwest and with multiple centers, formed in the eastern Atlantic on 23 November. By 1200 UTC 25 November the low pressure system intensified and consolidated into a 998 mb gale center near 30N 43W. The gale center drifted southeastward for the next two days. The Kansas Trader traversed the affected area and provided several observations of gale force winds along 31N between 35W and 45W. These included 34 kts at 0600 UTC 26 November and 40 kts at 1200 UTC 28 November. The gale center drifted southward to near 25N 38W on 28 November and began to show some subtropical cyclone characteristics, including thunderstorms near the center and in a band over the eastern semicircle. This somewhat organized convection continued for the next few days. However, it never became concentrated enough near the center to call the system a subtropical or tropical storm, and the strongest winds remained well north of the center.





Ship	Date/Time (UTC)	Lat. (N)	Lon. (W)	Wind dir/speed (deg/kt)	Pressure (mb)
Eemsgracht	15/0900	14.0	81.8	300/37	1006.5
CGM Saint Exupery	15/1500	13.4	78.8	280/37	1005.0
Crown Princess	15/1500	16.6	74.5	120/39	1001.0
Boree	16/0000	13.9	72.7	220/40	998.2
Schackenborg	16/0000	14.3	71.9	160/37	998.5
Boree	16/0300	13.9	73.0	230/44	999.8
Schackenborg	16/0600	13.5	72.1	270/45	999.0
lver Explorer	16/1200	12.6	71.4	250/39	1005.6
Duhollow	16/1200	12.7	71.2	250/35	1003.6
V7BV7	17/0000	14.7	67.6	210/50	996.6
Libra Buenos Aires	17/0300	14.6	70.0	290/41	1006.0
Maasdam	18/2100	15.8	62.8	200/41	1005.0
Dawn Princess	20/0000	15.7	62.4	270/38	1002.0
MOBILE	20/1200	15.7	59.1	210/35	1009.5



The gale center moved westward and then northwestward on 28-29 November and was centered near 26N 43W at 1200 UTC November 30. The system weakened early on 2 December and merged with a cold front near 30N 50W on 3 December.

Caribbean Gale of 2-4 Decem-

ber: A strong cold front moved off the east coast of the United States and into the western Atlantic on 30 November. The front gradually weakened as it moved into Puerto Rico and the Virgin Islands on 2 December. A strong 1032 mb high over the southeast United States was building over the western Atlantic and Caribbean northwest of the front. The combination of the unusually strong high and lower surface pressures over South America created a strong pressure gradient across the portions of the central and eastern Caribbean. At 1200 UTC 2 December a gale warning was issued for a small section of the north central Caribbean. Within the area near the Mona Passage, VRWB8 (name unknown) reported a northeast wind of 32 kts and combined seas of 5 meters (16 feet). The high moved eastward into the Atlantic on 3 December and the gale area was expanded to most of the Caribbean from 69W to 80W. The high weakened and gale conditions ended by 1200 UTC 4 December. However, as the weakened high remained over the western Atlantic, moderate to strong northeast to east winds

continued across much of the central and eastern Caribbean for the next few days.

Atlantic Gale of 9-12 December:

On 6-7 December a weakening stationary front was located across the central Atlantic. By 1200 UTC 8 December a 1012 mb low developed along the front near 26N 51W. The low moved northnortheastward and slowly strengthened over the next 24 hours. By 1800 UTC 9 December the low became a 1000 mb gale center near 30N 50W. Two ships near 30N 40W reported gale force winds at 0000 UTC 10 December. The Vine reported 40 kt southeast winds and the Hornbreeze observed 34 kt easterly winds. The gale center moved slowly northeastward and at 1200 UTC 10 December it was near 31N 48W with a 989 mb central pressure. Several ships within a 600 nm radius of the gale reported winds of 25-40 kts. Over the next two days, the gale center moved slowly northeastward, north of 31N, but gale conditions continued in the area until 1800 UTC 12 December. Large swells of 3 to 5 meters (10 to 15 feet) were observed over the Atlantic north of 18N between 40W and 65W. The large swells slowly subsided and decreased to around 2.5 meters (8 feet) on 15 December.

Other events: The broad low that spawned Tropical Depression Eleven produced an area of gale force winds over portions of the central and western Gulf of Mexico (well removed from the center) on 3-4 October. Early on 27 October, a marginal gale center developed northeast of the Bahamas and moved rapidly northeast. The center moved north of 31N toward Bermuda early on 28 October. Between 25-28 November, another low developed and deepened about 300 nm north of Puerto Rico, and briefly became a gale as it drifted north-northwest. The system weakened on 27 November, but re-intensified as it moved north of 31N near Bermuda on 28 November.

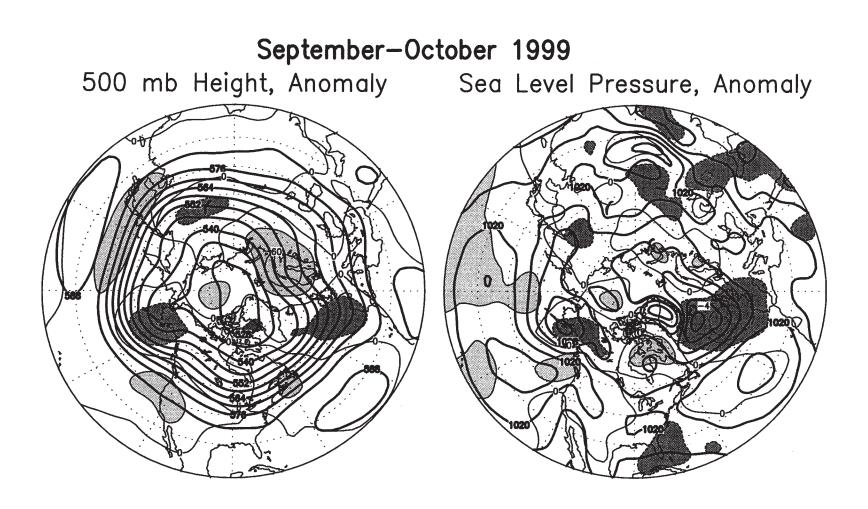
2. Eastern Pacific

Six gale events occurred in the Gulf of Tehuantepec during the period. The first event of the 1999 fall season occurred on 20-23 October. The longest event during the period lasted 5 days and occurred from 27 November through 2 December. Other events occurred on 3-4 November, 6-8 November, 6-7 December, and 25-28 December. One cold front produced a brief period of gale force wind near 30N 140W on 11-12 November.

IV. References

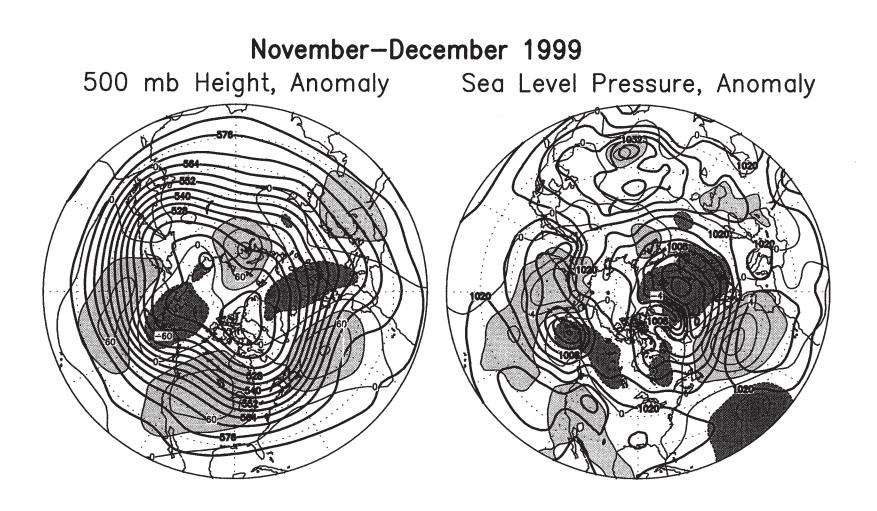
Steenburgh, J.W., D.M. Schultz, B.A. Colle, 1998: The Structure and Evolution of Gap Outflow over the Gulf of Tehuantepec, Mexico. *Mon. Wea. Rev*, **126**, 2673-2691.

Stumpf, H.G., 1975: Satellite Detection of Upwelling in the Gulf of Tehuantepec, Mexico. J. Phys. Ocean., **5**, 383-388.



The chart on the left shows the two-month mean 500-mb height contours at 60 m intervals in solid lines, with alternate contours labeled in decameters (dm). Height anomalies are contoured in dashed lines at 30 m intervals. Areas where the mean height anomaly was greater than 30 m above normal have light shading, and areas where the mean height anomaly was more than 30 m below normal have heavy shading

The chart on the right shows the two-month mean sea level pressure at 4-mb intervals in solid lines, labeled in mb. Anomalies of SLP are contoured in dashed lines and labeled at 2-mb intervals, with light shading in areas more than 2 mb above normal, and heavy shading in areas in excess of 2 mb below normal.



The chart on the left shows the two-month mean 500-mb height contours at 60 m intervals in solid lines, with alternate contours labeled in decameters (dm). Height anomalies are contoured in dashed lines at 30 m intervals. Areas where the mean height anomaly was greater than 30 m above normal have light shading, and areas where the mean height anomaly was more than 30 m below normal have heavy shading

The chart on the right shows the two-month mean sea level pressure at 4-mb intervals in solid lines, labeled in mb. Anomalies of SLP are contoured in dashed lines and labeled at 2-mb intervals, with light shading in areas more than 2 mb above normal, and heavy shading in areas in excess of 2 mb below normal.



Rendezvous with Mitch The Strongest October Hurricane Ever in the Atlantic Basin

James A. Eberwine Meteorologist National Weather Service Forecast Office Mt. Holly, Nnew Jersey

Editors Note: At its peak on 26 October 1998, hurricane Mitch's maximum winds were estimated to be 155 knots, making it a category 5 hurricane on the Saffir-Simpson Hurricane Scale. The estimated death toll from Mitch was just under 10,000 people, mainly in Honduras and Nicaragua.

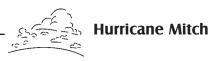
After 26 years of talking about, studying, and teaching hurricane preparedness, I had an opportunity to fly onboard aircraft N43RF, one of the WP-3D planes operated by NOAA's Aircraft Operations Center (AOC) at McDill Air Force Base, Tampa, Florida. I was beginning to think that such an experience of flying through an actual hurricane would elude me for the remainder of my career. My interests in hurricanes were stimulated in 1976 when I had the occasion to fly with Dr. Neil Frank, then director of the National Hurricane Center (NHC), as he took pictures of the New Jersey and Delaware coastlines while remarking about the construction

of homes and build up taking place.

As each new hurricane season rolled around, and a tropical storm formed in the Atlantic Basin, the cries from my colleagues were, "Jim, this could be IT!" Then, after listening to the hurricane forecasters at National Hurricane Center/Tropical Prediction Center discussing this dangerous late season hurricane, after plotting Mitch's position on our six- by four-foot magnetic plotting board, after broadcasting the latest bulletins all night over the NOAA weather radio and returning home following my fourth midnight shift, the call finally came. At 0930 A.M. 26 October. "IT" was soon to become a reality!

Several others were to be a part of this flight. Professor Stan Gedzelman, a university scientist from the City College of New York (CCNY), John Gamache, a lead project scientist from the Hurricane Research Division (HRD), and Rob Rogers a post doctoral student from HRD.

We arrived at McDill AFB around 11:30 am and were escorted into the Aircraft Operations Centers' hangar which housed several aircraft, including the latest research platform, the sleek looking Gulfstream IV-SP high altitude jet (G-IV). As I reached the second floor of the hanger bay area, I glanced at the white fuselage gleaming in the noontime sun sitting on the tarmac. It was N43RF, my chariot into Hurricane Mitch. By 12:45 pm, room 205 was abuzz as the project scientists were handing out and discussing the assignments. Mission 981027I1 was going to conduct a modified "Eyewall Vertical Motion Structure Experiments" (EVMSE) in Hurricane Mitch. This experiment was part of the "1998 Hurricane Field Program Plan," a progression of experiments that were conducted throughout the hurricane season. Knowing that previous analysis



Hurricane Mitch Continued from Page 75

"confirmed the results of the flight level study in that the EYEWALL contained the strongest and largest updrafts," this was going to be a very interesting flight to say the least. I spent the last few minutes chatting with several people and going over the latest bulletins from the National Hurricane Center which indicated that there had been some weakening, but not much.

Prior to departing, we went over important safety issues. The very first directive we were given by one of the pilots was to pay particular attention to the "fasten seat belt" sign, especially when it is illuminated, but that we could walk around when it wasn't lit. There was also a bell and an announcement that it was time to buckle-up. He showed us how to get into our three-point shoulder and lap harness. We were also instructed how to properly put on the life vest in the event the aircraft had to "ditch." "Ditching" is when the plane is forced to land in the water because of mechanical or other problems. I refused to even think that this would be a viable option, especially when the seas under the hurricane were heaped up and rough, and the winds 150 miles an hour or more. Finally, we were shown the exit doors and the quickest and safest way to get to them. It was time to taxi!

The four engines roared as N43RF climbed at 300 meters (1,000 feet)

per minute on our outbound leg in search of its assigned altitude of 7,500 meters (23,000 feet). The seat belt sign went out and you could hear metal striking the floor of the aircraft as we freed ourselves from the harnesses. This was a maneuver that I would repeat many, many times during the flight. Once free, I was able to walk throughout the aircraft. The forward area was made up of a series of workstations with an isle between them about the same width that you would find in an MD-80 commercial aircraft. The primary positions at the computer consisted of the Lead Project, Cloud Physics, Radar/Doppler, Dropsonde, and C-band scatterometer/Stepped-Frequency Microwave Radiometer Scientists. The navigator sits aft and starboard of the cockpit.

The middle section had one computer. The computer was where the scientist launching the dropsondes (an instrument which measures pressure, temperature, and humidity while it descends on a parachute) would sit. There was plenty of room to walk around in this area.

As we approached the Yucatan Channel, I noticed the sky and sea state undergoing change. I was told that we were under the Central Dense Overcast (CDO), that part of the cirrus cloud outflow that looks similar to the teeth of a buzz saw. At the lower levels I could see the swirling motion of the cumulus clouds. This was the extreme outer edge of the storm. Smooth sea conditions were changing to whitecaps, and the frequency between the waves was reduced with each passing mile.

Enjoying this new experience, I sat down to drink a cup of coffee when one of the engineers walked toward me with a screwdriver in his hand. He bent down next to my seat and with a couple of turns managed to pull up one of the floor panels. I held onto the armrest and glanced straight down to see more of the white caps and low clouds. He reached down into the well and attached a camera to a track. The belly-cam was ready. Needless to say, I made sure that I inspected my every step when leaving my seat! After tossing the coffee cup into the trash bin I walked toward the cockpit, just as I heard the tone, saw the red "seat belt" sign come on, and heard the pilot say, "It's time to buckle up."

No sooner did I fasten the harness then we were into the first "shock waves" emanating from the hurricane at ten thousand feet. I glanced down the center aisle toward the cockpit and did not see a soul walking around. The scientists were glued to their computers, and the navigator steadfastly plotting our course. I had company next to me on my right and across the aisle from me. Paul, to my right was, matter of factly, describing our encounter and other hurricanes he had flown into. Jack, across the way, was busy recording the flight with the digital camera. The anticipation



Hurricane Mitch Continued from Page 76

was mounting. The aircraft was jolted several times, but then, the turbulence subsided. I heard the pilot give the seat belts off command as he proudly proclaimed, "We are entering the eye!"

I couldn't get the harness off quick enough. What surprised me was how excited everyone in the aircraft got, but they allowed me the first glimpse at the eye and shared their window seat. This is the image that remains with you forever! The air was very still and there were low clouds within the eyewall. I looked straight up and could see breaks in the clouds overhead and the curving motion of the clouds. I tried from every vantage point to see the eye. I walked to the cockpit stopping along the way to talk with several scientists while gaping out every porthole that I could find. It was everything I imagined. Mitch was still a strong category four hurricane.

For the next several hours, we repeated 50 nm radius legs into one side of the hurricane then out the other side, dropping the Global Positioning Sondes (GPS) into the eyewall to determine the strength of the storm and measure the intense up and down drafts. It wasn't long before I realized that, even though I was not at one of the computers, I could tell exactly when the ride was going to get very rough. I continued to keep one eye on the seat belt sign, but then once belted in, I listened for the "swoosh" sound made by the

GPS tube as the scientist opened the top of the tube and prepared for another release. Shortly after release, we were into the turbulence. With each pass through the eye, the turbulence increased until we were pulling two and a half Gs, or two and a half times our body weight. As we approached the eyewall, the sound of the engines was drowned out by the wind driven rain sweeping across the fuselage as if we were in a car wash with fire hoses at each side.

As the last minutes of daylight faded, the eyewall had enveloped the island of Guanaja, and was heading directly for Roatan. The wind profile showed 131 knots seventeen miles north of the eye by this time. Hurricane Mitch had already claimed its first casualties.

We departed 10,000 for 18,000 feet. The mission called for a few more GPS sondes through the eyewall at approximately 500 mb. As you ascend, the eye opens up and the thunderstorms tilt away from the core. The passes through the eyewall were still turbulent, but the frequency and magnitude had subsided. It is similar to an ocean swell wave decaying the farther away you get from the generating force. The temperature dropped and it wasn't long before the rain turned to ice. You could hear it striking the aircraft, but only for a short time. The work complete, we headed for home, not really knowing that parts of Central America were soon to become a "Meteorological Crime Scene," The Deadliest Atlantic Hurricane since 1780.

On the return flight, the mood was one of excitement, but at the same time subdued. As one scientist said, after I asked him how rough this flight was, "I'd much rather be here than at the mercy of this storm on the ground," and he was right.

On the way back I rode in the cockpit. A carpet of bright lights welcomed the P3 as it descended to Tampa Bay. The day was ending just as it had begun, on a beautiful weather note under the clear skies of Tampa. But tonight. I knew the difference a few hundred miles had made. As we walked back to room 205, N43RF was being towed to the hangar. After a brief stay, it was time to return to the hotel. At 12:15 am, thirteen hours after it all began, I sat down and devoured a soggy tuna fish sandwich and chips.

As my return flight home pulled away from the gate the next day, I heard the "bong," looked up and saw the seat belt sign come on. With a gentle tug on the belt, I thought to myself, this is going to be a piece of cake!

It is with sincere appreciation, that I thank everyone that was on the flight into Mitch that day. In addition, I would like to thank :

Frank D. Marks and John Mamache of the Hurricane Research Division, James D. McFadden and Staff of the Aircraft Operations Center, Jerry Jarrell and Staff of the Tropical Prediction Center, and Gary Szatkowski and Staff of NWS Mt. Holly, New Jersey.



Voluntary Observing Ship program

Martin S. Baron National Weather Service Silver Spring, Maryland

The National Weather Service Thanks You

The National Weather Service (NWS) thanks the thousands of ships officers participating in the Voluntary Observing Ship (VOS) Program. Taking observations from aboard ship, formatting them into the Ships Synoptic Code, and transmitting them real-time is an effort worthy of our highest praise.

Ship reports continue to be of great importance to weather forecasting and climate research. Your observations provide the meteorologist with information about actual local weather conditions, and for marine areas, ships are usually the only source of such information. Ship reports are especially important for preparation of the marine surface analysis, one of the most fundamental meteorological guidance products. Most weather forecasts begin with a review of the data on the surface analysis. This analysis contains isobars (lines of equal barometric

pressure) which makes it possible to locate weather systems such as fronts, troughs, high and low pressure areas, and tropical storms. Barometric readings from ships provide the data needed to draw the isobars over marine areas. For vast expanses of ocean, the surface analysis could not be produced without ship reports.

Please continue following the weather reporting schedule for ships as best you can—REPORT WEATHER AT 0000, 0600, 1200, and 1800 UTC. This is the worldwide reporting schedule for all marine areas. There is also a 3hourly reporting schedule for vessels operating within 300 miles of named tropical storms or hurricanes, also in effect worldwide. The United States and Canada also request 3-hourly reports from within 200 miles of the United States and Canadian coastlines and from the Great Lakes. (These near shore areas suffer from a severe shortage of data.)

A Word About Data Accuracy

Great care must be taken at all times to ensure the accuracy of your data. Make sure your equipment is properly calibrated. Sea water thermometers should be calibrated annually and checked at every opportunity. If your vessel has an anemometer, the recommended interval for calibration is once every six months. Make sure the anemometer is located where the ship's superstructure will not interfere with air motion. A PMO should calibrate your barometer and barograph once every three months and check your psychrometer during every ship visit. The recommended interval between PMO ship visits is three months. When recording dry and wet bulb temperatures, take your psychrometer to the windward side of the ship.

When estimating wind speed using the Beaufort scale, some points to remember are:



Continued from Page 78

- Heavy rain and floating ice will damp down the sea surface, and can cause an underestimate of wind speed.
- When wind speed is increasing or decreasing, there is a lag time before any changes occur to the sea surface.
- Wind blowing against the tide or against a strong current will cause a greater than normal sea-disturbance, and may result in an overestimate of wind speed. On the other hand, wind blowing in the same direction as the tide or current will result in a smaller sea-disturbance than normal, and could cause an underestimate of wind speed.
- The presence of swell may cause more whitecaps to form, because sea waves have a greater tendency to break when superimposed on swell.

When any of these factors are present, please remember to adjust your Beaufort scale wind estimate accordingly.

NWS VOS Program Size and Scope

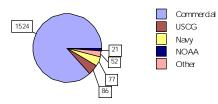
As of April 15, 2000, there were 1,760 vessels in the NWS VOS Program. This makes it the largest real-time meteorological data acquisition program in the world. (The NWS land-based Cooperative Substation Program has more observing sites, nearly 12,000, but these are mainly climate and hydrologic stations that do not report data real-time.)

The breakdown of vessels by ownership:

Commercial: 1,524 U.S. Coast Guard: 86 Navy: 77 NOAA: 21 Other: 52 (Miscellaneous, including state and University owned ships.)

United States VOS Program

Vessel Ownership



Reminder about Y2K Problem with AMVER/SEAS Software

The PKZIP.EXE and PKUNZIP.EXE version 2.03 files on many AMVER/SEAS program disks, used to archive VOS observation data, are not Y2K compliant. Performance is erratic but will usually result in the loss of archived data. A repair disk, as well as a complete new set of AMVER/SEAS software, is available from your U.S. PMO or SEAS representative. The repair disk upgrades the PKWARE files on your hard disk to version 2.50 without loss of your Administrative and AMVER files, as well as any previously collected VOS observations.

Until such time that your AMVER/SEAS software has been upgraded to include the version 2.50 of PKWARE, we request that you not attempt to archive any VOS observation data to floppy disk as this will likely result in the unrecoverable loss of data.

You can determine if you have the older version of PKWARE by looking in the SEAS4 directory. The older versions of PKZIP and PKUNZIP are dated 1993.

NOTE: This Y2K bug does not affect the real-time transmit function of the AMVER/SEAS program. Please continue to take observations and participate in the AMVER and VOS programs.

New Recruits—September through December 1999

During the four-month period September through December 1999, United States Port Meteorological Officers recruited 21 vessels into the Voluntary Observing Ship Program. Thank you for joining the program. Please make every effort to follow the weather reporting schedule. Your observations are important to the weather forecasting effort, and to your safety and well-being at sea.



Continued from Page 79

Summary of Weather Report Transmission Procedures

Weather observations sent by ships participating in the VOS program are sent at no cost to the ship except as noted.

The stations listed accept weather observations which enter an automated system at National Weather Service headquarters. This system is not intended for other types of messages. To communicate with NWS personnel, see phone numbers and e-mail addresses at the beginning of this manual.

INMARSAT

Follow the instructions with your INMARSAT terminal for sending a telex message. Use the special dialing code 41 (except when using the SEAS/AMVER software in compressed binary format with INMARSAT C), and do not request a confirmation. Here is a typical procedure for using an INMARSAT A transceiver:

- 1. Select appropriate Land Earth Station Identity (LES-ID). See table below.
- 2. Select routine priority.
- 3. Select duplex telex channel.
- 4. Initiate the call. Wait for the GA+ signal.
- 5. Select the dial code for meteorological reports, 41+.
- 6. Upon receipt of our answerback, NWS OBS MHTS, transmit the weather message starting with BBXX and the ship's call sign. The message must be ended with five periods. Do not send any preamble.
 - GA+
 - 41 +

NWS OBS MHTS

BBXX WLXX 29003 99131 70808 41998 60909 10250 2021/ 4011/ 52003 71611 85264 22234 00261 20201 31100 40803.....

The five periods indicate the end of the message and must be included after each report. Do not request a confirmation.

Land-Earth Station Identity (LES-ID) of U.S. Inmarsat Stations Accepting Ships Weather (BBXX) and Oceanographic (JJYY) Reports

Operator		Station ID				
_		AOR-W	AOR-E	IOR	POR	
COMSAT	А	01	01	01	01	
COMSAT	В	01	01	01	01	
COMSAT	С	001	101	321	201	
COMSAT	C (AMVER/SEAS)	001	101	321	201	
STRATOS/IDB	A (octal ID)	13-1	13-1	13-1	13-1	
STRATOS/IDB	A (decimal ID)	11-1	11-1	11-1	11-1	
STRATOS/IDB	В	013	013	013	013	
				<u> </u>	1 D 01	



VOS Program Continued from Page 80

Use abbreviated dialing code 41. **Do not request a confirmation**

If your ship's Inmarsat terminal does not contain a provision for using abbreviated dialing code 41, TELEX address **0023089406** may be used via COMSAT. Please note that the ship will incur telecommunication charges for any messages sent to TELEX address 0023089406 using any Inmarsat earth station other than COMSAT.

Some common mistakes include: (1) failure to end the message with five periods when using INMARSAT A, (2) failure to include BBXX in the message preamble, (3) incorrectly coding the date, time, latitude, longitude, or quadrant of the globe, (4) requesting a confirmation.

Using The SEAS/AMVER Software

The National Oceanic and Atmospheric Administration (NOAA), in cooperation with the U.S. Coast Guard Automated Mutual-assistance VEssel Rescue program (AMVER) and COMSAT, has developed a PC software package known as AMVER/SEAS which simplifies the creation of AMVER and meteorological (BBXX) reports. The U.S. Coast Guard is able to accept, at no cost to the ship, AMVER reports transmitted via Inmarsat-C in a compressed binary format, created using the AMVER/SEAS program. Typically, in the past, the cost of transmission for AMVER messages has been assumed by the vessel. When ships participate in both the SEAS and AMVER programs, the position of ship provided in the meteorological report is forwarded to the Coast Guard as a supplementary AMVER position report to maintain a more accurate plot. To obtain the AMVER/SEAS program contact your U.S. PMO or AMVER/SEAS representative listed at the back of this publication.

If using the NOAA AMVER/SEAS software, follow the instructions outlined in the AMVER/SEAS User's Manual. When using Inmarsat-C, use the compressed binary format and 8-bit X.25 (PSDN) addressing (31102030798481), rather than TELEX if possible when reporting weather.

Common errors when using the AMVER/SEAS include sending the compressed binary message via the code 41 or a plain text message via the X.25 address. Only COMSAT can accept messages in the compressed binary format. Text editors should normally not be utilized in sending the data in the compressed binary format as this may corrupt the message.

Telephone (Landline, Cellular, Satphone, etc.)

The following stations will accept VOS weather observations via telephone. Please note that the ship will be responsible for the cost of the call in this case.

GLOBE WIRELESS	650-726-6588
MARITEL	228-897-7700
WLO	334-666-5110



VOS Program Continued from Page 81

The National Weather Service is developing a dial-in bulletin board to accept weather observations using a simple PC program and modem. The ship will be responsible for the cost of the call when using this system. For details contact:

Tim Rulon, NOAA W/OM12 SSMC2 Room 14114 1325 East-West Highway Silver Spring, MD 20910 USA 301-713-1677 Ext. 128 301-713-1598 (Fax) timothy.rulon@noaa.gov marine.weather@noaa.gov

Reporting Through United States Coast Guard Stations

U.S. Coast Guard stations accept SITOR (preferred) or voice radiotelephone weather reports. Begin with the BBXX indicator, followed by the ships call sign and the weather message.

U.S. Coast Guard High Seas Communication Stations

Location	(CALL)	Mode	SEL CAL	MMSI #	ITU CH#	Ship Xmit Freq	Ship Rec Freq	Watch
Boston	(NMF)	Voice		003669991	424	4134	4426	Night ³
Boston	(NMF)	Voice		003669991	601	6200	6501	24Hr
Boston	(NMF)	Voice		003669991	816	8240	8764	24Hr
Boston	(NMF)	Voice		003669991	1205	12242	13089	Day ³
Chesapeake	(NMN)	SITOR	1097		604	6264.5	6316	Night ²
Chesapeake	(NMN)	SITOR	1097		824	8388	8428	24Hr
Chesapeake	(NMN)	SITOR	1097		1227	12490	12592.5	24hr
Chesapeake	(NMN)	SITOR	1097		1627	16696.5	16819.5	24Hr
Chesapeake	(NMN)	SITOR	1097		2227	22297.5	22389.5	Day ²
Chesapeake	(NMN)	Voice		003669995	424	4134	4426	Night ²
Chesapeake	(NMN)	Voice		003669995	601	6200	6501	24Hr
Chesapeake	(NMN)	Voice		003669995	816	8240	8764	24Hr
Chesapeake	(NMN)	Voice		003669995	1205	12242	13089	Day ²
Miami	(NMA)	Voice		003669997	601	6200	6501	24Hr
Miami	(NMA)	Voice		003669997	1205	12242	13089	24Hr
Miami	(NMA)	Voice		003669997	1625	16432	17314	24Hr
New Orleans	(NMG)	Voice		003669998	424	4134	4426	24Hr
New Orleans	(NMG)	Voice		003669998	601	6200	6501	24Hr
New Orleans	(NMG)	Voice		003669998	816	8240	8764	24Hr
New Orleans	(NMG)	Voice		003669998	1205	12242	13089	24Hr
Kodiak	(NOJ)	SITOR	1106		407	4175.5	4213.5	Night
Kodiak	(NOJ)	SITOR	1106		607	6266	6317.5	24Hr
Kodiak	(NOJ)	SITOR	1106		807	8379.5	8419.5	Day
Kodiak	(NOJ)	Voice		003669899 ¹	***	4125	4125	24Hr
Kodiak	(NOJ)	Voice		003669899 ¹	601	6200	6501	24Hr
Pt. Reyes	(NMC)	SITOR	1096		620	6272.5	6323.5	Night
Pt. Reyes	(NMC)	SITOR	1096		820	8386	8426	24Hr



Shin

Shin

VOS Program

Continued from Page 82

						Ship	Ship	
			SEL		ITU	Xmit	Rec	
Location	(CALL)	Mode	CAL	MMSI #	CH#	Freq	Freq	Watch
Pt. Reyes	(NMC)	SITOR	1096		1620	16693	16816.5	Day
Pt. Reyes	(NMC)	Voice		003669990	424	4134	4426	24Hr
Pt. Reyes	(NMC)	Voice		003669990	601	6200	6501	24Hr
Pt. Reyes	(NMC)	Voice		003669990	816	8240	8764	24Hr
Pt. Reyes	(NMC)	Voice		003669990	1205	12242	13089	24Hr
Honolulu	(NMO)	SITOR	1099		827	8389.5	8429.5	24hr
Honolulu	(NMO)	SITOR	1099		1220	12486.5	12589	24hr
Honolulu	(NMO)	SITOR	1099		2227	22297.5	22389.5	Day
Honolulu	(NMO)	Voice		003669993 ¹	424	4134	4426	Night ⁴
Honolulu	(NMO)	Voice		003669993 ¹	601	6200	6501	24Hr
Honolulu	(NMO)	Voice		003669993 ¹	816	8240	8764	24Hr
Honolulu	(NMO)	Voice		003669993 ¹	1205	12242	13089	Day^4
Guam	(NRV)	SITOR	1100		812	8382	8422	24hr
Guam	(NRV)	SITOR	1100		1212	12482.5	12585	Night
Guam	(NRV)	SITOR	1100		1612	16689	16812.5	24hr
Guam	(NRV)	SITOR	1100		2212	22290	22382	Day
Guam	(NRV)	Voice		0036699941	601	6200	6501	Night ⁵
Guam	(NRV)	Voice		003669994 ¹	1205	12242	13089	Day ⁵

Stations also maintain an MF/HF DSC watch on the following frequencies: 2187.5 kHz, 4207.5 kHz, 6312 kHz, 8414.5 kHz, 12577 kHz, and 16804.5 kHz.

Voice frequencies are carrier (dial) frequencies. SITOR and DSC frequencies are assigned frequencies. Note that some stations share common frequencies.

An automated watch is kept on SITOR. Type "HELP+" for the of instructions or "OBS+" to send the weather report.

For the latest information on Coast Guard frequencies, visit their webpage at: http://www.navcen.uscg.mil/marcomms.

- ¹ MF/HF DSC has not yet been implemented at these stations.
- ² 2300-1100 UTC Nights, 1100-2300 UTC Days
- ³ 2230-1030 UTC Nights, 1030-2230 UTC Days
- ⁴ 0600-1800 UTC Nights, 1800-0600 UTC Days
- ⁵ 0900-2100 UTC Nights, 2100-0900 UTC Days

U.S. Coast Guard Group Communication Stations

U.S. Coast Guard Group communication stations monitor VHF marine channels 16 and 22A and/or MF radiotelephone frequency 2182 kHz (USB). Great Lakes stations do not have MF installations.

The following stations have MF DSC installations and also monitor 2187.5 kHz DSC. Additional stations are planned. Note that although a station may be listed as having DSC installed, that installation may not have yet



Continued from Page 83

been declared operational. The U.S. Coast Guard is not expected to have the MF DSC network installed and declared operational until 2003 or thereafter.

The U.S. Coast Guard is not expected to have an VHF DSC network installed and declared operational until 2005 or thereafter.

STATION			MMSI #
CAMSLANT Chesapeake VA	MF/HF	_	003669995
COMMSTA Boston MA	MF/HF	Remoted to CAMSLANT	003669991
COMMSTA Miami FL	MF/HF	Remoted to CAMSLANT	003669997
COMMSTA New Orleans LA	MF/HF	Remoted to CAMSLANT	003669998
CAMSPAC Pt Reyes CA	MF/HF		003669990
COMMSTA Honolulu HI	MF/HF	Remoted to CAMSPAC	003669993
COMMSTA Kodiak AK	MF/HF	_	003669899
Group Atlantic City NJ	MF		003669903
Group Cape Hatteras NC	MF		003669906
Group Southwest Harbor	MF		003669921
Group Eastern Shore VA	MF		003669932
Group Mayport FL	MF		003669925
Group Long Island Snd	MF		003669931
Act New York NY	MF		003669929
Group Ft Macon GA	MF		003669920
Group Astoria OR	MF		003669910

Reporting Through Specified U.S. Commercial Radio Stations

If a U.S. Coast Guard station cannot be communicated with, and your ship is not INMARSAT equipped, U.S. commercial radio stations can be used to relay your weather observations to the NWS. When using SITOR, use the command "OBS +", followed by the BBXX indicator and the weather message. **Example:**

OBS + BBXX WLXX 29003 99131 70808 41998 60909 10250 2021/ 40110 52003 71611 85264 22234 00261 20201 31100 40803

Commercial stations affiliated with Globe Wireless (KFS, KPH, WNU, WCC, etc.) accept weather messages via SITOR or morse code (not available at all times).

Commercial Stations affiliated with Mobile Marine Radio, Inc. (WLO, KLB, WSC) accept weather messages via SITOR, with Radiotelephone and Morse Code (weekdays from 1300-2100 UTC only) also available as backups.

MARITEL Marine Communication System accepts weather messages via VHF marine radiotelephone from near shore (out 50-60 miles), and from the Great Lakes.



Globe Wireless

Location	(CALL)	Mode	SEL CAL	MMSI #	ITU CH#	Ship Xmit Freq	Ship Rec Freq	Watch
Slidell,	(WNU)	SITOR			401	4172.5	4210.5	24Hr
Louisina	(WNU)	SITOR				4200.5	4336.4	24Hr
Louismu	(WNU)	SITOR			627	6281	6327	24Hr
	(WNU)	SITOR			819	8385.5	8425.5	24Hr
	(WNU)	SITOR			1257	12505	12607.5	24Hr
	(WNU)	SITOR			1657	16711.5	16834.5	24Hr
Barbados	(8PO)	SITOR			409	4176.5	4214.5	24Hr
	(8PO)	SITOR			634	6284.5	6330.5	24Hr
	(8PO)	SITOR			834	8393	8433	24Hr
	(8PO)	SITOR			1273	12513	12615.5	24Hr
	(8PO)	SITOR			1671	16718.5	16841.5	24Hr
San Francisco,	(KPH)	SITOR			413	4178.5	4216	24Hr
California	(KPH)	SITOR			613	6269	6320	24Hr
	(KPH)	SITOR			813	8382.5	8422.5	24Hr
	(KPH)	SITOR			822	8387	8427	24Hr
	(KPH)	SITOR			1213	12483	12585.5	24Hr
	(KPH)	SITOR			1222	12487.5	12590	24Hr
	(KPH)	SITOR			1242	12497.5	12600	24Hr
	(KPH)	SITOR			1622	16694	16817.5	24Hr
	(KPH)	SITOR			2238	22303	22395	24Hr
	(KFS)	SITOR			403	4173.5	4211.5	24Hr
	(KFS)	SITOR				6253.5	6436.4	24Hr
	(KFS)	SITOR			603	6264	6315.5	24Hr
	(KFS)	SITOR				8323.5	8526.4	24Hr
	(KFS)	SITOR			803	8377.5	8417.5	24Hr
	(KFS)	SITOR			1203	12478	12580.5	24Hr
	(KFS)	SITOR			1247	12500	12602.5	24Hr
	(KFS)	SITOR				16608.5	17211.4	24Hr
	(KFS)	SITOR			1647	16706.5	16829.5	24Hr
	(KFS)	SITOR			2203	22285.5	22377.5	24Hr
Hawaii	(KEJ)	SITOR				4154.5	4300.4	24Hr
	(KEJ)	SITOR			625	6275	6326	24Hr
	(KEJ)	SITOR			830	8391	8431	24Hr
	(KEJ)	SITOR			1265	12509	12611.5	24Hr
	(KEJ)	SITOR			1673	16719.5	16842.5	24Hr
Delaware,	(WCC)	SITOR				6297	6334	24Hr
USA	(WCC)	SITOR			816	8384	8424	24Hr
	(WCC)	SITOR			1221	12487	12589.5	24Hr
	(WCC)	SITOR			1238	12495.5	12598	24Hr
	(WCC)	SITOR			1621	16693.5	16817	24Hr
Argentina	(LSD836)	SITOR				4160.5	4326	24Hr
	(LSD836)	SITOR				8311.5	8459	24Hr
	(LSD836)	SITOR				12379.5	12736	24Hr
	(LSD836)	SITOR				16560.5	16976	24Hr
	(LSD836)	SITOR				18850.5	19706	24Hr
Guam	(KHF)	SITOR			605	6265	6316.5	24Hr
	(KHF)	SITOR			808	8380	8420	24Hr
	(KHF)	SITOR			1301	12527	12629	24Hr
	(KHF)	SITOR			1726	16751	16869	24Hr
	(KHF)	SITOR			1813	18876.5	19687	24Hr
	(KHF)	SITOR			2298	22333	22425	24Hr
Newfoundland	(VCT)	SITOR			414	4179	4216.5	24Hr
Newfoundland							4216.5	

Continued from Page 84



Continued from Page 85

Canada (VCT) SITOR 416 4180 4217.5 24Hr (VCT) SITOR 621 6273 6324 24Hr (VCT) SITOR 622 6283.5 6329.5 24Hr (VCT) SITOR 838 8386.5 8426.5 24Hr (VCT) SITOR 838 8395 8435 24Hr (VCT) SITOR 1638 16702 16825 24Hr Cape Town, (ZSC) SITOR 408 4176 4214 24Hr South Africa (ZSC) SITOR 617 6271 6322 24Hr Cape Town, (ZSC) SITOR 11619 16692.5 16816 24Hr South Africa (ZSC) SITOR 1244 12498.5 12601 24Hr Gottenburg, (A9M) SITOR 1824 18882.5 18612 24Hr Arabian Gulf (A9M) SITOR 12373.5 12668 24Hr	Location	(CALL)	Mode	SEL CAL	MMSI #	ITU CH#	Ship Xmit Freq	Ship Rec Freq	Watch
(VCT) SITOR 632 6283.5 6329.5 24Hr (VCT) SITOR 821 8386.5 8426.5 24Hr (VCT) SITOR 821 8386.5 8426.5 24Hr (VCT) SITOR 1263 12508 12610.5 24Hr Cape Town, (ZSC) SITOR 408 4176 4214 24Hr South Africa (ZSC) SITOR 617 6271 6322 24Hr South Africa (ZSC) SITOR 818 8391.5 8431.5 24Hr South Africa (ZSC) SITOR 1244 12498.5 12601 24Hr South Africa (ASC) SITOR 1824 18882 19692.5 24Hr Arabian Gulf (A9M) SITOR 419 4181.5 24Hr Arabian Gulf (A9M) SITOR 228 1255.5 17065.5 24Hr (A9M) SITOR 626 6275.5 6326.5 24Hr	Canada								
(VCT)SITOR821838.6.58426.524Hr(VCT)SITOR12631250812610.524Hr(VCT)SITOR1638167021682.524HrCape Town,(ZSC)SITOR4084176421424HrSouth Africa(ZSC)SITOR6176271632224Hr(ZSC)SITOR161916692.51681624Hr(ZSC)SITOR161916692.51681624Hr(ZSC)SITOR16194181.5421924HrArabian Gulf(A9M)SITOR1194181.5421924HrArabian Gulf(A9M)SITOR1237.51266.524Hr(A9M)SITOR18241882.11601.224HrArabian Gulf(A9M)SITOR1237.51266.524Hr(A9M)SITOR1657.517066.524Hr(A9M)SITOR1257.51706.524Hr(A9M)SITOR1257.51681.524Hr(A9M)SITOR2282155.51620.524Hr(A9M)SITOR2282155.51620.524Hr(A9M)SITOR12911252.51681.524Hr(A9M)SITOR12911252.51681.524Hr(A9M)SITOR12911252.51681.524Hr(A9M)SITOR12911252.51681.524Hr(SAB)SITOR12911252.5									
(VCT)SITOR8388395843524Hr(VCT)SITOR12631250812610.524Hr(VCT)SITOR603167021682524HrSouth Africa(ZSC)SITOR4084176421424HrSouth Africa(ZSC)SITOR6176271632224Hr(ZSC)SITOR121412498.51260124Hr(ZSC)SITOR121412498.51260124Hr(ZSC)SITOR1824188219692.524Hr(ZSC)SITOR1824188219692.524HrArabian Gulf(A9M)SITOR4194181.5421924Hr(A9M)SITOR12373.51266824Hr(A9M)SITOR12373.51266824Hr(A9M)SITOR18853.51972624Hr(A9M)SITOR1853.51972624Hr(A9M)SITOR2282155.51620.524Hr(A9M)SITOR6266275.56326.524Hr(SAB)SITOR169116728.516851.524Hr(SAB)SITOR169116728.516851.524Hr(SAB)SITOR2666275.56326.524Hr(SAB)SITOR169116728.516851.524Hr(SAB)SITOR169116728.516851.524Hr(LFI)SITOR169116728.516851.524Hr <td></td> <td></td> <td></td> <td></td> <td></td> <td></td> <td></td> <td></td> <td></td>									
(VCT)SITOR12631250812610.524Hr(VCT)SITOR1638167021682524HrCape Town, South Africa(ZSC)SITOR6176771632224Hr(ZSC)SITOR8318391.58431.524Hr(ZSC)SITOR124412498.51260124Hr(ZSC)SITOR161916692.51681624Hr(ZSC)SITOR18241888219692.524HrArabian Gulf(A9M)SITOR1824188219692.524HrArabian Gulf(A9M)SITOR18241882.51206124HrArabian Gulf(A9M)SITOR16557.517066.524Hr(A9M)SITOR16557.517066.524Hr(A9M)SITOR1853.51972624Hr(A9M)SITOR1853.51620.524Hr(A9M)SITOR1855.51620.524Hr(A9M)SITOR2282155.51620.524Hr(Gothenburg,(SAB)SITOR2282155.51620.524Hr(SAB)SITOR169116728.516851.524Hr(GAB)SITOR1291125221262424HrNorway,(LFI)SITOR2635193024Hr(LFI)SITOR169116728.516851.524Hr(LFI)SITOR220.56467.524HrNew Zealand(LFI)SITOR									
(VCT)SITOR1638167021682524HrCape Town, South Africa(ZSC)SITOR4084176421424HrSouth Africa(ZSC)SITOR8318391.58431.524Hr(ZSC)SITOR124412498.51260124Hr(ZSC)SITOR161916692.51681624Hr(ZSC)SITOR1824188219692.524Hr(ZSC)SITOR1824188219692.524HrArabian Gulf(A9M)SITOR12373.51266824Hr(A9M)SITOR12373.51266824Hr(A9M)SITOR1657.517066.524Hr(A9M)SITOR1655.7517066.524Hr(A9M)SITOR1655.7517066.524Hr(A9M)SITOR1655.51706.524Hr(A9M)SITOR1665425924Hr(A9M)SITOR2282155.51620.524Hr(SAB)SITOR2282155.51620.524Hr(SAB)SITOR129112521262424Hr(SAB)SITOR169116728.516851.524Hr(LFI)SITOR26536335.524Hr(LFI)SITOR265316851.524Hr(LFI)SITOR265316851.524Hr(LFI)SITOR265316851.524HrNorway,(LFI)SITOR265316851.5 </td <td></td> <td></td> <td></td> <td></td> <td></td> <td></td> <td></td> <td></td> <td></td>									
Cape Town, South Africa(ZSC)SITOR4084176421424HrSouth Africa(ZSC)SITOR6176271632224Hr(ZSC)SITOR124412498.51260124Hr(ZSC)SITOR161916692.51681624Hr(ZSC)SITOR18241888219692.524HrBahrain,(A9M)SITOR4194181.5421924HrArabian Gulf(A9M)SITOR12373.51266824Hr(A9M)SITOR12373.517066.524Hr(A9M)SITOR16557.517066.524Hr(A9M)SITOR16557.517066.524Hr(A9M)SITOR16557.517066.524HrSweden(SAB)SITOR2281255.51620.524HrSweden(SAB)SITOR2282155.51620.524HrSweden(SAB)SITOR2281255.56326.524HrSweden(SAB)SITOR2666275.56326.524HrSweden(SAB)SITOR16911672.51681.524HrNorway,(LFI)SITOR16911672.51685.524Hr(LFI)SITOR16911672.51657.524HrNorway,(LFI)SITOR2653.5631524Hr(LFI)SITOR16911672.5167824HrNew Zealand(ZLA)SITOR1620 <t< td=""><td></td><td></td><td></td><td></td><td></td><td></td><td></td><td></td><td></td></t<>									
	Cana Town								
(ZSC)SITOR8318391.58431.524Hr(ZSC)SITOR124412498.51260124Hr(ZSC)SITOR164916692.51681.624Hr(ZSC)SITOR18241888219692.524HrArabian Gulf(A9M)SITOR4194181.5421924Hr(A9M)SITOR12373.51266824Hr(A9M)SITOR12373.51266824Hr(A9M)SITOR18853.51972624Hr(A9M)SITOR18853.51972624HrGothenburg,(SAB)SITOR2282155.51620.524HrSweden(SAB)SITOR2282155.56326.524HrSweden(SAB)SITOR2282155.56326.524Hr(SAB)SITOR2666275.56326.524HrSweden(SAB)SITOR16911572.21262424Hr(SAB)SITOR16911572.56326.524Hr(SAB)SITOR16911672.56851.524HrNorway,(LFI)SITOR2653193024Hr(LFI)SITOR265.5646.724HrAwanui,(ZLA)SITOR12021277.51267824HrNew Zealand(ZLA)SITOR602625.5631524HrAwanui,(ZLA)SITOR12021247.51258024HrNew Zealand(
(ZSC)SITOR124412498.51260124Hr(ZSC)SITOR161916692.51681624HrBahrain,(A9M)SITOR18241888219692.524HrArabian Gulf(A9M)SITOR8302.5854124Hr(A9M)SITOR12373.51266824Hr(A9M)SITOR12373.517066.524Hr(A9M)SITOR18557.517066.524Hr(A9M)SITOR28215.51620.524HrGothenburg,(SAB)SITOR28215.56326.524HrSweden(SAB)SITOR2666275.56326.524Hr(SAB)SITOR2101152221262424Hr(SAB)SITOR1291125221262424Hr(SAB)SITOR169116728.516851.524Hr(SAB)SITOR169116728.516851.524Hr(LFI)SITOR2653193024Hr(LFI)SITOR2653193024Hr(LFI)SITOR12415.51267824Hr(LFI)SITOR12415.51267824HrAwanui,(LFI)SITOR2653193024Hr(LFI)SITOR169116728.5144rAwanui,(LFI)SITOR2653193024HrAwanui,(LFI)SITOR12415.51267824HrAwanui,(LFI)SITOR<	South Affica								
ZSC) (ZSC)SITOR161916692.51681624HrBahrain, (A9M)SITOR1824188219692.524HrBahrain,Gulf(A9M)SITOR8302.5854124Hr(A9M)SITOR12373.51266824Hr(A9M)SITOR12373.512668.524Hr(A9M)SITOR16557.517066.524Hr(A9M)SITOR18853.51972624HrGothenburg, Sweden(SAB)SITOR2282155.51620.524Hr(SAB)SITOR6266275.56326.524Hr(SAB)SITOR6266275.56326.524Hr(SAB)SITOR169116728.51851.524HrSweden(SAB)SITOR291125221262424Hr(SAB)SITOR12911252.516851.524HrNorway,(LFI)SITOR2653193024Hr(LFI)SITOR2650.5646724Hr(LFI)SITOR2650.5646724HrAwanui,(ZLA)SITOR0221247.512580(LFI)SITOR602626.5631.524HrAwanui,(ZLA)SITOR602626.5631.524HrAwanui,(ZLA)SITOR602635.5631.524HrAwanui,(ZLA)SITOR602635.5631.524HrAwanui,(ZLA)SITOR602 <td></td> <td></td> <td></td> <td></td> <td></td> <td></td> <td></td> <td></td> <td></td>									
(ZSC)SITOR18241888219692.524HrBahrain, (A9M)SITOR4194181.5421924HrArabian Gulf(A9M)SITOR8302.5854124Hr(A9M)SITOR12373.51266824Hr(A9M)SITOR1855.517066.524Hr(A9M)SITOR18853.51972624HrGothenburg, (SAB)SITOR2282155.5620.524HrSweden(SAB)SITOR2282155.56326.524Hr(SAB)SITOR626627.56326.524Hr(SAB)SITOR8378394.5843.524Hr(SAB)SITOR1291125221262424Hr(SAB)SITOR169116728.516851.524Hr(SAB)SITOR2653193024Hr(SAB)SITOR2653193024Hr(LFI)SITOR2653193024Hr(LFI)SITOR2653646724Hr(LFI)SITOR12415.51267824HrAwanui,(ZLA)SITOR6026263.5631524HrNew Zealand(ZLA)SITOR6026263.5631524HrAwanui,(ZLA)SITOR120212477.51258024HrPerth,(VIP)SITOR120212477.51258024HrAwanui,(ZLA)SITOR120212477.51258024Hr <td></td> <td></td> <td></td> <td></td> <td></td> <td></td> <td></td> <td></td> <td></td>									
Bahrain, Arabian Gulf(A9M)SITOR4194181.5421924HrArabian Gulf(A9M)SITOR8302.5854124Hr(A9M)SITOR12373.51266824Hr(A9M)SITOR16557.517066.524Hr(A9M)SITOR2282155.51620.524HrGothenburg,(SAB)SITOR2282155.51620.524HrSweden(SAB)SITOR2282155.51620.524Hr(SAB)SITOR6266275.56326.524Hr(SAB)SITOR8378394.58434.524Hr(SAB)SITOR1291125221262424Hr(SAB)SITOR12911252.516851.524HrNorway,(LFI)SITOR2653193024Hr(LFI)SITOR6250.5646724Hr(LFI)SITOR6250.5646724Hr(LFI)SITOR6250.5646724Hr(LFI)SITOR12415.51267824HrManui,(LFI)SITOR6026263.5631524HrManui,(LFI)SITOR6026263.5647724HrAwanui,(ZLA)SITOR6026263.5631524HrNew Zealand(ZLA)SITOR6026263.5631524HrMew Zealand(ZLA)SITOR6026263.5631524HrMew Zealand(Z									
Arabian Gulf (A9M) SITOR 8302.5 8541 24Hr (A9M) SITOR 12373.5 12668 24Hr (A9M) SITOR 16557.5 17066.5 24Hr (A9M) SITOR 16853.5 19726 24Hr (A9M) SITOR 228 2155.5 1620.5 24Hr Gothenburg, (SAB) SITOR 228 2155.5 6326.5 24Hr Sweden (SAB) SITOR 626 6326.5 6326.5 24Hr (SAB) SITOR 626 6325.5 6326.5 24Hr (SAB) SITOR 1691 16728.5 16851.5 24Hr (SAB) SITOR 2653 1930 24Hr (SAB) SITOR 2653 1930 24Hr (LFI) SITOR 2653 1930 24Hr (LFI) SITOR 626.5 6467 24Hr (LFI) SITOR 6263.5 64167 24Hr Awanui, (ZLA) SITOR 6263.5 6315.5	Bahrain	· · · ·							
(A9M)SITOR12373.51266824Hr(A9M)SITOR16557.517066.524Hr(A9M)SITOR18853.51972624Hr(A9M)SITOR2282155.51620.524HrSweden(SAB)SITOR2282155.56326.524Hr(SAB)SITOR6266275.56326.524Hr(SAB)SITOR6266275.56326.524Hr(SAB)SITOR1291152221262424Hr(SAB)SITOR12911525216851.524Hr(SAB)SITOR169116728.516851.524HrNorway,(LFI)SITOR2653193024Hr(LFI)SITOR2650.5646724Hr(LFI)SITOR8326.58683.524Hr(LFI)SITOR12415.51267824Hr(LFI)SITOR12415.51267824Hr(LFI)SITOR6026263.5631524Hr(LFI)SITOR4024173421124HrNew Zealand(ZLA)SITOR6026263.5631524Hr(ZLA)SITOR6026263.5631524HrNew Zealand(ZLA)SITOR6026263.5631524HrNew Zealand(ZLA)SITOR6026263.5631524HrNew Zealand(ZLA)SITOR120212477.51258024HrPerth						417			
	7 Habian Gun								
(A9M)SITOR18853.51972624HrGothenburg, Sweden(SAB)SITOR2282155.51620.524HrSweden(SAB)SITOR6266275.56326.524Hr(SAB)SITOR6266275.56326.524Hr(SAB)SITOR1291125221262424Hr(SAB)SITOR169116728.516851.524Hr(SAB)SITOR169116728.516851.524HrNorway,(LFI)SITOR2653193024Hr(LFI)SITOR2653193024Hr(LFI)SITOR6250.5646724Hr(LFI)SITOR6250.5646724Hr(LFI)SITOR1215.51267824HrAwanui,(ZLA)SITOR12415.51267824HrNew Zealand(ZLA)SITOR4024173421124HrNew Zealand(ZLA)SITOR6026263.5631524Hr(ZLA)SITOR120212477.51258024HrPerth,(VIP)SITOR16021668416807.524HrPerth,(VIP)SITOR160212477.51258024HrWestern(VIP)SITOR4064175421324HrAustrailia(VIP)SITOR120612479.51258424HrWestern(VIP)SITOR120212477.51258424Hr									
		· /							
Sweden (SAB) SITOR 4166.5 4259 24Hr (SAB) SITOR 626 6275.5 6326.5 24Hr (SAB) SITOR 837 8394.5 8434.5 24Hr (SAB) SITOR 1291 12522 12624 24Hr (SAB) SITOR 1691 16728.5 16851.5 24Hr (SAB) SITOR 1691 16728.5 16851.5 24Hr (SAB) SITOR 2653 1930 24Hr (LFI) SITOR 4154.5 4339 24Hr (LFI) SITOR 6250.5 6467 24Hr (LFI) SITOR 6250.5 6467 24Hr (LFI) SITOR 12415.5 12678 24Hr (LFI) SITOR 12415.5 12678 24Hr Mawaui, (ZLA) SITOR 402 4173 4211 24Hr New Zealand (ZLA) SITOR 602 6263.5 </td <td>Gothenhurg</td> <td></td> <td></td> <td></td> <td></td> <td>228</td> <td></td> <td></td> <td></td>	Gothenhurg					228			
(SAB) SITOR 626 6275.5 6326.5 24Hr (SAB) SITOR 837 8394.5 8434.5 24Hr (SAB) SITOR 1291 12522 12624 24Hr (SAB) SITOR 1691 16728.5 16851.5 24Hr (SAB) SITOR 1691 16728.5 16851.5 24Hr (LFI) SITOR 2653 1930 24Hr (LFI) SITOR 4154.5 4339 24Hr (LFI) SITOR 6250.5 6467 24Hr (LFI) SITOR 8326.5 8683.5 24Hr (LFI) SITOR 12415.5 12678 24Hr (LFI) SITOR 12415.5 12678 24Hr New Zealand (ZLA) SITOR 602 6263.5 6315 24Hr New Zealand (ZLA) SITOR 602 826.5 6315 24Hr (ZLA) SITOR 602 8265						220			
(SAB) SITOR 837 8394.5 8434.5 24Hr (SAB) SITOR 1291 12522 12624 24Hr (SAB) SITOR 1691 16728.5 16851.5 24Hr Norway, (LFI) SITOR 1691 16728.5 16851.5 24Hr (LFI) SITOR 2653 1930 24Hr (LFI) SITOR 4154.5 4339 24Hr (LFI) SITOR 6250.5 6467 24Hr (LFI) SITOR 8326.5 8683.5 24Hr (LFI) SITOR 12415.5 12678 24Hr (LFI) SITOR 12415.5 12678 24Hr (LFI) SITOR 16566.5 17204 24Hr New Zealand (ZLA) SITOR 602 6263.5 6315 24Hr (ZLA) SITOR 1202 12477.5 12580 24Hr (ZLA) SITOR 1602 16684 1						626			
(SAB) SITOR 1291 12522 12624 24Hr (SAB) SITOR 1691 16728.5 16851.5 24Hr Norway, (LFI) SITOR 2653 1930 24Hr (LFI) SITOR 4154.5 4339 24Hr (LFI) SITOR 6250.5 6467 24Hr (LFI) SITOR 8326.5 8683.5 24Hr (LFI) SITOR 12415.5 12678 24Hr New Zealand (ZLA) SITOR 402 4173 4211 24Hr New Zealand (ZLA) SITOR 602 6263.5 6315 24Hr (ZLA) SITOR 1202 12477.5 12580 24Hr (ZLA) SITOR 1602 16684									
Norway, (SAB) SITOR 1691 16728.5 16851.5 24Hr Norway, (LFI) SITOR 2653 1930 24Hr (LFI) SITOR 4154.5 4339 24Hr (LFI) SITOR 6250.5 6467 24Hr (LFI) SITOR 8326.5 8683.5 24Hr (LFI) SITOR 12415.5 12678 24Hr (LFI) SITOR 12415.5 12678 24Hr (LFI) SITOR 12415.5 12678 24Hr Awanui, (ZLA) SITOR 402 4173 4211 24Hr Awanui, (ZLA) SITOR 602 6263.5 6315 24Hr New Zealand (ZLA) SITOR 802 8377 8417 24Hr New Zealand (ZLA) SITOR 1202 12477.5 12580 24Hr VELA) SITOR 802 8377 8417 24Hr (Z			SITOR				12522	12624	24Hr
Norway, (LFI) SITOR 2653 1930 24Hr (LFI) SITOR 4154.5 4339 24Hr (LFI) SITOR 6250.5 6467 24Hr (LFI) SITOR 6250.5 6467 24Hr (LFI) SITOR 8326.5 8683.5 24Hr (LFI) SITOR 12415.5 12678 24Hr (LFI) SITOR 12415.5 12678 24Hr (LFI) SITOR 12415.5 12678 24Hr Awanui, (ZLA) SITOR 402 4173 4211 24Hr New Zealand (ZLA) SITOR 602 6263.5 6315 24Hr (ZLA) SITOR 802 8377 8417 24Hr (ZLA) SITOR 1202 12477.5 12580 24Hr (ZLA) SITOR 1602 16684 16807.5 24Hr (ZLA) SITOR 1602 16684 16807.5 <td></td> <td>· /</td> <td>SITOR</td> <td></td> <td></td> <td></td> <td></td> <td></td> <td></td>		· /	SITOR						
(LFI) SITOR 4154.5 4339 24Hr (LFI) SITOR 6250.5 6467 24Hr (LFI) SITOR 8326.5 8683.5 24Hr (LFI) SITOR 12415.5 12678 24Hr (LFI) SITOR 12415.5 12678 24Hr (LFI) SITOR 12415.5 12678 24Hr Awanui, (ZLA) SITOR 402 4173 4211 24Hr New Zealand (ZLA) SITOR 602 6263.5 6315 24Hr (ZLA) SITOR 802 8377 8417 24Hr (ZLA) SITOR 1202 12477.5 12580 24Hr (ZLA) SITOR 1602 16684 16807.5 24Hr (ZLA) SITOR 1602 16684 16807.5 24Hr (ZLA) SITOR 406 4175 4213 24Hr Vestern (VIP) SITOR 406 4175 4213 24Hr Western (VIP) SITOR	Norway,								
KLFI) SITOR 8326.5 8683.5 24Hr (LFI) SITOR 12415.5 12678 24Hr (LFI) SITOR 16566.5 17204 24Hr Awanui, (ZLA) SITOR 402 4173 4211 24Hr New Zealand (ZLA) SITOR 602 6263.5 6315 24Hr (ZLA) SITOR 802 8377 8417 24Hr (ZLA) SITOR 1202 12477.5 12580 24Hr (ZLA) SITOR 1602 16684 16807.5 24Hr (ZLA) SITOR 1602 16684 16807.5 24Hr (ZLA) SITOR 1602 16684 16807.5 24Hr (ZLA) SITOR 406 4175 4213 24Hr Perth, (VIP) SITOR 806 8379 8419 24Hr Western (VIP) SITOR 1206 12479.5 12582 24Hr		(LFI)					4154.5		24Hr
(LFI)SITOR12415.51267824Hr(LFI)SITOR16566.51720424HrAwanui,(ZLA)SITOR4024173421124HrNew Zealand(ZLA)SITOR6026263.5631524Hr(ZLA)SITOR8028377841724Hr(ZLA)SITOR120212477.51258024Hr(ZLA)SITOR16021668416807.524Hr(ZLA)SITOR16021668416807.524Hr(ZLA)SITOR16021267824HrPerth,(VIP)SITOR4064175421324HrWestern(VIP)SITOR8068379841924HrAustrailia(VIP)SITOR120612479.51258224Hr(VIP)SITOR121012481.51258424Hr		(LFI)	SITOR				6250.5	6467	24Hr
(LFI)SITOR16566.51720424HrAwanui,(ZLA)SITOR4024173421124HrNew Zealand(ZLA)SITOR6026263.5631524Hr(ZLA)SITOR8028377841724Hr(ZLA)SITOR120212477.51258024Hr(ZLA)SITOR16021668416807.524Hr(ZLA)SITOR16021668416807.524Hr(ZLA)SITOR16021668424HrPerth,(VIP)SITOR4064175421324HrWestern(VIP)SITOR8068379841924HrAustrailia(VIP)SITOR120612479.51258224Hr(VIP)SITOR121012481.51258424Hr		(LFI)	SITOR				8326.5	8683.5	24Hr
Awanui, New Zealand (ZLA) SITOR 402 4173 4211 24Hr New Zealand (ZLA) SITOR 602 6263.5 6315 24Hr (ZLA) SITOR 802 8377 8417 24Hr (ZLA) SITOR 1202 12477.5 12580 24Hr (ZLA) SITOR 1602 16684 16807.5 24Hr (ZLA) SITOR 1602 16684 16807.5 24Hr (ZLA) SITOR 1602 16684 16807.5 24Hr Perth, (VIP) SITOR 406 4175 4213 24Hr Western (VIP) SITOR 806 8379 8419 24Hr Austrailia (VIP) SITOR 1206 12479.5 12582 24Hr		(LFI)	SITOR				12415.5	12678	24Hr
New Zealand (ZLA) SITOR 602 6263.5 6315 24Hr (ZLA) SITOR 802 8377 8417 24Hr (ZLA) SITOR 1202 12477.5 12580 24Hr (ZLA) SITOR 1602 16684 16807.5 24Hr (ZLA) SITOR 1602 16684 16807.5 24Hr (ZLA) SITOR 1602 16684 16807.5 24Hr Perth, (VIP) SITOR 406 4175 4213 24Hr Western (VIP) SITOR 806 8379 8419 24Hr Austrailia (VIP) SITOR 1206 12479.5 12582 24Hr		(LFI)	SITOR				16566.5	17204	24Hr
(ZLA)SITOR8028377841724Hr(ZLA)SITOR120212477.51258024Hr(ZLA)SITOR16021668416807.524Hr(ZLA)SITOR16021668416807.524Hr(ZLA)SITOR18859.519736.424HrPerth,(VIP)SITOR4064175421324HrWestern(VIP)SITOR8068379841924HrAustrailia(VIP)SITOR120612479.51258224Hr	Awanui,	(ZLA)					4173		24Hr
(ZLA) SITOR 1202 12477.5 12580 24Hr (ZLA) SITOR 1602 16684 16807.5 24Hr (ZLA) SITOR 1602 16684 16807.5 24Hr (ZLA) SITOR 18859.5 19736.4 24Hr Perth, (VIP) SITOR 406 4175 4213 24Hr Western (VIP) SITOR 806 8379 8419 24Hr Austrailia (VIP) SITOR 1206 12479.5 12582 24Hr (VIP) SITOR 1210 12481.5 12584 24Hr	New Zealand	(ZLA)	SITOR						
(ZLA) SITOR 1602 16684 16807.5 24Hr (ZLA) SITOR 18859.5 19736.4 24Hr Perth, (VIP) SITOR 406 4175 4213 24Hr Western (VIP) SITOR 806 8379 8419 24Hr Austrailia (VIP) SITOR 1206 12479.5 12582 24Hr		(ZLA)	SITOR			802			24Hr
(ZLA)SITOR18859.519736.424HrPerth,(VIP)SITOR4064175421324HrWestern(VIP)SITOR8068379841924HrAustrailia(VIP)SITOR120612479.51258224Hr(VIP)SITOR121012481.51258424Hr									
Perth, (VIP) SITOR 406 4175 4213 24Hr Western (VIP) SITOR 806 8379 8419 24Hr Austrailia (VIP) SITOR 1206 12479.5 12582 24Hr (VIP) SITOR 1210 12481.5 12584 24Hr						1602			
Western (VIP) SITOR 806 8379 8419 24Hr Austrailia (VIP) SITOR 1206 12479.5 12582 24Hr (VIP) SITOR 1210 12481.5 12584 24Hr									
Austrailia(VIP)SITOR120612479.51258224Hr(VIP)SITOR121012481.51258424Hr	,								
(VIP) SITOR 1210 12481.5 12584 24Hr		· /							
	Austrailia								
(VIP) SITOR 1606 16686 16809.5 24Hr		(VIP)	SITOR			1606	16686	16809.5	24Hr

The frequencies listed are used by the stations in the Global Radio network for both SITOR and GlobeEmail. Stations listed as being 24hr may not be operational during periods of poor propagation.

For the latest information on Globe Wireless frequencies, visit their webpage at: http://www.globewireless.com

Stations and channels are added regularly. Contact any Globe Wireless station/channel or visit the website for an updated list.



Mobile Marine Radio Inc.

			SEL		ITU	Ship Xmit	Ship Rec	
Location	(CALL)	Mode	CAL	MMSI #	CH#	Freq	Freq	Watch
Mobile, AL	(WLO)	SITOR	1090	003660003	406	4175	4213	24Hr
,	(WLO)	SITOR	1090	003660003	410	4177	4215	24Hr
	(WLO)	SITOR	1090	003660003	417	4180.5	4218	24Hr
	(WLO)	SITOR	1090	003660003	606	6265.5	6317	24Hr
	(WLO)	SITOR	1090	003660003	610	6267.5	6319	24Hr
	(WLO)	SITOR	1090	003660003	615	6270	6321	24Hr
	(WLO)	SITOR	1090	003660003	624	6274.5	6325.5	24Hr
	(WLO)	SITOR	1090	003660003	806	8379	8419	24Hr
	(WLO)	SITOR	1090	003660003	810	8381	8421	24Hr
	(WLO)	SITOR	1090	003660003	815	8383.5	8423.5	24Hr
	(WLO)	SITOR	1090	003660003	829	8390.5	8430.5	24Hr
	(WLO)	SITOR	1090	003660003	832	8392	8432	24Hr
	(WLO)	SITOR	1090	003660003	836	8394	8434	24Hr
	(WLO)	SITOR	1090	003660003	1205	12479	12581.5	24Hr
	(WLO)	SITOR	1090	003660003	1211	12482	12584.5	24Hr
	(WLO)	SITOR	1090	003660003	1215	12484	12586.5	24Hr
	(WLO)	SITOR	1090	003660003	1234	12493.5	12596	24Hr
	(WLO)	SITOR	1090	003660003	1240	12496.5	12599	24Hr
	(WLO)	SITOR	1090	003660003	1251	12502	12604.5	24Hr
	(WLO)	SITOR	1090	003660003	1254	12503.5	12606	24Hr
	(WLO)	SITOR	1090	003660003	1261	12507	12609.5	24Hr
	(WLO)	SITOR	1090	003660003	1605	16685.5	16809	24Hr
	(WLO)	SITOR	1090	003660003	1611	16688.5	16812	24Hr
	(WLO)	SITOR	1090	003660003	1615	16690.5	16814	24Hr
	(WLO)	SITOR	1090	003660003	1625	16695.5	16818.5	24Hr
	(WLO)	SITOR	1090	003660003	1640	16703	16826	24Hr
	(WLO)	SITOR	1090	003660003	1644	16705	16828	24Hr
	(WLO)	SITOR	1090	003660003	1661	16713.5	16836.5	24Hr
	(WLO)	SITOR	1090	003660003	1810	18875	19685.5	24Hr
	(WLO)	SITOR	1090	003660003	2210	22289	22381	24Hr
	(WLO)	SITOR	1090	003660003	2215	22291.5	22383.5	24Hr
	(WLO)	SITOR	1090	003660003	2254	22311	22403	24Hr
	(WLO)	SITOR	1090	003660003	2256	22312	22404	24Hr
	(WLO)	SITOR	1090	003660003	2260	22314	22406	24Hr
	(WLO)	SITOR	1090	003660003	2262	22315	22407	24Hr
	(WLO)	SITOR	1090	003660003	2272	22320	22412	24Hr
	(WLO)	SITOR	1090	003660003	2284	22326	22418	24Hr
	(WLO)	SITOR	1090	003660003	2510	25177.5	26105.5	24Hr 24Ur
	(WLO)	SITOR	1090	003660003	2515	25180	26108	24Hr 24Ur
	(WLO) (WLO)	DSC DSC		003660003 003660003		4208 6312.5	4219 6331.0	24Hr 24Hr
	(WLO) (WLO)	DSC		003660003		8415	8436.5	24Hi 24Hr
	(WLO) (WLO)	DSC		003660003		12577.5	12657	24Hr
	(WLO) (WLO)	DSC		003660003		12377.3	16903	24Hi 24Hr
	(WLO) (WLO)	Voice		003660003	405	4077	4369	24Hi 24Hr
	(WLO) (WLO)	Voice		003000003	403	4077 4104	4309	24Hi 24Hr
	(WLO) (WLO)	Voice			414	4119	4411	24Hr
	(WLO) (WLO)	Voice		003660003	607	6218	6519	24Hr
	(WLO) (WLO)	Voice		003660003	824	8264	8788	24Hr
	(WLO)	Voice		005000005	829	8279	8803	24Hr
	(WLO)	Voice			830	8282	8806	24Hr
	(,, LO)	10100			050	0202	0000	2111

VOS Program Continued from Page 86



Continued from Page 87

Location	(CALL)	Mode	SEL CAL	MMSI #	ITU CH#	Ship Xmit Freq	Ship Rec Freq	Watch
	(WLO)	Voice		003660003	1212	12263	13110	24Hr
	(WLO)	Voice		00500005	1226	12305	13152	24Hr
	(WLO)	Voice			1607	16378	17260	24Hr
	(WLO)	Voice			1641	16480	17362	24Hr
	(WLO)	VHFVoice	e		CH 25,84			24Hr
	(WLO)	DSC Call		003660003	CH 70			24Hr
	(WLO)	DSC Wor	k	003660003	CH 84			24Hr
Tuckerton,	(WSC)	SITOR	1108		419	4181.5	4219	24Hr
NJ	(WSC)	SITOR	1108		832	8392	8432	24Hr
	(WSC)	SITOR	1108		1283	12518	12620.5	24Hr
	(WSC)	SITOR	1108		1688	16727	16850	24Hr
	(WSC)	SITOR	1108		1805	18872.5	19683	24Hr
	(WSC)	SITOR	1108		2295	22331.5	22423.5	24Hr
Seattle, WA	(KLB)	SITOR	1113		408	4176	4214	24Hr
	(KLB)	SITOR	1113		608	6266.5	6318	24Hr
	(KLB)	SITOR	1113		818	8385	8425	24Hr
	(KLB)	SITOR	1113		1223	12488	12590.5	24Hr
	(KLB)	SITOR	1113		1604	16685	16808.5	24Hr
	(KLB)	SITOR	1113		2240	22304	22396	24Hr

WLO Radio is equipped with an operational Thrane & Thrane TT-6200A DSC system for VHF and MF/HF general purpose digital selective calling communications.

Ship Telex Automatic System Computer Commands and Guidelines for Contacting Mobile Marine Radio stations.

	Ship Station Response		Land Station Response
1)	INITIATE ARQ CALL		
		2)	RTTY CHANNEL
		3)	"WHO ARE YOU"
		(Reques	sts Ship's Answerback)
4)	SHIP'S ANSWERBACK IDENTITY		
		5)	GA+?
6)	Send Command		
	OBS+ (Weather Observations)		
	OPR+ (Operator Assistance)		
	HELP+ (Operator Procedure)		
		7)	MOM
		8)	MSG+?
9)	SEND MESSAGE		
10)	KKKK (End of Message Indicator,		
- /	WAIT for System Response		
	DO NOT DISCONNECT)		
		11)	RTTY CHANNEL
12)	SHIP'S ANSWERBACK	11)	
12)		13)	SYSTEM REFERENCE, INFORMATION, TIME, DURATION



VOS Program Continued from Page 88

14) GA+?

15) GO TO STEP 6, or

16) BRK+? Clear Radio Circuit)

Stations listed as being 24Hr may not be operational during periods of poor propogation.

For the latest information on Mobile Marine Radio frequencies, visit their webpage at: http://www.wloradio. com.

MARITEL Stations

Instructions for MARITEL

Key the mike for five seconds on the working channel for that station. You should then get a recording telling you that you have reached the MARITEL system, and if you wish to place a call, key your mike for an additional five seconds. A MARITEL operator will then come on frequency. Tell them that you want to pass a marine weather observation.

Stations VHF	Channel(s)	Detroit, MI (Erie)	28	Cambridge, MD	28
		Cleveland, OH (Erie)	86	Point Lookout, MD	26
WEST COAST		Buffalo, NY (Erie)	28	Belle Haven, VA	25
Bellingham, WA	28,85				
Port Angeles, WA	25	NORTH EAST COAST		SOUTH EAST COAST	
Camano Island, WA	24	Portland, ME	87	Morehead City, NC	28
Seattle, WA	26	Southwest Harbor, ME	28	Wilmington, NC	26
Tumwater, WA	85	Rockport, ME	26,84	Georgetown, SC	24
Astoria, OR	24,26	Gloucester, MA	25	Charleston, SC	26
Portland, OR	26	Boston, MA	26,27	Savannah, GA	27
Newport, OR	28	Hyannisport, MA	28	Jacksonville, FL	26
Coos Bay, OR	25	Nantucket, MA	85	Daytona Beach, FL	28
Santa Cruz, CA	27	New Bedford, MA	24,26	Cocoa Bch, FL	26
Santa Barbara, CA	86	Narragansett, RI	84	Vero Bch, FL	27
Redondo Bch, CA	27,85,87	New London, CT	26,86	St Lucie, FL	26
		Bridgeport, CT	27	W Palm Bch,	28
HAWAII		Staten Island, NY	28	Ft Lauderdale, FL	84
Haleakala,HI (Maui)	26	Sandy Hook, NJ	24	Miami, FL	24,25
		Toms River, NJ	27	Key Largo, FL	28
GREAT LAKES		Ship Bottom, NJ	28	Marathon, FL	27
Duluth, MN (Superior)	84	Beach Haven, NJ	25	Key West, FL	26,84
Ontonagon, MI (Superior	r) 86	Atlantic City, NJ	26		
Copper Harbor (Superior	.) 87	Philadelphia, PA	26	GULF COAST	
Grand Marias (Superior)	84	Delaware WW Lewes, DE	27	Port Mansfield, TX	25
Sault Ste Marie (Superior	r) 86	Dover, DE	84	Corpus Christi, TX	26
Port Washington, WI (M	ich) 85	Ocean City, MD	26	Port O'Conner, TX	24
Charlevoix (Michican)	84	Virginia Bch, VA	26,27	Matagorda, TX	84
Roger City (Huron)	28			Freeport, TX	27
Alpena, MI (Huron)	84	CHESAPEAKE BAY		Galveston, TX	24
Tawas City, MI (Huron)	87	Baltimore, MD	25,26		
				Continued of	on Page 90



VOS Program Continued from Page	89	Tampa Bay, FL Venice, FL Ft Myers, FL	24 27 26	SHIP OBS NWS SILVER SPRING MD As weather observations received
Arcadia, TX Houston, TX Port Arthur, TX Lake Charles, LA Erath, LA Morgan City, LA	87 26 27 28,84 87 24,26	Naples, FL For the latest information MARITEL frequencies, vi webpage at: http://www. maritelinc.com.		by NWS are public data, vessels should check with their local command before participating in the VOS Program.
Houma, LA Venice, LA New Orleans, LA Hammond, LA Hopedale, LA Gulfport, MS Pascagoula, MS Pensacola, FL Ft Walton Bch, FL Panama City, FL Apalachicola, FL Crystal River, FL Clearwater, FL	86 27,28,86 24,26,87 85 85 28 27 26 28 26 28 26 28 26	Military Communicati Circuits Navy, Naval, and U.S. Co Guard ships wishing to pa in the VOS program may sending unclassified weat observations in synoptic c (BBXX format) to the foll Plain Language ADdress (ast rticipate do so by her ode lowing	Very Important: Please keep us informed about changes to your mailing address. Voluntary Observing Ships may contact any United States Port Meteorological Officer (PMO) to update or change an address.

National Weather Service Voluntary Observing Ship Program

New Recruits from September 1 through December 31, 1999

NAME OF SHIP	CALL	AGENT NAME	RECRUITING PMO
1ST LT. HARRY L. MARTIN	NDFH	OSPREY SHIP MANAGEMENT	JACKSONVILLE, FL
BESIRE KALKAVAN	TCAO	TURKON SHIPPING % STRACHAN SHIPPING CO	NEW YORK CITY, NY
CARNIVAL TRIUMPH	3FFM8	CARNIVAL CRUISE	MIAMI, FL
HANJIN NAGOYA	3FJW8	HANJIN SHIPPING CO.	NEW YORK CITY, NY
HOUSTON EXPRESS	3FQT9	HAPAG-LLOYD (AMERICA) INC	HOUSTON, TX
J. BENNETT JOHNSTON	C6QE3	CHEVRON SHIPPING CO LLC	SAN FRANCISCO, CA
JAMES A. HANNAH	WU8842	HANNAH MARINE	CHICAGO, IL
LYKES CHALLENGER	ELXM4	STRACHAN SHIPPING CO.	HOUSTON, TX
NORDCOAST	P3MC8	AGENT TO CHANGE IN 1 MONTH	NORFOLK, VA
NORWEIGEAN SKY	C6PZ8	NORWEIGEAN CRUISE LINES	NEW YORK CITY, NY
RICHARD H MATZKE	C6FE5	CHEVRON SHIPPING COMPANY LLC	SAN FRANCISCO, CA
SEARIVER CHARLESTON	WBVY	SEARIVER MARITIME INC	HOUSTON, TX
SKAGEN MAERSK	OYOS2	MAERSK PACIFIC LTD.	SEATTLE, WA
SOVEREIGN MAERSK	OYGA2	MAERSK PACIFIC LTD	SEATTLE, WA
STAR FRASER	LAVY4	STRACHAN SHIPPING AGENCY, BLDG. 13, SUITE 201	NORFOLK, VA
SVENDBORG MAERSK	OZSK2	MAERSK PACIFIC LTD.	SEATTLE, WA
USCGC ANACAPA	NEXY	COMMANDING OFFICER USCGC ANACAPA WPB1335	ANCHORAGE, AK
USCGC HEALY WAGB-20	NEPP	C/O MARINE SCIENCE OFFICER	SEATTLE, WA
USNS FISHER T-AKR 301	NHMX	COMMANDING OFFICER	NEW ORLEANS, LA
VOYAGER OF THE SEAS	ELWU7	ROYAL CARBBIEAN CRUISE LINES	MIAMI, FL
WEATHERBIRD II	WCT6653	R/V WEATHERBIRD	SEATTLE, WA



VOS Program Awards and Presentations Gallery



Houston PMO Jim Nelson prsenting a 1998 VOS award to Capital Brennan of the Newark Bay.



Houston PMO Jim Nelson prsenting a 1998 VOS award to Capital Austin of the **OOCL** *Inspiration*.



PMO Jim Nelson presenting a 1998 VOS award to Captain Berry of the Sealand Hawaii.



VOS Coop Ship Reports — September through December 1999

The National Climatic Data Center compiles the tables for the VOS Cooperative Ship Report from radio messages. The values under the monthly columns represent the number of weather reports received. Port Meteorological Officers supply ship names to the NCDC. Comments or questions regarding this report should be directed to NCDC, Operations Support Division, 151 Patton Avenue, Asheville, NC 28801, Attention: Dimitri Chappas (828-271-4060 or dchappas@ncdc.noaa.gov).

SHIPNAME	CALL	PORT	SEP	OCT	NOV	DEC	TOTAL
1ST LT ALEX BONNYMAN	WMFZ	New York City	2	0	0	0	2
1ST LT JACK LUMMUS	WJLV	New York City	0	0	54	1	55
A. V. KASTNER	ZCAM9	Jacksonville	67	3	0	1	71
AALSMEERGRACHT	PCAM	Long Beach	40	37	52	0	129
ACT 7	GWAN	Newark	20	44	63	49	176
ADVANTAGE	WPPO	Norfolk	0	28	33	80	141
AGDLEK	OUGV	Miami	0	0	4	9	13
AGULHAS	3ELE9	Baltimore	0	0	16	11	27
AL FUNTAS	9KKX	Miami	49	4	8	0	61
AL SAMIDOON	9KKF	Houston	0	16	5	3	24
ALBEMARLE ISLAND	C6LU3	Newark	0	0	10	33	43
ALBERNI DAWN	ELAC5	Houston	2	3	4	0	9
ALBLASGRACHT	PCIG	Houston	46	57	52	60	215
ALEXANDER VON HUMBOLD	Y3CW	Miami	712	733	710	710	2865
ALKMAN	C6OG4	Houston	16	7	8	6	37
ALLEGIANCE	WSKD	Norfolk	6	0	0	14	20
ALLIGATOR BRAVERY	3FXX4	Oakland	38	50	42	48	178
ALLIGATOR COLUMBUS	3ETV8	Seattle	8	9	13	34	64
ALLIGATOR FORTUNE	ELFK7	Seattle	12	13	6	9	40
ALLIGATOR GLORY	ELJP2	Seattle	17	29	12	21	79
ALLIGATOR HOPE	ELFN8	Seattle	28	22	15	21	86
ALLIGATOR LIBERTY	JFUG	Seattle	74	40	65	50	229
ALPENA	WAV4647	Cleveland	0	10	9	1	20
ALTAIR	DBBI	Miami	452	583	664	510	2209
ALTAMONTE	3EIG4	Long Beach	1	0	4	6	11
AMAZON	S6BJ	Norfolk	14	4	0	0	18
AMBASSADOR BRIDGE	3ETH9	Oakland	34 9	66	37	49	186
AMERICA FEEDER	ELUZ8	Miami	-	2	0	0	11
AMERICA STAR	C6JZ2	Houston	66 0	67 0	100 0	13 71	246
AMERICA STAR AMERICAN MARINER	GZKA WOZZZO1	Houston Cleveland	11	21	26	18	71 76
AMERICAN MARINER AMERICAN MERLIN	WQZ7791 WRGY	Norfolk	0	21	26	18	/6 6
AMERICAN		New Orleans	12	26	24	12	74
	C6QG4 9HOZ	Miami	0	20	24	2	2
ANASTASIS ANATOLIY KOLESNICHENKO	UINM	Seattle	19	19	5	21	64
ANAFOLIT KOLESNICHENKO	PCOL	Baltimore	9	29	13	45	96
APL CHINA	S6TA	Seattle	9	29 54	31	43 27	112
APL CHINA	V7AL5	Seattle	48	9	0	0	57
APL GARNET	9VVN	Oakland	55	52	46	30	183
APL JAPAN	S6TS	Seattle	0	30	38	34	102
APL JAPAN	V7AL7	Seattle	66	0	0	0	66
APL KOREA	WCX8883	Seattle	52	42	28	58	180
APL PHILIPPINES	WCX8884	Seattle	26	34	37	8	105
APL SINGAPORE	WCX8812	Seattle	48	43	58	54	203
APL THAILAND	WCX8882	Seattle	32	0	18	58	108
APOLLOGRACHT	PCSV	Baltimore	55	44	28	10	137
AQUARIUS ACE	3FHB8	New York City	20	0	5	10	35
ARCO ALASKA	KSBK	Long Beach	9	3	11	12	35
ARCO CALIFORNIA	WMCV	Long Beach	11	9	10	0	30
ARCOFAIRBANKS	WGWB	Long Beach	7	0	0	2	9
ARCO INDEPENDENCE	KLHV	Long Beach	7	9	6	6	28
ARCO JUNEAU	KSBG	Seattle	31	17	0	0	48
ARCO PRUDHOE BAY	KPFD	Long Beach	1	0	0	ů 0	1
ARCO SAG RIVER	WLDF	Long Beach	7	0	0	0	7
ARCO SPIRIT	KHLD	Long Beach	0	0	10	16	26
ARCO TEXAS	KNFD	Long Beach	6	10	15	10	43
ARCTIC OCEAN	C6T2062	Newark	6	0	9	6	21



Continued from Page 92

SHIPNAME	CALL	PORT	SEP	OCT	NOV	DEC	TOTAL
ARGONAUT	KFDV	Newark	29	42	49	60	180
ARIES	KGBD	New York City	13	7	0	0	20
ARINA ARCTICA	OVYA2	Miami	105	108	122	91	426
ARKTIS FUTURE	OXUF2	Miami	88	0	0	0	88
ARMCO ARTHUR M. ANDERSON	WE6279 WE4805	Cleveland Chicago	23 7	3 51	1 94	0 67	27 219
ATLANTIC	3FYT	Miami	203	206	218	198	825
ATLANTIC CARTIER	C6MS4	Norfolk	203	32	13	198	81
ATLANTIC COMPANION	SKPE	Newark	27	18	29	40	114
ATLANTIC COMPASS	SKUN	Norfolk	22	21	27	32	102
ATLANTIC CONCERT	SKOZ	Norfolk	3	17	0	16	36
ATLANTIC CONVEYOR	C6NI3	Norfolk	34	28	21	21	104
ATLANTIC ERIE	VCQM	Baltimore	2	0	1	0	3
ATLANTIC NOVA	3FWT4	Seattle	27	11	18	0	56
ATLANTIC OCEAN	C6T2064	Newark	0	0	9	18	27
ATLANTIS	KAQP	New Orleans	0	0	15	15	30
AUCKLAND STAR	C6KV2	Baltimore	58	61	56	57	232
AUSTRAL RAINBOW	WEZP	New Orleans	0	0	0	38	38
AUTHOR	GBSA	Houston	0	0	50	61	111
3. T. ALASKA	WFQE WTC9407	Long Beach	1 40	0 30	13	63 22	77 108
BARBARA ANDRIE		Chicago			16		
BARRINGTON ISLAND BAY BRIDGE	C6QK ELES7	Miami Seattle	44 8	38 9	45 8	70 3	197 28
SAY BRIDGE SELLONA	3FEA4	Jacksonville	8 14	9 4	8 0	5 0	28 18
BERNARDO QUINTANA A	C6KJ5	New Orleans	5	4 0	4	8	13
BESIRE KALKAVAN	TCAO	New York City	0	9	0	0	9
BLACKHAWK	WBN2081	Seattle	0	0	4	1	5
BLUE GEMINI	3FPA6	Seattle	0	0	43	21	64
3LUE HAWK	D5HZ	Norfolk	0	9	21	20	50
BLUE NOVA	3FDV6	Seattle	23	15	27	19	84
BOHEME	SIVY	New York City	0	0	0	26	26
BONN EXPRESS	DGNB	Houston	594	247	654	628	2123
3P ADMIRAL	ZCAK2	Houston	46	54	24	4	128
BRIGHT PHOENIX	DXNG	Seattle	18	22	40	42	122
BRIGHT STATE	DXAC	Seattle	50	0	52	58	160
BRISBANE STAR	C6LY4	Seattle	12	14	16	1	43
BRITISH ADVENTURE	ZCAK3	Seattle	31	31	12	60	134
BRITISH RANGER	ZCAS6	Houston	46	39	54	36	175
BT NAVIGATOR	ZCBL6	New Orleans	0 4	75 13	13	0 24	88 44
BT NESTOR BT NIMROD	ZCBL4 ZCBL5	New York City	4 10	13	3 5	24	44 16
BUCKEYE	WAQ3520	Long Beach Cleveland	10	7	2	6	27
BUFFALO	WXS6134	Cleveland	12	16	5	4	44
BUNGA ORKID DUA	9MBQ4	Seattle	13	32	29	11	85
BURNS HARBOR	WQZ7049	Chicago	120	110	121	138	489
CALCITE II	WB4520	Chicago	20	55	6	8	89
CALIFORNIA HIGHWAY	3FHQ4	Seattle	6	7	0	0	13
CALIFORNIA JUPITER	ELKU8	Long Beach	32	36	39	65	172
CALIFORNIA LUNA	S6CM	Seattle	0	0	1	0	1
CALIFORNIA MERCURY	JGPN	Seattle	3	28	0	0	31
CAPE INTREPID	WLDL	Houston	0	0	0	1	1
CAPE KNOX	KAOP	New Orleans	28	15	51	10	104
CAPE MAY	JBCN	Norfolk	16	17	18	5	56
CAPE ROGER	VCBT	Norfolk	0	0	1	0	1
CAPT STEVEN L BENNETT	KAXO	New Orleans	26	46	0	27	99
CARIBBEAN MERCY CARNIVAL DESTINY	3FFU4 3FKZ3	Miami Miami	5 12	9 14	17 14	58 17	89 57
CARNIVAL DESTINT	3FOB5	Miami	8	21	8	32	69
CARNIVAL TRIUMPH	3FFM8	Miami	0	0	40	32 27	67
CASON J. CALLAWAY	WE4879	Chicago	71	76	52	53	252
CELEBRATION	ELFT8	Miami	13	15	52 7	3	38
CELTIC SEA	C6RT	Miami	13	0	0	0	1
CENTURY HIGHWAY #2	3EJB9	Long Beach	16	25	13	20	74
CENTURY HIGHWAY NO. 1	3FFJ4	Houston	26	23	35	40	124
CENTURY LEADER NO. 1	3FBI6	Houston	77	66	54	40	237
CHARLES ISLAND	C6JT	Miami	75	55	54	66	250
CHARLES M. BEEGHLEY	WL3108	Cleveland	10	5	18	9	42
CHC NO.1	3FSL2	Seattle	22	5	0	0	27
CHELSEA	KNCX	Miami	21	12	7	9	49

VOS Cooperative Ship Reports

Continued from Page 93

CHESNPACE TRADER WGZK Housen 79 50 25 66 251 CHEVRON ATLANTC CGRY3 New Orlens 53 44 13 0 107 CHEVRON CENTACEN ASGL Oakhad 43 63 46 19 171 CHEVRON PERNACEN ASGL Oakhad 43 63 46 19 171 CHEVRON PERNACEN CASGO Oakhad 23 0 0 25 184 CHEVRON PERNH KKOGE Oakhad 22 0 0 6 28 CHEVRON SUMMAN KFDB Oakhad 22 0 0 6 28 CHEVRON SUMMAN MARKER CASDS Balinoze 44 51 44 60 22 23 CHEVRON SUMMAN CASDS Balinoze 56 60 70 22 238 CHEVRON SUMMAN CASDS Balinoze 56 60 70 42 237 CHEV	SHIP NAME	CALL	PORT	SEP	OCT	NOV	DEC	TOTAL
CHEPKON ATLANTIC CoKY3 New Oneans 53 41 13 0 107 CHEVRON DEDINURGIN VSR25 Oakland 13 65 16 0 171 CHEVRON DEDINURGIN VSR25 Oakland 23 63 25 10 102 CHEVRON MISSISSIP VSR25 Oakland 23 73 66 25 143 CHEVRON MISINGTON KZDB Oakland 12 10 65 25 143 28 CHEVRON SATINGTON KZDB Oakland 10 11 11 8 40 CHEQUTA BELGIE CKR7 Balmore 44 51 43 28 166 CHIQUTA BELGIE CKR7 Balmore 46 50 53 30 179 CHQUTA DELTABELMAN CKR50 Balmore 46 53 54 46 22 223 CHQUTA ERANCES ZCBD7 Mami 53 54 42 217	CHESAPEAKE TRADER	WGZK	Houston	79	50	26	96	251
CHENNON COPENIAGEN ASGL Oakland 10 6 1 0 17 CHEVRON FELLY ELN Houston 65 52 0 0 120 CHEVRON FELLY ELN Houston 65 52 0 15 23 CHEVRON FERCIP CXAQ Cakland 1 45 12 36 94 CHEVRON FERCIP CXAQ Cakland 10 1 1 8 40 CHEVRON SECTIP Maini 23 55 4 10 18 40 CHEUTA BEENEN ZCBC5 Maini 37 55 40 223 CHEUTA BEENEN ZCBC5 Maini 51 53 40 10 CHUQUTA ELKESCHLAND ZCBD2 Maini 48 53 51 10 10 CHUQUTA ELKESCHLAND CKRD5 Maini 48 43 44 18 10 CHUQUTA SCHNCHAND CKRD4 Mainin 40	CHEVRON ARIZONA	KGBE	Miami	18	2	0	0	20
CHERYON EDINSURGH VSR25 Oakland 43 63 64 19 171 CHERYON MISSISSIPI WXBR Oakland 29 73 65 21 194 CHERYON MISSISSIPI WXBR Oakland 1 4.5 12 36 94 CHEYNON SOUTH AMERICA 22.0.12 New Ordens 23 30 13 13 18 79 CHEYNON SOUTH AMERICA 22.0.12 New Ordens 23 30 10 158 40 18 84 14 11 14 84 84 166 101007 171	CHEVRON ATLANTIC							
CHENNONFELUY ELN Boston 68 52 0 0 10 CHEVRON MSISSIPPI WXBR Oakland 1 45 12 36 04 CHEVRON SURTIN AMERICA CGAQ8 Oakland 12 0 1 43 0 6 38 CHEVRON SURTIN AMERICA KFOR Oakland 23 0 0 6 38 CHEVRON SURTIN AMERICA KFOR Oakland 23 0 1 43 28 16 66 38 CHOUTTA BERNEN ZCBC5 Maimi 39 55 54 10 158 63 31 169 201 CHIQUTA ELISCHLAND CGKD8 Balimore 46 63 31 169 117 144 163 16 117 141 14 163 16 117 141 13 15 16 117 141 13 15 16 117 141 143 15 16								
CHEVEON MISSISSIPPI WXBR Oakland 19 73 65 12 194 CHEVRON SOUTH AMERICA ZCAA2 New Orleans 23 20 15 21 79 CHEVRON SOUTH AMERICA ZCAA2 New Orleans 23 20 15 21 79 CHERGON ASSILINGTON KTDB Oakland 10 11 18 40 CHERGON ASSILINGTON KTDB Oakland 10 11 18 40 CHUQUTA PERLAND ZCRB9 Mamin 51 53 41 69 63 223 CHUQUTA PERLAND ZCRB9 Mamin 21 53 41 60 33 169 CHUQUTA PERLAND ZCRB9 Mamin 44 53 54 42 207 CHUQUTA PERLAND CGRD5 Balimose 46 53 51 42 207 CHUQUTA SCHWEZ CGRD4 Mamin 48 53 41 13 23 <								
CHEVEON PERTH CGKQ8 Obland 1 4.50 12 3.50 4.90 CHEVRON SUTH AMERICA KAA2 New Orleans 2.3 0.1 6.1 2.1 7.90 CHEVRON SUTH AMERICA KAA2 New Orleans 2.3 0.1 1.1 1.8 8.00 CHEURTA BELAGE CGKD7 Bulimore 4.4 5.1 4.31 2.8 1.66 CHUQUTA BELAMEN ZCKD50 Manni 5.7 5.9 6.0 7.0 7.2 2.237 CHUQUTA SCHAND CGKD50 Balimore 4.6 5.0 5.3 3.0 1.79 CHUQUTA SCHAND CCKD60 Balimore 4.0 5.7 7.0 4.2 2.17 CHUQUTA SCHANDN CCKD2 Manni 4.0 5.7 7.0 4.2 2.107 CHUQUTA SCHANDN CCKD6 Balimore 4.0 4.7 1.9 4.2 2.107 CHUQUTA SCHANDN CCKD4 Balimore 4.0 1.0 4.4								
CHENDON SOUTH AMERICA ZCA ^A 2 New Orleans 23 20 15 21 79 CHERY ROW SAUSHINGTON WEZD Oakland 10 11 18 40 CHERY GADAO WEZD Oakland 10 11 13 43 28 166 CHRUTTA BERNEN ZCBVS Mami 39 55 54 10 153 21 CHRUTTA BERNEN ZCBVS Mami 51 53 41 69 163 169 CHRUTTA FLARSCH AND ZCBVS Balimore 46 50 53 41 69 169 CHRUTTA TALLA ZCBVS Balimore 40 40 40 42 215 CHRUTTA RASTOK ZCBV2 Mami 40 40 40 42 215 CHRUTTA RASTOK ZCBV2 Mami 40 40 40 42 215 CHRUTTA RASTOK ZCBV2 Mami 40 40 40 48 <t< td=""><td></td><td></td><td></td><td></td><td></td><td></td><td></td><td></td></t<>								
CHEPKON WASHINCTON KIDB Oakland 12 0 0 6 8 CHEFGADAO WEZD Oakland 10 11 11 8 40 CHUQUTA BELGIE CGKD7 Balimore 44 51 43 28 166 CHUQUTA BERMEN ZCREP Mania 57 50 53 40 223 CHUQUTA BELKSCHLAND ZCRBP Mania 51 53 64 63 30 179 CHUQUTA SCHAND ZCRBP Balimore 51 53 54 62 217 CHUQUTA JEAN ZCRB7 Jackonvulle 51 57 70 42 209 CHUQUTA SCANDINAVIA CGKD6 Balimore 63 67 70 42 217 CHUQUTA SCANDINAVIA CGKD7 Balimore 51 7 70 42 215 CHUQUTA SCANDINAVIA CGKD4 Balimore 63 67 48 86 216								
CHER GADAO WEZD Oskland 10 11 11 8 40 CHQUITA BRENEN ZCRCS Mamin 39 55 54 10 158 CHQUITA BRENDA ZCRES Mamin 51 53 60 72 238 CHQUITA EUXSCHLAND CGBB Maimin 51 53 60 63 227 CHQUITA EUXSCHLAND CCBB Maimin 51 53 60 63 227 CHQUITA EUXSCHLAND CCBB Balimore 40 53 30 179 CHQUITA SIXSCHLAND ZCBP Makinore 40 53 41 46 197 CHQUITA SCHNDAVIA ZCRD2 Makinore 40 53 42 209 CHQUITA SCHNDAVIA ZCRD2 Makinore 40 13 50 0 18 13 18 41 18 13 18 41 18 13 18 41 18 10 18								
CHUQUTA BRENNA ZCCS Mami 39 55 54 10 188 CHQUTA DEUTSCHLAND CKDB Balimore 36 60 70 72 238 CHQUTA DEUTSCHLAND CKDB Mami 51 53 60 63 227 CHQUTA FRANCES ZCDB Mami 25 44 69 31 169 CHQUTA FRANCES ZCDP Mami 48 53 54 62 2217 CHQUTA NELSCHLAND ZCDB7 Jacksonville 51 70 42 209 CHQUTA SCANDINAVIA CKDC Mainime 40 40 39 44 163 CHQUTA SCANDINAVIA CKDC Mainime 5 1 7 19 32 CHQUTA SCANDINAVIA CKDA Balimore 46 15 7 8 18 10 CHQUTA SCANDINAVIA CKDA Habismore 46 25 27 7 8 18 11								
CHUQUITA BERNDA ZCEP Mami 57 59 55 49 202 CHQUITA ELKSCHLAND ZCBB Mami 51 53 60 63 223 CHQUITA FLAKSCHLAND ZCBP Mami 51 53 40 63 237 CHQUITA FLANCES CCDP Mami 48 53 54 62 217 CHQUITA NEDERLAND C6KD Balimore 40 57 70 42 299 CHIQUITA SCHOCK ZCD2 Mami 40 43 42 215 CHIQUITA SCHOCK ZCD2 Mami 40 39 42 215 CHIQUITA SCHOCK ZCD2 Mamine 63 67 43 42 215 CHIQUITA SCHONDANIANA C6KD4 Balimore 64 17 4 30 18 CHQUTA SCHWEIZ C6KD4 Balimore 45 77 76 8 88 CHOUNS CHADD CKX Imagibach	CHIQUITA BELGIE	C6KD7	Baltimore	44	51	43	28	166
CHUQUTA DEUTSCHLAND CKD8 Baltimore 36 60 70 72 2282 CHQUTTA LEXSCHLAND ZCB90 Miami 25 43 60 63 227 CHQUTTA LEXANCES ZCB97 Baltimore 46 50 53 34 46 191 CHQUTTA IEAN ZCB27 Maini 48 53 54 62 217 CHQUTTA NEDERLAND CKD6 Baltimore 40 40 40 44 163 CHQUTTA SCANDINAVIA CKD4 Baltimore 5 1 7 19 322 CHQUTA SCANDINAVIA CKD7 Baltimore 5 1 7 44 13 18 88 CHQUTA SCHWEIZ CKD9 Baltimore 44 53 30 0 18 88 CHVANG HUPENNX PZY6 Nordik 13 5 0 0 18 88 0 0 12 COLVMENA GKU4 Houston 4 8 6 9 12 23 15 12	CHIQUITA BREMEN	ZCBC5	Miami	39	55	54	10	158
CHUQUTAFALKESCHLAND ZCBB9 Miami 51 53 60 63 227 CHQUTAFARANCES ZCBCP Miami 25 44 69 31 169 CHQUTAFARANCES ZCBC2 Miami 48 53 54 62 217 CHQUTAFARANCES ZCBC2 Miami 40 57 70 42 209 CHQUTAFARANDINAVLA ZCBC2 Miami 40 53 54 62 217 CHQUTAFARANDINAVLA ZCBC2 Miami 40 53 67 43 42 215 CHQUTAFARANDINAVLA CKD4 Balimore 5 1 7 19 323 CHQUTAFARANDINAVLA CKD4 Balimore 45 79 82 46 252 CHQUTAFARANDINAVLA PSZY6 Norfolk 13 18 110 8 83 0 122 CHQUTAFARANDA PSZY6 Norfolk 13 8 86 59 29 20 124 COLUMBIASTAR CHRLB Long Beach 64<	CHIQUITA BRENDA							
CHUQUITA FRANCESZCBDPMiami25446931109CHQUITA TALAIZCBB7Balimore4650535462217CHQUITA NEDAVZCBC2Miami48535462217CHQUITA NEDERI,ANDC6KD6Balimore40403944163CHQUITA SCANDINAVIAC6KD4Balimore63674342215CHQUITA SCANDINAVIAC6KD9Balimore517443135CHOYANG ATLASDQVHScantle46174431350018CHOYANG HOPENXPZY6Nordink135001818101618881010110	-							
CHUQUITA ITALIAN CKDS Balimore 46 50 53 30 179 CHQUITA IAN ZCBC2 Miami 48 53 54 62 217 CHQUITA INY ZCBC2 Miami 40 57 70 42 207 CHQUITA SCANDIAVIA ZCBC2 Miami 40 53 54 62 217 CHQUITA SCANDIAVIA ZCBC2 Miami 40 53 67 43 42 215 CHQUITA SCANDIAVIA CKD4 Balimore 53 67 73 42 215 CHQUITA SCANDIAVIA PSZY6 Norfolk 13 5 0 0 18 CTY OF DURBAN GXIC Log Beach 45 79 82 46 252 COLUMBIA STAR CMLBA Log Beach 44 83 0 122 COLUMBIA STAR CMLBA Log NA 120 33 18 101 COLUMBIA STAR ELUB7 Balimore 44 28 20 35 122 93								
CHQUITA JEAN ZCB27 Mamin 51 53 44 46 121 CHQUITA NDERLAND C6KD6 Balimore 40 57 70 42 209 CHQUITA NDERLAND C6KD4 Balimore 63 67 43 42 215 CHQUITA SCANDINAVIA C6KD4 Balimore 5 1 7 19 322 CHQVITA SCANDINAVIA C6KD4 Balimore 5 1 7 14 13 52 CHQVIAN GYLWEIZ C6KD4 Balimore 63 67 47 16 17 8 88 CHYLMDY KXFE Long Beach 64 79 82 46 252 COLUMBIA STAR KWFE Mamin 0 58 59 29 27 COLUMBIA STAR KWFE Maimore 44 26 35 60 158 COLUMBIA STAR ELQ9 Balimore 44 26 35 60 153 COLUMBIA STAR ELQ93 Seatel 0 62 35 163	-							
CHUQUTA NOY ZCBC2 Miami 48 53 54 62 217 CHUQUTA NOSTOCK ZCBD2 Miami 40 40 39 44 163 CHUQUTA NOSTOCK ZCBD2 Miami 40 40 42 215 CHUQUTA SCHWEIZ C6KD9 Balimore 63 67 43 42 215 CHUQUTA SCHWEIZ C6KD9 Balimore 5 1 7 19 32 CHO XANG PHOENIX P32Y6 Norfolk 13 5 0 0 18 CTY OF DURBAN GXIC Long Bach 45 79 82 46 252 CULVRBAN GXIC Memin 0 58 34 18 10 COLUMBIA STAR WSB2018 Cleveland 1 8 86 59 277 COLUMBIA STAR SELOP Balimore 44 26 35 67 128 COLUMBINS CALFORNA ELWB Norfolk 59 32 31 59 181 COLUMBINS CALFORNA								
CHUQITA NEDERLAND CGKD6 Balimore 40 40 40 40 42 103 CHQUITA SCANDINAVIA CGKD4 Balimore 63 67 43 42 215 CHQUITA SCANDINAVIA CGKD9 Balimore 63 67 44 31 138 CHQUTAS CINPEIZ CGKD9 Balimore 5 1 7 19 32 CHOVANG PRODENIX P32Y6 Norfolk 13 5 0 0 18 CTTY OF DURBAN GXIC Long Beach 45 79 82 46 252 CLEVELAND KCXA Hoaston 47 16 17 8 88 COLUMBIA STAR CMS2018 LUB7 Houston 0 40 58 67 172 COLUMBUS CALFORNIA ELQB7 Houston 0 40 58 43 18 160 158 COLUMBUS CALFORNIA ELQB7 Houston 38 22 31	-							
CHUQUITA ROSTOCK ZCBD2 Miami 40 40 39 44 163 CHQUITA SCANDINAVIA C6KD4 Balimore 63 67 43 42 215 CHQUITA SCANDINAVIA C6KD4 Balimore 63 67 43 42 315 CHO YANG PHOENX PZY6 Norfolk 46 17 44 31 138 CHO YANG PHOENX PZY6 Norfolk 45 79 82 46 252 CLEVELAND KGXA Honston 47 16 17 8 88 COLLORIDA KGXA Honston 0 18 3 0 120 COLLMBIAS TAR WSB2018 Cleveland 1 8 86 59 277 COLLMBINS CALIPORNIA ELUB7 Balimore 4 26 35 67 172 COLLMBUS CALIPORNIA ELUB7 Norfolk 59 31 18 161 COLLMBUS CALIPORIA <tde< td=""><td>-</td><td></td><td></td><td></td><td></td><td></td><td></td><td></td></tde<>	-							
CHUQITA SCANDINAVIA C6KD4 Baltimore 63 67 43 42 215 CHQUTA SCANDEX C6KD9 Baltimore 5 1 7 19 32 CHOVANG ATLAS DOVH Seartle 45 17 44 31 138 CHOVANG POLEBAN GXLC Long Beach 45 79 82 46 252 CLEVELAND KGXA Hoston 47 16 17 8 88 COLUMBIA STAR WSE2018 Cleveland 1 8 3 0 122 COLUMBIA STAR SELQ9 Baltimore 44 26 35 67 172 COLUMBUS CALIFORNIA ELUB7 Houston 0 40 88 60 158 COLUMBUS CALIFORNIA ELUB8 Norfolk 59 32 31 59 181 COLUMBUS CALIFORNIA ELUB8 Norfolk 29 31 18 66 143 COLUMBUS CALIFORNIA ELUB6 Cong Beach 24 8 90 0 27	-							
CHUQIITA SCHWEIZ C6KD9 Balimore 5 1 7 19 32 CHO YANO ATLAS DOVH Searle 46 17 44 31 138 CHO YANO PIOENIX PZX'6 Norfolk 13 5 0 0 188 CHY OF DIRBAN GXIC Long Beach 45 79 82 46 252 CLEVELAND KGXA Houston 47 16 17 8 88 COLUMBIA STAR KGXA Houston 47 16 17 8 3 0 12 COLUMBIA STAR CHLB Long Beach 64 88 86 59 22 772 COLUMBUS CALIFORNIA ELUB7 Houston 0 40 58 60 183 COLUMBUS CANTERBURY ELUB8 Norfolk 29 31 18 65 143 COUNBUS VICTORIA ELUB9 Norfolk 29 2 0 0 15	-							
CHOVANCPHOENIX P2X 76 Norfolk 13 5 0 0 18 CITY OF DUBBAN GXIC Long Beach 45 79 82 46 252 CLEVELAND KOXA Houston 47 16 17 8 88 COLLORADO KWFE Minni 0 58 34 18 110 COLUMBLA STAR Coll R. Long Beach 64 88 86 59 297 COLUMBUS CALTEORNIA ELQR3 Seattle 0 40 58 60 158 COLUMBUS CANTERURY ELQB3 Seattle 0 38 28 22 88 COLUMBUS QUEENSLAND ELUB8 Norfolk 29 31 18 65 143 COLUMBUS QUEENSLANC ZEBE7 Houston 89 20 32 35 126 CONTSHIP ENDEAVOUR ZCBE7 Houston 88 37 17 125 117 CORALBANA	-	C6KD9	Baltimore	5	1	7	19	32
CITY OF PURBAN GXIC Long Beach 45 79 82 46 252 CLEVELAND KGXA Houston 47 16 17 8 8 COLORADO KWFE Miami 0 58 34 18 110 COLUMBIA STAR WSB2018 Cleveland 1 8 3 0 12 COLUMBINS STAR CALLORNIA ELUB7 Houston 0 44 26 35 67 172 COLUMBUS CALHORNIA ELUB7 Houston 0 40 58 60 158 COLUMBUS CALHORNIA ELUB8 Norfolk 59 32 31 59 181 COLUMBUS VICTORIA ELUB6 Long Beach 24 28 19 22 93 CONTSIIP ENDEAYOUR ZCBE3 Houston 39 20 35 126 CONTSIIP ENDEAYOUR ZCBE3 Houston 86 79 70 112 347	CHO YANG ATLAS	DQVH	Seattle	46	17	44	31	138
CLEVELAND KOXA Hoisson 47 16 17 8 88 COLORADO KWFE Minis 0 58 34 18 10 COLUMBIA STAR C6HL8 Long Beach 64 88 86 59 297 COLUMBIDS CALFORNIA ELQ9 Baltimore 44 26 35 67 172 COLUMBUS CALFORNIA ELUB7 Houston 0 40 58 60 158 COLUMBUS CANTAN ELUB8 Norfolk 59 32 31 59 181 COLUMBUS CANTRAND ELUB8 Norfolk 29 31 18 65 143 COLUMBUS VICTORIA ELUB6 Long Beach 24 28 19 22 35 CONTSHIP SUCCESS ZCBE7 Houston 39 20 32 35 126 CONTSHIP SUCCESS ZCBE3 Houston 8 7 0 0 27 CORMARAT ARROW C6109 Seattle 0 0 35 0 35	CHOYANG PHOENIX	P3ZY6	Norfolk			0	0	18
COLORADO KWFE Mami 0 58 34 18 110 COLUMBIA STAR WSB2018 Clevcland 1 8 3 0 122 COLUMBIA STAR C6HL8 Long Beach 64 88 86 59 297 COLUMBUS CALFORNIA ELUP Baltimore 44 26 35 67 172 COLUMBUS CALFORNIA ELUP Baltimore 0 40 58 60 158 COLUMBUS CANTERBURY ELUB9 Norfolk 59 32 31 18 65 143 COLUMBUS QUEENSLAND ELUB6 Long Beach 24 28 19 22 40 0 15 CONDULEZZA RICE C60K Baltimore 39 20 32 35 126 CONTSHIP SUCCESS ZCBE3 Houston 86 79 70 112 347 CORALSEA C6YW Miami 24 38 0 0 <td< td=""><td></td><td></td><td></td><td></td><td></td><td></td><td></td><td></td></td<>								
COLUMBIA STAR WSB2018 Cloveland 1 8 3 0 12 COLUMBIA STAR C6HL8 Long Beach 64 88 86 59 297 COLUMBINE 3ELQ9 Ballimore 44 26 35 67 172 COLUMBUS CALEPONIA ELUB7 Houston 0 40 58 60 158 COLUMBUS CANEDA ELUB7 Houston 0 48 22 88 COLUMBUS CANERBURY ELUB8 Norfolk 59 32 31 59 181 COLUMBUS QUEENSLAND ELUB9 Norfolk 29 31 18 65 143 CONDOLEZZA RICE C60K Baltimore 9 2 4 0 15 CONTSHIP ENDEAVOUR ZGBE7 Houston 86 70 70 112 347 CORACABANA PPX1 Norfolk 27 0 0 27 CORACASANA PPX1 Norfolk 21 <td></td> <td></td> <td></td> <td></td> <td></td> <td></td> <td></td> <td></td>								
COLUMBIA STAR CofiLs Long Beach 64 88 86 59 297 COLUMBINC 3ELQ9 Baltimore 44 26 35 67 172 COLUMBUS CALIFORNIA ELUB7 Houston 0 40 58 60 158 COLUMBUS CANTERBURY ELUB8 Norfolk 29 31 18 65 143 COLUMBUS QUEENSLAND ELUB6 Long Beach 24 28 19 22 33 CONDOLEZZA RICE C60K Baltimore 9 2 4 0 15 CONTSHIP FNDEAVOUR ZCBE7 Houston 39 20 32 35 126 CONTSHIP SUCCESS ZCBE3 Houston 36 0 0 27 CORAL SEA C60W Maini 24 38 0 0 62 CORNTSHIP SUCCESS ZCBE3 Houston 38 37 17 25 177 CORAL SEA C60W <td></td> <td></td> <td></td> <td></td> <td></td> <td></td> <td></td> <td></td>								
COLUMBINE BLU99 Balimore 44 26 35 67 172 COLUMBUS CANERNIA ELUB7 Houston 0 40 58 60 158 COLUMBUS CANADA ELUB3 Norfolk 59 32 31 59 181 COLUMBUS QUEENSLAND ELUB9 Norfolk 59 32 31 59 181 COLUMBUS VICTORIA ELUB6 Long Beach 24 28 19 22 93 CONTSHIP FNDEAVOUR ZCBE7 Houston 36 70 0 0 277 CORALSEA C67W Miami 24 38 0 0 257 CORALSEA C6YW Miami 24 38 0 0 27 CORALSEA C6YC Oakland 0 2 6 7 15 CORWORANT ARROW C6IOP Seattle 0 0 35 0 35 CORWITH CRAMER WTF319								
COLUMBUS CALIPORNIAELUB7Houston0405860158COLUMBUS CANADAELQN3Scattle038282288COLUMBUS QUEENSLANDELUB8Norfolk59323159181COLUMBUS VICTORIAELUB6Log Beach2428192293CONDOLEEZZA RICEC60KBaltimore924015CONTSHIP FNDEAVOURZCBE7Houston39203235126CONTSHIP FNDEAVOURZCBE3Houston867970112347CORALSEAC6YWMaini24380062CORNORANT ARROWC6I09Seattle0035035CORNTRY BURTONWE6970Cleveland38371725117COURTNEY BURTONWE6970Cleveland38371725181COURTNEY LZCAQ8Baltimore13292938141CSI CABODSXHSeattle73332949144DAGMAR MAERSKDHAFNorfolk23414337114CSI CABODSXHSeattle7387833303302444165DAGNAR MAERSKDHAFNorfolk2341433711416514443371141651441651661616<			U					
COLUMBUS CANDAELQN3Seattle038282288COLUMBUS CANTERBURYELUB8Norfolk5932311865143COLUMBUS VICTORIAELUB9Norfolk29311865143CONDOLEZZA RICEC60KBaltinore924015CONTSHIP ENDEAVOURZCBE7Houston39203235126CONTSHIP ENDEAVOURZCBE3Houston867970112347CORAL SEAC6YWMiani24380062CORMCRANT ARROWC6109Seattle0035035CORWUCPIAKPICOaladand026715CORWUTH CRAMERWFF3319Norfolk01514837COURTNEY BURTONWE6970Cleveland38371725117COURTNEY LZCAQ8Baltinore13292938141CSS HUDSONCGDGNorfolk23414337144DAGMAR MAERSKDHAFNew YChTy33332949144DAGMAR MAERSKDHAFNergeach00116DANA PORTLANDOXEH2Miani0158427DELAWAR EAYWHLGHouston1983343154DATA PORTLANDWZF9655Cleveland3								
COLUMBUS CANTERBURY ELÜBS Norfolk 59 32 31 59 181 COLUMBUS QUEENSLAND ELUB6 Long Beach 24 28 19 22 93 CONDOLEEZZA RICE C60K Baltimore 9 2 4 0 15 CONTSHIP ENDEAVOUR ZCBE7 Houston 39 20 32 35 126 CONTSHIP ENDEAVOUR ZCBE3 Houston 86 79 70 112 347 CORALSEA C6YW Miami 24 38 0 0 62 CORMORANT ARDW C6I09 Seattle 0 0 35 0 35 CORUCOPIA KPIC Oakland 0 15 14 8 37 COURTINEY BURTON WE6970 Cleveland 38 37 17 25 188 CROWN OF SCANDINAVIA OXRA6 Miami 80 87 79 65 311 CSS HUDSON								
COLUMBUS VICTORIA ELUB6 Long Beach 24 28 19 22 93 CONDOLEEZZA RICE C60K Baltimore 9 2 4 0 15 CONTSHIP ENDEAVOUR ZCBE7 Houston 39 20 32 35 126 CONTSHIP ENDEAVOUR ZCBE3 Houston 86 79 70 112 347 CORALSEA CGYW Miami 24 38 0 0 62 CORMORANT ARROW C6IO9 Seattle 0 0 35 0 35 CORUCPIA KPIC Oakland 0 2 6 7 15 CORWITH CRAMER WTF3319 Norfolk 0 15 14 8 37 COURTINEY BURTON WE6970 Cleveland 38 37 17 25 117 COURTINEY L ZCAQ8 Baltimore 13 29 21 25 88 CONNO F SCANDINAVIA <td< td=""><td></td><td>-</td><td></td><td>59</td><td></td><td></td><td>59</td><td></td></td<>		-		59			59	
CONDOLEZZA RICE C6OK Balimore 9 2 4 0 15 CONTSHIP ENDEAVOUR ZCBE7 Houston 39 20 32 35 126 CONTSHIP ENDEAVOUR ZCBE3 Houston 86 79 70 112 347 COPACABANA PPXI Norfolk 27 0 0 0 27 CORALSEA C6YW Miami 24 38 0 0 62 CORMORANT ARROW C6IO9 Seattle 0 0 35 0 35 CORWUCOPIA KPIC Oakland 0 2 6 7 15 COURTNEY BURTON WE6970 Cleveland 38 37 17 25 117 COURTNEY L ZCAQ8 Baltimore 13 29 21 25 88 CROWN OF SCANDINAVIA OXRA6 Miami 80 87 79 65 311 CSL CABO DSXH <td< td=""><td>COLUMBUS QUEENSLAND</td><td>ELUB9</td><td>Norfolk</td><td>29</td><td>31</td><td>18</td><td>65</td><td>143</td></td<>	COLUMBUS QUEENSLAND	ELUB9	Norfolk	29	31	18	65	143
CONTSHIP ENDEAVOUR ZCBE7 Houston 39 20 32 35 126 CONTSHIP SUCCESS ZCBE3 Houston 86 79 70 112 347 COPACABANA PPXI Norfolk 27 0 0 0 27 CORALSEA C6YW Miami 24 38 0 0 62 CORMORANT ARROW C6iO9 Seattle 0 0 2 6 7 15 CORNCOPIA KPiC Oakland 0 2 6 7 15 CORWTH CRAMER WTF3319 Norfolk 0 15 14 8 37 COURTNEY BURTON WE6970 Cleveland 38 37 17 25 117 COURTNEY BURTON WE6970 Cleveland 38 37 17 25 88 CROWN OF SCANDINAVIA OXRA6 Miami 80 87 79 65 311 CSS HUDSON	COLUMBUS VICTORIA	ELUB6	Long Beach	24	28	19	22	93
CONTSHIP SUCCESS ZCBE3 Houston 86 79 70 112 347 COPACABANA PPXI Norfolk 27 0 0 0 27 CORALSEA C6YW Miami 24 38 0 0 62 CORMORANT ARROW C6I09 Seattle 0 0 35 0 35 CORNUCOPIA KPIC Oakland 0 2 6 7 15 CORWITN CRAMER WF5319 Norfolk 0 15 14 8 37 COURTNEY BURTON WE6970 Cleveland 38 37 17 25 117 COURTNEY L ZCAQ8 Baltimore 13 29 21 25 88 CROW NO SCANDINAVIA OXRA6 Miami 80 87 79 65 311 CSL CABO DSXH Seattle 23 41 43 37 144 DAGMAR MAERSK DHAF New Yo	CONDOLEEZZA RICE							
COPACABANA PPXI Norfolk 27 0 0 0 27 CORAL SEA C6YW Miami 24 38 0 0 62 CORMORANT ARROW C6IO9 Seattle 0 0 35 0 35 CORNUCOPIA KPJC Oakland 0 2 6 7 15 CORWITH CRAMER WTF3319 Norfolk 0 15 14 8 37 COURTNEY BURTON WE6970 Cleveland 38 37 17 25 117 COURTNEY L ZCAQ8 Baltimore 13 29 21 25 88 CROWN OF SCANDINAVIA OXRA6 Miami 80 87 79 65 311 CSL CABO D5XH Seattle 23 41 43 37 144 DAGMAR MAERSK DHAF New York City 33 33 29 49 144 DAINIA PORTLAND XEH2								
CORAL SEA C6YW Miami 24 38 0 0 62 CORMORANT ARROW C6IO9 Seattle 0 0 35 0 35 CORNUCOPIA KPIC Oakland 0 2 6 7 15 CORWITH CRAMER WTF3319 Norfolk 0 15 14 8 37 COURTNEY BURTON WE6970 Cleveland 38 37 17 25 117 COURTNEY BURTON WE6970 Cleveland 38 37 17 25 88 CROWN OF SCANDINAVIA OXRA6 Miami 80 87 79 65 311 CSL CABO DSXH Seattle 22 42 39 38 141 CSS HUDSON CGDG Norfolk 23 41 43 37 144 DAGMAR MAERSK DHAF New York City 33 33 29 49 144 DASHIN MARU 3FPS6								
CORMORANT ARROW C6IO9 Seattle 0 0 35 0 35 CORNUCOPIA KPIC Oakland 0 2 6 7 15 CORWITH CRAMER WTF3319 Norfolk 0 15 14 8 37 COURTNEY BURTON WE6970 Cleveland 38 37 17 25 88 COURTNEY L ZCAQ8 Baltimore 13 29 21 25 88 CROWN OF SCANDINAVIA OXRA6 Miami 80 87 79 65 311 CSL CABO DSXH Seattle 23 41 43 37 144 DAGMAR MAERSK DHAF New York City 33 33 29 49 144 DASHIN MARU 3FPS6 Seattle 73 87 83 330 DANIA PORTLAND OXEH2 Miami 94 54 7 10 165 DAWD PRINCESS ELTO4 Miami <td></td> <td></td> <td></td> <td></td> <td></td> <td></td> <td></td> <td></td>								
CORNUCOPIA KPIC Oakland 0 2 6 7 15 CORWITH CRAMER WT5319 Norfolk 0 15 14 8 37 COURTNEY BURTON WE6970 Cleveland 38 37 17 25 88 COURTNEY L ZCAQ8 Baltimore 13 29 21 25 88 CROWN OF SCANDINAVIA OXRA6 Miami 80 87 79 65 311 CSL CABO DSXH Seattle 22 42 39 38 144 DAGMAR MAERSK DHAF New York City 33 33 29 49 144 DAISHIN MARU 3FPS6 Seattle 73 87 83 330 DANIA PORTLAND OXEH2 Miani 94 54 7 10 165 DAWN PRINCESS ELTO4 Miami 0 15 8 4 27 DELAWARE BAY WILG Houston								
CORWITH CRAMER WTF3319 Norfolk 0 15 14 8 37 COURTNEY BURTON WE6970 Cleveland 38 37 17 25 117 COURTNEY L ZCAQ8 Baltimore 13 29 21 25 88 CROWN OF SCANDINAVIA OXRA6 Miami 80 87 79 65 311 CSL CABO D5XH Seattle 22 42 39 38 141 CSS HUDSON CGDG Norfolk 23 41 43 37 144 DAGMAR MAERSK DHAF New York City 33 33 29 49 144 DASI PORTLAND OXEH2 Miami 94 54 7 10 165 DARYA PREETH VRUX8 Long Beach 0 0 1 0 1 DAWID Z. NORTON WZF9655 Cleveland 3 10 2 1 16 DELAWARE BAY WMLG<								
COURTNEY BURTON WE6970 Cleveland 38 37 17 25 117 COURTNEY L ZCAQ8 Baltimore 13 29 21 25 88 CROWN OF SCANDINAVIA OXRA6 Miami 80 87 79 65 311 CSL CABO D5XH Seattle 22 42 39 38 144 DAGMAR MAERSK DHAF New York City 33 33 29 49 144 DANIA PORTLAND OXEH2 Miami 94 54 7 10 10 1 DAVIA PORTLAND OXEH2 Miami 94 54 7 10 165 DAVIA PORTON WZF9655 Cleveland 3 10 2 1 16 DAVID Z. NORTON WZF9655 Cleveland 3 10 2 1 16 DELAWAR BAY WMLG Houston 19 8 32 44 103 DELAMARE BAY <td></td> <td></td> <td></td> <td></td> <td></td> <td></td> <td></td> <td></td>								
COURTNEY L ZCAQ8 Baltimore 13 29 21 25 88 CROWN OF SCANDINAVIA OXRA6 Miami 80 87 79 65 311 CSL CABO D5XH Seattle 22 42 39 38 141 CSS HUDSON CGDG Norfolk 23 41 43 37 144 DAGMAR MAERSK DHAF New York City 33 33 29 49 144 DAISHIN MARU 3FPS6 Seattle 73 87 83 330 DANIA PORTLAND OXEH2 Miami 94 54 7 10 165 DAYID Z. NORTON WZF9655 Cleveland 3 10 2 1 16 DAWN PRINCESS ELTO4 Miami 0 15 8 4 27 DELAWARE BAY WMLG Houston 19 8 32 44 103 DENALI WSVR Long Beach 30 3 21 29 83 DIRECT CONDOR ELWP7								
CSL CABO D5XH Seattle 22 42 39 38 141 CSS HUDSON CGDG Norfolk 23 41 43 37 144 DAGMAR MAERSK DHAF New York City 33 33 29 49 144 DAISHIN MARU 3FPS6 Seattle 73 87 87 83 330 DANIA PORTLAND OXEH2 Miami 94 54 7 10 165 DAVIA PREETH VRUX8 Long Beach 0 0 1 0 1 DAVID Z. NORTON WZF9655 Cleveland 3 10 2 1 16 DAWN PRINCESS ELTO4 Miami 0 15 8 4 27 DELAWARE BAY WMLG Houston 19 8 32 44 103 DIRECT CONDOR ELW97 Long Beach 30 3 21 29 83 DIRECT KOOKABURRA ELWB8				13		21		
CSS HUDSON CGDG Norfolk 23 41 43 37 144 DAGMAR MAERSK DHAF New York City 33 33 29 49 144 DAISHIN MARU 3FPS6 Seattle 73 87 87 83 330 DANIA PORTLAND OXEH2 Miami 94 54 7 10 165 DARYA PREETH VRUX8 Long Beach 0 0 1 0 1 DAVID Z. NORTON WZF9655 Cleveland 3 10 2 1 16 DAWN PRINCESS ELTO4 Miami 0 15 8 4 27 DELAWARE BAY WMLG Houston 19 8 32 44 103 DIRECT CONDOR ELWP7 Long Beach 30 3 21 29 83 DIRECT KOOKABURRA ELWP5 Long Beach 40 38 33 43 154 DOR QUIJOTE SFQP	CROWN OF SCANDINAVIA	OXRA6	Miami	80	87	79	65	311
DAGMAR MAERSK DHAF New York City 33 33 29 49 144 DAISHIN MARU 3FPS6 Seattle 73 87 87 83 330 DANIA PORTLAND OXEH2 Miami 94 54 7 10 165 DARYA PREETH VRUX8 Long Beach 0 0 1 0 1 DAVID Z. NORTON WZF9655 Cleveland 3 10 2 1 16 DAWN PRINCESS ELTO4 Miami 0 15 8 4 27 DELAWARE BAY WMLG Houston 19 8 32 44 103 DENALI WSVR Long Beach 30 3 21 29 83 DIRECT CONDOR ELWP7 Long Beach 40 38 33 43 154 DIRECT KOOKABURRA ELWB8 Long Beach 2 7 21 14 44 DOCK EXPRESS 20 PIRF								
DAISHIN MARU 3FPS6 Seattle 73 87 87 83 330 DANIA PORTLAND OXEH2 Miami 94 54 7 10 165 DARYA PREETH VRUX8 Long Beach 0 0 1 0 1 DAVID Z. NORTON WZF9655 Cleveland 3 10 2 1 16 DAWN PRINCESS ELTO4 Miami 0 15 8 4 27 DELAWARE BAY WMLG Houston 19 8 32 44 103 DENALI WSVR Long Beach 30 3 21 29 83 DIRECT CONDOR ELWP7 Long Beach 40 38 33 43 154 DIRECT KOOKABURRA ELWB8 Long Beach 2 7 21 14 44 DOCK EXPRESS 20 PJRF Baltimore 0 37 40 72 149 DON QUIJOTE SFQP								
DANIA PORTLANDOXEH2Miami9454710165DARYA PREETHVRUX8Long Beach00101DAVID Z. NORTONWZF9655Cleveland3102116DAWN PRINCESSELTO4Miami0158427DELAWARE BAYWMLGHouston1983244103DENALIWSVRLong Beach303212983DIRECT CONDORELWP7Long Beach40383343154DIRECT KOOKABURRAELW95Long Beach27211444DOCK EXPRESS 20PJRFBaltimore0374072149DON QUIJOTESFQPNew York City720615DRAGOER MAERSKOXPW2Long Beach161421776DUHALLOWZCBH9Baltimore67866783303DUNCAN ISLANDC6JSMiami26441245127								
DARYA PREETHVRUX8Long Beach00101DAVID Z. NORTONWZF9655Cleveland3102116DAWN PRINCESSELTO4Miami0158427DELAWARE BAYWMLGHouston1983244103DENALIWSVRLong Beach303212983DIRECT CONDORELWP7Long Beach40383343154DIRECT KOOKABURRAELWP5Long Beach0845147182DIRECT KOOKABURRAELWB8Long Beach27211444DOCK EXPRESS 20PIRFBaltimore0374072149DON QUIJOTESFQPNew York City720615DRAGOER MAERSKOXPW2Long Beach161421776DUHALLOWZCBH9Baltimore67866783303DUNCAN ISLANDC6JSMiami26441245127								
DAVID Z. NORTON WZF9655 Cleveland 3 10 2 1 16 DAWN PRINCESS ELTO4 Miami 0 15 8 4 27 DELAWARE BAY WMLG Houston 19 8 32 44 103 DENALI WSVR Long Beach 30 3 21 29 83 DIRECT CONDOR ELWP7 Long Beach 40 38 33 43 154 DIRECT EAGLE ELWY5 Long Beach 0 84 51 47 182 DIRECT KOOKABURRA ELWB8 Long Beach 2 7 21 14 44 DOCK EXPRESS 20 PIRF Baltimore 0 37 40 72 149 DON QUIJOTE SFQP New York City 7 2 0 6 15 DRAGOER MAERSK OXPW2 Long Beach 16 1 42 17 76 DUHALLOW ZCBH9								
DAWN PRINCESS ELTO4 Miami 0 15 8 4 27 DELAWARE BAY WMLG Houston 19 8 32 44 103 DENALI WSVR Long Beach 30 3 21 29 83 DIRECT CONDOR ELWP7 Long Beach 40 38 33 43 154 DIRECT EAGLE ELWP7 Long Beach 0 84 51 47 182 DIRECT KOOKABURRA ELWB8 Long Beach 2 7 21 14 44 DOCK EXPRESS 20 PJRF Baltimore 0 37 40 72 149 DON QUIDTE SFQP New York City 7 2 0 6 15 DRAGOER MAERSK OXPW2 Long Beach 16 1 42 17 76 DUHALLOW ZCBH9 Baltimore 67 86 67 83 303 DUNCAN ISLAND C6JS								
DELAWARE BAY WMLG Houston 19 8 32 44 103 DENALI WSVR Long Beach 30 3 21 29 83 DIRECT CONDOR ELWP7 Long Beach 40 38 33 43 154 DIRECT EAGLE ELWP5 Long Beach 0 84 51 47 182 DIRECT KOOKABURRA ELWB8 Long Beach 2 7 21 14 44 DOCK EXPRESS 20 PJRF Baltimore 0 37 40 72 149 DON QUIJOTE SFQP New York City 7 2 0 6 149 DRAGOER MAERSK OXPW2 Long Beach 16 1 42 17 76 DUHALLOW ZCBH9 Baltimore 67 86 67 83 303 DUNCAN ISLAND C6JS Miami 26 44 12 45 127								
DENALI WSVR Long Beach 30 3 21 29 83 DIRECT CONDOR ELWP7 Long Beach 40 38 33 43 154 DIRECT EAGLE ELWY5 Long Beach 0 84 51 47 182 DIRECT KOOKABURRA ELWB8 Long Beach 2 7 21 14 44 DOCK EXPRESS 20 PJRF Baltimore 0 37 40 72 149 DON QUIJOTE SFQP New York City 7 2 0 6 15 DRAGOER MAERSK OXPW2 Long Beach 16 1 42 17 76 DUHALLOW ZCBH9 Baltimore 67 86 67 83 303 DUNCAN ISLAND C6JS Miami 26 44 12 45 127								
DIRECT CONDOR ELWP7 Long Beach 40 38 33 43 154 DIRECT EAGLE ELWY5 Long Beach 0 84 51 47 182 DIRECT KOOKABURRA ELWB8 Long Beach 2 7 21 14 44 DOCK EXPRESS 20 PJRF Baltimore 0 37 40 72 149 DON QUIJOTE SFQP New York City 7 2 0 6 15 DRAGOER MAERSK OXPW2 Long Beach 16 1 42 17 76 DUHALLOW ZCBH9 Baltimore 67 86 67 83 303 DUNCAN ISLAND C6JS Miami 26 44 12 45 127								
DIRECT EAGLE ELWY5 Long Beach 0 84 51 47 182 DIRECT KOOKABURRA ELWB8 Long Beach 2 7 21 14 44 DOCK EXPRESS 20 PIRF Baltimore 0 37 40 72 149 DON QUIJOTE SFQP New York City 7 2 0 6 15 DRAGOER MAERSK OXPW2 Long Beach 16 1 42 17 76 DUHALLOW ZCBH9 Baltimore 67 86 67 83 303 DUNCAN ISLAND C6JS Miami 26 44 12 45 127			e					
DIRECT KOOKABURRA ELWB8 Long Beach 2 7 21 14 44 DOCK EXPRESS 20 PJRF Baltimore 0 37 40 72 149 DON QUIJOTE SFQP New York City 7 2 0 6 15 DRAGOER MAERSK OXPW2 Long Beach 16 1 42 17 76 DUHALLOW ZCBH9 Baltimore 67 86 67 83 303 DUNCAN ISLAND C6JS Miami 26 44 12 45 127								
DON QUIJOTE SFQP New York City 7 2 0 6 15 DRAGOER MAERSK OXPW2 Long Beach 16 1 42 17 76 DUHALLOW ZCBH9 Baltimore 67 86 67 83 303 DUNCAN ISLAND C6JS Miami 26 44 12 45 127		ELWB8	Long Beach		7	21	14	44
DRAGOER MAERSK OXPW2 Long Beach 16 1 42 17 76 DUHALLOW ZCBH9 Baltimore 67 86 67 83 303 DUNCAN ISLAND C6JS Miami 26 44 12 45 127								
DUHALLOW ZCBH9 Baltimore 67 86 67 83 303 DUNCAN ISLAND C6JS Miami 26 44 12 45 127		-						
DUNCAN ISLAND C6JS Miami 26 44 12 45 127								
LIUNNELLIURE EXPRENN S61G Long Roach 256 507 737 725 1710								
	DUSSELDORF EXPRESS	S6IG	Long Beach	256	594	434	435	1719
E.P. LE QUEBECOIS CG3130 Norfolk 232 233 50 0 515 EAGLE BEAUMONT S6JO New York City 1 0 0 0 1								
EAGLE BEAUMONT SOLO New York City 1 0 0 0 1 EASTERN BRIDGE C6JY9 Baltimore 55 43 41 0 139								
		0.0017	Datamore	55	-15	71	0	1.57



Continued from Page 94

SHIPNAME	CALL	PORT	SEP	OCT	NOV	DEC	TOTAL
ECSTASY	ELNC5	Miami	12	19	19	23	73
EDELWEISS	VRUM3	Seattle	12	0	0	0	12
EDGAR B. SPEER	WQZ9670	Chicago	90	99	104	126	419
EDWIN H. GOTT	WXQ4511	Chicago	72	65	45	41	223
EDYTHL	C6YC KCCU	Baltimore	8	0	0	70	78
EL MORRO EL YUNQUE	KCGH WGJT	Miami Jacksonville	5 51	1 41	3 42	1 28	10 162
ELATION	3FOC5	Miami	31	41	42	28 6	162
ENDEAVOR	WAUW	New York City	8	24	7	31	70
ENDURANCE	WAUU	New York City	37	8	, 7	42	94
ENERGY ENTERPRISE	WBJF	Baltimore	0	18	0	3	21
ENGLISH STAR	C6KU7	Long Beach	33	55	81	81	250
ENIF	9VVI	Houston	22	15	0	0	37
ENTERPRISE	WAUY	New York City	33	49	0	16	98
EVER DELIGHT	3FCB8	New York City	0	2	0	5	7
EVER DEVELOP	3FLF8	New York City	0	0	4	0	4
EVER DEVOTE	3FIF8	New York City	6	10	6	2	24
EVER DIADEM	3FOF8	New York City	0	5 14	0 14	3	8 49
EVER GAINING EVER GIFTED	BKJO BKHF	Norfolk Long Beach	6 4	2	14 9	15 6	49 21
EVER GLOWING	BKJZ	Long Beach	4	15	9	0	21
EVER GOING	3EZW2	Seattle	14	0	0	0	14
EVER GUIDE	3EVJ2	Seattle	14	17	23	13	63
EVER LAUREL	BKHH	Long Beach	2	0	0	0	2
EVER LEVEL	ВКНЈ	Miami	11	8	11	11	41
EVER RESULT	3FSA4	Norfolk	6	0	0	14	20
EVER RIGHT	3FML3	Long Beach	0	4	3	5	12
EVER ROYAL	3FGI3	Long Beach	0	0	8	0	8
EVER ULTRA	3FEJ6	Seattle	7	8	13	14	42
EVER UNION	3FFG7	Seattle	21	21	26	19	87
EVER UNIQUE	3FXQ6	Seattle	18	14	7	0	39
EVER UNISON	3FTL6	Long Beach	12	10 9	7	5	34
EVER UNITED FAIRLIFT	3FMQ6 PEBM	Seattle Norfolk	8 58	29	3 6	1 17	21 110
FAIRMAST	PJLC	Norfolk	24	29	1	17	42
FANAL TRADER	VRUY4	Seattle	48	42	23	38	151
FANTASY	ELKI6	Miami	14	11	5	5	35
FARALLON ISLAND	FARIS	Oakland	144	103	72	0	319
FASCINATION	3EWK9	Miami	0	0	0	1	1
FAUST	WRYX	Jacksonville	25	31	37	46	139
FIDELIO	WQVY	Jacksonville	38	49	40	45	172
FIGARO	S6PI	Newark	0	0	33	24	57
FLAMENGO	PPXU	Norfolk	0	15	0	0	15
FRANCES HAMMER	KRGC	Jacksonville	15	39	19	8	81
FRANCES L FRANK A. SHRONTZ	C6YE C6PZ3	Baltimore Oakland	19 14	13 30	10 12	15 22	57 78
FRANKA. SHKON1Z FRANKFURT EXPRESS	9VPP	New York City	14	30 34	31	13	90
FRED R. WHITE JR	WAR7324	Cleveland	15	2	0	0	17
G AND C PARANA	LADC2	Long Beach	0	1	8	8	17
GALAXY ACE	VRUI2	Jacksonville	52	67	34	25	178
GALVESTON BAY	WPKD	Houston	45	50	45	51	191
GANNET ARROW	C6QF5	Seattle	0	6	11	0	17
GEETA	VRUL7	New Orleans	6	9	13	0	28
GEMINI	KHCF	New York City	0	0	7	37	44
GEORGE A. SLOAN	WA5307	Chicago	28	20	14	28	90
GEORGE A. STINSON	WCX2417	Cleveland Baltimore	8	24 20	30	9 0	71 65
GEORGE SCHULTZ GEORGE WASHINGTON BRIDGE	ELPG9 JKCF	Long Beach	45 54	20 37	0 77	43	211
GEORGIA RAINBOW II	VRVS5	Jacksonville	54 66	37	70	31	204
GINGA MARU	JFKC	Long Beach	0	0	70	77	204 149
GLOBAL LINK	WWDY	Baltimore	0	5	35	10	50
GLOBAL MARINER	WWXA	Baltimore	0	0	14	10	26
GLOBAL NEXTAGE	XYLV	Seattle	11	0	0	0	11
GLORIOUS SUCCESS	DUHN	Seattle	12	2	40	35	89
GOLDEN BELL	3EBK9	Seattle	16	9	14	24	63
GOLDEN GATE	KIOH	Long Beach	75	68	53	73	269
GOLDEN GATE BRIDGE	3FWM4	Seattle	79	74	76	89	318
GRANDEUR OF THE SEAS	ELTQ9	Miami	17	15	6	0	38
GREAT LAND	WFDP	Seattle	28	21	11	0	60
GREEN BAY	KGTH	Long Beach	27	34	18	27	106

VOS Cooperative Ship Reports

Continued from Page 95

GREEN ISLANDKIBKNew OrleansGREEN LAKEKGTIBaltimoreGRETE MAERSKOZNF2New York CityGROTONKMILNewarkGUANAJUATOELMH8JacksonvilleGUAYAMAWZJGJacksonvilleGUAYAMAWZJGJacksonvilleHADERAELBX4BaltimoreHANJIN BARCELONA3EXX9Long BeachHANJIN KAOHSIUNGP3BN8SeattleHANJIN KAOHSIUNGP3BN8SeattleHANJIN KAOHSIUNGP3VH7HoustonHANJIN KAOHSIUNGP3VH7HoustonHANJIN KAOHSIUNGP3T44NorfolkHEICONP3T44NorfolkHEICONP3T44NorfolkHEIDELBERG EXPRESSDEDIHoustonHENRY HUDSON BRIDGEJKLSLong BeachHOEGH DENEELWO7NorfolkHOEGH DENEELWO7NorfolkHOEGH DUKEELWP2NorfolkHOEGH DUKEELWP2NorfolkHORGKONG SENATORDEIPSeattleHONG KONG SENATORDEIPSeattleHONG KONG SENATORDEIPSeattleHONGZONWZJBNorfolkHUMACAOWZJBNorfolkHUMEZONSFF66SeattleHVNDAI INDEPENDENCE3FG4SeattleHYUNDAI FORTUNE3FIG6SeattleHYUNDAI INDEPENDENCE3FDY6SeattleHYUNDAI INDEPENDENCE3FDY6SeattleHYUNDAI INDEPENDENCE3FDY6SeattleHYUND	0 10	28 0	5		
GRETE MAERSKOZNF2New York CityGROTONKMJLNewarkGUANAJUATOELMH8JacksonvilleGUAYAMAWZJGJacksonvilleHADERAELBX4BaltimoreHANJIN BARCELONA3EXX9Long BeachHANJIN KAOHSIUNGP3BN8SeattleHANJIN KEELUNGP3VH7HoustonHANJIN KEELUNGP3VH7HoustonHANJIN KAOHSIUNGP3VH7HoustonHANJIN KAOHSIUNGP3TM8New York CityHANJIN NAGOYA3FJW8New York CityHANJIN NAGOYADHFNNorfolkHEICONP3TA4NorfolkHEICONP3TA4NorfolkHEDELBERG EXPRESSDEDIHoustonHERRF HUDSON BRIDGEJKLSLong BeachHOEGH DENEELW07NorfolkHOEGH DENEELWP2NorfolkHOEGH DENEELWP2NorfolkHOEGH MINERVAJEFN5Long BeachHONG KONG SENATORDEIPSeattleHONG KONG SENATORDEIPSeattleHONSHUSILVIA3EST7SeattleHONSHUSILVIASEST7SeattleHONGACAOWZJBNorfolkHUMACAOWZJBNorfolkHUMACAOWZJBNorfolkHUMACAOWZJBNorfolkHUMAERGRACHTPEUQHoustonHUMAERGRACHTPEUQHoustonHUMAERGRACHTPEUQHoustonHUMAERFRACHTSFT66SeattleHYUNDAI LIBERTY3FFN6 <td< td=""><td>10</td><td>0</td><td></td><td>12</td><td>45</td></td<>	10	0		12	45
GROTONKMJLNewarkGUANAJUATOELMH8JacksonvilleGUAYAMAWZJGJacksonvilleHADERAELBX4BaltimoreHANJIN BARCELONA3EXX9Long BeachHANJIN KACHSIUNGP3BN8SeattleHANJIN KEELUNGP3VH7HoustonHANJIN KEELUNGP3VH7HoustonHANJIN NAGOYA3FJW8New York CityHANJIN NAGOYA3FJW8New York CityHANSA CALADONIADHFNNorfolkHEICONP3TA4NorfolkHEDELBERG EXPRESSDEDIHoustonHENRY HUDSON BRIDGEJKLSLong BeachHERBERT C. JACKSONWL3972ClevelandHOEGH DUKEELW07NorfolkHOEGH DUKEELWP2NorfolkHOEGH MINERVAJAGI5SeattleHONG KONG SENATORDEIPSeattleHONSHUSILANDC6LU4MiamiHORIZONELNG6MiamiHONZONSET7SeattleHONSHUSILANDC6LU4MiamiHONZONELNG6MiamiHUMACAOWZJBNorfolkHUMERGRACHTPEUQHoustonHUME HIGHWAY3EJO6JacksonvilleHYUNDAI INDEPENDENCE3FTG4SeattleHYUNDAI INDEPENDENCE3FTG4SeattleHYUNDAI INDEPENDENCE3FTG6SeattleHYUNDAI INDEPENDENCE3FTG6SeattleHYUNDAI INDEPENDENCE3FTG6SeattleHYUNDAI INDEPENDENCE3FTG6Seattle<			35	87	132
GUANAJUATOELMH8JacksonvilleGUAYAMAWZJGJacksonvilleHADERAELBX4BaltimoreHANJIN BARCELONA3EXX9Long BeachHANJIN KAOHSIUNGP3BN8SeattleHANJIN KACHSIUNGP3VH7HoustonHANJIN KEELUNGP3VH7HoustonHANJIN NAGOYA3FJW8New York CityHANJIN NAGOYA3EQD9New York CityHANSA CALADONIADHFNNorfolkHEIDELBERG EXPRESSDEDIHoustonHENRY HUDSON BRIDGEJKLSLong BeachHERBERT C. JACKSONWL3972ClevelandHOEGH DUKEELWP2NorfolkHOEGH DUKEELWP2NorfolkHOEGH DUKEELWP2NorfolkHOEGH DUKEELWP2NorfolkHONG KONG SENATORDEIPSeattleHONDI SLANDC6LU4MiamiHOUZONSFQT9HoustonHUMACAOWZJBNorfolkHUMBERGRACHTPEUQHoustonHUMACAOWZJBNorfolkHUMBERGRACHTPEUQHoustonHUMDAI IDISCOVERY3FR6SeattleHYUNDAI FREEDOM3FFS6SeattleHYUNDAI INDEPENDENCE3FDY6SeattleHYUNDAI INDEPENDENCE3FDY6SeattleHYUNDAI INDEPENDENCE3FDY6SeattleHYUNDAI INDEPENDENCE3FDY6SeattleHYUNDAI INDEPENDENCE3FDY6SeattleHYUNDAI INDEPENDENCE3FDY6SeattleHYUNDAI INDEPENDENCE <td< td=""><td>7</td><td>35</td><td>24</td><td>21</td><td>87</td></td<>	7	35	24	21	87
GUAYAMAWZJGJacksonvilleHADERAELBX4BaltimoreHANJIN BARCELONA3EXX9Long BeachHANJIN KAOHSIUNGP3BN8SeattleHANJIN KAOHSIUNGP3VH7HoustonHANJIN KEELUNGP3VH7HoustonHANJIN NAGOYA3FJW8New York CityHANJIN NAGOYA3FJW8New York CityHANJIN OSAKA3EQD9New York CityHANSA CALADONIADHFNNorfolkHEICONP3TA4NorfolkHEIDELBERG EXPRESSDEDIHoustonHERNERT C. JACKSONWL3972ClevelandHOEGH DENEELW07NorfolkHOEGH DUKEELW72NorfolkHOEGH MINERVALAGI5SeattleHONG KONG SENATORDEIPSeattleHONG KONG SENATORDEIPSeattleHONG KONG SENATORELNG6MiamiHORIZONELNG6MiamiHONG KONG SENATORBEIPSeattleHONG KONG SENATORDEIPSeattleHONG KONG SENATORBELNG6MiamiHORIZONSIGG6SeattleHUMACAOWZJBNorfolkHUMBERGRACHTPEUQHoustonHUME HIGHWAY3EJO6SeattleHYUNDAI DISCOVERY3FFR6SeattleHYUNDAI INDEPENDENCE3FDY6SeattleHYUNDAI INDEPENDENCE3FDY6SeattleHYUNDAI INDEPENDENCE3FDY6SeattleHYUNDAI INDEPENDENCE3FDY6SeattleHYUNDAI INDEPENDENCE3	0	7	2	0	9
HADERAELBX4BaltimoreHANJIN BARCELONA3EXX9Long BeachHANJIN KACHSIUNGP3BN8SeattleHANJIN KEELUNGP3VH7HoustonHANJIN KEELUNGP3VH7HoustonHANJIN NAGOYA3FJW8New York CityHANJIN NAGOYA3EQD9New York CityHANSA CALADONIADHFNNorfolkHEICONP3TA4NorfolkHEIDELBERG EXPRESSDEDIHoustonHENRY HUDSON BRIDGEJKLSLong BeachHERBERT C. JACKSONWL3972ClevelandHOEGH DENEELW07NorfolkHOEGH DUKEELW92NorfolkHOEGH MINERVALAGI5SeattleHONG KONG SENATORDEIPSeattleHONG KONG SENATORDEIPSeattleHONSHU SILVIA3EST7SeattleHOOD ISLANDC6LU4MiamiHOUSTON EXPRESS3FQ19HoustonHUMACAOWZJBNorfolkHUMBERGRACHTPEUQHoustonHUMACAO3FFR6SeattleHYUNDAI DISCOVERY3FFR6SeattleHYUNDAI FREEDOM3FFS6SeattleHYUNDAI INDEPENDENCE3FDY6SeattleHYUNDAI INDEPENDENCE3FDY6SeattleHYUNDAI INDEPENDENCE3FDY6SeattleHYUNDAI INDEPENDENCE3FDY6SeattleHYUNDAI INDEPENDENCE3FDY6SeattleHYUNDAI INDEPENDENCE3FDY6SeattleHYUNDAI INDEPENDENCE3FDY6SeattleHYUNDAI	21	31	29	18	99
HANJIN BARCELONA3EXX9Long BeachHANJIN KAOHSIUNGP3BN8SeattleHANJIN KAOHSIUNGP3VH7HoustonHANJIN NAGOYA3FJW8New York CityHANJIN NAGOYA3FJW8New York CityHANJIN OSAKA3EQD9New York CityHANSA CALADONIADHFNNorfolkHEICONP3TA4NorfolkHEIDELBERG EXPRESSDEDIHoustonHENRY HUDSON BRIDGEJKLSLong BeachHERBERT C. JACKSONWL3972ClevelandHOEGH DENEELWO7NorfolkHOEGH MINERVALAGI5SeattleHONG KONG SENATORDEIPSeattleHONSHU SILVIA3EST7SeattleHONSHU SILVIASET7SeattleHOUSTON EXPRESSJFQ19HoustonHUMACAOWZJBNorfolkHUMACAOWZJBNorfolkHUMBERGRACHTPEUQHoustonHUMALAGOSFR6SeattleHYUNDAI INDEVERES3FTG4SeattleHYUNDAI INDEPENDENCE3FDY6SeattleHYUNDAI INDEPENDENCE3FDY6SeattleHYUNDAI INDEPENDENCE3FDY6SeattleHYUNDAI INDEPENDENCE3FDY6SeattleHYUNDAI INDEPENDENCE3FDY6SeattleHYUNDAI INDEPENDENCE3FDY6SeattleHYUNDAI INDEPENDENCE3FDY6SeattleHYUNDAI INDEPENDENCE3FDY6SeattleHYUNDAI INDEPENDENCE3FDY6SeattleHYUNDAI INDEPENDENCE3FDY6Seattle	23	0	10	19	52
HANJIN KAOHSIUNGP3BN8SeatleHANJIN KEELUNGP3VH7HoustonHANJIN KEELUNGP3VH7HoustonHANJIN NAGOYA3FJW8New York CityHANSA CALADONIADHFNNorfolkHEICONP3TA4NorfolkHEIDELBERG EXPRESSDEDIHoustonHENRY HUDSON BRIDGEJKLSLong BeachHERBERT C. JACKSONWL3972ClevelandHOEGH DENEELW07NorfolkHOEGH DUKEELW07NorfolkHOEGH MINERVALAGI5SeattleHONG KONG SENATORDEIPSeattleHONG KONG SENATORDEIPSeattleHONSIU SILVIA3EST7SeattleHONGIZONELNG6MiamiHORIZONSFQ19HoustonHUMACAOWZJBNorfolkHUMERGRACHTPEUQHoustonHUME HIGHWAY3EJO6JacksonvilleHYUNDAI FORTUNE3FTG4SeattleHYUNDAI FORTUNE3FLG6SeattleHYUNDAI FREDOM3FFS6SeattleHYUNDAI FREDOM3FFS6Seattle<	31	52	53	32	168
HANJIN KEELUNGP3VH7HoustonHANJIN NAGOYA3FJW8New York CityHANJIN NAGOYA3EQD9New York CityHANSA CALADONIADHFNNorfolkHEICONP3TA4NorfolkHEIDELBERG EXPRESSDEDIHoustonHENRY HUDSON BRIDGEJKLSLong BeachHERRY HUDSON BRIDGEJKLSLong BeachHOEGH DENEELW07NorfolkHOEGH DUKEELW02NorfolkHOEGH MINERVALAGISSeattleHONG KONG SENATORDEIPSeattleHONG KONG SENATORDEIPSeattleHONSHU SILVIA3EST7SeattleHONSTON EXPRESS3FQT9HoustonHUMACAOWZJBNorfolkHUMACAOWZJBNorfolkHUME HIGHWAY3EJO6SeattleHYUNDAI DISCOVERY3FFR6SeattleHYUNDAI FORTUNE3FLG6SeattleHYUNDAI FORTUNE3FFS6SeattleHYUNDAI FORTUNE3FFS6SeattleHYUNDAI INDEPENDENCE3FDY6SeattleHYUNDAI INDEPENDENCE3FDY6SeattleHYUNDAI INDEPENDENCE3FDY6SeattleHYUNDAI INDEPENDENCE3FDY6SeattleHYUNDAI INDEPENDENCE3FDY6SeattleHYUNDAI INDEPENDENCE3FDY6SeattleINDIAN CEANCGT2063New York CityINDIAN AHARBORWXN3191ClevelandINLAND SEASWCJ6214Chicago	0 8	0 0	0	1 0	1 8
HANJIN NAGOYA3FJW8New York CityHANJIN OSAKA3EQD9New York CityHANSA CALADONIADHFNNorfolkHEIDEL BERG EXPRESSDEDIHoustonHEIDEL BERG EXPRESSDEDIHoustonHENRY HUDSON BRIDGEJKLSLong BeachHERBERT C. JACKSONWL3972ClevelandHOEGH DENEELWO7NorfolkHOEGH DUKEELWP2NorfolkHOEGH MINERVALAGI5SeattleHONG KONG SENATORDEIPSeattleHONSHU SILVIA3EST7SeattleHOND ISLANDC6LU4MiamiHOUZONXJBNorfolkHUMBERGRACHTPEUQHoustonHUME HIGHWAY3EJO6JacksonvilleHYUNDAI INSCOVERY3FFR6SeattleHYUNDAI FREEDOM3FFS6SeattleHYUNDAI FREEDOM3FFS6SeattleHYUNDAI FREEDOM3FFS6SeattleHYUNDAI INDEPENDENCE3FDY6SeattleHYUNDAI INDEPENDENCE <td< td=""><td>43</td><td>4</td><td>13</td><td>2</td><td>62</td></td<>	43	4	13	2	62
HANJIN OSAKA3EQD9New York CityHANSA CALADONIADHFNNorfolkHEICONP3TA4NorfolkHEICONP3TA4NorfolkHEIDEL BERG EXPRESSDEDIHoustonHENRY HUDSON BRIDGEJKLSLong BeachHERBERT C. JACKSONWL3972ClevelandHOEGH DENEELW07NorfolkHOEGH DUKEELWP2NorfolkHOEGH MINERVALAGI5SeattleHONG KONG SENATORDEIPSeattleHONG KONG SENATORDEIPSeattleHOND ISLANDC6LU4MiamiHOUZTON EXPRESS3FQT9HoustonHUMACAOWZJBNorfolkHUMBERGRACHTPEUQHoustonHUMBERGRACHTSEIO6SeattleHYUNDAI INZCOVERY3FFR6SeattleHYUNDAI FREDOM3FFS6SeattleHYUNDAI FREDOM3FFS6SeattleHYUNDAI INDEPENDENCE3FDY6SeattleHYUNDAI INDEPENDENCE3FDY6Seattle	45	0	13	14	27
HANSA CALADONIADHFNNorfolkHEICONP3TA4NorfolkHEICONP3TA4NorfolkHEIDELBERG EXPRESSDEDIHoustonHENRY HUDSON BRIDGEJKLSLong BeachHERBERT C. JACKSONWL3972ClevelandHOEGH DENEELW07NorfolkHOEGH DUKEELWP2NorfolkHOEGH MINERVALAGI5SeattleHONG KONG SENATORDEIPSeattleHONG KONG SENATORDEIPSeattleHOOD ISLANDC6LU4MiamiHOUSTON EXPRESS3FQT9HoustonHUMBERGRACHTPEUQHoustonHUMBERGRACHTPEUQHoustonHUMALADI DISCOVERY3FFR6SeattleHYUNDAI FORTUNE3FLG6SeattleHYUNDAI FREDOM3FFS6SeattleHYUNDAI FREDOM3FFS6SeattleHYUNDAI INDEPENDENCE3FDY6SeattleHYUNDAI INDEPENDENCE3FDY6SeattleHYUNDAI INDEPENDENCE3FDY6SeattleHYUNDAI INDEPENDENCE3FDY6SeattleHYUNDAI INDEPENDENCE3FDY6SeattleHYUNDAI INDEPENDENCE3FDY6SeattleINDIAN AHARBORWXN3191ClevelandINLAND SEASWCJ6214Chicago	0	5	11	0	16
HEIDELBERG EXPRESSDEDIHoustonHENRY HUDSON BRIDGEJKLSLong BeachHERBERT C. JACKSONWL3972ClevelandHOEGH DENEELWO7NorfolkHOEGH DUKEELWP2NorfolkHOEGH MINERVALAGI5SeattleHOLIDAY3FPN5Long BeachHONSHU SILVIA3EST7SeattleHOOD ISLANDC6LU4MiamiHOURZONELNG6MiamiHUMACAOWZJBNorfolkHUMBERGRACHTPEUQHoustonHYUNDAI DISCOVERY3FTG4SeattleHYUNDAI FORTUNE3FLG6SeattleHYUNDAI FORTUNE3FLG6SeattleHYUNDAI INDEPENDENCE3FDY6SeattleHYUNDAI INDEPENDENCE3FDY6SeattleHYUNDAI INDEPENDENCE3FDY6SeattleHYUNDAI INDEPENDENCE3FDY6SeattleHYUNDAI INDEPENDENCE3FDY6SeattleINDIAN AHARBORWXN3191ClevelandINLAND SEASWCJ6214Chicago	59	58	36	0	153
HENRY HUDSON BRIDGEJKLSLong BeachHERBERT C. JACKSONWL3972ClevelandHOEGH DENEELWO7NorfolkHOEGH DUKEELWP2NorfolkHOEGH MINERVALAGI5SeattleHOLIDAY3FPN5Long BeachHONG KONG SENATORDEIPSeattleHONSHU SILVIA3EST7SeattleHOOD ISLANDC6LU4MiamiHORIZONELNG6MiamiHOURACAOWZJBNorfolkHUMACAOSFR6SeattleHYUNDAI DISCOVERY3FR6SeattleHYUNDAI FORTUNE3FLG6SeattleHYUNDAI FREEDOM3FFS6SeattleHYUNDAI FREEDOM3FFS6SeattleHYUNDAI INDEPENDENCE3FDY6SeattleHYUNDAI INDEPENDENCE3FDY6SeattleHYUNDAI INDEPENDENCE3FDY6SeattleINDIAN AHARBORWXN3191ClevelandINLAND SEASWCJ6214Chicago	0	17	19	7	43
HERBERT C. JACKSONWL3972ClevelandHOEGH DENEELW07NorfolkHOEGH DUKEELWP2NorfolkHOEGH DUKELAGI5SeattleHOLIDAYJFPN5Long BeachHONG KONG SENATORDEIPSeattleHONSHU SILVIA3EST7SeattleHOND SLANDC6LU4MiamiHORIZONELNG6MiamiHOULDAYSFP5NorfolkHUMACAOWZJBNorfolkHUMBERGRACHTPEUQHoustonHUME HIGHWAY3EJO6JacksonvilleHYUNDAI DISCOVERY3FFR6SeattleHYUNDAI FREEDOM3FFS6SeattleHYUNDAI FREEDOM3FFS6SeattleHYUNDAI INDEPENDENCE3FDY6SeattleHYUNDAI INDEPENDENCE3FDY6SeattleHYUNDAI LIBERTY3FF76SeattleINDIAN OCEANC672063New York CityINDIAN AHABORWXN3191ClevelandINLAND SEASWCJ6214Chicago	687	297	597	640	2221
HOEGH DENEELW07NorfolkHOEGH DUKEELWP2NorfolkHOEGH MINERVALAGI5SeattleHOLIDAY3FPN5Long BeachHONG KONG SENATORDEIPSeattleHONSHU SILVIA3EST7SeattleHOOD ISLANDC6LU4MiamiHORIZONELNG6MiamiHOUSTON EXPRESS3FQT9HoustonHUMACAOWZIBNorfolkHUMBERGRACHTPEUQHoustonHUME HIGHWAY3EJO6SeattleHYUNDAI DISCOVERY3FFR6SeattleHYUNDAI FREEDOM3FFS6SeattleHYUNDAI FREEDOM3FFS6SeattleHYUNDAI INDEPENDENCE3FDY6SeattleHYUNDAI INDEPENDENCE3FFY6SeattleHYUNDAI INDEPENDENCE3FFY6SeattleINDIAN OCEANC672063New York CityINDIAN AHARBORWXN3191ClevelandINLAND SEASWCJ6214Chicago	43	58	62	55	218
HOEGH DUKEELWP2NorfolkHOEGH MINERVALAGISSeattleHOLIDAY3FPN5Long BeachHONG KONG SENATORDEIPSeattleHONSHU SILVIA3EST7SeattleHOOD ISLANDC6LU4MiamiHORIZONELNG6MiamiHOUSTON EXPRESS3FQT9HoustonHUMACAOWZJBNorfolkHUMBERGRACHTPEUQHoustonHUMBERGRACHTSeattleHYUNDAI DISCOVERY3FT66SeattleHYUNDAI FORTUNE3FLG6SeattleHYUNDAI FORTUNE3FFS6SeattleHYUNDAI INDEPENDENCE3FDY6SeattleHYUNDAI INDEPENDENCE3FT64SeattleINAGINATION2GFJ63New York CityINDIAN OCEANC6T2063New York CityINDIANA HARBORWXN3191ClevelandINLAND SEASWCJ6214Chicago	15	6	2	0	23
HOEGH MINERVALAGI5SeattleHOLIDAY3FPN5Long BeachHONG KONG SENATORDEIPSeattleHONSHU SILVIA3EST7SeattleHOOD ISLANDC6LU4MiamiHORIZONELNG6MiamiHOUSTON EXPRESS3FQT9HoustonHUMACAOWZJBNorfolkHUMBERGRACHTPEUQHoustonHYUNDAI DISCOVERY3FFG6SeattleHYUNDAI EXPLORER3FTG4SeattleHYUNDAI FORTUNE3FLG6SeattleHYUNDAI INDEPENDENCE3FDY6SeattleHYUNDAI INDEPENDENCE3FDY6SeattleHYUNDAI INDEPENDENCE3FDY6SeattleINDIAN OCEANC6T2063New York CityINDIAN AHARBORWXN3191ClevelandINLAND SEASWCJ6214Chicago	48	0	11	27	86
HOLIDAY3FPN5Long BeachHONG KONG SENATORDEIPSeattleHONSHU SILVIA3EST7SeattleHOOD ISLANDC6LU4MiamiHORIZONELNG6MiamiHOUSTON EXPRESS3FQT9HoustonHUMACAOWZJBNorfolkHUME HIGHWAY3EJO6JacksonvilleHYUNDAI DISCOVERY3FTG6SeattleHYUNDAI FORTUNE3FLG6SeattleHYUNDAI FORTUNE3FFS6SeattleHYUNDAI FREEDOM3FFS6SeattleHYUNDAI INDEPENDENCE3FDY6SeattleHYUNDAI INDEPENDENCE3FDY6SeattleINDIAN OCEANC6T2063New York CityINDIAN AHARBORWXN3191ClevelandINLAND SEASWCJ6214Chicago	0	29	0	21	50
HONG KONG SENATORDEIPSeattleHONSHU SILVIA3EST7SeattleHOOD ISLANDC6LU4MiamiHORIZONELNG6MiamiHOUSTON EXPRESS3FQT9HoustonHUMACAOWZJBNorfolkHUME HIGHWAY3EJO6JacksonvilleHYUNDAI DISCOVERY3FFR6SeattleHYUNDAI FORTUNE3FLG6SeattleHYUNDAI FREEDOM3FFS6SeattleHYUNDAI INDEPENDENCE3FDY6SeattleHYUNDAI INDEPENDENCE3FFY6SeattleHYUNDAI INDEPENDENCE3FDY6SeattleINDIAN OCEANC6T2063New York CityINDIAN A HARBORWXN3191ClevelandINLAND SEASWCJ6214Chicago	0	1	0	0	1
HONSHU SILVIA3EST7SeattleHOOD ISLANDC6LU4MiamiHORIZONELNG6MiamiHOUSTON EXPRESS3FQT9HoustonHUMACAOWZJBNorfolkHUMBERGRACHTPEUQHoustonHUME HIGHWAY3EJO6JacksonvilleHYUNDAI DISCOVERY3FFR6SeattleHYUNDAI FORTUNE3FLG6SeattleHYUNDAI FREDOM3FFS6SeattleHYUNDAI IDEPENDENCE3FDY6SeattleHYUNDAI IDERTY3FFT6SeattleHYUNDAI IDERTY3FFT6SeattleINDIAN OCEANC6T2063New York CityINDIAN AHABORWXN3191ClevelandINLAND SEASWCJ6214Chicago	6	6	4	0	16
HOOD ISLANDC6LU4MiamiHORIZONELNG6MiamiHOUSTON EXPRESS3FQT9HoustonHUMACAOWZJBNorfolkHUMBERGRACHTPEUQHoustonHUME HIGHWAY3EJO6SeattleHYUNDAI DISCOVERY3FR66SeattleHYUNDAI FORTUNE3FLG6SeattleHYUNDAI FREEDOM3FFS6SeattleHYUNDAI INBEPENDENCE3FDY6SeattleHYUNDAI LIBERTY3FFT6SeattleINAGINATION3EWJ9MiamiINDIAN OCEANC6T2063New York CityINDIANA HARBORWXN3191ClevelandINLAND SEASWCJ6214Chicago	23	22	4	32	81
HORIZONELNG6MiamiHOUSTON EXPRESS3FQT9HoustonHUMACAOWZJBNorfolkHUMBERGRACHTPEUQHoustonHUME HIGHWAY3EJO6JacksonvilleHYUNDAI DISCOVERY3FFR6SeattleHYUNDAI EXPLORER3FLG6SeattleHYUNDAI FORTUNE3FFS6SeattleHYUNDAI INDEPENDENCE3FDY6SeattleHYUNDAI LIBERTY3FFT6SeattleINAGINATION2EWJ9MiamiINDIAN OCEANC6T2063New York CityINDIANA HARBORWXN3191ClevelandINLAND SEASWCJ6214Chicago	8	7	24	41	80
HOUSTON EXPRESS3FQT9HoustonHUMACAOWZJBNorfolkHUMBERGRACHTPEUQHoustonHUME HIGHWAY3EJO6JacksonvilleHYUNDAI DISCOVERY3FTR6SeattleHYUNDAI EXPLORER3FTG4SeattleHYUNDAI FORTUNE3FLG6SeattleHYUNDAI INDEPENDENCE3FDY6SeattleHYUNDAI LIBERTY3FFT6SeattleIMAGINATION2EWJ9MiamiINDIAN OCEANC672063New York CityINDIANA HARBORWXN3191ClevelandINLAND SEASWCJ6214Chicago	19	3	14	35	71
HUMACAOWZJBNorfolkHUMBERGRACHTPEUQHoustonHUME HIGHWAY3EJO6JacksonvilleHYUNDAI DISCOVERY3FFR6SeattleHYUNDAI EXPLORER3FTG4SeattleHYUNDAI FORTUNE3FLG6SeattleHYUNDAI FREEDOM3FFS6SeattleHYUNDAI INDEPENDENCE3FDY6SeattleHYUNDAI LIBERTY3FFT6SeattleINDIAN OCEANC6T2063New York CityINDIAN AHARBORWXN3191ClevelandINLAND SEASWCJ6214Chicago	27 0	50 0	13 0	0 25	90 25
HUMBERGRACHTPEUQHoustonHUME HIGHWAY3EJO6JacksonvilleHYUNDAI DISCOVERY3FFR6SeattleHYUNDAI EXPLORER3FTG4SeattleHYUNDAI FORTUNE3FLG6SeattleHYUNDAI FREEDOM3FFS6SeattleHYUNDAI INDEPENDENCE3FDY6SeattleHYUNDAI LIBERTY3FFT6SeattleINDIAN OCEANC6T2063New York CityINDIAN A HARBORWXN3191ClevelandINLAND SEASWCJ6214Chicago	25	22	22	23 37	106
HUME HIGHWAY3EJO6JacksonvilleHYUNDAI DISCOVERY3FFR6SeattleHYUNDAI EXPLORER3FTG4SeattleHYUNDAI FORTUNE3FLG6SeattleHYUNDAI FORTUNE3FFS6SeattleHYUNDAI INDEPENDENCE3FDY6SeattleHYUNDAI LIBERTY3FFT6SeattleIMAGINATION3EWJ9MiamiINDIAN OCEANC672063New York CityINDIANA HARBORWXN3191ClevelandINLAND SEASWCJ6214Chicago	23 7	22	47	37	120
HYUNDAI DISCOVERY3FR6SeattleHYUNDAI EXPLORER3FTG4SeattleHYUNDAI FORTUNE3FLG6SeattleHYUNDAI FREEDOM3FFS6SeattleHYUNDAI INDEPENDENCE3FDY6SeattleHYUNDAI LIBERTY3FFT6SeattleIMAGINATION3EWJ9MiamiINDIAN OCEANC6T2063New York CityINDIANA HARBORWXN3191ClevelandINLAND SEASWCJ6214Chicago	23	35	26	22	106
HYUNDAI EXPLORER3FTG4SeattleHYUNDAI FORTUNE3FLG6SeattleHYUNDAI FREEDOM3FFS6SeattleHYUNDAI INDEPENDENCE3FDY6SeattleHYUNDAI LIBERTY3FFT6SeattleIMAGINATION3EWJ9MiamiINDIAN OCEANC6T2063New York CityINDIANA HARBORWXN3191ClevelandINLAND SEASWCJ6214Chicago	29	25	39	31	124
HYUNDAI FORTUNE3FLG6SeattleHYUNDAI FREEDOM3FFS6SeattleHYUNDAI INDEPENDENCE3FDY6SeattleHYUNDAI LIBERTY3FFT6SeattleIMAGINATION3EWJ9MiamiINDIAN OCEANC6T2063New York CityINDIANA HARBORWXN3191ClevelandINLAND SEASWCJ6214Chicago	48	39	37	32	156
HYUNDAI FREEDOM3FFS6SeattleHYUNDAI INDEPENDENCE3FDY6SeattleHYUNDAI LIBERTY3FF76SeattleIMAGINATION3EWJ9MiamiINDIAN OCEANC6T2063New York CityINDIAN A HARBORWXN3191ClevelandINLAND SEASWCJ6214Chicago	7	0	1	0	8
HYUNDAI LIBERTY3FFT6SeattleIMAGINATION3EWJ9MiamiINDIAN OCEANC6T2063New York CityINDIANA HARBORWXN3191ClevelandINLAND SEASWCJ6214Chicago	23	15	25	27	90
IMAGINATION3EWJ9MiamiINDIAN OCEANC6T2063New York CityINDIANA HARBORWXN3191ClevelandINLAND SEASWCJ6214Chicago	1	17	5	6	29
INDIAN OCEANC6T2063New York CityINDIANA HARBORWXN3191ClevelandINLAND SEASWCJ6214Chicago	10	8	10	10	38
INDIANA HARBORWXN3191ClevelandINLAND SEASWCJ6214Chicago	0	15	9	8	32
INLAND SEAS WCJ6214 Chicago	13	0	13	21	47
	27	32	54	17	130
INSPIRATION 3FOA5 Miami	10	1	0	0	11
	15	4	2	3	24
IRENA ARCTICA OXTS2 Miami ISLA DE CEDROS 3FOA6 Seattle	82 27	55 61	77 76	83 30	297 194
ISLA DE CEDROS 3FOA6 Seattle ITB BALTIMORE WXKM Baltimore	5	16	5	0	26
ITB MOBILE KXDB New York City	33	8	0	0	41
ITB NEW YORK WVDG Newark	2	0	5	0	7
IVARAN CONDOR DGGD Houston	60	29	25	42	156
IVARAN EAGLE DNEN Houston	30	47	16	32	125
IVARAN RAVEN DIGF Houston	3	44	47	41	135
IVER EXPLORER PEXV Houston	0	0	16	3	19
IWANUMA MARU 3ESU8 Seattle	35	102	69	84	290
J. DENNIS BONNEY ELLE2 Baltimore	0	7	16	0	23
J.A.W. IGLEHART WTP4966 Cleveland	4	4	0	19	27
JACKLYN M. WCV7620 Chicago	5	7	1	11	24
JACKSONVILLE WNDG Baltimore	47	36	11	19	113
JADE ORIENT ELRY6 Seattle	8	3	9	0	20
JADE PACIFIC ELRY5 Seattle JAMES ELRR6 New Orleans	11 39	5 26	8 32	21 36	45 133
JEB STUART WRGQ Oakland	59 6	20	52 0	82	88
JO CLIPPER PFEZ Baltimore	99	65	43	82 57	264
JOHN G. MUNSON WE3806 Chicago	41	26	14	29	110
JOHN J. BOLAND WF2560 Cleveland	0	0	0	1	1
JOSEPH H. FRANTZ WA6575 Cleveland	5	0	0	0	5
JOSEPH L. BLOCK WXY6216 Chicago	4	8	5	6	23
JOSEPH LYKES ELRZ8 Houston	30	27	39	52	148
JUBILEE 3FPM5 Long Beach	16	24	35	51	126
JULIUS HAMMER KRGJ Jacksonville	6	12	14	35	67
JUSTINE FOSS WYL4978 Seattle	0	0	1	2	3
KANIN ELEO2 New Orleans	20	25	0	23	68
KAPITAN BYANKIN UAGK Seattle	49	40	42	40	171
KAPITAN KONEV UAHV Seattle	24	40	46	46	156



Continued from Page 96

SHIPNAME	CALL	PORT	SEP	OCT	NOV	DEC	TOTAL
KAPITAN MASLOV	UBRO	Seattle	39	30	0	19	88
KAREN ANDRIE	WBS5272	Chicago	17	18	10	6	51
KAREN MAERSK	OZKN2	Seattle	0	0	46	0	46
KATRINE MAERSK	OZLL2	New York City	13	0	9	27	49
KAUAI	WSRH	Long Beach	7	15	13	14	49
KAYE E. BARKER	WCF3012	Cleveland	16	15	7	4	42
KAZIMAH	9KKL	Houston	56	37	67	54	214
KEN SHIN	YJQS2	Seattle	32	26	18	17	93
KEN YO	3FIC5	Seattle	0	20	27	9	56
KENAI	WSNB	Houston	4	2	11	9	26
KENNETH E. HILL	C6FA6 C6FA3	Newark Newark	32 20	9 13	8 10	16 30	65 73
KENNETH T. DERR KENTUCKY HIGHWAY	JKPP	Norfolk	20	21	10 24	30 20	73 86
KINSMAN INDEPENDENT	WUZ7811	Cleveland	71	49	24 46	20 27	80 193
KIWI ARROW	C6HU6	Houston	8	49	40	0	8
KNOCK ALLAN	ELOI6	Houston	14	53	101	11	179
KNUD MAERSK	OYBJ2	New York City	0	0	19	27	46
KOELN EXPRESS	9VBL	New York City	0	77	39	54	170
KRISTEN MAERSK	OYDM2	Seattle	12	0	0	9	21
KURE	3FGN3	Seattle	26	20	21	22	89
LEONARD J. COWLEY	CG2959	Norfolk	0	0	29	30	59
LEOPARDI	V7AU8	Baltimore	19	10	2	0	31
LIBERTY SEA	KPZH	New Orleans	17	0	0	0	17
LIBERTY SPIRIT	WCPU	New Orleans	18	1	0	44	63
LIBERTY STAR	WCBP	New Orleans	24	0	9	0	33
LIBERTY SUN	WCOB	Houston	45	10	20	30	105
LIHUE	WTST	Seattle	29	23	44	36	132
LILAC ACE	3FDL4	Long Beach	15	36	12	78	141
LNG AQUARIUS	WSKJ	Oakland	34	30	38	33	135
LNG CAPRICORN	KHLN	New York City	16	17	15	20	68
LNG LEO	WDZB	New York City	41	35	34	40	150
LNG LIBRA	WDZG	New York City	13	12	26	43	94
LNG TAURUS	WDZW	New York City	7	14	25	22	68
LNG VIRGO	WDZX	New York City	0	35	43	13	91
LOK PRAGATI	ATZS	Seattle	29	9	10	33	81
LONG BEACH	3FOU3	Seattle	44	0	0	0	44
LOOTSGRACHT	PFPT	Houston Baltimore	59 24	32 4	31	34 0	156 29
LOUIS MAERSK LTC CALVIN P. TITUS	OXMA2 KAKG	Baltimore	24 18	4	1 0	6	29 25
LUISE OLDENDORFF	3FOW4	Seattle	0	0	6	37	43
LURLINE	WLVD	Oakland	14	21	29	34	43 98
LUTJENBURG	ELVF6	Long Beach	0	0	29 7	0	98 7
LYKES CHALLANGER	FNHV	Houston	55	54	37	60	206
LYKES COMMANDER	3ELF9	Baltimore	24	20	50	68	162
LYKES DISCOVERER	WGXO	Houston	34	77	63	65	239
LYKES EXPLORER	WGLA	Houston	17	21	37	34	109
LYKES HAWK	ELVB6	Houston	18	16	32	36	102
LYKES LIBERATOR	WGXN	Houston	20	49	39	48	156
LYKES NAVIGATOR	WGMJ	Houston	26	29	26	17	98
LYKES PATHFINDER	3EJT9	Baltimore	1	34	0	0	35
M/V SP5. ERIC G. GIBSON	KAKF	Baltimore	19	12	0	0	31
MAASDAM	PFRO	Miami	9	1	23	0	33
MACKINAC BRIDGE	JKES	Long Beach	72	64	48	108	292
MADISON MAERSK	OVJB2	Oakland	41	13	29	20	103
MAERSK CALIFORNIA	WCX5083	Miami	36	28	0	0	64
MAERSK COLORADO	WCX5081	Miami	0	13	3	0	16
MAERSK GANNET	GJLK	Miami	3	0	0	0	3
MAERSK GIANT	OU2465	Miami	224	244	238	240	946
MAERSK SCOTLAND	MXAR9	Houston	12	12	25	34	83
MAERSK SEA	S6CW	Seattle	67	54	64	78	263
MAERSK SHETLAND	MSQK3	Miami	54	48	25	17	144
MAERSK SOMERSET	MQVF8	New Orleans	46	46	51	67	210
MAERSK STAFFORD	MRSS9	New Orleans	44	42	52	4	142
MAERSK SUN	S6ES	Seattle	0	11	0	0	11
MAERSK SURREY	MRSG8	Houston	47	49	19	13	128
MAERSK TAIKI	9VIG WCV2486	Baltimore	0	0	0	8	8
MAERSK TENNESSEE	WCX3486 WCX3249	Miami	39 51	38 9	46	34	157 90
MAERSK TEXAS MAGLEBY MAERSK	WCX3249 OUSH2	Miami Newark	0	9	13 5	17 3	90
MAGLEBY MAERSK MAHARASHTRA	VTSQ	Seattle	0	1	5	3 0	9
MAHANAJELNA	V 13U						
MAHIMAHI	WHRN	Oakland	42	48	72	33	195

VOS Cooperative Ship Reports

Continued from Page 97

SHIP NAME	CALL	PORT	SEP	OCT	NOV	DEC	TOTAL
MAIRANGI BAY	GXEW	Long Beach	35	57	75	64	231
MAJESTY OF THE SEAS	LAOI4	Miami	15	59	35	13	122
MANHATTAN BRIDGE	3FWL4	Long Beach	58	76	41	55	230
MANOA	KDBG	Oakland	53	61	23	41	178
MANUKAI MARCHEN MAERSK	KNLO OWDQ2	Oakland	0 27	6 15	17 12	5 16	28 70
MARCHEN MAERSK MAREN MAERSK	OWDQ2 OWZU2	Long Beach Long Beach	3	15	23	18	70 59
MARGRETHE MAERSK	OW202 OYSN2	Long Beach	23	15	0	7	47
MARIE MAERSK	OULL2	Newark	9	19	18	20	66
MARINE CHEMIST	KMCB	Houston	11	0	8	38	57
MARINE COLUMBIA	KLKZ	Oakland	8	0	0	0	8
MARIT MAERSK	OZFC2	Miami	15	6	5	9	35
MARK HANNAH	WYZ5243	Chicago	11	26	13	17	67
MATHILDE MAERSK	OUUU2	Long Beach	22	18	23	14	77
MATSONIA	KHRC	Oakland	6	12	27	50	95
MAUI	WSLH	Long Beach	49	37	56	46	188
MAURICE EWING	WLDZ	Newark	45	27	29	45	146
MAYAGUEZ	WZJE	Jacksonville	31	21	12	26	90
MAYVIEW MAERSK	OWEB2 OUZW2	Oakland Newark	12 25	27 7	24 25	18 15	81 72
MC-KINNEY MAERSK MEDUSA CHALLENGER	WA4659	Cleveland	25 67	80	25 66	100	313
MEDUSA CHALLENGER MEKHANIK KALYUZHNIY	UFLO	Seattle	42	12	29	39	122
MEKHANIK KALI UZHNI MEKHANIK MOLDOVANOV	UIKI	Seattle	42 29	38	29 59	82	208
MELBOURNE STAR	C6JY6	Newark	55	14	0	0	69
MELVILLE	WECB	Long Beach	48	65	65	1	179
MERCURY ACE	JFMO	Norfolk	25	0	0	15	40
MESABI MINER	WYQ4356	Cleveland	31	60	30	86	207
METEOR	DBBH	Houston	70	657	663	656	2046
METTE MAERSK	OXKT2	Long Beach	14	9	15	36	74
MICHIGAN	WRB4141	Chicago	21	2	22	2	47
MIDDLETOWN	WR3225	Cleveland	17	24	13	0	54
MING ASIA	BDEA	New York City	22	20	21	32	95
MING PEACE	ELVR9	Long Beach	0	0	0	1	1
MOKIHANA	WNRD	Oakland	39	4	33	36	112
MOKU PAHU	WBWK	Oakland	47	50	42	19	158
MORELOS	PGBB	Houston	32	47	55	34	168
MORMACSKY	WMBQ	New York City	25	3	1	15	44
MORMACSTAR MORMACSUN	KGDF WMBK	Houston Norfolk	25 31	7 49	14 34	24 24	70 138
MOSEL ORE	ELRE5	Norfolk	0	49	34 37	24 58	95
MSC BOSTON	9HGP4	New York City	45	60	36	58 67	208
MSC GINA	C4LV	New York City	33	34	30	0	208 97
MSC NEW YORK	9HIG4	New York City	28	42	56	53	179
MV CONTSHIP ROME	ELVZ6	Norfolk	23	57	38	19	137
MV MIRANDA	3FRO4	Norfolk	0	10	51	0	61
MYRON C. TAYLOR	WA8463	Chicago	13	12	0	3	28
MYSTIC	PCCQ	Long Beach	72	33	41	62	208
NADA II	ELAV2	Seattle	14	0	0	0	14
NAJA ARCTICA	OXVH2	Miami	107	98	133	58	396
NATHANIEL B. PALMER	WBP3210	Seattle	14	0	0	27	41
NATIONAL DIGNITY	DZRG	Long Beach	12	4	0	0	16
NEDLLOYD HOLLAND	KRHX	Houston	48	43	53	48	192
NEDLLOYD MONTEVIDEO	PGAF	Long Beach	65	47	0	28	140
NEDLLOYD RALEIGH BAY	PHKG	Houston	9	16	27	36	88
NELVANA NEPTUNE ACE	YJWZ7 JFLX	Baltimore	3 0	0 22	6	8 0	17
NEPTUNE ACE NEPTUNE RHODONITE	ELJP4	Long Beach Long Beach	20	6	3 27	0	25 53
NEW HORIZON	WKWB	Long Beach	20 14	38	13	0	65
NEW NIKKI	3FHG5	Seattle	64	11	44	42	161
NEWARK BAY	WPKS	Houston	86	75	54	65	280
NIEUW AMSTERDAM	PGGQ	Long Beach	13	45	28	14	100
NOAA DAVID STARR JORDAN	WTDK	Seattle	65	30	71	24	190
NOAA SHIP ALBATROSS IV	WMVF	Norfolk	31	96	73	0	200
NOAA SHIP DELAWARE II	KNBD	New York City	93	55	0	0	148
NOAA SHIP FERREL	WTEZ	Norfolk	38	24	10	0	72
NOAA SHIP KA'IMIMOANA	WTEU	Seattle	232	62	161	52	507
NOAA SHIP MCARTHUR	WTEJ	Seattle	198	151	174	62	585
NOAA SHIP MILLER FREEMAN	WTDM	Seattle	161	113	106	0	380
NOAA SHIP OREGON II	WTDO	New Orleans	130	82	90	0	302
NOAA SHIP RAINIER	WTEF	Seattle	82	79	5	0	166
NOAA SHIP RONALD H BROWN	WTEC	New Orleans	83	99	91	27	300



Continued from Page 98

SHIP NAME	CALL	PORT	SEP	OCT	NOV	DEC	TOTAL
NOAA SHIP T. CROMWELL	WTDF	Seattle	30	70	12	37	149
NOAA SHIP WHITING	WTEW	Baltimore	6	26	13	0	45
NOAAS GORDON GUNTER	WTEO	New Orleans	39	41	21	23	124
NOBEL STAR	KRPP	Houston	14	8	25	38	85
NOL AMAZONITE	9VBX	Long Beach	0	1	0	0	1
NOL DIAMOND	9VYT	Long Beach	4	0	0	0	4
NOL STENO	ZCBD4	New York City	42	44	43	46	175
NOLIZWE	MQLN7	New York City	55	48	36	62	201
NOMZI	MTQU3	Baltimore	70 25	59	42	43	214 99
NOORDAM NORASIA SHANGHAI	PGHT DNHS	Miami New York City	25 18	24 8	31 4	19 14	99 44
NORD JAHRE TRANSPORTER	LACF4	Baltimore	18	8 10	4 8	4	26
NORDMAX	P3YS5	Seattle	82	43	72	22	219
NORDMORITZ	P3YR5	Seattle	57	78	24	62	21)
NORTHERN LIGHTS	WFJK	New Orleans	85	47	64	57	253
NORWAY	C6CM7	Miami	14	1	0	3	18
NORWEGIAN WIND	C6LG6	Miami	0	0	1	0	1
NOSAC YOHJIN	3FCR5	New York City	0	0	0	1	1
NTABENI	3EGR6	Houston	63	22	41	73	199
NUERNBERG EXPRESS	9VBK	Houston	712	724	703	723	2862
NYK SEABREEZE	ELNJ3	Seattle	57	31	40	51	179
NYK SPRINGTIDE	S6CZ	Seattle	9	11	8	16	44
NYK STARLIGHT	3FUX6	Long Beach	47	39	46	32	164
NYK SURFWIND	ELOT3	Seattle	0	3	2	3	8
OCEAN CAMELLIA	3FTR6	Seattle	0	0	0	17	17
OCEAN CITY	WCYR	Houston	34	39	24	7	104
OCEAN CLIPPER	3EXI7	New Orleans	0	0	5	60 76	65
OCEAN PALM OCEAN SERENE	3FDO7 DURY	Seattle Seattle	72 1	40 0	73 0	76 0	261
OCEAN SERENE OCEAN SPIRIT	ELKI8	Seattle	11	0	0	0	11
OCEANBREEZE	ELLY4	Miami	45	27	22	21	115
OGLEBAY NORTON	WAQ3521	Cleveland	-+5	11	33	21	72
OLEANDER	PJJU	Newark	8	0	4	0	12
OLYMPIAN HIGHWAY	3FSH4	Seattle	5	21	24	30	80
OOCL AMERICA	ELSM7	Oakland	39	42	30	1	112
OOCL CALIFORNIA	ELSA4	Seattle	24	26	0	0	50
OOCL CHINA	ELSU8	Long Beach	22	34	5	0	61
OOCL FAIR	ELFV2	Long Beach	27	0	0	0	27
OOCL FAIR	VRWB8	Long Beach	0	0	13	19	32
OOCL FAITH	ELFU9	Norfolk	32	24	27	37	120
OOCL FIDELITY	ELFV8	Long Beach	28	37	42	13	120
OOCL FORTUNE	ELFU8	Norfolk	18	11	19	1	49
OOCL FREEDOM	VRCV	Norfolk	51	56	41	27	175
OOCL FRIENDSHIP	ELFV3	Long Beach	34	16	0	0	50
OOCL HONG KONG OOCL INNOVATION	VRVA5 WPWH	Oakland Houston	35 36	26 28	36 48	37 28	134 140
OOCL INSPIRATION	KRPB	Houston	59	28 48	48	28 68	221
OOCL JAPAN	ELSU6	Long Beach	57	40	40	0	57
ORIANA	GVSN	Miami	41	45	71	50	207
ORIENTAL ROAD	3FXT6	Houston	59	20	33	0	112
ORIENTE GRACE	3FHT4	Seattle	13	34	5	31	83
ORIENTE HOPE	3ETH4	Seattle	10	13	18	12	53
ORIENTE NOBLE	3FVF5	Seattle	49	26	0	19	94
ORIENTE VICTORIA	3FVG8	Seattle	8	13	4	0	25
OVERSEAS JOYCE	WUQL	Jacksonville	44	43	55	51	193
OVERSEAS MARILYN	WFQB	Houston	0	38	3	16	57
OVERSEAS NEW ORLEANS	WFKW	Houston	36	43	26	12	117
OVERSEAS NEW YORK	WMCK	Houston	15	8	5	13	41
OVERSEAS OHIO	WJBG	Oakland	23	11	7	16	57
OVERSEAS PHILADELPHIA	WGDB	Houston	5	0	0	15	20
OVERSEAS WASHINGTON	WFGV	Houston	7	19	17	15	58
P & O NEDLLOYD BUENOS AI	PGEC	Houston	6	20	8	27	61 56
P & O NEDLLOYD VERA CRUZ	PGFE	Houston New York City	2 9	11	21	22	56
P&O NEDLLOYD CHILE	DVRA	New York City		3	7	0	19
P&O NEDLLOYD HOUSTON	PGEB	Houston	30	22 34	21	36 23	109 104
P&O NEDLLOYD LOS ANGELES P&O NEDLLOYD TEXAS	PGDW ZCBF6	Long Beach Houston	27 71	34 62	20 56	23 50	239
PACDREAM	ELQO6	Seattle	12	20	4	2	38
PACDUKE	A8SL	Seattle	/	14	11	Q	41
PACDUKE PACIFIC HIRO	A8SL 3FOY5	Seattle Seattle	7 0	14 0	11 0	9 28	41 28



Continued from Page 99

PACKING ELBX3 Seattle 16 5 PACOCEAN EJE3 Seattle 25 28 PACPRINCE ELED7 Seattle 4 13 PACPRINCES ELED8 Houston 0 15 PACROSE Y1QK2 Seattle 2 0 PATRIOT KGBQ Houston 0 03 PAUL BUCK KDGR Houston 0 0 PEARL ACE VRIN4 Seattle 72 33 PEGGY DOW PIOY Long Beach 0 0 PFC DEWAYNET WILLIAMS WIKJ Norfolk 0 4 PFC WILMAB B.AUGH KRPW Norfolk 0 4 PFC WILMAB B.AUGH KRPW Norfolk 212 197 PILADELPHIA KSYP Baltimore 0 0 PHILADELPHIA KSYP Baltimore 2 75 POTOMACTRADER WXBZ Houston 3 0 PR			TOTAL
PACPRINCEELED7Sentic413PACRENCESSELED8Houston015PACROSEYUGK2Seattle20PATRIOTKGBQHouston03PAUL BUCKKDORHouston03PAUL BUCKKDORHouston03PAUL R TREGURTHAWYR4481Cleveland1115PEGCY DOWPIOYLog Beach00PFC DEWAYNE T. WILLIAMSWIKJNorfolk04PFC DEWAYNE T. WILLIAMSWIKJNorfolk04PFC CEUGENE A. OBREGONWHAQNorfolk913PHILPR C. CLARKEWES592Chicago2549PHILPR C. CLARKEWES592Chicago2549PIERE FORTINCG3678Norfolk212197PINO GLORIAJEZWTSeattle30JPISCES EXPLORERMWQD5Long Beach5542PRESIDENT ADAMSWRWOakland3142PRESIDENT ADAMSWRYWOakland3142PRESIDENT RANCEWCY2383Houston3438PRESIDENT REANCEDYWRYEOakland6465PRESIDENT REANCEDYWRYEOakland6465PRESIDENT REANCEDYWRYEOakland5176PRESUDENT REANCEDYWRYEOakland5250PRESIDENT REANCEDYWRYEOakland5496PRESUDENT REANCEDY<	7	16	44
PACPRINCESSELEDRHouston015PACROSEYUQK2Seattle20PATRIOTKGBQHouston60PAUL R. TREGURTHAWYR4481Cleveland1115PERALACEVRUN4Seattle7233PEGGY DOWPIOYLong Beach00PFC EUGENE A. ORBEGONWHAQNorfolk00PFC EUGENE A. ORBEGONWHAQNorfolk00PFC EUGENE A. ORBEGONWHAQNorfolk00PHILADELPHAKSYPBalinnore00PHILADELPHASEZW7Seattle30PISCES EXPLORERMWDD5Long Beach6278POTOMAC TRADERWRZHouston3838POTOMAC TRADERWRZHouston3838PRESIDENT GRANTWCY2098Long Beach6278POTOMAC TRADERWRYCOakland4940PRESIDENT ADAMSWRYCOakland5142PRESIDENT HOVERWCY2098Long Beach3415PRESIDENT HOVERWRYDOakland6465PRESIDENT HOVERWRYEOakland5142PRESIDENT HOVERWRYDOakland5451PRESIDENT HOVERWRYDOakland5451PRESIDENT RENNEDYWRYEOakland5451PRESIDENT RENNEDYWRYEOakland5765PRESIDENT RENNEDY<	28	25	106
PACROSEYQR2Seattle20PATRIOTKGBQHouston60PAUL BUCKKCGRHouston03PAUL R. TREGURTHAWYR4481Cleveland1115PEARL ACEVRUN4Seattle7233PEGGY DOWPIOYLong Beach00PFC DEWAYNE T. WILLIAMSWIKJNorfolk04PFC DEWAYNE T. WILLIAMSWIKJNorfolk913PHLADELPHIAKSPPBaltinore00PFC WILLIAMSKKPWNorfolk212197PHILIP, C.LARKEWE3592Chicago2549PHERE FORTINCG2678Norfolk212197PIOROGLORIA3EZW7Seattle30PISCES EXPLORERMWQD5Long Beach4578POLYNESIADSNZLong Beach5542PRESIDENT ADAMSWKWOakland3142PRESIDENT ROAVERWCY2883Houston3838PRESIDENT ROAVERWCY2883Houston3838PRESIDENT RUMANWNDPOakland6465PRESIDENT RUMANWNDPOakland6465PRESIDENT RUMANWNDPOakland5250PRESIDENT RUMANWNDPOakland5477PRESIDENT RUMANWNDPOakland6465PRESIDENT RUMANWNDPOakland6465PRESIDENT RUMANWNDP <td>5</td> <td>9</td> <td>31</td>	5	9	31
PATRIOT KößQ Houston 6 0 PALL BUCK KDCR Houston 0 3 PALU R. TREGURTHA WYR4481 Cleveland 11 15 PEARL ACE VRUN4 Seatule 72 33 PEGGY DOW PIOY Long Beach 0 0 PFC EUGERS A. OBREGON WHAQ Norfolk 0 0 PFC EUGERS A. OBREGON WHAQ Norfolk 2 13 PHLADELPHIA KSYP Baltimore 0 0 PHLADELPHIA KSYP Baltimore 3 0 PINO GLORIA 3EZW7 Seattle 3 0 PINC MACTRADER WSE Long Beach 55 42 PRESIDENT TADAMS WRYW Oakland 51 42	15	0	30
PAUL BUCKKDCRHouson03PAUL R. TREGURTHAWYR4481Cleveland1115PEARL ACEYRUN4Seattle7233PEGGY DOWPIOYLong Beach00PFC DEWAYNE T. WILLIAMSWIKJNorfoik04PFC DEWAYNE T. WILLIAMSWIKJNorfoik014PFC CEUGENE A. OBREGONWHAQNorfoik00PFC WILLIAM B. BAUGHKRPWNorfoik21197PFC WILLIAM B. BAUGHKSYPBaltimore00PHILPR CLARKEWE3592Chicago2549PISCES EXPLORERMWQD5Long Beach4579POLYNESIADSNZLong Beach4579POLYNESIADSNZHouston5451PRESIDENT ADAMSWRYWOakland4040PRESIDENT HOOVERWCY2098Long Beach5542PRESIDENT HOOVERWCY2098Long Beach3142PRESIDENT POLKWRYDOakland5250PRESIDENT POLKWRYDOakland5250PRESIDENT POLKWRYDOakland5250PRESIDENT POLKWRYDOakland5250PRESIDENT POLKWZ4283Long Beach10PRESUENT KENNEDYWRYDOakland5250PRESUENT KENNEDYWRYDOakland5250PRESUENT KENNEDYWRYDOakland5557	0	0	2
PAUL R. TREGURTHAWY RV4481Cleveland1115PEARL ACEVR UN4Seattle7233PEGGY DOWPIOYLong Beach00PFC EUGENE A. OBREGONWHAQNorfoik04PFC FUGENE A. OBREGONWHAQNorfoik00PHIL ADELPHIAKSYPBaltimore00PHILADELPHIAKSYPBaltimore00PHILADELPHIAKSYPBaltimore00PHILADELPHIAKSYPBaltimore30PISO GLORIA3EZW7Seattle30PISO SE EXPLORERMWQD5Long Beach6278POTOMAC TRADERWXBZHouston5451PRESIDENT GAANTWCY2098Long Beach5542PRESIDENT GAANTWCY2098Long Beach3838PRESIDENT GAANTWCY2098Long Beach3634PRESIDENT RENNEDYWRYEOakland515542PRESIDENT RENNEDYWRYDOakland525050PRESIDENT RUMANWNDPOakland52505229PREDEOT SCANDINAVIAWCY3438Long Beach1515PRESUDENT RUMANWNDPOakland525050PRESUDENT RUMANWDNDOakland51576PRESUDENT RUMANWCY3438Long Beach1557PRESUDENT RUMANWDNDMaimi576PR	0	18	24
PEARLACEVRUN4Seattle7233PEGGY DOWPIOYLong Beach00PFC DEWAYNE T. WILLIAMSWJKJNorfolk00PFC DEUGENE A. OBREGONWHAQNorfolk04PFC WILLIAM B. BAUGHKKPWNorfolk913PHILLPR. CLARKEWE3592Chicago2549PHILIPR. CLARKEWE3592Chicago2549PISCES EXPLORERMWQD5Long Beach4579POLYNESIAD5NZLong Beach6278POTOMAC TRADERWXBZHouston5451PRESIDENT GRANTWC2098Long Beach5542PRESIDENT GRANTWC2098Long Beach5542PRESIDENT HOOVERWCY2883Houston3838PRESIDENT HOOVERWCY2098Long Beach5542PRESIDENT NEWNYWARDOakland5250PRESIDENT NEWNANWRYDOakland5250PRESIDENT NEWNANWCY2098Long Beach3415PRESIDENT NEWNANWCY3438Long Beach3104PRESUENT KUMANWCY3438Long Beach3576PRESUENT KUMANWCY3438Long Beach10PRINCE OF GALTIMORE IIWUW2120Baltimore2118PRINCE WILLIAM SOUNDWSDXLong Beach7766PROJECT ORIENTPJAGBaltimore2971PUDONG SENATORDQ	21	5	29
PEGGY DOWPIOYLong Beach00PFC DEGRNA A. OBREGONWHAQNorfolk0PFC EUGENE A. OBREGONWHAQNorfolk9PFC EUGENE A. OBREGONWHAQNorfolk9PHLADELPHIAKSYPBaltimore00DPHLADELPHIAKSYPPILADELPHIAKSYPBaltimore00C02678Norfolk212PINO GLORIA3EZW7Seattle30PISCES EXPLORERMVQD5Long Beach450DYNSEJADSNZLong Beach6278POTOMAC TRADERWXBZHouston5490 TOMAC TRADERWXBZHouston5442PRESIDENT GRANTWCY2098Long Beach5542PRESIDENT GRANTWCY2083Houston3838PRESIDENT TRUMANWNDPOakland6465PRESIDENT TRUMANWNDPOakland5250PRESIDENT TRUMANWNDPOakland5250PRESIDENT TRUMANWNDPOakland5250PRESIDENT TRUMANWNDPOakland5415PRESUDENT RUMANWNDPOakland5415PRESUDENT RUMANWNDPOakland5415PRESUDENT RUMANWNDPOakland5455PRESUDENT RUMANWNDPOakland5455PRESUDENT RUMANWNDPOakland5456PRESUDENT RUMANWNDP </td <td>26 88</td> <td>28 36</td> <td>80 229</td>	26 88	28 36	80 229
FFC DEWAYNE T. WILLIAMSWIKJNorfolk00PFC EUGENE A. OBREGONWHAQNorfolk04PFC WILLIAM B. BAUGHKRPWNorfolk913PHILADELPHIAKSYPBaltimore00PHILIP R. CLARKEWE3592Chicago2549PIERRE FORTINCG2678Norfolk212197PINO GLORIA3EZW7Seattle30PISCES EXPLORERMWQD5Long Beach4579POTYNESIADSNZLong Beach6278POTOMAC TRADERWKBZHouston5451PRESIDENT ADAMSWRYWOakland4040PRESIDENT HOVERWCY2098Long Beach5542PRESIDENT HOVERWCY2833Houston3838PRESIDENT FOLKWRYCOakland5157PRESIDENT RUMANWNDPOakland5250PRESIDENT WILSONWCY2438Long Beach3415PRESUDENT WILSONWCY2438Long Beach3415PRESUDENT WILSONWCY2438Long Beach1410PRINCE OF OCEAN3ECO9Seattle376PRINCE OF OCEAN3ECO9Seattle376PRINCE SO F SCANDINAVIAOWEN2Miami477PUDONG SENATORDQVISeattle577PUSONS ENATORDQVISeattle3746QUEEN ATARCGIZ3Houston45	0	1	1
PFC EUGENE A. ORREGONWHAQNorfolk04PFC WILLIAM B. BAUGHKRPWNorfolk913PFC WILLIAM B. BAUGHKSYPBalimore00PHILADELPHAKSYPBalimore00PHILADELPHAKSYPBalimore100PHILADELPHAKSYPBalimore30PIERRE FORTINCG2678Norfolk212197PINO GLORIA3EZW7Seattle30PISCES EXPLORERMWOD5Long Beach6278POTOMAC TRADERWXBZHouston5451PRESIDENT ADAMSWRYWOakland4040PRESIDENT GRANTWCY2098Long Beach5542PRESIDENT HOOVERWCY20983Houston3838PRESIDENT HOOVERWCY20983Houston3838PRESIDENT FOLKWRYDOakland5166PRESIDENT TRUMANWNDPOakland5250PRESIDENT TRUMANWNDPOakland5250PRIDE OF GALTIMORE IIWUZ120Baltimore2118PRINCE OF OCEAN3ECO9Seattle2569PRINCE WILLIAM SOUNDWSDXLong Beach10PRINCE WILLIAM SOUNDWSDXLong Beach11PUDONG SENATORDQVISeattle577PUDONG SENATORDQVISeattle577PUEN OF SCANDINAVIAOUSESMiami47<	0	1	1
PFC WILLIAM B. BAUGHKRPVNorfolk913PHILADELPHIAKSYPBaltimore00PHILIP R. CLARKEWE3592Chicago2549PIERRE FORTINCG2678Norfolk212197PINO GLORIA3EZW7Seattle30PISCES EXPLORERMWQD5Long Beach4579POLYNESIAD5NZLong Beach4571POTOMAC TRADERWXBZHouston5451PRESIDENT ADAMSWRYWOakland4940PRESIDENT GRANTWCY2098Long Beach5542PRESIDENT HOOVERWCY2833Houston3838PRESIDENT POLKWRYEOakland5767PRESIDENT POLKWRYDOakland5250PRESIDENT WILSONWCY3438Long Beach3415PRESUDENT WILSONWCY3438Long Beach10PRINCE OF OCEAN3ECO9Seattle2569PRINCE OF OCEAN3ECO9Seattle557PRINCE SO F SCANDINAVIAOWEN2Miami8947PROJCC WILLIAM SOUNDWSDXLong Beach10PRINCE SO F SCANDINAVIAOWEN2Miami4747PROJECT ARABIAPIKPMiami4747PROJECT ARABIAPIKPMiami4747PROJECT ARABIADQVISeattle357PUSAN SENATORDQVGSeattle360<	9	12	25
PHILADELPHIAKSYPBaltimore00PHILIP R. CLARKEWE3592Chicago2549PHIRRE FORTINCG2678Norfolk212197PINO GLORIA3EZW7Seattle30PISCES EXPENCRERMWQD5Long Beach4579POLYNESIADSNZLong Beach6278POTIOMAC TRADERWXBZHouston5451PRESIDENT GRANTWCY2098Long Beach5542PRESIDENT GRANTWCY2098Long Beach5542PRESIDENT JACKSONWRYCOakland3142PRESIDENT KENNEDYWRYEOakland6465PRESIDENT TRUMANWNDPOakland5250PRESIDENT TRUMANWNDPOakland5250PRESUDENT TRUMANWCY3438Long Beach3415PRESQUE ISLEWZE4928Chicago2599PRINCE OF COCAN3ECO9Seattle2569PRINCE OF OCEAN3ECO9Seattle361PROJECT ARABIAPIKPMiami5767PROJECT ORIENTPJAGBaltimore2971PUDONG SCANDINAVIAOWEN2Miami4743QUEEN MADRIACGIZ3Houston4569RINAEDANCGIZ3Houston4569RINCE OF SCANDINAVIAOUSE6Miami4743QUEEN SLAND STARCGIZ3Houston90<	3	3	28
PIERRE FORTINCG2678Norfok212197PINO GLORIA3EZW7Seattle30PISCES EXPLORERMWQD5Long Beach4579POLYNESIAD5NZLong Beach6278POTOMAC TRADERWXBZHouston5451PRESIDENT ADAMSWRYWOakland4940PRESIDENT GRANTWCY2098Long Beach5542PRESIDENT HOOVERWCY22883Houston3838PRESIDENT JACKSONWRYCOakland6465PRESIDENT TRUMANWNDPOakland5250PRESIDENT TRUMANWNDPOakland5250PRESIDENT TRUMANWNDPOakland5250PRESUE SILEWZE4928Chicago2529PRINCE OF CALNSEC09Seattle2569PRINCE WILLIAM SOUNDWSDXLong Beach10PRINCE WILLIAM SOUNDWSDXLong Beach10PROLECT ARABIAPIAGBaltimore2971PUDONG SCANDINAVIAOWEN2Miami576PROLECT ORIENTPJAGBaltimore2971PUDANG SCANDINAVIAOUSE6Miami4743QUEEN OF SCANDINAVIAOUSE6Miami4774QUEEN SCANDINAVIAOUSE6Miami4774QUEEN SCANDINAVIAOUSE6Miami4743RAIN PADMINIATSRNorfolk4743<	0	27	27
PINO GLORIA3EZW7Seattle30PISCES EXPLORERMWQD5Long Beach6278POTONAC TRADERDSNZLong Beach6278POTOMAC TRADERWXBZHouston5451PRESIDENT ADAMSWRYWOakland4940PRESIDENT GRANTWCY2098Long Beach5542PRESIDENT HOOVERWCY2083Houston3838PRESIDENT HOOVERWRYCOakland3142PRESIDENT FOLKWRYCOakland5767PRESIDENT TRUMANWNDPOakland5250PRESIDENT TRUMANWNDPOakland5250PRESIDENT TRUMANWCY3438Long Beach3415PRESUE ISLEWZE4928Chicago2529PRIDE OF BALTIMORE IIWU2120Baltimore2118PRINCE WILLIAM SOUNDWSDXLong Beach100PRINCESS OF SCANDINAVIAOWEN2Miami8947PROJECT ORIENTPIAGBaltimore2971PUDONG SENATORDQVGSeattle3746QUEEN ELZABETH 2GBTNew York City6156QUEEN OF SCANDINAVIAOUSE6Miami4747QUEEN SLAND STARCofIZ3Houston490QUEEN OF SCANDINAVIAOUSE6Miami10QUEEN OF SCANDINAVIAOUSE6Miami4747QUEEN SLAND STARCofIZ3 <t< td=""><td>77</td><td>59</td><td>210</td></t<>	77	59	210
PISCES EXPLORERMWQD5Long Beach4579POLYNESIADSNZLong Beach6278POTOMAC TRADERWXBZHouston5451PRESIDENT ADAMSWRYWOakland4940PRESIDENT GRANTWCY2098Long Beach5542PRESIDENT HOVERWCY2883Houston3838PRESIDENT HOVERWCY2883Houston3876PRESIDENT NENNEDYWRYCOakland6465PRESIDENT NENNEDYWRYDOakland6465PRESIDENT RUMANWNDPOakland6465PRESUDENT WILSONWCY3438Long Beach3415PRESUE ISLEWZE4928Chicago2569PRINCE OF OCEAN3ECO9Seattle2569PRINCE WILLIAM SOUNDWSDXLong Beach10PROJECT ARABIAPIKPMiami576PROJECT ORIENTPJAGBaltimore2971PUDONG SENATORDQVISeattle3557PUSAN SENATORDQVGSeattle3746QUEEN FLZABETH2GBTTNew York City6156QUEEN OF SCANDINAVIAOUSE6Miami4747QUEEN OF SCANDINAVIAOUSE6Miami4747QUEEN OF SCANDINAVIAOUSE6Miami400QUEEN OF SCANDINAVIAOUSE6Miami4747QUEEN OF SCANDINAVIAOUSE6Miami<	42	0	451
POLYNESIADSNZLong Beach6278POTOMAC TRADERWXBZHouston5451PRESIDENT ADAMSWRYWOakland40PRESIDENT ADAMSWRYWOakland5542PRESIDENT GRANTWCY2098Long Beach5542PRESIDENT HOOVERWCY2883Houston3838PRESIDENT JACKSONWRYCOakland5142PRESIDENT KENNEDYWRYEOakland6465PRESIDENT RUMANWNDPOakland6465PRESIDENT TRUMANWNDPOakland5250PRESIDENT WILSONWCY3438Long Beach3415PRESUE ISLEWZE4928Chicago2529PRIDE OF BALTIMORE IIWUW2120Baltimore2118PRINCE WILLIAM SOUNDWSDXLong Beach10PRINCE SO F SCANDINAVIAOWEN2Miami576PROJECT ARABIAPIKPMiami576PROJECT ARABIADQVGSeattle557PUSAN SENATORDQVGSeattle569QUEEN OF SCANDINAVIAOUSE6Miami4747QUEEN SLAD STARCGIX3Houston4569RAIN BOM BIDGE3EYX9Long Beach11QUEEN SLAD STARCGIX3Houston90RAIN PADMINIATSRNorfolk00RESERVEWRD2Norfolk4743RA	16	11	30
POTOMAC TRADERWXBZHouston5451PRESIDENT ADAMSWRYWOakland4940PRESIDENT GRANTWCY2088Long Beach5542PRESIDENT HOOVERWCY2883Houston3838PRESIDENT KENNEDYWRYCOakland5167PRESIDENT KENNEDYWRYEOakland6465PRESIDENT WILSONWCY2438Long Beach3415PRESIDENT WILSONWCY3438Long Beach3415PRESIDENT WILSONWCY3438Chicago2529PRIDE OF BALTIMORE IIWUW2120Baltimore2118PRINCE OF OCEAN3ECO9Seattle2569PRINCE WILLIAM SOUNDWSDXLong Beach10PRINCE SO F SCANDINAVIAOWEN2Miami8947PROJECT ORIENTPIAGBaltimore2971PUDONG SENATORDQVISeattle3746QUEEN FLIZABETH2GBTTNew York City6156QUEEN GEACANDINAVIAOUSE6Miami4747QUEEN SLIZABETH2GBTTNew York City6156QUEEN OF SCANDINAVIAOUSE6Miami4747QUEEN SLIZABETH2GBTTNew York City6156QUEEN DIZABETH2GBTTNew York City6156QUEEN SLIZABETH2GBTTNew York City6156QUEEN SLIZABETH2GBTTNew York City6156 <t< td=""><td>47</td><td>52</td><td>223</td></t<>	47	52	223
PRESIDENT ADAMSWRYWOakland4940PRESIDENT GRANTWCY2088Long Beach5542PRESIDENT HOOVERWCY2833Houston3838PRESIDENT HOOVERWRYCOakland3142PRESIDENT KENNEDYWRYEOakland5767PRESIDENT KENNEDYWRYDOakland5250PRESIDENT RUMANWNDPOakland5250PRESIDENT WILSONWCY3438Long Beach3415PRESOUE ISLEWZE4928Chicago2529PRIDE OF BALTIMORE IIWUW2120Baltimore2118PRINCE OF OCEAN3ECO9Seattle2569PRINCE WILLIAM SOUNDWSDXLong Beach10PRINCE SO F SCANDINAVIAOWEN2Miami576PROJECT ARABIAPIKPMiami576PROJECT ARABIADQVISeattle3746QUEEN ELIZABETH 2GBTTNew York City6156QUEEN SCANDINAVIAOUSE6Miami4747QUEENSLAND STARC6IZ3Houston4569R. H.J DEANCGINLong Beach11RAINBOW BRIDGE3EYX9Long Beach11RAINBOW BRIDGE3EYX9Long Beach11RAINBOW BRIDGEBEY2376Cleveland00RESERVEWE7207Cleveland00RESERVEWE7207Cleveland1 </td <td>69</td> <td>67</td> <td>276</td>	69	67	276
PRESIDENT GRANTWCY2098Long Beach5542PRESIDENT HOOVERWCY2883Houston3838PRESIDENT HOOVERWRYCOakland3142PRESIDENT KENNEDYWRYCOakland5767PRESIDENT FOLKWRYDOakland6465PRESIDENT POLKWRYDOakland5250PRESIDENT TRUMANWNDPOakland5250PRESIDENT WILSONWCY3438Long Beach3415PRESOUE ISLEWZE4928Chicago2529PRIDE OF BALTIMORE IIWUW2120Baltimore2118PRINCE OF OCEAN3ECO9Seattle2569PRINCE SOF SCANDINAVIAOWEN2Miami8947PROJECT ARABIAPIKPMiami576PROJECT ORIENTPIAGBaltimore2971PUDONG SENATORDQVGSeattle3746QUEEN DESCANTORDQVGSeattle3746QUEEN SCANDINAVIAOUSE6Miami4747QUEENSLAND STARCGJZ3Houston4569R. J. PFEIFERWRIPLong Beach111RAINBOW BRIDGE3EYX9Long Beach002R. J. PEELFFERWRPLong Beach900REBECCA LYNNWCW7977Chicago800REBEVEWE7207Cleveland02525RESOLUTEKFDZ	50	57	212
PRESIDENT HOOVERWCY2883Houston3838PRESIDENT JACKSONWRYCOakland3142PRESIDENT KENNEDYWRYEOakland5767PRESIDENT KENNEDYWRYDOakland6465PRESIDENT TRUMANWNDPOakland5250PRESIDENT TRUMANWNDPOakland5250PRESUDENT WILSONWCY3438Long Beach3415PRESUDE OF BALTIMORE IIWUW2120Baltimore2118PRINCE OF OCEAN3ECO9Seattle2569PRINCE WILLIAM SOUNDWSDXLong Beach10PRINCESS OF SCANDINAVIAOWEN2Miami576PROJECT ORIENTPIAGBaltimore2971PUDONG SENATORDQVISeattle557PUSAN SENATORDQVGSeattle3746QUEEN LZABETH 2GBTTNew York City6156QUEEN LZABETH 2GBTTNew York City6156QUEEN STARCdZ3Houston4569RAIN PADMINIATSRNorfolk00RAINEDANCGINLong Beach11RAINBOW BRIDGE3EYS9Long Beach90RESERVEWRJPLong Beach90RANI PADMINIATSRNorfolk00RESERVEWRD207Chicago80RESOLAND STARLAZK4Miami10	43	64	196
PRESIDENT JACKSONWRYCOakland3142PRESIDENT KENNEDYWRYEOakland5767PRESIDENT POLKWRYDOakland6465PRESIDENT TRUMANWNDPOakland5250PRESIDENT WILSONWCY3438Long Beach3415PRESOUE ISLEWZE4928Chicago2529PRIDE OF BALTIMORE IIWUW2120Baltimore2118PRINCE OF OCEAN3ECO9Seattle2569PRINCE OF OCEAN3ECO9Seattle2569PRINCE OF SCANDINAVIAOWEN2Miami8947PROJECT ARABIAPIKPMiami576PROJECT ORIENTPIAGBaltimore2971PUDONG SENATORDQVISeattle557PUSAN SENATORDQVGSeattle3746QUEEN ELIZABETH2GBTTNew York City6156QUEEN OF SCANDINAVIAOUSE6Miami4747QUEENSLAND STARCGINLong Beach11RAIPEHFERWRJPLong Beach11RAIN PADMINIATSRNorfolk00REBECCA LYNNWCW7977Chicago80RESERVEWE7207Cleveland025RESOLUTEKFDZNorfolk4743RHAPSODY OF THE SEASLAZK4Miami10RICHARD REISSWBF2376Cleveland1416 <td< td=""><td>25</td><td>47 0</td><td>169</td></td<>	25	47 0	169
PRESIDENT KENNEDYWRYEOakland5767PRESIDENT POLKWRYDOakland5250PRESIDENT TRUMANWNDPOakland5250PRESIDENT WILSONWCY3438Long Beach3415PRESQUE ISLEWZE4928Chicago2529PRIDE OF BALTIMORE IIWUW2120Baltimore2118PRINCE OF OCEAN3ECO9Seattle2569PRINCE OF OCEANMaini8947PROJECT ARABIAPJKPMiami576PROJECT ORIENTPJAGBaltimore2971PUDONG SENATORDQVISeattle557PUSAN SENATORDQVGSeattle3746QUEEN OF SCANDINAVIAOUSE6Miami4747QUEENSLAND STARCGIXLong Beach11QUEENSLAND STARCGIXLong Beach11RAIN PADMINIATSRNorfolk00RAIN PADMINIATSRNorfolk00RESERVEWF207Chicago80RESERVEWF207Cleveland025RESOLUTEKRDZNorfolk4743RHAPSODY OF THE SEASLAZK4Miami10RICHARD REISSWBF2376Cleveland1416RIO APUREELUG7Miami2932ROBERT E. LEEKCRDNew Orleans044ROGER REVELLEKAOUNew Orl	4 56	0 63	80 192
PRESIDENT POLKWRYDOakland6465PRESIDENT TRUMANWNDPOakland5250PRESIDENT WILSONWCY3438Long Beach3415PRESQUE ISLEWZE4928Chicago2529PRIDE OF BALTIMORE IIWUW2120Baltimore2118PRINCE OF OCEAN3ECO9Seattle2569PRINCE WILLIAM SOUNDWSDXLong Beach10PRINCESS OF SCANDINAVIAOWEN2Miami8947PROJECT ARABIAPJKPMiami576PROJECT ORIENTPJAGBaltimore2971PUDONG SENATORDQVGSeattle3746QUEEN ELIZABETH 2GBTNew York City6156QUEEN GF SCANDINAVIAOUSE6Miami4747QUEENSLAND STARC6IZ3Houston4569R. HAL DEANC6INLong Beach11RAIN PADMINIATSRNorfolk00REBECCA LYNNWCW7977Chicago80RESERVEWE7207Cleveland025RESOLUTEKFDZNorfolk4743RHAPSODY OF THE SEASLAZK4Miami10RICHARD REISSWBF2376Cleveland1416RIO APUREELUG7Miami2932ROBERT E. LEEKCRDNew Orleans013ROGER REVELLEKAOUNew Orleans061 <td>30 80</td> <td>66</td> <td>270</td>	30 80	66	270
PRESIDENT TRUMANWNDPOakland5250PRESIDENT WILSONWCY3438Long Beach3415PRESQUE ISLEWZE4928Chicago2529PRIDE OF BALTIMORE IIWUW2120Baltimore2118PRINCE OF OCEAN3ECO9Seattle2569PRINCE SOF SCANDINAVIAOWEN2Miami8947PROJECT ARABIAPJKPMiami576PROJECT ORIENTPJAGBaltimore2971PUDONG SENATORDQVISeattle557PUSAN SENATORDQVGSeattle3746QUEEN ELIZABETH 2GBTTNew York City6156QUEEN OF SCANDINAVIAOUSE6Miami4747QUEENSLAND STARC6IZ3Houston4569R. J. PFEIFFERWRIPLong Beach11RAINBOW BRIDGE3EYX9Long Beach7949RANI PADMINIATSRNorfolk00REBULSE BAYMQYA3Houston90RESERVEWE7207Cleveland025RESOLUTEKFDZNorfolk4743RHAPSODY OF THE SEASLAZK4Miami10RICHARD GMATTHIESENWEF2376Cleveland1416RIO APUREELUG7Miami293232ROBERT E. LEEKCNDNew Orleans013ROGER REVELLEKAOUNew Orleans061 </td <td>62</td> <td>82</td> <td>270</td>	62	82	270
PRESIDENT WILSONWCY3438Long Beach3415PRESQUE ISLEWZE4928Chicago2529PRIDE OF BALTIMORE IIWUW2120Baltimore2118PRINCE OF OCEAN3ECO9Seattle2569PRINCE WILLIAM SOUNDWSDXLong Beach10PROJECT SCANDINAVIAOWEN2Miami8947PROJECT ORENTPJAGBaltimore2971PUDONG SENATORDQVISeattle557PUSAN SENATORDQVGSeattle3746QUEEN ELIZABETH 2GBTTNew York City6156QUEEN OF SCANDINAVIAOUSE6Miani4747QUEENSLAND STARC6IZ3Houston4569R. J. PFEIFFERWRIPLong Beach02R.J. PFEIFFERWRIPLong Beach90REBECCA LYNNWCW7977Chicago80RESERVEWE7207Cleveland025RESOLUTEKFDZNorfolk4743RHAPSODY OF THE SEASLAZK4Miani10RICHARD G MATTHIESNWLEVJacksonville00RICHARD G MATTHIESNWLEVJacksonville00RICHARD G MATTHIESENWLEVJacksonville00RICHARD G MATTHIESENWLEVJacksonville00RICHARD G MATTHIESENWLEVJacksonville00RICHARD GEISSWBF2376 <t< td=""><td>46</td><td>54</td><td>202</td></t<>	46	54	202
PRESQUE ISLEWZE4928Chicago2529PRIDE OF BALTIMORE IIWUW2120Baltimore2118PRINCE OF OCEAN3ECO9Seattle2569PRINCE WILLIAM SOUNDWSDXLong Beach10PRINCESS OF SCANDINAVIAOWEN2Miami8947PROJECT ARABIAPJKPMiami576PROJECT ORIENTPJAGBaltimore2971PUDONG SENATORDQVISeattle557PUSAN SENATORDQVGSeattle3746QUEEN ELIZABETH 2GBTTNew York City6156QUEEN OF SCANDINAVIAOUSE6Miami4747QUEENSLAND STARC6INLong Beach02R. HAL DEANC6INLong Beach11RAINBOW BRIDGE3EYX9Long Beach00REBECCA LYNNWCY977Chicago80RESERVEWE7207Cleveland025RESOLUTEKFDZNorfolk4743RHAPSODY OF THE SEASLAZK4Miami10RICHARD G MATTHIESENWLEVJacksonville00RICHARD G MATTHIESENWLEVJacksonville00RICHARD GRAFTBLUG7Miami2932ROBERT E. LEEKCRDNew Orleans031ROGER REVELLEKAOUNew Orleans061	0	0	49
PRINCE OF OCEAN3ECO9Seattle2569PRINCE WILLIAM SOUNDWSDXLong Beach10PRINCESS OF SCANDINAVIAOWEN2Miami8947PROJECT ARABIAPJKPMiami576PROJECT ORIENTPJAGBaltimore2971PUDONG SENATORDQVISeattle557PUSAN SENATORDQVGSeattle3746QUEEN ELIZABETH 2GBTTNew York City6156QUEEN SLAND STARCGIZ3Houston4569R. HAL DEANCGINLong Beach02R. J. PFEIFFERWRJPLong Beach11RAINBOW BRIDGE3EYX9Long Beach00REBECCA LYNNWCW7977Chicago80REPULSE BAYMQYA3Houston90RESERVEWE7207Cleveland025RESOLUTEKFDZNorfolk00RICHARD G MATTHIESENWLBVJacksonville00RICHARD G MATTHIESENWLBVJacksonville00RICHARD GER BLOUGHWZP8164Chicago061ROGER REVELLEKAOUNew Orleans04	53	53	160
PRINCE WILLIAM SOUNDWSDXLong Beach10PRINCESS OF SCANDINAVIAOWEN2Miami8947PROJECT ARABIAPIKPMiami576PROJECT ORIENTPJAGBaltimore2971PUDONG SENATORDQVISeattle3746QUEEN SENATORDQVGSeattle3746QUEEN OF SCANDINAVIAOUSE6Miami4747QUEEN OF SCANDINAVIAOUSE6Miami4747QUEEN AND STARC6JZ3Houston4569R. HAL DEANC6JNLong Beach11RAINBOW BRIDGE3EYX9Long Beach11RAINPADMINIATSRNorfolk00REBECCA LYNNWCW7977Chicago80RESERVEWF207Cleveland025RHAPSODY OF THE SEASLAZK4Miami10RICHARD G MATTHIESENWLBVJacksonville00RICHARD REISSWBF2376Cleveland1416RIO APUREELUG7Miami2932ROBERT E. LEEKCRDNew Orleans031ROGER BLOUGHWZP8164Chicago061ROGER REVELLEKAOUNew Orleans04	8	3	50
PRINCESS OF SCANDINAVIAOWEN2Miami8947PROJECT ARABIAPJKPMiami576PROJECT ORIENTPJAGBaltimore2971PUDONG SENATORDQVISeattle557PUSAN SENATORDQVGSeattle3746QUEEN ELIZABETH 2GBTTNew York City6156QUEEN OF SCANDINAVIAOUSE6Miami4747QUEENSLAND STARC6JZ3Houston4569R. HAL DEANC6JNLong Beach02R.J. PFEIFFERWRJPLong Beach7949RANI PADMINIATSRNorfolk00REBECCA LYNNWCW7977Chicago80RESERVEWE7207Cleveland025RESOLUTEKFDZNorfolk4743RHAPSODY OF THE SEASLAZK4Miami10RICHARD REISSWBF3376Cleveland1416RIO APUREELUG7Miami2932ROBERT E. LEEKCRDNew Orleans031ROGER BLOUGHWZP8164Chicago061ROGER REVELLEKAOUNew Orleans045	69	0	163
PROJECT ARABIAPJKPMiami576PROJECT ORIENTPJAGBaltimore2971PUDONG SENATORDQVISeattle557PUSAN SENATORDQVGSeattle3746QUEEN ELIZABETH 2GBTTNew York City6156QUEEN OF SCANDINAVIAOUSE6Miami4747QUEENSLAND STARC6JZ3Houston4569R.HAL DEANCGINLong Beach02R.J. PFEIFFERWRJPLong Beach11RANI PADMINIATSRNorfolk00REBECCA LYNNWCW7977Chicago80REPULSE BAYMQYA3Houston90RESERVEWE7207Cleveland025RESOLUTEKFDZNorfolk4743RHAPSODY OF THE SEASLAZK4Miami10RICHARD G MATTHIESENWLBVJacksonville00RICHARD REISSWBF2376Cleveland1416RIO APUREELUG7Miami2932ROBERT E. LEEKCRDNew Orleans061ROGER BLOUGHWZP8164Chicago061ROGER REVELLEKAOUNew Orleans04	0	0	1
PROJECT ORIENTPJAGBaltimore2971PUDONG SENATORDQVISeattle557PUSAN SENATORDQVGSeattle3746QUEEN ELIZABETH 2GBTTNew York City6156QUEEN OF SCANDINAVIAOUSE6Miami4747QUEENSLAND STARCoIZ3Houston4569R. HAL DEANCGIXLong Beach02R.J. PFEIFFERWRJPLong Beach11RAINBOW BRIDGE3EYX9Long Beach7949RANI PADMINIATSRNorfolk00REBECCA LYNNWCW7977Chicago80RESERVEWE7207Cleveland025RESOLUTEKFDZNorfolk4743RHAPSODY OF THE SEASLAZK4Miami10RICHARD G MATTHIESENWLBVJacksonville00RICHARD REISSWBF2376Cleveland1416RIO APUREELUG7Niami2932ROBERT E. LEEKCRDNew Orleans013ROGER BLOUGHWZP8164Chicago061ROGER REVELLEKAOUNew Orleans04	0	0	136
PUDONG SENATORDQVISeattle557PUSAN SENATORDQVGSeattle3746QUEEN ELIZABETH 2GBTTNew York City6156QUEEN OF SCANDINAVIAOUSE6Miami4747QUEENSLAND STARC6JZ3Houston4569R. HAL DEANCGINLong Beach02R. HAL DEANCGINLong Beach11RAINBOW BRIDGE3EYX9Long Beach7949RANI PADMINIATSRNorfolk00REBECCA LYNNWCW7977Chicago80RESERVEWE7207Cleveland025RESOLUTEKFDZNorfolk4743RHAPSODY OF THE SEASLAZK4Miami10RICHARD G MATTHIESENWLBVJacksonville00RICHARD REISSWBF2376Cleveland1416RIO APUREELUG7Miami2932ROBERF E. LEEKCRDNew Orleans013ROGER BLOUGHWZP8164Chicago061ROGER REVELLEKAOUNew Orleans04	0	0	63
PUSAN SENATORDQVGSeattle3746QUEEN ELIZABETH 2GBTTNew York City6156QUEEN OF SCANDINAVIAOUSE6Miami4747QUEENSLAND STARC6JZ3Houston4569R. HAL DEANC6JNLong Beach11RAINBOW BRIDGE3EYX9Long Beach7949RANI PADMINIATSRNorfolk00REBECCA LYNNWCW7977Chicago80RESERVEWE7207Cleveland025RESOLUTEKFDZNorfolk4743RHAPSODY OF THE SEASLAZK4Miami10RICHARD G MATTHIESENWLBVJacksonville00RICHARD REISSWBF2376Cleveland1416RIO APUREELUG7Miami2932ROBERT E. LEEKCRDNew Orleans061ROGER BLOUCHWZP8164Chicago061ROGER REVELLEKAOUNew Orleans04	25	93	218
QUEEN ELIZABETH 2GBTTNew York City6156QUEEN OF SCANDINAVIAOUSE6Miami4747QUEENSLAND STARCGJZ3Houston4569R. HAL DEANCGJNLong Beach02R. J. PFEIFFERWRJPLong Beach7949RANI PADMINIATSRNorfolk00REBECCA LYNNWCW7977Chicago80RESERVEWE7207Cleveland025RSOLUTEKFDZNorfolk4743RHAPSODY OF THE SEASLAZK4Miami10RICHARD REISSWBF2376Cleveland1416RIO APUREELUG7Miami2932ROBERT E. LEEKCRDNew Orleans061ROGER BLOUGHWZP8164Chicago061ROGER REVELLEKAOUNew Orleans04	8	73	143
QUEEN OF SCANDINAVIAOUSE6Miami4747QUEENSLAND STARC6JZ3Houston4569R. HAL DEANC6JNLong Beach02R.J. PFEIFFERWRJPLong Beach11RAINBOW BRIDGE3EYX9Long Beach7949RANI PADMINIATSRNorfolk00REBECCA LYNNWCW7977Chicago80RESERVEWE7207Cleveland025RESOLUTEKFDZNorfolk4743RHAPSODY OF THE SEASLAZK4Miami10RICHARD G MATTHIESENWLBVJacksonville00ROBERT E. LEEKCRDNew Orleans013ROGER BLOUGHWZP8164Chicago061ROGER REVELLEKAOUNew Orleans04	22 25	37 35	142 177
QUEENSLAND STARC6JZ3Houston4569R. HAL DEANC6JNLong Beach02R.J. PFEIFFERWRJPLong Beach11RAINBOW BRIDGE3EYX9Long Beach7949RANI PADMINIATSRNorfolk00REBECCA LYNNWCW7977Chicago80REPULSE BAYMQYA3Houston90RESERVEWE7207Cleveland025RESOLUTEKFDZNorfolk4743RHAPSODY OF THE SEASLAZK4Miami10RICHARD G MATTHIESENWLBVJacksonville00RICHARD REISSWBF2376Cleveland1416RIO APUREELUG7Miami2932ROBERT E. LEEKCRDNew Orleans013ROGER BLOUGHWZP8164Chicago061ROGER REVELLEKAOUNew Orleans04	23 47	55 49	190
R. HAL DEANC6JNLong Beach02R.J. PFEIFFERWRJPLong Beach11RAINBOW BRIDGE3EYX9Long Beach7949RANI PADMINIATSRNorfolk00REBECCA LYNNWCW7977Chicago80REPULSE BAYMQYA3Houston90RESERVEWE7207Cleveland025RESOLUTEKFDZNorfolk4743RHAPSODY OF THE SEASLAZK4Miami10RICHARD G MATTHIESENWLBVJacksonville00RICHARD REISSWBF2376Cleveland1416RIO APUREELUG7Miami2932ROBERT E. LEEKCRDNew Orleans013ROGER BLOUGHWZP8164Chicago061ROGER REVELLEKAOUNew Orleans04	15	49 0	129
R.J. PFEIFFERWRJPLong Beach11RAINBOW BRIDGE3EYX9Long Beach7949RANI PADMINIATSRNorfolk00REBECCA LYNNWCW7977Chicago80REPULSE BAYMQYA3Houston90RESERVEWE7207Cleveland025RESOLUTEKFDZNorfolk4743RHAPSODY OF THE SEASLAZK4Miami10RICHARD G MATTHIESENWLBVJacksonville00RICHARD REISSWBF2376Cleveland1416RIO APUREELUG7Miami2932ROBERT E. LEEKCRDNew Orleans061ROGER BLOUGHWZP8164Chicago061	2	34	38
RAINBOW BRIDGE3EYX9Long Beach7949RANI PADMINIATSRNorfolk00REBECCA LYNNWCW7977Chicago80REPULSE BAYMQYA3Houston90RESERVEWE7207Cleveland025RESOLUTEKFDZNorfolk4743RHAPSODY OF THE SEASLAZK4Miami10RICHARD G MATTHIESENWLBVJacksonville00RICHARD REISSWBF2376Cleveland1416RIO APUREELUG7Miami2932ROBERT E. LEEKCRDNew Orleans061ROGER REVELLEKAOUNew Orleans04	0	14	16
REBECCA LYNNWCW7977Chicago80REPULSE BAYMQYA3Houston90RESERVEWE7207Cleveland025RESOLUTEKFDZNorfolk4743RHAPSODY OF THE SEASLAZK4Miami10RICHARD G MATTHIESENWLBVJacksonville00RICHARD REISSWBF2376Cleveland1416RIO APUREELUG7Miami2932ROBERT E. LEEKCRDNew Orleans061ROGER BLOUGHWZP8164Chicago04	65	87	280
REPULSE BAYMQYA3Houston90RESERVEWE7207Cleveland025RESOLUTEKFDZNorfolk4743RHAPSODY OF THE SEASLAZK4Miami10RICHARD G MATTHIESENWLBVJacksonville00RICHARD REISSWBF2376Cleveland1416RIO APUREELUG7Miami2932ROBERT E. LEEKCRDNew Orleans013ROGER BLOUGHWZP8164Chicago061ROGER REVELLEKAOUNew Orleans04	0	1	1
RESERVEWE7207Cleveland025RESOLUTEKFDZNorfolk4743RHAPSODY OF THE SEASLAZK4Miami10RICHARD G MATTHIESENWLBVJacksonville00RICHARD REISSWBF2376Cleveland1416RIO APUREELUG7Miami2932ROBERT E. LEEKCRDNew Orleans013ROGER BLOUGHWZP8164Chicago061ROGER REVELLEKAOUNew Orleans04	0	0	8
RESOLUTEKFDZNorfolk4743RHAPSODY OF THE SEASLAZK4Miami10RICHARD G MATTHIESENWLBVJacksonville00RICHARD REISSWBF2376Cleveland1416RIO APUREELUG7Miami2932ROBERT E. LEEKCRDNew Orleans013ROGER BLOUGHWZP8164Chicago061ROGER REVELLEKAOUNew Orleans04	8	0	17
RHAPSODY OF THE SEASLAZK4Miami10RICHARD G MATTHIESENWLBVJacksonville00RICHARD REISSWBF2376Cleveland1416RIO APUREELUG7Miami2932ROBERT E. LEEKCRDNew Orleans013ROGER BLOUGHWZP8164Chicago061ROGER REVELLEKAOUNew Orleans04	3	5	33
RICHARD G MATTHIESENWLBVJacksonville00RICHARD REISSWBF2376Cleveland1416RIO APUREELUG7Miami2932ROBERT E. LEEKCRDNew Orleans013ROGER BLOUGHWZP8164Chicago061ROGER REVELLEKAOUNew Orleans04	24	65	179
RICHARD REISSWBF2376Cleveland1416RIO APUREELUG7Miami2932ROBERT E. LEEKCRDNew Orleans013ROGER BLOUGHWZP8164Chicago061ROGER REVELLEKAOUNew Orleans04	0	1	2
RIO APUREELUG7Miami2932ROBERT E. LEEKCRDNew Orleans013ROGER BLOUGHWZP8164Chicago061ROGER REVELLEKAOUNew Orleans04	0	6	6
ROBERT E. LEEKCRDNew Orleans013ROGER BLOUGHWZP8164Chicago061ROGER REVELLEKAOUNew Orleans04	7 38	1 13	38
ROGER BLOUGHWZP8164Chicago061ROGER REVELLEKAOUNew Orleans04	15	13	112 28
ROGER REVELLE KAOU New Orleans 0 4	45	56	162
	45	0	4
	14	44	88
RUBIN BONANZA 3FNV5 Seattle 0 30	32	6	68
RUBIN KOBE DYZM Seattle 86 42	72	76	276
RUBIN PEARL YJQA8 Seattle 59 40	49	30	178
SAGA CREST LATH4 Miami 24 17	1	8	50
SALLY MAERSK OZHS2 Seattle 21 5	0	0	26
SALOME S6CL Newark 7 30	14	27	78
SAM HOUSTON KDGA Houston 0 29	2	0	31
SAMUEL RISLEY CG2960 Norfolk 116 37	114	188	455
SAN ISIDROELVG8Norfolk5233SAN MARCOSELND4Jacksonville839	20	36	141
SAN MARCOSELND4Jacksonville839SANDRA FOSSWYL4908Seattle02	39 0	29 0	115 2
SANDRA FOSS will 4908 Seattle 0 2 SANTA CHRISTINA 3FAE6 Seattle 12 5	18	5	40
SCBREEZE ELOC6 New York City 41 33	18	11	103
SC HORIZON ELOC8 New York City 11 9	10	2	23
SCHACKENBORG OYUY4 Houston 9 4	12	6	31



Continued from Page 100

SHIPNAME	CALL	PORT	SEP	OCT	NOV	DEC	TOTAL
SEA COMMERCE	ELGH7	Miami	0	0	0	34	34
SEA FOX	KBGK	Jacksonville	6	0	0	6	12
SEA INITIATIVE SEA LION	DEBB KJLV	Houston Jacksonville	50 1	60 0	37 0	7	154 1
SEA LION SEA LYNX	DGOO	Jacksonville	39	21	0	0	61
SEA MARINER	J8FF9	Miami	26	21	34	52	114
SEA NOVIA	ELRV2	Miami	0	0	1	0	1
SEA PRINCESS	KRCP	New Orleans	40	13	26	28	107
SEA RACER	ELQI8	Jacksonville	66	65	56	45	232
SEA WISDOM	3FUO6	Seattle	43	14	55	52	164
SEA-LAND CHARGER	V7AY2	Long Beach	64	18	23	52	157
SEA-LAND EAGLE	V7AZ8	Long Beach	9	53	15	18	95
SEA/LAND VICTORY	DIDY	New York City	38	35	27	25 4	125
SEABOARD FLORIDA SEABOARD UNIVERSE	3FBW5 ELRU3	Miami Miami	12 2	12 0	11 14	4 22	39 38
SEALAND ANCHORAGE	KGTX	Seattle	51	42	76	66	235
SEALAND ATLANTIC	KRLZ	Norfolk	10	22	34	43	109
SEALAND CHALLENGER	WZJC	Newark	1	16	8	7	32
SEALAND CHAMPION	V7AM9	Oakland	33	26	34	37	130
SEALAND COMET	V7AP3	Oakland	40	6	39	32	117
SEALAND CONSUMER	WCHF	Houston	54	61	63	35	213
SEALAND CRUSADER	WZJF	Jacksonville	82	65	69	65	281
SEALAND DEFENDER	KGJB	Oakland	36	31	42	38	147
SEALAND DEVELOPER	KHRH	Long Beach	32	32	37	38	139
SEALAND DISCOVERY SEALAND ENDURANCE	WZJD KGJX	Jacksonville	56 16	49 28	47 28	65 33	217 105
SEALAND ENDUKANCE SEALAND ENTERPRISE	KRGB	Long Beach Oakland	59	28 63	28 54	35	212
SEALAND ENTERPRISE SEALAND EXPEDITION	WPGJ	Jacksonville	50	40	54 44	51	185
SEALAND EXPLORER	WGJF	Long Beach	52	38	33	33	156
SEALAND EXPRESS	KGJD	Long Beach	21	25	36	17	99
SEALAND FREEDOM	V7AM3	Houston	16	43	35	57	151
SEALAND HAWAII	KIRF	Seattle	7	7	10	39	63
SEALAND HONDURAS	OUQP2	Miami	26	27	37	43	133
SEALAND INDEPENDENCE	WGJC	Long Beach	46	30	56	46	178
SEALAND INNOVATOR	WGKF	Oakland	21	8	40	0	69
SEALAND INTEGRITY	WPVD V7BA2	Norfolk Norfolk	39 21	34 62	100 0	130 31	303 114
SEALAND INTREPID SEALAND KODIAK	KGTZ	Seattle	32	42	51	31	114
SEALAND KODIAK SEALAND LIBERATOR	KHRP	Oakland	6	37	31	20	104
SEALAND MARINER	V7AM5	Houston	30	19	20	31	100
SEALAND MERCURY	V7AP6	Oakland	15	42	20	14	91
SEALAND METEOR	V7AP7	Long Beach	17	21	54	13	105
SEALAND NAVIGATOR	WPGK	Long Beach	66	65	71	77	279
SEALAND PACIFIC	WSRL	Long Beach	34	36	44	67	181
SEALAND PATRIOT	KHRF	Oakland	17	19	30	53	119
SEALAND PERFORMANCE	KRPD	Houston	50	60	55	44	209
SEALAND PRODUCER SEALAND QUALITY	WJBJ KRNJ	Long Beach Jacksonville	49 35	65 42	61 32	67 35	242 144
SEALAND QUALITY SEALAND RACER	V7AP8	Long Beach	29	38	16	42	125
SEALAND RACER SEALAND RELIANCE	WFLH	Long Beach	62	73	72	42 74	281
SEALAND SPIRIT	WFLG	Oakland	40	45	30	47	162
SEALAND TACOMA	KGTY	Seattle	26	29	45	48	148
SEALAND TRADER	KIRH	Oakland	49	66	58	50	223
SEALAND VOYAGER	KHRK	Long Beach	60	65	54	51	230
SEARIVER BATON ROUGE	WAFA	Oakland	0	0	2	0	2
SEARIVER BAYTOWN	KFPM	Oakland	0	0	5	5	10
SEARIVER NORTH SLOPE	KHLQ	Oakland	8	5	17	15	45
SENSATION SETO BRIDGE	3ESE9 JMQY	Miami Oakland	1 44	1 58	0 52	0 63	2 217
SEVEN OCEAN	JMQ Y 3EZB8	Seattle	44 19	58 10	52 0	03	217
SEVEN OCEAN SEWARD JOHNSON	WST9756	Miami	0	21	1	4	29
SHIRAOI MARU	3ECM7	Seattle	100	133	111	103	447
SIDNEY FOSS	WYL5445	Seattle	0	3	7	0	10
SIDNEY STAR	C6JY7	Houston	61	40	8	0	109
SINGA STAR	9VNF	Seattle	0	53	43	0	96
SKAGEN MAERSK	OYOS2	Seattle	0	2	13	0	15
SKAUBRYN	LAJV4	Seattle	40	15	31	3	89
SKAUGRAN	LADB2	Seattle	7	1	0	19	27
SKODSBORG	OYRJ4	Houston	0	0	0	31	31
SKOGAFOSS	V2QT	Norfolk	0	0	0	1	1
SNOW CRYSTAL	C6ID8	New York City	10	0	22	85	117

VOS Cooperative Ship Reports

Continued from Page 101

SHIP NAME	CALL	PORT	SEP	OCT	NOV	DEC	TOTAL
SOL DO BRASIL	ELQQ4	Baltimore	59	20	30	53	162
SOLAR WING	ELJS7	Jacksonville	77	91	82	82	332
SOROE MAERSK	OYKJ2	Seattle	0	35	0	0	35
SOUTHFORTUNE	3FJC6	Seattle	17	0	0	25	42
SOVEREIGN MAERSK SPLENDOUR OF THE SEAS	OYGA2 LAUS4	Seattle Miami	0	30 5	19 46	0 32	49 83
ST BLAIZE	J8FO	Norfolk	31	34	40	52 11	83 93
STACEY FOSS	WYL4909	Seattle	0	0	8	0	8
STAR ALABAMA	LAVU4	Baltimore	26	31	21	15	93
STAR AMERICA	LAVV4	Jacksonville	27	18	65	32	142
STAR DOVER	LAEP4	Seattle	15	10	32	33	90
STAR EV VIVA	LAHE2	Jacksonville	16	5	8	22	51
STAR FUJI	LAVX4	Seattle	30	29	11	28	98
STAR GEIRANGER	LAKQ5	Norfolk	49	19	11	24	103
STAR GRAN	LADR4	Long Beach	28	0	12	42	82
STAR GRINDANGER	LAKR5	Norfolk	0	0	43	27	70
STAR HANSA	LAXP4	Jacksonville	11	46	15	42	114
STAR HARDANGER	LAXD4	Baltimore	5	6	8	3	22
STAR HARMONIA	LAGB5	Baltimore	16	39	25	46	126
STAR HERDLA STAR HOYANGER	LAVD4 LAXG4	Baltimore Baltimore	28 0	16 7	20 0	16 66	80 73
STAR HOTANGER STAR SKARVEN	LAJY2	Miami	21	35	15	30	101
STAR SKARVEN STAR TRONDANGER	LAQQ2	Baltimore	13	12	10	12	47
STATENDAM	PHSG	Miami	0	27	10	28	65
STELLAR IMAGE	3FDO6	Seattle	0	0	24	32	56
STELLAR KOHINOOR	3FFG8	Seattle	19	25	16	0	60
STENA CLIPPER	C6MX4	Miami	71	53	35	34	193
STEPHAN J	V2JN	Miami	121	113	131	106	471
STEWART J. CORT	WYZ3931	Chicago	61	56	65	59	241
STONEWALL JACKSON	KDDW	New Orleans	10	0	11	14	35
STRONG CAJUN	KALK	Norfolk	10	5	12	2	29
SUGAR ISLANDER	KCKB	Houston	27	13	1	5	46
SUMMER BREEZE	ZCBB4	Miami	1	1	0	0	2
SUN ACE	3EMJ6	Seattle	21	3	16	5	45
SUN DANCE	3ETQ8	Seattle	9	19	20	22	70
SUNBELT DIXIE	D5BU	Baltimore	10	15	12	11	48
SUNDA SUSAN MAERSK	ELPB8 OYIK2	Houston Seattle	15 28	15 4	19 0	11 25	60 57
SUSAN MAEKSK SUSAN W. HANNAH	WAH9146	Chicago	28 11	4	20	23 19	68
SVEND MAERSK	OYJS2	Seattle	2	32	20	2	36
SVENDBORG MAERSK	OZSK2	Seattle	3	0	0	22	25
TAI CHUNG	3FMC5	Seattle	51	26	Ő	0	77
TAIHE	BOAB	Long Beach	65	55	49	20	189
TAIHO MARU	3FMP6	Seattle	88	106	88	74	356
TAIKO	LAQT4	New York City	14	9	7	0	30
TAMPERE	LAOP2	Norfolk	9	0	2	25	36
TANABATA	LAZO4	Baltimore	13	0	0	0	13
TAPIOLA	LAOQ2	Norfolk	0	16	3	16	35
TAUSALA SAMOA	V2KS	Seattle	0	76	66	66	208
TECOTRADER	KSDF	New Orleans	17	51	28	23	119
TEQUI	3FDZ5	Seattle	18	10	26	21	75
THORKIL MAERSK	MSJX8 2EDV0	Miami Houston	15 0	19 0	35 0	50 49	119 49
TMM MEXICO TMM OAXACA	3FRY9 ELUA5	Houston	32	24	16	13	49 85
TOBIAS MAERSK	MSJY8	Long Beach	32 44	53	43	26	166
TORM FREYA	ELVY8	Norfolk	19	24	43	20	89
TOWER BRIDGE	ELJL3	Seattle	15	12	11	13	51
TRADE APOLLO	VRUN7	New York City	16	27	8	0	51
TRANSWORLD BRIDGE	ELJJ5	Seattle	15	17	28	18	78
TREIN MAERSK	MSQQ8	Baltimore	1	0	30	51	82
TRINITY	WRGL	Houston	0	12	26	0	38
TRITON	WTU2310	Chicago	30	55	45	19	149
TROPIC JADE	J8NY	Miami	11	0	0	0	11
TROPIC LURE	J8PD	Miami	17	14	14	11	56
TROPIC SUN	3EZK9	New Orleans	16	23	21	22	82
TROPIC TIDE	3FGQ3	Miami	12	20	8	14	54
TROPICALE	ELBM9	New Orleans	6	0	3	0	9
TUI PACIFIC	P3GB4	Seattle	69	77	87	92	325
TUSTUMENA USCCC ACACIA (VI P406)	WNGW	Seattle	6	11	1	8	26
USCGC ACACIA (WLB406)	NODY	Chicago	0	0 4	1	0 0	1 9
USCGC ACTIVE WMEC 618	NRTF	Seattle	0	4	5	0	9



Continued from Page 102

SHIP NAME	CALL	PORT	SEP	OCT	NOV	DEC	TOTAL
USCGC ALEX HALEY	NZPO	Norfolk	0	1	0	0	1
USCGC BRISTOL BAY	NRLY	Cleveland	0	1	0	0	1
USCGC DURABLE (WMEC 628)	NRUN	Houston	0	0	3	18	21
USCGC HARRIET LANE	NHNC	Norfolk	0	0	1	4	5
USCGC JEFFERSON ISLAND	NORW	New York City	1	0	0	0	1
USCGC KUKUI (WLB-203)	NKJU	Seattle	4	0	0	0	4
USCGC MACKINAW	NRKP	Chicago	15	1	0	0	16
USCGC MELLON (WHEC 717)	NMEL NHWR	Seattle Seattle	1 0	1	0	0 6	2 6
USCGC MIDGETT (WHEC 726) USCGC MORGENTHAU	NDWA	Oakland	0	34	17	0	51
USCGC NORTHLAND WMEC 904	NLGF	Norfolk	34	0	20	15	69
USCGC POLAR STAR (WAGB 1	NBTM	Seattle	0	25	150	75	250
USCGC SHERMAN	NMMJ	Oakland	õ	32	1	0	33
USCGC SUNDEW (WLB 404)	NODW	Chicago	10	4	4	0	18
USCGC WOODRUSH (WLB 407)	NODZ	Seattle	0	2	0	0	2
USNS GORDON	NAKL	Norfolk	6	0	0	0	6
USNS GUS W. DARNELL	KCDK	Houston	14	27	18	4	63
USNS HENSON	NENB	New Orleans	19	8	1	0	28
USNS NAVAJO_(TATF-169)	NOYK	Long Beach	0	1	11	0	12
USNS PERSISTENT	XXXX	Norfolk	0	0	0	1	1
USNS REGULUS	NLWA	New Orleans	9	0	4	2	15
USNS SODERMAN	NANL	Norfolk	0	0 2	6	0	6 4
VEENDAM VEGA	C6NL6 9VJS	Miami	62	2 24	2	8	155
VEGA VIRGINIA	3EBW4	Houston Seattle	62	24 4	61 0	8 26	36
VISION	LAKS5	Seattle	11	27	62	20 84	184
VLADIVOSTOK	UBXP	Seattle	51	61	32	57	201
VOYAGER OF THE SEAS	ELWU7	Miami	0	0	6	0	6
WAARDRECHT	S6BR	Seattle	73	57	63	46	239
WASHINGTON HIGHWAY	JKHH	Seattle	63	61	25	0	149
WASHINGTON SENATOR	DEAZ	Long Beach	38	30	21	36	125
WEATHERBIRD II	WCT6653	Seattle	0	0	1	18	19
WESTERN BRIDGE	C6JQ9	Baltimore	0	0	46	41	87
WESTERN CONDOR	DXHN	Seattle	0	41	0	0	41
WESTWARD	WZL8190	Miami	0	0	0	3	3
WESTWARD VENTURE	KHJB	Seattle	44	36	15	21	116
WESTWOOD ANETTE	C6Q09	Seattle	48	40	55	35	178
WESTWOOD BELINDA	C6CE7 LAON4	Seattle Seattle	34 48	32 82	45 45	58 69	169 244
WESTWOOD BORG WESTWOOD BREEZE	LAON4 LAOT4	Seattle	48 10	82 16	45 27	69 61	244 114
WESTWOOD BREEZE WESTWOOD CLEO	C6OQ8	Seattle	22	32	33	28	114
WESTWOOD JAGO	C6CW9	Seattle	33	27	31	35	126
WESTWOOD MARIANNE	C6QD3	Seattle	54	55	57	53	219
WIELDRECHT	S6BO	Seattle	0	11	2	7	20
WILFRED SYKES	WC5932	Chicago	15	17	13	12	57
WILLIAM E. CRAIN	ELOR2	Oakland	10	0	5	4	19
WILSON	WNPD	New Orleans	0	0	0	21	21
WORLD SPIRIT	ELWG7	Seattle	36	31	32	33	132
YURIY OSTROVSKIY	UAGJ	Seattle	47	84	95	98	324
ZENITH	ELOU5	Miami	0	1	0	0	1
ZIM AMERICA	4XGR	Newark	39	32	36	67	174
ZIM ASIA ZIM ATL ANTIC	4XFB 4XFD	New Orleans	37	66	33	25 64	161
ZIM ATLANTIC ZIM CANADA	4XFD 4XCS	New York City	28 40	0	33	64 16	125
ZIM CANADA ZIM CHINA	4XGS 4XFQ	Norfolk New York City	40 29	45 42	39 16	16 12	140 99
ZIM CHINA ZIM EUROPA	4XFQ 4XFN	New York City	29 0	42	16 8	12	99 10
ZIM HONG KONG	4XGW	Houston	65	19	18	43	145
ZIM ISRAEL	4XGX	New Orleans	27	24	47	41	139
ZIM ITALIA	4XGT	New Orleans	34	59	64	18	175
ZIM JAMAICA	4XFE	New York City	35	17	57	39	148
ZIM JAPAN	4XGV	Baltimore	7	20	2	18	47
ZIM KOREA	4XGU	Miami	1	8	7	1	17
ZIM MONTEVIDEO	V2AG7	Norfolk	71	84	70	68	293
ZIM PACIFIC	4XFC	New York City	65	46	28	86	225
ZIM SEATTLE	ELWZ3	Seattle	28	19	24	51	122
ZIM U.S.A.	4XFO	New York City	38	35	14	22	109
T . 1	0	24005					
Totals	Sep	24902					
	Oct Nov	25040 24857					
	Dec	24857 25083					
	Dit	25005					
Period Total		99882					





Buoy Climatological Data Summary -

September through December 1999

Weather observations are taken each hour during a 20-minute averaging period, with a sample taken every 0.67 seconds. The significant wave height is defined as the average height of the highest one-third of the waves during the average period each hour. The maximum significant wave height is the highest of those values for that month. At most stations, air temperature, water temperature, wind speed and direction are sampled once per second during an 8.0-minute averaging period each hour (moored buoys) and a 2.0-minute averaging period for fixed stations (C-MAN). Contact NDBC Data Systems Division, Bldg. 1100, SSC, Mississippi 39529 or phone (601) 688-1720 for more details.

BUOY	LAT	LONG	OBS	MEAN AIR TP (C)	MEAN SEA TP (C)	MEAN SIG WAVE HT (M)	MAX SIG WAVE HT (M)	MAX SIG WAVE HT (DA/HR)	SCALAR MEAN WIND SPEED (KNOTS)	PREV WIND (DIR)	MAX WIND (KTS)	MAX WIND (DA/HR)	MEAN PRESS (MB)
Septer	mber 199	9											
41001	34.7N	072.6W	717	24.2	24.8	2.5	9.0	16/16	13.6	NE	37.5	01/06	1013.1
41002	32.3N	075.2W	717	25.7	26.9	2.4	10.3	16/05	13.9	Е	36.7	16/02	1012.5
41004	32.5N	079.1W	356	26.0	26.7	1.9	12.5	15/22	14.3	NE	39.6	15/23	1011.8
41008	31.4N	080.9W	717	25.7	27.0	1.3	5.8	15/17	13.3	NE	47.4	15/18	1013.0
41009	28.5N	080.2W	1431	27.0	28.7	1.8	9.8	15/06	13.2	Е	53.4	15/10	1011.6
41010	28.9N	078.6W	489	27.1	28.0	1.6	5.1	01/03	10.4	S	21.4	06/18	1013.0
42001	25.9N	089.6W	711	28.2	29.2	0.8	2.4	22/20	10.6	NE	22.9	09/21	1012.0
42002	25.9N	093.6W	694	28.2	29.4	1.0	2.9	30/03	12.0	NE	26.2	29/20	1012.9
42003	25.9N	085.9W	713	28.1	29.5	1.0	3.8	19/23	11.2	NE	33.2	20/03	1011.4
42007	30.1N	088.8W	703	26.0	27.8	0.6	1.8	20/07	10.8	NE	25.3	08/22	1013.9
42019	27.9N	095.4W	705	27.4	28.7	1.0	2.4	29/15	9.9	SE	28.8	29/13	1012.8
42020	26.9N	096.7W	708	27.5		1.0	3.4	29/17	10.0	SE	28.2	29/17	1012.5
42035	29.2N	094.4W	713	27.1	29.0				10.2	NE	22.5	29/16	1014.6
42036	28.5N	084.5W	712	27.2	28.7				11.3	Ν	28.0	19/18	1011.6
42039	28.8N	086.0W	716	27.3	28.9	1.0	3.2	20/18	11.4	Ν	23.1	22/06	1013.1
42053	29.6N	088.5W	603	26.6	28.4	0.8	2.9	20/12	12.1	NE	25.3	30/01	1012.9
44004	38.5N	070.7W	717	23.0	23.4	2.2	7.7	17/01	12.9	Е	38.9	16/21	1015.7
44005	42.9N	068.9W	716	17.8	17.5	1.7	6.1	17/12	10.8	S	36.3	17/10	1015.6
44007	43.5N	070.1W	715	16.9	16.1	1.1	3.5	17/12	8.8	S	30.5	17/00	1014.9
44008	40.5N	069.4W	716	19.8	19.7	2.0	11.5	17/04	10.4	Е	36.9	17/03	1016.2
44009	38.5N	074.7W	713	21.4	22.2	1.6	6.1	16/19	14.2	NE	38.5	16/17	1014.8
44011	41.1N	066.6W	557	20.1	19.4	2.1	8.7	17/13	9.8	S	32.6	17/04	1017.1
44013	42.4N	070.7W	715	17.3	16.7	0.8	3.6	16/22	9.5	SE	33.0	17/18	1015.4
44014	36.6N	074.8W	686	23.1		2.1	7.4	01/02	14.2	NE	47.8	16/15	1012.7
44025	40.3N	073.2W	709	20.4	20.9	1.6	6.8	16/23	12.2	NE	35.0	16/22	1015.0
45001	48.1N	087.8W	716	13.8	14.4	0.9	2.9	13/21	12.5	SW	26.4	30/22	1012.0
45002	45.3N	086.4W	717	16.7		0.8	3.0	26/21	13.0	S	25.8	26/14	1014.2
45003	45.4N	082.8W	715	16.5	17.8	0.7	2.0	26/13	12.0	S	28.0	30/00	1014.0
45004	47.6N	086.5W	715	14.5	15.2	0.9	2.7	26/13	12.8	W	31.9	30/22	1013.0
45005	41.7N	082.4W	717	19.5	20.9	0.4	1.8	30/03	10.6	SW	28.0	30/04	1014.5



Buoy Climatological Data Summary

Continued from Page 104

BUOY	LAT	LONG	OBS	MEAN AIR TP (C)	MEAN SEA TP (C)	MEAN SIG WAVE HT (M)	MAX SIG WAVE HT (M)	MAX SIG WAVE HT (DA/HR)	SCALAR MEAN WIND SPEED (KNOTS)	PREV WIND (DIR)	MAX WIND (KTS)	MAX WIND (DA/HR)	MEAN PRESS (MB)
45006	47.3N	089.9W	716	13.5	13.2	0.6	2.2	30/21	11.1	W	27.0	30/23	1012.7
45007	42.7N	087.0W	703	18.1	19.7	0.8	3.2	29/13	12.0	Ν	27.8	29/00	1015.1
45008	44.3N	082.4W	717	17.8	19.5	0.8	3.3	30/05	12.8	Ν	29.5	30/06	1014.6
46001	56.3N	148.2W	714	10.7	11.1	2.8	7.7	18/00	15.3	W	35.6	10/18	1005.9
46005	46.1N	131.0W	309	14.3	15.3	2.1	3.9	06/04					1021.4
46006	40.8N	137.5W	554	16.8	17.9	1.9	4.5	05/21	10.0	Ν	22.3	30/18	1024.5
46011	34.9N	120.9W	719	14.0	15.0	1.6	3.6	27/18	7.0	NW	23.9	01/02	1012.3
46012	37.4N	122.7W	716	13.4	14.0	1.7	3.5	27/07	6.1	W	25.1	01/05	1012.5
46013	38.2N	123.3W	709	12.3	11.5	2.0	4.2	27/01	7.6	NW	25.8	01/00	1013.0
46014	39.2N	124.0W	710	12.4		2.1	4.6	27/01	9.7	NW	28.4	26/23	1014.2
46022	40.7N	124.5W	471	11.9	11.6	2.3	5.0	26/03	9.8	Ν	27.4	26/22	1014.8
46023	34.7N	121.0W	717	14.3	15.5	1.7	3.3	01/05	8.7	NW	27.0	01/03	1013.1
46025	33.8N	119.1W	717	16.5	17.7	0.9	1.5	14/05	5.5	W	16.1	11/02	1011.4
46026	37.8N	122.8W	714	12.8	13.5	1.6	3.4	27/07	6.5	NW	25.3	01/05	1012.7
46027	41.8N	124.4W	662	11.3	10.6	2.1	4.2	07/02	10.3	NW	33.0	06/22	1013.7
46029	46.1N	124.5W	705	13.4	13.3	1.8	5.0	25/16	10.2	N	24.9	25/03	1018.1
46030	40.4N	124.5W	154	11.5	10.0	2.8	4.5	26/11	15.0	N	22.2	26/18	1017.7
46035	56.9N	177.8W	590	7.5	8.0	2.0	5.9	27/23	15.2	N	29.9	17/20	1006.6
46041	47.3N 36.7N	124.8W 122.4W	668	12.4	12.4	1.8	5.4	25/13	7.1 6.3	NW NW	23.9	25/03 15/23	1018.1 1013.0
46042			716	13.6	13.8	1.8	3.8	27/08		NW	19.6		
46047 46050	32.4N	119.5W	676	16.6	17.7	1.8 1.9	3.5 5.0	01/10 25/21	9.9 12.1		22.7 23.7	14/04 10/04	1012.4 1017.4
46050	44.6N 34.2N	124.5W 119.8W	600 692	13.3 15.2	16.3	0.9	2.0	01/05	8.1	N W	20.4	10/04	1017.4
46053	34.2N	119.8 W	678	13.2	14.9	1.6	3.1	01/03	12.3	NW	20.4	01/05	1012.1
46059	34.3N 38.0N	120.4 W 130.0W	712	14.3	14.9	2.5	4.8	26/17	12.3	N	29.1	27/19	1011.0
46060	60.6N	146.8W	1376	10.5	17.0	2.5	4.0	20/17	17.2		27.0	21119	
Octob	er 1999												
	34 7N	072 6W	741	22.3	25.3	1.8	85	18/11	12.9	E	38.5	18/08	1018.6
41001	34.7N 32.3N	072.6W 075.2W	741 741	22.3 23.8	25.3 26.1	1.8 1.7	8.5 6.8	18/11 18/05	12.9 12.5	E	38.5 32.3	18/08 18/04	1018.6 1018.0
41001 41002	32.3N	075.2W	741	23.8	26.1	1.7	6.8	18/05	12.5	Е	32.3	18/04	1018.0
41001													
41001 41002 41008	32.3N 31.4N	075.2W 080.9W	741 739	23.8 22.4	26.1 23.6	1.7 1.3	6.8 4.5	18/05 17/09	12.5 12.6	E NE	32.3 40.4	18/04 17/07	1018.0 1018.2
41001 41002 41008 41009	32.3N 31.4N 28.5N	075.2W 080.9W 080.2W	741 739 1480	23.8 22.4 25.5	26.1 23.6 27.5	1.7 1.3 1.8	6.8 4.5 7.1	18/05 17/09 16/11	12.5 12.6 15.0	E NE E	32.3 40.4 45.5	18/04 17/07 16/10	1018.0 1018.2 1015.5
41001 41002 41008 41009 42001	32.3N 31.4N 28.5N 25.9N	075.2W 080.9W 080.2W 089.6W	741 739 1480 730	23.8 22.4 25.5 26.3	26.1 23.6 27.5 28.0	1.7 1.3 1.8 1.4	6.8 4.5 7.1 3.0	18/05 17/09 16/11 21/10	12.5 12.6 15.0 13.5	E NE E NE	32.3 40.4 45.5 29.3	18/04 17/07 16/10 03/20	1018.0 1018.2 1015.5 1015.0
41001 41002 41008 41009 42001 42002	32.3N 31.4N 28.5N 25.9N 25.9N	075.2W 080.9W 080.2W 089.6W 093.6W	741 739 1480 730 731	23.8 22.4 25.5 26.3 26.0	26.1 23.6 27.5 28.0 27.9	1.7 1.3 1.8 1.4 1.5	6.8 4.5 7.1 3.0 4.2	18/05 17/09 16/11 21/10 04/16	12.5 12.6 15.0 13.5 13.4	E NE E NE NE	32.3 40.4 45.5 29.3 28.4	18/04 17/07 16/10 03/20 05/23	1018.0 1018.2 1015.5 1015.0 1015.9
41001 41002 41008 41009 42001 42002 42003	32.3N 31.4N 28.5N 25.9N 25.9N 25.9N	075.2W 080.9W 080.2W 089.6W 093.6W 085.9W	741 739 1480 730 731 737	23.8 22.4 25.5 26.3 26.0 26.0	26.1 23.6 27.5 28.0 27.9 27.7	1.7 1.3 1.8 1.4 1.5 1.3	6.8 4.5 7.1 3.0 4.2 3.1	18/05 17/09 16/11 21/10 04/16 15/14	12.5 12.6 15.0 13.5 13.4 14.3	E NE NE NE E	32.3 40.4 45.5 29.3 28.4 24.7	18/04 17/07 16/10 03/20 05/23 15/02	1018.0 1018.2 1015.5 1015.0 1015.9 1014.7
41001 41002 41008 41009 42001 42002 42003 42003	32.3N 31.4N 28.5N 25.9N 25.9N 25.9N 30.1N	075.2W 080.9W 080.2W 089.6W 093.6W 085.9W 088.8W	741 739 1480 730 731 737 726	23.8 22.4 25.5 26.3 26.0 26.0 22.3	26.1 23.6 27.5 28.0 27.9 27.7 24.5	1.7 1.3 1.8 1.4 1.5 1.3 0.8	6.8 4.5 7.1 3.0 4.2 3.1 2.5	18/05 17/09 16/11 21/10 04/16 15/14 07/17	12.5 12.6 15.0 13.5 13.4 14.3 11.3	E NE NE NE E NE	32.3 40.4 45.5 29.3 28.4 24.7 25.6	18/04 17/07 16/10 03/20 05/23 15/02 08/04	1018.0 1018.2 1015.5 1015.0 1015.9 1014.7 1018.0
41001 41002 41008 41009 42001 42002 42003 42007 42019	32.3N 31.4N 28.5N 25.9N 25.9N 25.9N 30.1N 27.9N	075.2W 080.9W 080.2W 089.6W 093.6W 085.9W 088.8W 095.4W	741 739 1480 730 731 737 726 739	23.8 22.4 25.5 26.3 26.0 26.0 22.3 24.3	26.1 23.6 27.5 28.0 27.9 27.7 24.5	1.7 1.3 1.8 1.4 1.5 1.3 0.8 1.2	6.8 4.5 7.1 3.0 4.2 3.1 2.5 2.8	18/05 17/09 16/11 21/10 04/16 15/14 07/17 05/16	12.5 12.6 15.0 13.5 13.4 14.3 11.3 11.6	E NE NE NE E NE NE	32.3 40.4 45.5 29.3 28.4 24.7 25.6 25.5	18/04 17/07 16/10 03/20 05/23 15/02 08/04 31/00	1018.0 1018.2 1015.5 1015.0 1015.9 1014.7 1018.0 1016.4
41001 41002 41008 41009 42001 42002 42003 42007 42019 42020 42035 42036	32.3N 31.4N 28.5N 25.9N 25.9N 30.1N 27.9N 26.9N 26.9N 29.2N 28.5N	075.2W 080.9W 080.2W 089.6W 093.6W 085.9W 088.8W 095.4W 096.7W 094.4W 084.5W	741 739 1480 730 731 737 726 739 731 735 731	23.8 22.4 25.5 26.3 26.0 22.3 24.3 24.3 24.9 22.8 24.6	26.1 23.6 27.5 28.0 27.9 27.7 24.5 26.8 24.8 26.8	1.7 1.3 1.8 1.4 1.5 1.3 0.8 1.2 1.3 0.8	6.8 4.5 7.1 3.0 4.2 3.1 2.5 2.8 2.7 1.5	18/05 17/09 16/11 21/10 04/16 15/14 07/17 05/16 05/15 31/00	12.5 12.6 15.0 13.5 13.4 14.3 11.3 11.6 11.7 10.1 13.3	E NE NE NE NE NE NE NE E	32.3 40.4 45.5 29.3 28.4 24.7 25.6 25.5 25.3 24.9 26.2	18/04 17/07 16/10 03/20 05/23 15/02 08/04 31/00 18/03 23/13 04/00	1018.0 1018.2 1015.5 1015.0 1015.9 1014.7 1018.0 1016.4 1016.3 1018.4 1015.9
41001 41002 41008 41009 42001 42002 42003 42007 42019 42020 42020 42025 42035	32.3N 31.4N 28.5N 25.9N 25.9N 30.1N 27.9N 26.9N 29.2N 28.5N 28.8N	075.2W 080.9W 089.6W 093.6W 085.9W 085.9W 095.4W 095.4W 096.7W 094.4W 084.5W 086.0W	741 739 1480 730 731 737 726 739 731 735 731 742	23.8 22.4 25.5 26.3 26.0 22.3 24.3 24.9 22.8 24.6 24.5	26.1 23.6 27.5 28.0 27.9 27.7 24.5 26.8 24.8 26.8 26.8 26.7	1.7 1.3 1.8 1.4 1.5 1.3 0.8 1.2 1.3 0.8 1.2	6.8 4.5 7.1 3.0 4.2 3.1 2.5 2.8 2.7 1.5 2.7	18/05 17/09 16/11 21/10 04/16 15/14 05/16 05/15 31/00 08/06	12.5 12.6 15.0 13.5 13.4 14.3 11.3 11.6 11.7 10.1 13.3 13.0	E NE NE NE NE NE NE NE E E	32.3 40.4 45.5 29.3 28.4 24.7 25.6 25.5 25.5 25.3 24.9 26.2 24.9	18/04 17/07 16/10 03/20 05/23 15/02 08/04 31/00 18/03 23/13 04/00 08/04	1018.0 1018.2 1015.5 1015.0 1015.9 1014.7 1018.0 1016.4 1016.3 1018.4 1015.9 1017.3
41001 41002 41008 42001 42002 42003 42007 42019 42020 42035 42035 42036 42039 42040	32.3N 31.4N 28.5N 25.9N 25.9N 30.1N 27.9N 26.9N 29.2N 28.5N 28.5N 29.2N	075.2W 080.9W 089.6W 093.6W 085.9W 085.9W 095.4W 096.7W 094.4W 084.5W 086.0W 088.2W	741 739 1480 730 731 737 726 739 731 735 731 735 731 742 454	23.8 22.4 25.5 26.3 26.0 22.3 24.3 24.9 22.8 24.6 24.5 23.2	26.1 23.6 27.5 28.0 27.9 27.7 24.5 26.8 24.8 26.8 26.8 26.7 26.5	1.7 1.3 1.8 1.4 1.5 1.3 0.8 1.2 1.3 0.8 1.2 1.3 0.8	6.8 4.5 7.1 3.0 4.2 3.1 2.5 2.8 2.7 1.5 2.7 2.7 2.4	18/05 17/09 16/11 21/10 04/16 15/14 07/17 05/16 05/15 31/00 08/06 31/19	12.5 12.6 15.0 13.5 13.4 14.3 11.3 11.6 11.7 10.1 13.3 13.0 12.9	E NE NE NE NE NE NE E E NE	32.3 40.4 45.5 29.3 28.4 24.7 25.6 25.5 25.5 25.3 24.9 26.2 24.9 22.9	18/04 17/07 16/10 03/20 05/23 15/02 08/04 31/00 18/03 23/13 04/00 08/04 21/05	1018.0 1018.2 1015.5 1015.0 1015.9 1014.7 1018.0 1016.4 1016.3 1018.4 1015.9 1017.3 1017.9
41001 41002 41008 42001 42002 42003 42007 42019 42020 42035 42036 42036 42039 42040	32.3N 31.4N 28.5N 25.9N 25.9N 25.9N 30.1N 27.9N 26.9N 29.2N 28.5N 28.5N 28.8N 29.2N 29.2N	075.2W 080.9W 080.2W 093.6W 093.6W 085.9W 095.4W 096.7W 094.4W 084.5W 086.0W 088.2W	741 739 1480 730 731 737 726 739 731 735 731 742 454 725	23.8 22.4 25.5 26.0 26.0 22.3 24.3 24.9 22.8 24.6 24.6 24.5 23.2 23.5	26.1 23.6 27.5 28.0 27.9 27.7 24.5 26.8 24.8 26.8 26.8 26.7 26.5 26.3	$ \begin{array}{r} 1.7 \\ 1.3 \\ 1.8 \\ 1.4 \\ 1.5 \\ 1.3 \\ 0.8 \\ 1.2 \\ 1.3 \\ 0.8 \\ 1.2 \\ 1.3 \\ 0.8 \\ 1.2 \\ 1.1 \\ 1.0 \\ 1.0 \\ 1.0 \\ 1.7 \\ 1.0 \\ 1.7 \\ 1.0 \\ 1.7 \\ 1.0 \\ 1.7 \\ 1.0 \\ 1.7 \\ 1.0 \\ 1.7 \\ 1.0 \\ 1.7 \\ 1.0 \\ 1.7 \\ 1$	6.8 4.5 7.1 3.0 4.2 3.1 2.5 2.8 2.7 1.5 2.7 2.4 3.4	18/05 17/09 16/11 21/10 04/16 15/14 07/17 05/16 05/15 31/00 08/06 31/19 07/18	12.5 12.6 15.0 13.5 13.4 14.3 11.3 11.6 11.7 10.1 13.3 13.0 12.9 13.0	E NE NE NE NE NE E E E NE NE	32.3 40.4 45.5 29.3 28.4 24.7 25.6 25.5 25.3 24.9 26.2 24.9 22.9 28.4	18/04 17/07 16/10 03/20 05/23 15/02 08/04 31/00 18/03 23/13 04/00 08/04 21/05 08/01	1018.0 1018.2 1015.5 1015.0 1015.9 1014.7 1018.0 1016.4 1016.3 1018.4 1015.9 1017.3 1017.9 1017.3
41001 41002 41008 42001 42002 42003 42007 42019 42020 42035 42035 42039 42040 42043 42040	32.3N 31.4N 28.5N 25.9N 25.9N 25.9N 30.1N 27.9N 26.9N 29.2N 28.5N 28.5N 29.2N 29.6N 38.5N	075.2W 080.9W 080.2W 089.6W 093.6W 085.9W 095.4W 096.7W 094.4W 084.5W 086.0W 088.2W 088.5W 070.7W	741 739 1480 730 731 737 726 739 731 735 731 742 454 725 742	23.8 22.4 25.5 26.3 26.0 22.3 24.3 24.9 22.8 24.6 24.5 23.2 23.5 18.6	26.1 23.6 27.5 28.0 27.9 27.7 24.5 26.8 24.8 26.8 24.8 26.8 26.7 26.5 26.3 21.5	$ \begin{array}{r} 1.7 \\ 1.3 \\ 1.8 \\ 1.4 \\ 1.5 \\ 1.3 \\ 0.8 \\ 1.2 \\ 1.3 \\ 0.8 \\ 1.2 \\ 1.3 \\ 0.8 \\ 1.2 \\ 1.1 \\ 1.0 \\ 1.7 \\ 1$	6.8 4.5 7.1 3.0 4.2 3.1 2.5 2.8 2.7 1.5 2.7 2.4 3.4 6.3	18/05 17/09 16/11 21/10 04/16 15/14 07/17 05/16 05/15 31/00 08/06 31/19 07/18 18/17	12.5 12.6 15.0 13.5 13.4 14.3 11.3 11.6 11.7 10.1 13.3 13.0 12.9 13.0 12.6	E NE NE NE NE NE NE E E NE NE	32.3 40.4 45.5 29.3 28.4 24.7 25.6 25.5 25.3 24.9 26.2 24.9 22.9 28.4 41.0	18/04 17/07 16/10 03/20 05/23 15/02 08/04 31/00 18/03 23/13 04/00 08/04 21/05 08/01 18/15	1018.0 1018.2 1015.5 1015.0 1015.9 1014.7 1018.0 1016.4 1016.3 1018.4 1015.9 1017.3 1017.9
41001 41002 41008 41009 42001 42002 42003 42007 42019 42020 42035 42036 42036 42039 42040 42053 44004	32.3N 31.4N 28.5N 25.9N 25.9N 30.1N 27.9N 26.9N 29.2N 28.5N 28.8N 29.2N 29.6N 38.5N 42.9N	075.2W 080.9W 080.2W 089.6W 093.6W 085.9W 095.4W 096.7W 094.4W 084.5W 086.0W 088.2W 088.5W 070.7W 068.9W	741 739 1480 730 731 737 726 739 731 735 731 735 731 742 454 725 742 741	23.8 22.4 25.5 26.3 26.0 22.3 24.3 24.9 22.8 24.6 24.5 23.2 23.5 18.6 11.2	26.1 23.6 27.5 28.0 27.9 27.7 24.5 26.8 24.8 26.8 26.8 26.7 26.5 26.3 21.5 11.8	$1.7 \\ 1.3 \\ 1.8 \\ 1.4 \\ 1.5 \\ 1.3 \\ 0.8 \\ 1.2 \\ 1.3 \\ 0.8 \\ 1.2 \\ 1.3 \\ 0.8 \\ 1.2 \\ 1.1 \\ 1.0 \\ 1.7 \\ 1.6 \\ 1.7 \\ 1.7 \\ 1.6 \\ 1.7 \\ 1.7 \\ 1.6 \\ 1.7 \\ 1.7 \\ 1.6 \\ 1.7 \\ 1.7 \\ 1.6 \\ 1.7 $	6.8 4.5 7.1 3.0 4.2 3.1 2.5 2.8 2.7 1.5 2.7 2.7 2.4 3.4 6.3 4.7	18/05 17/09 16/11 21/10 04/16 15/14 07/17 05/16 05/15 31/00 08/06 31/19 07/18 18/17 23/14	12.5 12.6 15.0 13.5 13.4 14.3 11.3 11.6 11.7 10.1 13.3 13.0 12.9 13.0 12.6 14.4	E NE NE NE NE NE NE NE NE NW S	32.3 40.4 45.5 29.3 28.4 24.7 25.6 25.5 25.3 24.9 26.2 24.9 22.9 22.9 28.4 41.0 40.8	18/04 17/07 16/10 03/20 05/23 15/02 08/04 31/00 18/03 23/13 04/00 08/04 21/05 08/01 18/15 14/18	1018.0 1018.2 1015.5 1015.0 1015.9 1014.7 1018.0 1016.4 1016.3 1018.4 1015.9 1017.3 1017.9 1017.3
41001 41002 41008 41009 42001 42002 42003 42007 42019 42020 42035 42036 42039 42040 42053 44004 44005	32.3N 31.4N 28.5N 25.9N 25.9N 30.1N 27.9N 26.9N 29.2N 28.5N 28.8N 29.2N 29.2N 29.2N 38.5N 42.9N 43.5N	075.2W 080.9W 080.2W 089.6W 085.9W 085.9W 095.4W 096.7W 094.4W 084.5W 086.0W 088.2W 088.5W 070.7W 068.9W 070.1W	741 739 1480 730 731 737 726 739 731 735 731 742 454 725 742 741 741	23.8 22.4 25.5 26.3 26.0 22.3 24.3 24.9 22.8 24.6 24.5 23.2 23.5 18.6 11.2 10.3	26.1 23.6 27.5 28.0 27.9 27.7 24.5 26.8 26.8 26.8 26.7 26.5 26.3 21.5 11.8 11.7	$1.7 \\ 1.3 \\ 1.8 \\ 1.4 \\ 1.5 \\ 1.3 \\ 0.8 \\ 1.2 \\ 1.3 \\ 0.8 \\ 1.2 \\ 1.3 \\ 0.8 \\ 1.2 \\ 1.1 \\ 1.0 \\ 1.7 \\ 1.6 \\ 0.9 \\ 1.9 \\ 1.7 \\ 1.6 \\ 0.9 \\ 1.1 \\ 1.0 \\ 0.9 \\ 1.1 \\ 1.0 \\ 0.9 \\ 1.1 \\ 1.0 \\ 0.9 \\ 1.1 \\ 1.0 \\ 0.9 \\ 1.1 \\ 1.0 \\ 0.9 \\ 0.9 \\ 1.0 \\ 0.9 $	6.8 4.5 7.1 3.0 4.2 3.1 2.5 2.8 2.7 1.5 2.7 2.4 3.4 6.3 4.7 3.1	18/05 17/09 16/11 21/10 04/16 15/14 07/17 05/16 05/15 31/00 08/06 31/19 07/18 18/17 23/14 23/19	12.5 12.6 15.0 13.5 13.4 14.3 11.3 11.6 11.7 10.1 13.3 13.0 12.9 13.0 12.6 14.4 12.7	E NE NE NE NE NE NE NE NE NE S S	32.3 40.4 45.5 29.3 28.4 24.7 25.6 25.5 25.3 24.9 26.2 24.9 22.9 28.4 41.0 40.8 31.7	18/04 17/07 16/10 03/20 05/23 15/02 08/04 31/00 18/03 23/13 04/00 08/04 21/05 08/01 18/15 14/18 14/16	1018.0 1018.2 1015.5 1015.9 1014.7 1018.0 1016.4 1016.3 1018.4 1015.9 1017.3 1017.9 1017.3 1019.7 1017.7
41001 41002 41008 42001 42001 42003 42007 42019 42020 42035 42036 42039 42040 42053 44004 44005 44007	32.3N 31.4N 28.5N 25.9N 25.9N 30.1N 27.9N 26.9N 29.2N 28.5N 28.8N 29.2N 29.2N 29.2N 38.5N 38.5N 42.9N 43.5N	075.2W 080.9W 080.2W 089.6W 093.6W 085.9W 088.8W 095.4W 096.7W 094.4W 084.5W 084.5W 088.2W 088.2W 088.5W 070.7W 068.9W 070.1W 069.4W	741 739 1480 730 731 737 726 739 731 735 731 742 454 725 742 741 741 737	23.8 22.4 25.5 26.3 26.0 22.3 24.3 24.9 22.8 24.6 24.5 23.5 18.6 11.2 10.3 14.9	26.1 23.6 27.5 28.0 27.9 27.7 24.5 26.8 26.8 26.8 26.7 26.5 26.3 21.5 21.8 11.8 11.7 16.9	$1.7 \\ 1.3 \\ 1.8 \\ 1.4 \\ 1.5 \\ 1.3 \\ 0.8 \\ 1.2 \\ 1.3 \\ 0.8 \\ 1.2 \\ 1.3 \\ 0.8 \\ 1.2 \\ 1.1 \\ 1.0 \\ 1.7 \\ 1.6 \\ 0.9 \\ 1.6 \\ 1.6 \\ 0.9 \\ 1.6 \\ 1.6 \\ 0.9 \\ 1.6 \\ 0.9 \\ 1.6 \\ 0.9 \\ 0.0 $	6.8 4.5 7.1 3.0 4.2 3.1 2.5 2.8 2.7 1.5 2.7 2.4 3.4 6.3 4.7 3.1 5.9	18/05 17/09 16/11 21/10 04/16 15/14 07/17 05/16 05/15 31/00 08/06 31/19 07/18 18/17 23/14 23/19 14/18	12.5 12.6 15.0 13.5 13.4 14.3 11.3 11.6 11.7 10.1 13.3 13.0 12.9 13.0 12.6 14.4 12.7 13.2	E NE NE NE NE NE NE NE NE NE NE NE NE NE	32.3 40.4 45.5 29.3 28.4 24.7 25.6 25.5 25.3 24.9 26.2 24.9 22.9 28.4 41.0 40.8 31.7 39.8	18/04 17/07 16/10 03/20 05/23 15/02 08/04 31/00 18/03 23/13 04/00 08/04 21/05 08/01 18/15 14/18 14/16 18/19	1018.0 1018.2 1015.5 1015.0 1015.9 1014.7 1018.0 1016.4 1016.3 1018.4 1015.9 1017.3 1017.9 1017.3 1019.7 1017.7 1017.7 1017.1
41001 41002 41008 42001 42001 42002 42003 42007 42019 42020 42035 42036 42036 42036 42039 42040 42053 44004 44007 44008	32.3N 31.4N 28.5N 25.9N 25.9N 30.1N 27.9N 26.9N 29.2N 28.5N 28.8N 29.2N 29.6N 38.5N 42.9N 43.5N 40.5N 38.5N	075.2W 080.9W 080.2W 089.6W 093.6W 085.9W 088.8W 095.4W 096.7W 094.4W 084.5W 086.0W 088.2W 088.5W 070.7W 068.9W 070.7W 068.9W 070.1W	741 739 1480 730 731 737 726 739 731 735 731 742 454 725 742 741 741 737 737	23.8 22.4 25.5 26.3 26.0 22.3 24.3 24.9 22.8 24.6 24.5 23.5 18.6 11.2 10.3 14.9 16.5	26.1 23.6 27.5 28.0 27.9 27.7 24.5 26.8 24.8 26.8 26.8 26.7 26.5 26.3 21.5 11.8 11.7 16.9 18.8	$1.7 \\ 1.3 \\ 1.8 \\ 1.4 \\ 1.5 \\ 1.3 \\ 0.8 \\ 1.2 \\ 1.3 \\ 0.8 \\ 1.2 \\ 1.1 \\ 1.0 \\ 1.7 \\ 1.6 \\ 0.9 \\ 1.6 \\ 1.1 $	6.8 4.5 7.1 3.0 4.2 3.1 2.5 2.8 2.7 1.5 2.7 2.4 3.4 6.3 4.7 3.1 5.9 3.4	18/05 17/09 16/11 21/10 04/16 15/14 07/17 05/16 05/15 31/00 08/06 31/19 07/18 18/17 23/14 23/14 23/19 14/18 18/13	12.5 12.6 15.0 13.5 13.4 14.3 11.3 11.6 11.7 10.1 13.3 13.0 12.9 13.0 12.6 14.4 12.7 13.2 12.6	E NE NE NE NE NE E NE NE NE S S N SW	32.3 40.4 45.5 29.3 28.4 24.7 25.6 25.5 25.3 24.9 26.2 24.9 26.2 24.9 28.4 41.0 40.8 31.7 39.8 35.2	18/04 17/07 16/10 03/20 05/23 15/02 08/04 31/00 18/03 23/13 04/00 08/04 21/05 08/01 18/15 14/18 14/16 18/19 14/11	1018.0 1018.2 1015.5 1015.0 1015.9 1014.7 1018.0 1016.4 1016.3 1017.3 1017.3 1017.3 1017.7 1017.7 1017.7 1017.7 1017.7
41001 41002 41008 42001 42002 42003 42007 42019 42020 42035 42036 42036 42039 42040 42053 44004 44005 44007 44008	32.3N 31.4N 28.5N 25.9N 25.9N 30.1N 27.9N 26.9N 29.2N 29.2N 29.2N 29.2N 29.6N 38.5N 42.9N 43.5N 40.5N 38.5N 41.1N	075.2W 080.9W 080.2W 093.6W 093.6W 085.9W 095.4W 096.7W 094.4W 084.5W 086.0W 088.2W 088.2W 088.5W 070.7W 068.9W 070.1W 069.4W 074.7W 066.6W	741 739 1480 730 731 737 726 739 731 735 731 742 454 725 742 741 741 741 737 737 697	23.8 22.4 25.5 26.3 26.0 22.3 24.3 24.9 22.8 24.6 24.5 23.2 23.5 18.6 11.2 10.3 14.9 16.5 14.3	26.1 23.6 27.5 28.0 27.9 27.7 24.5 26.8 24.8 26.8 26.7 26.5 26.3 21.5 11.8 11.7 16.9 18.8 14.8	$\begin{array}{c} 1.7 \\ 1.3 \\ 1.8 \\ 1.4 \\ 1.5 \\ 1.3 \\ 0.8 \\ 1.2 \\ 1.3 \\ 0.8 \\ 1.2 \\ 1.3 \\ 0.8 \\ 1.2 \\ 1.1 \\ 1.0 \\ 1.7 \\ 1.6 \\ 0.9 \\ 1.6 \\ 1.1 \\ 1.9 \end{array}$	$\begin{array}{c} 6.8\\ 4.5\\ 7.1\\ 3.0\\ 4.2\\ 3.1\\ 2.5\\ 2.8\\ 2.7\\ 1.5\\ 2.7\\ 2.4\\ 3.4\\ 6.3\\ 4.7\\ 3.1\\ 5.9\\ 3.4\\ 7.8\end{array}$	18/05 17/09 16/11 21/10 04/16 15/14 07/17 05/16 05/15 31/00 08/06 31/19 07/18 18/17 23/14 18/17 23/19 14/18 18/13 19/01	12.5 12.6 15.0 13.5 13.4 14.3 11.3 11.6 11.7 10.1 13.3 13.0 12.9 13.0 12.6 14.4 12.7 13.2 12.6 12.7	E NE NE NE NE NE E E NE NE NE S S N SW NW	32.3 40.4 45.5 29.3 28.4 24.7 25.6 25.5 25.3 24.9 26.2 24.9 22.9 28.4 41.0 40.8 31.7 39.8 35.2 41.8	18/04 17/07 16/10 03/20 05/23 15/02 08/04 31/00 18/03 23/13 04/00 08/04 21/05 08/01 18/15 14/18 14/16 18/19 14/11 18/21	1018.0 1018.2 1015.5 1015.0 1015.9 1014.7 1018.0 1016.4 1016.3 1018.4 1015.3 1017.3 1017.3 1017.7 1017.7 1017.7 1017.1 1018.9 1020.1
41001 41002 41008 42001 42002 42003 42007 42019 42020 42035 42036 42039 42040 42053 44004 44005 44005 44009 44011 44013	32.3N 31.4N 28.5N 25.9N 25.9N 25.9N 25.9N 26.9N 26.9N 29.2N 28.5N 28.5N 29.2N 29.6N 38.5N 42.9N 43.5N 40.5N 38.5N 41.1N 42.4N	075.2W 080.9W 080.2W 089.6W 093.6W 085.9W 095.4W 096.7W 094.4W 084.5W 086.0W 088.2W 088.5W 070.7W 068.9W 070.1W 068.9W 070.1W	741 739 1480 730 731 737 726 739 731 735 731 742 454 725 742 741 741 741 737 737 697 735	23.8 22.4 25.5 26.3 26.0 22.3 24.3 24.9 22.8 24.6 24.5 23.2 23.5 18.6 11.2 10.3 14.9 16.5 14.3 11.3	26.1 23.6 27.5 28.0 27.9 27.7 24.5 26.8 24.8 26.8 24.8 26.8 26.7 26.5 26.3 21.5 11.8 11.7 16.9 18.8 14.8 12.3	$1.7 \\ 1.3 \\ 1.8 \\ 1.4 \\ 1.5 \\ 1.3 \\ 0.8 \\ 1.2 \\ 1.3 \\ 0.8 \\ 1.2 \\ 1.3 \\ 0.8 \\ 1.2 \\ 1.1 \\ 1.0 \\ 1.7 \\ 1.6 \\ 0.9 \\ 1.6 \\ 1.1 \\ 1.9 \\ 0.8 \\ 1.9 \\ 0.8 \\ 1.9 \\ 0.8 \\ 1.1 \\ 1.9 $	$\begin{array}{c} 6.8\\ 4.5\\ 7.1\\ 3.0\\ 4.2\\ 3.1\\ 2.5\\ 2.8\\ 2.7\\ 1.5\\ 2.7\\ 2.4\\ 3.4\\ 6.3\\ 4.7\\ 3.1\\ 5.9\\ 3.4\\ 7.8\\ 2.9\end{array}$	18/05 17/09 16/11 21/10 04/16 15/14 07/17 05/16 05/15 31/00 08/06 31/19 07/18 18/17 23/14 23/19 14/18 18/13 19/01 04/20	12.5 12.6 15.0 13.5 13.4 14.3 11.3 11.6 11.7 10.1 13.3 13.0 12.9 13.0 12.6 14.4 12.7 13.2 12.6 12.7 12.5	E NE NE NE NE NE E E NE NW S S W S W S S W S S S S S S S S S S	32.3 40.4 45.5 29.3 28.4 24.7 25.6 25.5 25.3 24.9 26.2 24.9 22.9 28.4 41.0 40.8 31.7 39.8 35.2 41.8 35.0	18/04 17/07 16/10 03/20 05/23 15/02 08/04 31/00 18/03 23/13 04/00 08/04 21/05 08/01 18/15 14/18 14/16 18/19 14/11 18/21 14/17	1018.0 1018.2 1015.5 1015.0 1015.9 1014.7 1018.0 1016.4 1016.3 1017.9 1017.3 1017.7 1017.7 1017.7 1017.7 1017.1 1018.4 1018.4 1018.4
41001 41002 41008 42001 42002 42003 42007 42019 42020 42035 42036 42039 42040 42053 44004 44005 44007 44008 44001 44011 44013	32.3N 31.4N 28.5N 25.9N 25.9N 30.1N 27.9N 26.9N 29.2N 29.2N 29.2N 29.6N 38.5N 42.9N 43.5N 40.5N 38.5N 41.1N 42.4N 36.6N	075.2W 080.9W 080.2W 089.6W 093.6W 085.9W 095.4W 096.7W 094.4W 084.5W 086.0W 088.5W 070.7W 068.9W 070.1W 069.4W 070.1W 066.6W 070.7W	741 739 1480 730 731 737 726 739 731 735 731 742 454 742 742 741 741 737 737 697 735 725	23.8 22.4 25.5 26.3 26.0 22.3 24.3 24.9 22.8 24.6 24.5 23.5 18.6 11.2 10.3 14.9 16.5 14.3 11.3 18.9	26.1 23.6 27.5 28.0 27.9 27.7 24.5 26.8 24.8 26.8 26.8 26.5 26.5 26.3 21.5 11.8 11.7 16.9 18.8 14.8 14.8 12.3 27.3	$1.7 \\ 1.3 \\ 1.8 \\ 1.4 \\ 1.5 \\ 1.3 \\ 0.8 \\ 1.2 \\ 1.3 \\ 0.8 \\ 1.2 \\ 1.3 \\ 0.8 \\ 1.2 \\ 1.1 \\ 1.0 \\ 1.7 \\ 1.6 \\ 0.9 \\ 1.6 \\ 1.1 \\ 1.9 \\ 0.8 \\ 1.3 \\ 1.3 \\ 1.3 \\ 1.3 \\ 1.5 $	$\begin{array}{c} 6.8\\ 4.5\\ 7.1\\ 3.0\\ 4.2\\ 3.1\\ 2.5\\ 2.8\\ 2.7\\ 1.5\\ 2.7\\ 2.4\\ 3.4\\ 6.3\\ 4.7\\ 3.1\\ 5.9\\ 3.4\\ 7.8\\ 2.9\\ 4.5\\ \end{array}$	18/05 17/09 16/11 21/10 04/16 15/14 07/17 05/16 05/15 31/00 08/06 31/19 07/18 18/17 23/14 23/19 14/18 18/13 19/01 04/20 18/16	12.5 12.6 15.0 13.5 13.4 14.3 11.3 11.6 11.7 10.1 13.3 13.0 12.9 13.0 12.9 13.0 12.6 14.4 12.7 13.2 12.6 12.7 12.5 11.9	E NE NE NE NE NE NE NE NW S S NW SW NW S NW	32.3 40.4 45.5 29.3 28.4 24.7 25.6 25.5 25.3 24.9 26.2 24.9 22.9 28.4 41.0 40.8 31.7 39.8 35.2 41.8 35.0 36.5	18/04 17/07 16/10 03/20 05/23 15/02 08/04 31/00 18/03 23/13 04/00 08/04 21/05 08/01 18/15 14/18 14/16 18/19 14/11 18/21 14/17 18/11	1018.0 1018.2 1015.5 1015.0 1015.9 1014.7 1018.0 1016.4 1016.3 1017.9 1017.3 1017.7 1017.7 1017.7 1017.7 1017.7 1017.1 1018.9 1020.1 1018.4 1018.1
41001 41002 41008 42001 42002 42003 42007 42019 42020 42035 42035 42036 42039 42040 42053 44004 44005 44007 44008 44009 44011 44013 44014 44025	32.3N 31.4N 28.5N 25.9N 25.9N 30.1N 27.9N 26.9N 29.2N 28.5N 28.5N 28.8N 29.2N 29.6N 38.5N 42.9N 43.5N 40.5N 38.5N 41.1N 42.4N 36.6N 40.3N	075.2W 080.9W 080.2W 083.6W 085.9W 085.9W 095.4W 096.7W 094.4W 084.5W 084.5W 084.5W 088.2W 088.2W 088.2W 088.5W 070.7W 068.9W 070.1W 066.4W 070.7W 066.6W 070.7W	741 739 1480 730 731 737 726 739 731 735 731 742 454 725 742 741 741 741 737 697 735 725 732	$\begin{array}{c} 23.8\\ 22.4\\ 25.5\\ 26.3\\ 26.0\\ 22.3\\ 24.3\\ 24.9\\ 22.8\\ 24.6\\ 24.5\\ 23.2\\ 23.5\\ 18.6\\ 11.2\\ 10.3\\ 14.9\\ 16.5\\ 14.3\\ 11.3\\ 18.9\\ 15.0\\ \end{array}$	26.1 23.6 27.5 28.0 27.9 27.7 24.5 26.8 24.8 26.8 26.7 26.5 26.3 21.5 11.8 11.7 16.9 18.8 14.8 12.3 27.3 17.6	$1.7 \\ 1.3 \\ 1.8 \\ 1.4 \\ 1.5 \\ 1.3 \\ 0.8 \\ 1.2 \\ 1.3 \\ 0.8 \\ 1.2 \\ 1.3 \\ 0.8 \\ 1.2 \\ 1.3 \\ 0.8 \\ 1.2 \\ 1.1 \\ 1.0 \\ 1.7 \\ 1.6 \\ 0.9 \\ 1.6 \\ 1.1 \\ 1.9 \\ 0.8 \\ 1.3 \\ 1.1 \\ 1.1 \\ 1.1 \\ 1.1 \\ 1.1 \\ 1.2 \\ 1.2 \\ 1.2 \\ 1.3 \\ 1.1 \\ 1.1 \\ 1.1 \\ 1.1 \\ 1.2 \\ 1.2 \\ 1.3 \\ 1.1 \\ 1.1 \\ 1.1 \\ 1.2 \\ 1.2 \\ 1.2 \\ 1.3 \\ 1.1 \\ 1.1 \\ 1.1 \\ 1.2 $	$\begin{array}{c} 6.8\\ 4.5\\ 7.1\\ 3.0\\ 4.2\\ 3.1\\ 2.5\\ 2.8\\ 2.7\\ 1.5\\ 2.7\\ 2.4\\ 3.4\\ 6.3\\ 4.7\\ 3.1\\ 5.9\\ 3.4\\ 7.8\\ 2.9\\ 4.5\\ 3.8 \end{array}$	18/05 17/09 16/11 21/10 04/16 15/14 07/17 05/16 05/15 31/00 08/06 31/19 07/18 18/17 23/14 23/19 14/18 18/13 19/01 04/20 18/16 14/14	12.5 12.6 15.0 13.5 13.4 14.3 11.3 11.6 11.7 10.1 13.3 13.0 12.9 13.0 12.9 13.0 12.6 14.4 12.7 13.2 12.6 14.4 12.7 13.2 12.6 12.7 12.5 11.9 12.8	E NE NE NE NE NE NE NE NW S S N S W NW S S W S W S W S W	$\begin{array}{c} 32.3\\ 40.4\\ 45.5\\ 29.3\\ 28.4\\ 24.7\\ 25.6\\ 25.5\\ 25.3\\ 24.9\\ 26.2\\ 24.9\\ 22.9\\ 28.4\\ 41.0\\ 40.8\\ 31.7\\ 39.8\\ 35.2\\ 41.8\\ 35.0\\ 36.5\\ 33.6\end{array}$	18/04 17/07 16/10 03/20 05/23 15/02 08/04 31/00 18/03 23/13 04/00 08/04 21/05 08/01 18/15 14/18 14/16 18/19 14/11 18/21 14/17 18/11 14/13	1018.0 1018.2 1015.5 1015.0 1015.9 1014.7 1018.0 1016.4 1016.3 1018.4 1015.9 1017.3 1017.9 1017.3 1019.7 1017.7 1017.7 1017.7 1017.1 1018.9 1020.1 1018.4 1018.4 1019.3 1018.7
41001 41002 41008 42001 42001 42002 42003 42007 42019 42020 42035 42036 42039 42040 42035 42036 42039 42040 44005 44007 44008 44007 44008 44001 44013 44014 44013	32.3N 31.4N 28.5N 25.9N 25.9N 30.1N 27.9N 26.9N 29.2N 28.5N 29.2N 28.5N 29.6N 38.5N 42.9N 43.5N 40.5N 38.5N 41.1N 42.4N 36.6N 40.3N 48.1N	075.2W 080.9W 080.2W 089.6W 085.9W 085.9W 095.4W 096.7W 094.4W 084.5W 086.0W 088.2W 088.5W 070.7W 068.9W 070.1W 066.4W 074.7W 066.6W 070.7W 074.8W 073.2W 087.8W	741 739 1480 730 731 737 726 739 731 735 731 742 454 725 742 741 741 737 737 737 735 725 732 691	23.8 22.4 25.5 26.3 26.0 22.3 24.3 24.9 22.8 24.6 24.5 23.2 23.5 18.6 11.2 10.3 14.9 16.5 14.3 11.3 18.9 15.0 6.3	26.1 23.6 27.5 28.0 27.9 27.7 24.5 26.8 24.8 26.8 26.8 26.5 26.5 26.3 21.5 11.8 11.7 16.9 18.8 14.8 14.8 12.3 27.3	$1.7 \\ 1.3 \\ 1.8 \\ 1.4 \\ 1.5 \\ 1.3 \\ 0.8 \\ 1.2 \\ 1.3 \\ 0.8 \\ 1.2 \\ 1.3 \\ 0.8 \\ 1.2 \\ 1.1 \\ 1.0 \\ 1.7 \\ 1.6 \\ 0.9 \\ 1.6 \\ 1.1 \\ 1.9 \\ 0.8 \\ 1.3 \\ 1.1 $	$\begin{array}{c} 6.8\\ 4.5\\ 7.1\\ 3.0\\ 4.2\\ 3.1\\ 2.5\\ 2.8\\ 2.7\\ 1.5\\ 2.7\\ 2.4\\ 3.4\\ 6.3\\ 4.7\\ 3.1\\ 5.9\\ 3.4\\ 7.8\\ 2.9\\ 4.5\\ 3.8\\ 4.0\\ \end{array}$	18/05 17/09 16/11 21/10 04/16 15/14 07/17 05/16 05/15 31/00 08/06 31/19 07/18 18/17 23/14 23/19 14/18 18/13 19/01 04/20 18/16 14/14 23/08	12.5 12.6 15.0 13.5 13.4 14.3 11.3 11.6 11.7 10.1 13.3 13.0 12.9 13.0 12.9 13.0 12.6 14.4 12.7 13.2 12.6 14.4 12.7 13.2 12.6 12.7 12.5 11.9 12.8 14.7	E NE NE NE NE NE NE NE NW S S N SW NW S S W SW SW SW	32.3 40.4 45.5 29.3 28.4 24.7 25.6 25.5 25.3 24.9 26.2 24.9 22.9 28.4 41.0 40.8 31.7 39.8 35.2 41.8 35.0 36.5 33.6 36.7	18/04 17/07 16/10 03/20 05/23 15/02 08/04 31/00 18/03 23/13 04/00 08/04 21/05 08/01 18/15 14/18 14/16 18/19 14/11 18/21 14/17 18/11 14/13 22/19	1018.0 1018.2 1015.5 1015.9 1014.7 1018.0 1016.4 1016.3 1018.4 1015.9 1017.3 1017.9 1017.3 1019.7 1017.7 1017.1 1018.9 1020.1 1018.4 1018.4 1018.1 1019.3 1018.7 1015.7
41001 41002 41008 42001 42002 42003 42007 42019 42020 42035 42036 42036 42036 42036 42039 42040 42053 44004 44005 44007 44008 44007 44008 44009 44011 44013 44014 44025 45001	32.3N 31.4N 28.5N 25.9N 25.9N 30.1N 27.9N 26.9N 29.2N 28.5N 28.5N 28.8N 29.2N 29.2N 29.2N 29.2N 29.2N 29.2N 38.5N 40.5N 38.5N 40.5N 38.5N 41.1N 42.4N 36.6N 40.3N 48.1N 45.3N	075.2W 080.9W 080.2W 093.6W 093.6W 085.9W 095.4W 095.4W 096.7W 094.4W 084.5W 086.0W 088.2W 088.5W 070.7W 088.5W 070.7W 068.9W 070.1W 066.6W 070.7W 066.6W 070.7W 066.6W 070.7W 066.6W 071.2W 073.2W 088.8W 073.2W	741 739 1480 730 731 737 726 739 731 735 731 742 454 725 742 741 741 737 737 697 735 725 732 691 743	23.8 22.4 25.5 26.3 26.0 22.3 24.3 24.9 22.8 24.6 24.5 23.2 23.5 18.6 11.2 10.3 14.9 16.5 14.3 11.3 18.9 15.0 6.3 9.7	26.1 23.6 27.5 28.0 27.9 27.7 24.5 26.8 26.8 26.8 26.7 26.5 26.3 21.5 26.3 21.5 11.8 11.7 16.9 18.8 14.8 12.3 27.3 27.7	$1.7 \\ 1.3 \\ 1.8 \\ 1.4 \\ 1.5 \\ 1.3 \\ 0.8 \\ 1.2 \\ 1.3 \\ 0.8 \\ 1.2 \\ 1.3 \\ 0.8 \\ 1.2 \\ 1.1 \\ 1.0 \\ 1.7 \\ 1.6 \\ 0.9 \\ 1.6 \\ 1.1 \\ 1.9 \\ 0.8 \\ 1.3 \\ 1.1 \\ 1.3 $	$\begin{array}{c} 6.8\\ 4.5\\ 7.1\\ 3.0\\ 4.2\\ 3.1\\ 2.5\\ 2.8\\ 2.7\\ 1.5\\ 2.7\\ 1.5\\ 2.7\\ 2.4\\ 3.4\\ 6.3\\ 4.7\\ 3.1\\ 5.9\\ 3.4\\ 7.8\\ 2.9\\ 4.5\\ 3.8\\ 4.0\\ 3.5\\ \end{array}$	18/05 17/09 16/11 21/10 04/16 15/14 07/17 05/16 05/15 31/00 08/06 31/19 07/18 18/17 23/14 23/14 23/14 23/19 14/18 18/13 19/01 04/20 18/16 14/14 23/08 08/08	12.5 12.6 15.0 13.5 13.4 14.3 11.3 11.6 11.7 10.1 13.3 13.0 12.9 13.0 12.9 13.0 12.9 13.0 12.6 14.4 12.7 13.2 12.6 12.7 12.5 11.9 12.8 14.7 15.7	E NE NE NE NE NE E E NE NE NE NE S W S W S W S W S W S W S W S S W S W	$\begin{array}{c} 32.3\\ 40.4\\ 45.5\\ 29.3\\ 28.4\\ 24.7\\ 25.6\\ 25.5\\ 25.3\\ 24.9\\ 26.2\\ 24.9\\ 22.9\\ 28.4\\ 41.0\\ 40.8\\ 31.7\\ 39.8\\ 35.2\\ 41.8\\ 35.0\\ 36.5\\ 33.6\\ 36.7\\ 32.6\end{array}$	18/04 17/07 16/10 03/20 05/23 15/02 08/04 31/00 18/03 23/13 04/00 08/04 21/05 08/01 18/15 14/18 14/16 18/19 14/11 18/21 14/17 18/11 14/13 22/19 23/14	1018.0 1018.2 1015.5 1015.9 1014.7 1018.0 1016.4 1016.3 1017.3 1017.3 1017.3 1017.7 1017.7 1017.7 1017.7 1017.7 1017.8 1018.9 1020.1 1018.4 1018.1 1018.3 1018.7 1015.7 1016.8
41001 41002 41008 42001 42001 42002 42003 42007 42019 42020 42035 42036 42039 42040 42035 42036 42039 42040 44005 44007 44008 44007 44008 44001 44011 44013	32.3N 31.4N 28.5N 25.9N 25.9N 30.1N 27.9N 26.9N 29.2N 29.2N 29.2N 29.2N 29.6N 38.5N 42.9N 43.5N 40.5N 38.5N 41.1N 42.4N 36.6N 40.3N 48.1N 45.3N	075.2W 080.9W 080.2W 089.6W 085.9W 085.9W 095.4W 096.7W 094.4W 084.5W 086.0W 088.2W 088.5W 070.7W 068.9W 070.1W 066.4W 074.7W 066.6W 070.7W 074.8W 073.2W 087.8W	741 739 1480 730 731 737 726 739 731 735 731 742 454 725 742 741 741 741 737 737 697 735 725 732 691 743 696	23.8 22.4 25.5 26.3 26.0 22.3 24.3 24.9 22.8 24.6 24.5 23.2 23.5 18.6 11.2 10.3 14.9 16.5 14.3 11.3 18.9 15.0 6.3 9.7 8.7	26.1 23.6 27.5 28.0 27.9 27.7 24.5 26.8 24.8 26.8 26.7 26.5 26.3 21.5 11.8 11.7 16.9 18.8 14.8 12.3 27.3 17.6 7.7 10.7	$\begin{array}{c} 1.7\\ 1.3\\ 1.8\\ 1.4\\ 1.5\\ 1.3\\ 0.8\\ 1.2\\ 1.3\\ 0.8\\ 1.2\\ 1.3\\ 0.8\\ 1.2\\ 1.3\\ 0.8\\ 1.2\\ 1.1\\ 1.0\\ 1.7\\ 1.6\\ 0.9\\ 1.6\\ 1.1\\ 1.9\\ 0.8\\ 1.3\\ 1.1\\ 1.3\\ 1.1\\ 1.2\\ \end{array}$	$ \begin{array}{c} 6.8 \\ 4.5 \\ 7.1 \\ 3.0 \\ 4.2 \\ 3.1 \\ 2.5 \\ 2.8 \\ 2.7 \\ 1.5 \\ 2.7 \\ 2.4 \\ 3.4 \\ 6.3 \\ 4.7 \\ 3.4 \\ 6.3 \\ 4.7 \\ 3.4 \\ 7.8 \\ 2.9 \\ 4.5 \\ 3.8 \\ 4.0 \\ 3.5 \\ 3.4 \\ \end{array} $	18/05 17/09 16/11 21/10 04/16 15/14 07/17 05/16 05/15 31/00 08/06 31/19 07/18 18/17 23/14 18/17 23/14 18/17 23/19 14/18 18/13 19/01 04/20 18/16 14/14 23/08 08/08 22/22	12.5 12.6 15.0 13.5 13.4 14.3 11.3 11.6 11.7 10.1 13.3 13.0 12.9 13.0 12.9 13.0 12.6 14.4 12.7 13.2 12.6 12.7 12.5 11.9 12.8 14.7 15.7 15.1	E NE NE NE NE NE NE NE NE NW SS NW SW SW SS SS SS	$\begin{array}{c} 32.3\\ 40.4\\ 45.5\\ 29.3\\ 28.4\\ 24.7\\ 25.6\\ 25.5\\ 25.3\\ 24.9\\ 26.2\\ 24.9\\ 22.9\\ 28.4\\ 41.0\\ 40.8\\ 31.7\\ 39.8\\ 35.2\\ 41.8\\ 35.0\\ 36.5\\ 33.6\\ 36.5\\ 33.6\\ 36.7\\ 32.6\\ 31.9\end{array}$	18/04 17/07 16/10 03/20 05/23 15/02 08/04 31/00 18/03 23/13 04/00 08/04 21/05 08/01 18/15 14/18 14/16 18/19 14/11 18/21 14/17 18/11 14/17 18/11 14/13 22/19 23/14 22/18	1018.0 1018.2 1015.5 1015.0 1015.9 1014.7 1018.0 1016.4 1016.3 1018.4 1015.9 1017.3 1017.9 1017.3 1019.7 1017.7 1017.7 1017.7 1018.4 1018.4 1018.1 1018.3 1018.7 1015.7 1016.8
41001 41002 41008 42001 42001 42002 42003 42007 42019 42020 42036 42036 42036 42039 42040 42033 44004 44005 44007 44008 44009 44011 44013 44014 44025 45001 45002 45003	32.3N 31.4N 28.5N 25.9N 25.9N 30.1N 27.9N 26.9N 29.2N 28.5N 28.5N 28.8N 29.2N 29.2N 29.2N 29.2N 29.2N 29.2N 38.5N 40.5N 38.5N 40.5N 38.5N 41.1N 42.4N 36.6N 40.3N 48.1N 45.3N	075.2W 080.9W 080.2W 089.6W 093.6W 085.9W 095.4W 096.7W 094.4W 084.5W 086.0W 088.2W 088.5W 070.7W 068.9W 070.1W 069.4W 070.7W 074.7W 066.6W 070.7W 074.8W 088.4W 088.4W 082.8W	741 739 1480 730 731 737 726 739 731 735 731 742 454 725 742 741 741 737 737 697 735 725 732 691 743	23.8 22.4 25.5 26.3 26.0 22.3 24.3 24.9 22.8 24.6 24.5 23.2 23.5 18.6 11.2 10.3 14.9 16.5 14.3 11.3 18.9 15.0 6.3 9.7	26.1 23.6 27.5 28.0 27.9 27.7 24.5 26.8 26.8 26.8 26.7 26.5 26.3 21.5 26.3 21.5 11.8 11.7 16.9 18.8 14.8 12.3 27.3 27.7	$1.7 \\ 1.3 \\ 1.8 \\ 1.4 \\ 1.5 \\ 1.3 \\ 0.8 \\ 1.2 \\ 1.3 \\ 0.8 \\ 1.2 \\ 1.3 \\ 0.8 \\ 1.2 \\ 1.1 \\ 1.0 \\ 1.7 \\ 1.6 \\ 0.9 \\ 1.6 \\ 1.1 \\ 1.9 \\ 0.8 \\ 1.3 \\ 1.1 \\ 1.3 $	$\begin{array}{c} 6.8\\ 4.5\\ 7.1\\ 3.0\\ 4.2\\ 3.1\\ 2.5\\ 2.8\\ 2.7\\ 1.5\\ 2.7\\ 1.5\\ 2.7\\ 2.4\\ 3.4\\ 6.3\\ 4.7\\ 3.1\\ 5.9\\ 3.4\\ 7.8\\ 2.9\\ 4.5\\ 3.8\\ 4.0\\ 3.5\\ \end{array}$	18/05 17/09 16/11 21/10 04/16 15/14 07/17 05/16 05/15 31/00 08/06 31/19 07/18 18/17 23/14 23/14 23/14 23/19 14/18 18/13 19/01 04/20 18/16 14/14 23/08 08/08	12.5 12.6 15.0 13.5 13.4 14.3 11.3 11.6 11.7 10.1 13.3 13.0 12.9 13.0 12.9 13.0 12.9 13.0 12.6 14.4 12.7 13.2 12.6 12.7 12.5 11.9 12.8 14.7 15.7	E NE NE NE NE NE E E NE NE NE NE S W S W S W S W S W S W S W S S W S W	$\begin{array}{c} 32.3\\ 40.4\\ 45.5\\ 29.3\\ 28.4\\ 24.7\\ 25.6\\ 25.5\\ 25.3\\ 24.9\\ 26.2\\ 24.9\\ 22.9\\ 28.4\\ 41.0\\ 40.8\\ 31.7\\ 39.8\\ 35.2\\ 41.8\\ 35.0\\ 36.5\\ 33.6\\ 36.7\\ 32.6\end{array}$	18/04 17/07 16/10 03/20 05/23 15/02 08/04 31/00 18/03 23/13 04/00 08/04 21/05 08/01 18/15 14/18 14/16 18/19 14/11 18/21 14/17 18/11 14/13 22/19 23/14	1018.0 1018.2 1015.5 1015.0 1015.9 1014.7 1018.0 1016.4 1016.3 1018.4 1015.9 1017.3 1017.9 1017.3 1019.7 1017.7 1017.7 1017.7 1018.9 1020.1 1018.4 1018.1 1019.3 1018.7 1015.7 1016.8
41001 41002 41008 42001 42001 42002 42003 42007 42019 42020 42036 42036 42036 42036 42036 42036 42036 42036 42036 42033 44004 44005 44004 44005 44009 44011 44013 44014 44025 45001 445002 45001	32.3N 31.4N 28.5N 25.9N 25.9N 25.9N 25.9N 26.9N 26.9N 29.2N 29.2N 29.2N 29.2N 29.6N 38.5N 42.9N 43.5N 40.5N 38.5N 40.5N 38.5N 40.3N 40.3N 45.3N 45.4N 45.4N	075.2W 080.9W 080.2W 089.6W 093.6W 085.9W 095.4W 096.7W 094.4W 084.5W 086.0W 088.2W 088.2W 088.5W 070.7W 068.9W 070.1W 069.4W 074.7W 066.6W 070.7W 074.8W 074.8W 073.2W 086.4W 086.4W 086.5W	741 739 1480 730 731 737 726 739 731 735 731 742 454 725 742 741 741 741 737 737 737 737 697 735 725 732 691 743 696 741	23.8 22.4 25.5 26.3 26.0 22.3 24.3 24.9 22.8 24.6 24.5 23.2 23.5 18.6 11.2 10.3 14.9 16.5 14.3 11.3 18.9 15.0 6.3 9.7 8.7 7.0	26.1 23.6 27.5 28.0 27.9 27.7 24.5 26.8 24.8 26.8 24.8 26.8 26.7 26.5 26.3 21.5 11.8 11.7 16.9 18.8 14.8 12.3 27.3 17.6 7.7 10.7 8.9	$1.7 \\ 1.3 \\ 1.8 \\ 1.4 \\ 1.5 \\ 1.3 \\ 0.8 \\ 1.2 \\ 1.3 \\ 0.8 \\ 1.2 \\ 1.3 \\ 0.8 \\ 1.2 \\ 1.3 \\ 0.8 \\ 1.2 \\ 1.4 \\ 1.3 \\ 1.1 \\ 1.3 \\ 1.1 \\ 1.2 \\ 1.4 \\ 1.4 \\ 1.4 \\ 1.3 \\ 1.1 \\ 1.2 \\ 1.4 \\ 1.4 \\ 1.3 \\ 1.1 \\ 1.2 \\ 1.4 \\ 1.4 \\ 1.3 \\ 1.1 \\ 1.2 \\ 1.4 \\ 1.4 \\ 1.3 \\ 1.1 \\ 1.2 \\ 1.4 $	$\begin{array}{c} 6.8\\ 4.5\\ 7.1\\ 3.0\\ 4.2\\ 3.1\\ 2.5\\ 2.8\\ 2.7\\ 1.5\\ 2.7\\ 2.4\\ 3.4\\ 6.3\\ 4.7\\ 3.1\\ 5.9\\ 3.4\\ 7.8\\ 2.9\\ 4.5\\ 3.8\\ 4.0\\ 3.5\\ 3.4\\ 5.9\end{array}$	18/05 17/09 16/11 21/10 04/16 15/14 07/17 05/16 05/15 31/00 08/06 31/19 07/18 18/17 23/14 23/19 14/18 18/13 19/01 04/20 18/16 14/14 23/08 08/08 22/22 23/10	12.5 12.6 15.0 13.5 13.4 14.3 11.3 11.6 11.7 10.1 13.3 13.0 12.9 13.0 12.6 14.4 12.7 13.2 12.6 12.7 12.5 11.9 12.8 14.7 15.7 15.1 15.6	E NE NE NE NE NE NE NE NW S S N S W S W S W S W S W S S W S W	$\begin{array}{c} 32.3\\ 40.4\\ 45.5\\ 29.3\\ 28.4\\ 24.7\\ 25.6\\ 25.5\\ 25.3\\ 24.9\\ 26.2\\ 24.9\\ 22.9\\ 28.4\\ 41.0\\ 40.8\\ 31.7\\ 39.8\\ 35.2\\ 41.8\\ 35.0\\ 36.5\\ 33.6\\ 36.5\\ 33.6\\ 36.7\\ 32.6\\ 31.9\\ 37.7\end{array}$	18/04 17/07 16/10 03/20 05/23 15/02 08/04 31/00 18/03 23/13 04/00 08/04 21/05 08/01 18/15 14/18 14/16 18/19 14/11 18/21 14/17 18/11 14/13 22/19 23/14 22/18 23/09	1018.0 1018.2 1015.5 1015.0 1014.7 1018.0 1016.4 1016.3 1017.9 1017.3 1017.9 1017.3 1019.7 1017.7 1017.7 1017.7 1017.7 1017.1 1018.4 1018.4 1018.1 1019.3 1018.7 1016.4
41001 41002 41008 42001 42002 42003 42007 42019 42020 42035 42035 42039 42040 42053 44004 44005 44007 44008 44007 44008 44007 44008 44001 44011 44013 44014 44025 45001 45003 45004	32.3N 31.4N 28.5N 25.9N 25.9N 25.9N 25.9N 27.9N 26.9N 29.2N 29.2N 29.2N 29.2N 29.6N 38.5N 42.9N 43.5N 40.5N 38.5N 41.1N 42.4N 36.6N 40.3N 48.1N 45.3N 45.4N 47.6N 41.7N	075.2W 080.9W 080.2W 089.6W 093.6W 085.9W 095.4W 096.7W 094.4W 084.5W 070.7W 068.9W 070.7W 068.9W 070.1W 068.9W 070.1W 066.6W 070.7W 066.6W 070.7W 066.6W 070.7W 066.6W 070.7W 065.8W 086.4W 082.8W 086.5W 082.4W	741 739 1480 730 731 737 726 739 731 735 731 742 454 742 742 741 741 737 737 697 735 725 732 691 743 696 741 741	23.8 22.4 25.5 26.3 26.0 22.3 24.3 24.9 22.8 24.6 24.5 23.5 18.6 11.2 10.3 14.9 16.5 14.3 11.3 18.9 15.0 6.3 9.7 8.7 7.0 12.5	26.1 23.6 27.5 28.0 27.9 27.7 24.5 26.8 24.8 26.8 24.8 26.8 24.8 26.7 26.5 26.3 21.5 11.8 11.7 16.9 18.8 12.3 27.3 17.6 7.7 10.7 8.9 14.6	$1.7 \\ 1.3 \\ 1.8 \\ 1.4 \\ 1.5 \\ 1.3 \\ 0.8 \\ 1.2 \\ 1.3 \\ 0.8 \\ 1.2 \\ 1.3 \\ 0.8 \\ 1.2 \\ 1.1 \\ 1.0 \\ 1.7 \\ 1.6 \\ 0.9 \\ 1.6 \\ 1.1 \\ 1.9 \\ 0.8 \\ 1.3 \\ 1.1 \\ 1.3 \\ 1.1 \\ 1.2 \\ 1.4 \\ 0.6 \\ 1.1 \\ 1.2 \\ 1.4 \\ 0.6 \\ 1.1 \\ 1.2 \\ 1.4 \\ 0.6 \\ 1.1 \\ 1.2 \\ 1.4 \\ 0.6 \\ 1.1 \\ 1.2 \\ 1.4 \\ 0.6 \\ 1.1 \\ 1.2 \\ 1.4 \\ 0.6 \\ 1.1 \\ 1.2 \\ 1.4 \\ 0.6 \\ 1.1 \\ 1.2 \\ 1.4 \\ 0.6 \\ 1.1 \\ 1.2 \\ 1.4 \\ 0.6 \\ 1.1 \\ 1.2 \\ 1.4 \\ 0.6 \\ 1.1 \\ 1.2 \\ 1.4 \\ 0.6 \\ 1.1 \\ 1.2 \\ 1.4 \\ 0.6 \\ 1.1 \\ 1.2 \\ 1.4 \\ 0.6 \\ 1.1 \\ 1.2 \\ 1.4 \\ 0.6 \\ 1.1 \\ 1.2 \\ 1.4 \\ 0.6 \\ 1.1 \\ 1.2 \\ 1.4 \\ 0.6 \\ 1.1 \\ 1.2 \\ 1.4 \\ 0.6 \\ 1.1 \\ 1.2 \\ 1.4 \\ 0.6 \\ 1.1 \\ 1.4 \\ 0.6 \\ 1.1 \\ 1.2 \\ 1.4 \\ 0.6 \\ 1.1 \\ 1.2 \\ 1.4 \\ 0.6 \\ 1.1 \\ 1.2 \\ 1.4 \\ 0.6 \\ 1.1 \\ 1.2 \\ 1.4 \\ 0.6 \\ 1.1 \\ 1.2 \\ 1.4 \\ 0.6 \\ 1.1 \\ 1.2 \\ 1.4 \\ 0.6 \\ 1.1 \\ 1.2 \\ 1.4 \\ 0.6 \\ 1.1 \\ 1.2 \\ 1.4 \\ 0.6 \\ 1.1 \\ 1.2 \\ 1.4 \\ 0.6 \\ 1.1 \\ 1.2 \\ 1.4 \\ 0.6 \\ 1.1 \\ 1.2 \\ 1.4 \\ 0.6 \\ 1.1 \\ 1.2 \\ 1.4 \\ 0.6 \\ 1.1 \\ 1.2 \\ 1.4 \\ 0.6 \\ 1.1 \\ 1.2 \\ 1.4 \\ 0.6 \\ 1.1 \\ 1.2 \\ 1.4 \\ 0.6 \\ 1.1 \\ 1.2 \\ 1.4 \\ 0.6 \\ 1.1 \\ 1.2 \\ 1.4 \\ 0.6 \\ 1.4 $	$\begin{array}{c} 6.8\\ 4.5\\ 7.1\\ 3.0\\ 4.2\\ 3.1\\ 2.5\\ 2.8\\ 2.7\\ 1.5\\ 2.7\\ 2.4\\ 3.4\\ 6.3\\ 4.7\\ 3.1\\ 5.9\\ 3.4\\ 7.8\\ 2.9\\ 4.5\\ 3.8\\ 4.0\\ 3.5\\ 3.4\\ 5.9\\ 2.1\\ \end{array}$	18/05 17/09 16/11 21/10 04/16 15/14 07/17 05/16 05/15 31/00 08/06 31/19 07/18 18/17 23/14 23/19 14/18 18/13 19/01 04/20 18/16 14/14 23/08 08/08 22/22 23/10 04/03	12.5 12.6 15.0 13.5 13.4 14.3 11.3 11.6 11.7 10.1 13.3 13.0 12.9 13.0 12.6 14.4 12.7 13.2 12.6 12.7 12.5 11.9 12.8 14.7 15.7 15.1 15.6 12.9	E NE NE NE NE NE NE NE NW S S NW S W S W S W S W S S W S S S S	$\begin{array}{c} 32.3\\ 40.4\\ 45.5\\ 29.3\\ 28.4\\ 24.7\\ 25.6\\ 25.5\\ 25.3\\ 24.9\\ 26.2\\ 24.9\\ 22.9\\ 28.4\\ 41.0\\ 40.8\\ 31.7\\ 39.8\\ 35.2\\ 41.8\\ 35.0\\ 36.5\\ 33.6\\ 36.7\\ 32.6\\ 31.9\\ 37.7\\ 31.9\end{array}$	18/04 17/07 16/10 03/20 08/04 31/00 18/03 23/13 04/00 08/04 21/05 08/01 18/15 14/18 14/16 18/19 14/11 18/21 14/17 18/11 14/17 18/11 14/17 18/11 14/17 18/11 14/13 22/19 23/14 22/18 23/09 13/20	1018.0 1018.2 1015.5 1015.0 1015.9 1014.7 1018.0 1016.4 1016.3 1017.9 1017.3 1017.9 1017.7 1017.7 1017.7 1017.7 1017.7 1018.9 1020.1 1018.4 1018.4 1018.4 1018.5 1016.8 1016.8
41001 41002 41008 42001 42001 42002 42003 42007 42019 42020 42035 42036 42039 42040 42035 42036 42039 42040 44005 44007 44005 44007 44008 44007 44008 44007 44008 44001 44013 44014 44013 44013 44013 45001 45002 45004 45005	32.3N 31.4N 28.5N 25.9N 25.9N 30.1N 27.9N 26.9N 29.2N 29.2N 29.2N 29.6N 38.5N 42.9N 43.5N 40.5N 38.5N 41.1N 42.4N 36.6N 40.3N 48.1N 45.3N 45.3N 47.6N 41.7N	075.2W 080.9W 080.2W 089.6W 093.6W 085.9W 095.4W 096.7W 094.4W 084.5W 086.0W 088.2W 088.5W 070.7W 068.9W 070.1W 069.4W 070.1W 069.4W 070.7W 066.6W 070.7W 074.8W 070.2W 087.8W 086.5W 086.5W 082.4W 089.9W	741 739 1480 730 731 737 726 739 731 735 731 742 454 742 741 741 737 697 735 725 732 691 743 696 741 741 741 742	23.8 22.4 25.5 26.3 26.0 22.3 24.3 24.9 22.8 24.6 24.5 23.5 18.6 11.2 10.3 14.9 16.5 14.3 11.3 18.9 15.0 6.3 9.7 8.7 7.0 12.5 6.4	26.1 23.6 27.5 28.0 27.9 27.7 24.5 26.8 24.8 26.8 26.8 26.5 26.3 21.5 11.8 11.7 16.9 18.8 14.8 12.3 27.3 17.6 7.7 10.7 8.9 14.6 6.6	$1.7 \\ 1.3 \\ 1.8 \\ 1.4 \\ 1.5 \\ 1.3 \\ 0.8 \\ 1.2 \\ 1.3 \\ 0.8 \\ 1.2 \\ 1.3 \\ 0.8 \\ 1.2 \\ 1.1 \\ 1.0 \\ 1.7 \\ 1.6 \\ 0.9 \\ 1.6 \\ 1.1 \\ 1.9 \\ 0.8 \\ 1.3 \\ 1.1 \\ 1.3 \\ 1.1 \\ 1.2 \\ 1.4 \\ 0.6 \\ 0.8 $	$\begin{array}{c} 6.8\\ 4.5\\ 7.1\\ 3.0\\ 4.2\\ 3.1\\ 2.5\\ 2.8\\ 2.7\\ 1.5\\ 2.7\\ 2.4\\ 3.4\\ 6.3\\ 4.7\\ 3.1\\ 5.9\\ 3.4\\ 7.8\\ 2.9\\ 4.5\\ 3.8\\ 4.0\\ 3.5\\ 3.8\\ 4.0\\ 3.5\\ 3.4\\ 5.9\\ 2.1\\ 2.9\end{array}$	18/05 17/09 16/11 21/10 04/16 15/14 07/17 05/16 05/15 31/00 08/06 31/19 07/18 18/17 23/14 23/19 14/18 18/13 19/01 04/20 18/16 14/14 23/08 08/08 22/22 23/10 04/03 23/08	12.5 12.6 15.0 13.5 13.4 14.3 11.3 11.6 11.7 10.1 13.3 13.0 12.9 13.0 12.6 14.4 12.7 13.2 12.6 12.7 12.5 11.9 12.8 14.7 15.7 15.1 15.6 12.9 12.5	E NE NE NE NE NE NE NE NW S NW S S NW S W S W S W S W S W S W	$\begin{array}{c} 32.3\\ 40.4\\ 45.5\\ 29.3\\ 28.4\\ 24.7\\ 25.6\\ 25.5\\ 25.3\\ 24.9\\ 26.2\\ 24.9\\ 22.9\\ 28.4\\ 41.0\\ 40.8\\ 31.7\\ 39.8\\ 35.2\\ 41.8\\ 35.0\\ 36.5\\ 33.6\\ 36.7\\ 32.6\\ 31.9\\ 37.7\\ 31.9\\ 37.7\\ 31.9\\ 29.9\end{array}$	18/04 17/07 16/10 03/20 05/23 15/02 08/04 31/00 18/03 23/13 04/00 08/04 21/05 08/01 18/15 14/18 14/16 18/19 14/11 18/11 14/17 18/11 14/17 18/11 14/17 18/11 14/13 22/19 23/14 22/18 23/09 13/20 23/06	1018.0 1018.2 1015.5 1015.0 1014.7 1018.0 1016.4 1016.3 1017.3 1017.3 1017.7 1017.7 1017.7 1017.7 1017.7 1017.7 1018.9 1020.1 1018.4 1018.1 1019.3 1018.7 1016.8 1016.4
41001 41002 41008 42001 42002 42003 42007 42019 42020 42035 42035 42036 42039 42040 42053 44004 44005 44007 44008 44009 44001 44013 44014 44025 45001 45002	32.3N 31.4N 28.5N 25.9N 25.9N 30.1N 27.9N 26.9N 29.2N 28.5N 28.5N 29.6N 38.5N 42.9N 43.5N 40.5N 38.5N 41.1N 42.4N 36.6N 40.3N 48.1N 45.3N 45.4N 47.6N 41.7N 47.3N 42.7N	075.2W 080.9W 080.2W 083.6W 085.9W 085.9W 095.4W 096.7W 094.4W 084.5W 086.0W 088.2W 088.2W 088.2W 070.7W 068.9W 070.1W 069.4W 076.7W 076.6W 070.7W 066.6W 070.7W 065.4W 086.6W 070.2W 087.8W 086.5W 082.8W 086.5W 082.4W 082.4W 082.8W 082.4W 082.8W 083.5W 083.8W 083.8W 083.8W 084.8W 084.8W 085.5W 085.5W	741 739 1480 730 731 737 726 739 731 735 731 742 454 742 741 741 741 737 697 735 725 732 691 743 696 741 741 741 741 742 735	23.8 22.4 25.5 26.3 26.0 22.3 24.3 24.9 22.8 24.6 24.5 23.2 23.5 18.6 11.2 10.3 14.9 16.5 14.3 11.3 18.9 15.0 6.3 9.7 8.7 7.0 12.5 6.4 11.8	26.1 23.6 27.5 28.0 27.9 27.7 24.5 26.8 24.8 26.8 26.7 26.5 26.3 21.5 11.8 11.7 16.9 18.8 14.8 12.3 27.3 17.6 7.7 10.7 8.9 14.6 6.6 13.9	$1.7 \\ 1.3 \\ 1.8 \\ 1.4 \\ 1.5 \\ 1.3 \\ 0.8 \\ 1.2 \\ 1.3 \\ 0.8 \\ 1.2 \\ 1.3 \\ 0.8 \\ 1.2 \\ 1.3 \\ 0.8 \\ 1.2 \\ 1.4 \\ 0.6 \\ 0.8 \\ 1.1 \\ 1.2 \\ 1.4 \\ 0.6 \\ 0.8 \\ 1.1 \\ 1.1 \\ 1.1 \\ 1.2 \\ 1.4 \\ 0.6 \\ 0.8 \\ 1.1 \\ 1.1 \\ 1.1 \\ 1.2 \\ 1.4 \\ 0.6 \\ 0.8 \\ 1.1 \\ 1.1 \\ 1.1 \\ 1.1 \\ 1.2 \\ 1.4 \\ 0.6 \\ 0.8 \\ 1.1 $	6.8 4.5 7.1 3.0 4.2 3.1 2.5 2.8 2.7 1.5 2.7 2.4 3.4 6.3 4.7 3.1 5.9 3.4 7.8 2.9 4.5 3.8 4.0 3.5 3.4 5.9 2.1 2.9 4.8	18/05 17/09 16/11 21/10 04/16 15/14 07/17 05/16 05/15 31/00 08/06 31/19 07/18 18/17 23/14 23/19 14/18 18/13 19/01 04/20 18/16 14/14 23/08 08/08 22/22 23/10 04/03 23/08 23/16	12.5 12.6 15.0 13.5 13.4 14.3 11.3 11.6 11.7 10.1 13.3 13.0 12.9 13.0 12.6 14.4 12.7 13.2 12.6 14.4 12.7 13.2 12.6 14.4 12.7 13.2 12.6 14.4 12.7 15.7 15.1 15.6 12.9 12.5 14.2	E NE NE NE NE NE NE NE NW S S N S W S W S W S W S W S W S W S	32.3 40.4 45.5 29.3 28.4 24.7 25.6 25.5 25.3 24.9 26.2 24.9 22.9 28.4 41.0 40.8 31.7 39.8 35.2 41.8 35.0 36.5 33.6 36.7 32.6 31.9 37.7 31.9 29.9 32.6	18/04 17/07 16/10 03/20 05/23 15/02 08/04 31/00 18/03 23/13 04/00 08/04 21/05 08/01 18/15 14/18 14/16 18/19 14/11 18/11 14/17 18/11 14/17 18/11 14/17 18/11 14/17 18/11 14/17 18/11 14/13 22/19 23/14 23/09 13/20 23/06 23/16	1018.0 1018.2 1015.5 1015.0 1015.9 1014.7 1018.0 1016.4 1016.3 1018.0 1017.3 1017.3 1017.7 1017.7 1017.7 1017.7 1017.7 1017.7 1018.9 1020.1 1018.4 1018.3
41001 41002 41008 42001 42002 42003 42007 42019 42020 42035 42036 42039 42040 42035 42036 42039 42040 42053 44007 44005 44007 44005 44007 44005 44007 44005 44007 44005 44007 44005 45001 45002 45005 45005 45006 45007 45008	32.3N 31.4N 28.5N 25.9N 25.9N 30.1N 27.9N 26.9N 29.2N 29.2N 29.2N 29.2N 29.6N 38.5N 42.9N 43.5N 40.5N 38.5N 41.1N 42.4N 36.6N 40.3N 45.3N 45.3N 45.4N 47.6N 41.7N 47.3N 42.7N	075.2W 080.9W 080.2W 089.6W 093.6W 085.9W 095.4W 095.4W 096.7W 094.4W 084.5W 086.0W 088.2W 088.5W 070.7W 068.9W 070.1W 066.6W 070.7W 066.6W 070.7W 066.6W 070.7W 066.6W 070.7W 066.6W 070.7W 066.6W 070.2W 088.8W 086.5W 082.8W 086.5W 082.4W 089.9W 082.4W	741 739 1480 730 731 737 726 739 731 735 731 742 454 742 741 741 741 737 737 697 735 725 732 691 743 696 741 741 742 735 742	23.8 22.4 25.5 26.3 26.0 22.3 24.3 24.9 22.8 24.6 24.5 23.2 23.5 18.6 11.2 10.3 14.9 16.5 14.3 11.3 18.9 15.0 6.3 9.7 8.7 7.0 12.5 6.4 11.8 10.6	26.1 23.6 27.5 28.0 27.9 24.5 26.8 24.8 26.8 24.8 26.7 26.5 26.3 21.5 11.8 11.7 16.9 18.8 14.8 12.3 27.3 17.6 7.7 10.7 8.9 14.6 6.6 6 6.6 6 13.9 13.3	$1.7 \\ 1.3 \\ 1.8 \\ 1.4 \\ 1.5 \\ 1.3 \\ 0.8 \\ 1.2 \\ 1.3 \\ 0.8 \\ 1.2 \\ 1.3 \\ 0.8 \\ 1.2 \\ 1.1 \\ 1.0 \\ 1.7 \\ 1.6 \\ 0.9 \\ 1.6 \\ 1.1 \\ 1.9 \\ 0.8 \\ 1.3 \\ 1.1 \\ 1.2 \\ 1.4 \\ 0.6 \\ 0.8 \\ 1.1 \\ 1.2 \\ 1.4 \\ 0.6 \\ 0.8 \\ 1.1 \\ 1.2 \\ 1.2 \\ 1.4 \\ 0.6 \\ 0.8 \\ 1.1 \\ 1.2 \\ 1.2 \\ 1.4 \\ 0.6 \\ 0.8 \\ 1.1 \\ 1.2 $	$\begin{array}{c} 6.8\\ 4.5\\ 7.1\\ 3.0\\ 4.2\\ 3.1\\ 2.5\\ 2.8\\ 2.7\\ 1.5\\ 2.7\\ 2.4\\ 3.4\\ 6.3\\ 4.7\\ 3.1\\ 5.9\\ 3.4\\ 7.8\\ 2.9\\ 4.5\\ 3.8\\ 4.0\\ 3.5\\ 3.4\\ 5.9\\ 2.1\\ 2.9\\ 4.8\\ 3.9\end{array}$	18/05 17/09 16/11 21/10 04/16 15/14 07/17 05/16 05/15 31/00 08/06 31/19 07/18 18/17 23/14 18/17 23/14 18/17 23/19 14/18 18/13 19/01 04/20 18/16 14/14 23/08 08/08 22/22 23/10 04/03 23/08 23/16 23/23	12.5 12.6 15.0 13.5 13.4 14.3 11.3 11.6 11.7 10.1 13.3 13.0 12.9 13.0 12.6 14.4 12.7 13.2 12.6 12.7 12.5 11.9 12.8 14.7 15.7 15.1 15.6 12.9 12.5 14.2 15.7	E NE NE NE NE NE NE NE NE NE NE NE SW SW SW SW SW SW SW SW SW SW SW SW SW	32.3 40.4 45.5 29.3 28.4 24.7 25.6 25.5 25.3 24.9 22.9 28.4 41.0 40.8 31.7 39.8 35.2 41.8 35.0 36.5 33.6 36.7 32.6 31.9 37.7 31.9 29.9 22.9 23.4 24.9 22.9 28.4 22.9 28.4 24.9 22.9 28.4 41.0 40.8 31.7 32.6 31.7 32.6 31.9 37.7 31.9 29.9 32.6 33.0	18/04 17/07 16/10 03/20 05/23 15/02 08/04 31/00 18/03 23/13 04/00 08/04 21/05 08/01 18/15 14/18 14/16 18/19 14/11 18/21 14/17 18/11 14/17 18/11 14/13 22/19 23/14 22/18 23/09 13/20 23/16 23/21	1018.0 1018.2 1015.5 1015.9 1014.7 1018.0 1016.4 1016.3 1018.4 1015.3 1017.3 1017.3 1017.3 1017.7 1017.3 1017.7 1017.7 1017.7 1018.9 1020.1 1018.4 1018.1 1018.3 1018.7 1015.7 1016.8 1016.4 1015.7 1016.8 1016.4 1015.7 1016.8 1016.4 1015.7 1016.8 1016.4 1015.7 1016.8 1015.7 1016.8 1015.7 1016.8 1015.7 1016.8 1015.7 1015.9 1015.7 1005.7 10



್ರಿ Buoy Climatological Data Summary

Continued from Page 105

BUOY	LAT	LONG	OBS	MEAN AIR TP (C)	MEAN SEA TP (C)	MEAN SIG WAVE HT (M)	MAX SIG WAVE HT (M)	MAX SIG WAVE HT (DA/HR)	SCALAR MEAN WIND SPEED (KNOTS)	PREV WIND (DIR)	MAX WIND (KTS)	MAX WIND (DA/HR)	MEAN PRESS (MB)
46011	34.9N	120.9W	143	14.3	15.0	1.2	1.6	03/05	10.0	NW	24.7	06/23	1014.1
46012	37.4N	122.7W	718	13.4	14.2	1.8	6.6	28/22					1016.8
46013	38.2N	123.3W	565	12.2		2.1	8.3	28/14	9.9	NW	26.8	15/01	1017.9
46014	39.2N	124.0W	598	11.3	12.0	2.3	8.8	28/16	8.5	NW	27.4	15/11	1018.1
46022	40.7N	124.5W	717	10.9	10.9	2.4	10.7	28/13	8.6	Ν	36.3	27/22	1018.6
46023	34.7N	121.0W	724	14.4	15.0	1.9	7.5	28/22	10.9	NW	28.6	07/02	1016.7
46025	33.8N	119.1W	719	17.2	18.2	1.1	2.4	29/04	6.4	NW	21.2	06/08	1014.3
46026	37.8N	122.8W	712	13.1	14.1	1.6	6.8	28/17	8.3	NW	23.5	29/03	1017.1
46027	41.8N	124.4W	666	10.5	10.1	2.2	10.0	28/11	8.9	NW	32.4	15/01	1018.0
46029	46.1N	124.5W 124.5W	668	11.6	11.6	2.2	8.8	28/10 28/19	12.0	N	36.7	28/04	1019.4 1018.6
46030 46035	40.4N 56.9N	124.3 W 177.8W	714 623	10.7 4.4	10.4 6.7	2.3 2.4	9.3 5.9	20/19	11.7 17.0	N N	39.1 35.9	27/20 20/08	1018.6
46041	47.3N	177.8W 124.8W	602	10.9	11.2	2.4	8.9	28/11	10.0	NW	36.3	20/08	1010.0
46042	36.7N	124.6W	717	13.6	14.4	1.8	6.8	28/21	9.0	NW	21.6	07/04	1013.3
46047	32.4N	119.5W	679	16.2	16.9	2.0	5.9	29/22	11.3	NW	25.8	07/07	1017.2
46050	44.6N	124.5W	611	11.4	10.9	1.8	8.7	28/15	9.0	N	37.5	27/20	1020.3
46053	34.2N	119.8W	668	15.5	16.1	1.1	3.2	29/02	8.8	W	27.2	06/22	1014.9
46054	34.3N	120.4W	706	14.3	14.3	1.8	6.6	28/23	14.9	NW	28.4	29/00	1014.9
46059	38.0N	130.0W	710	15.7	16.8	2.6	11.5	28/03	13.2	Ν	29.3	27/15	1020.2
46060	60.6N	146.8W	1351	6.2	9.2	0.9	2.5	02/15	14.1	Е	33.4	02/12	1000.3
46061	60.2N	146.8W	1463	6.4	9.2	1.9	5.3	26/07	16.5	Е	34.4	05/03	999.5
46062	35.1N	121.0W	724	14.3	15.3	1.8	6.8	29/02	9.5	NW	28.0	29/02	1015.7
46063	34.2N	120.7W	738	14.3	14.2	2.0	8.5	28/23	13.0	NW	26.6	29/15	1015.1
51001	23.4N	162.3W	734	25.2	26.3	2.0	3.6	20/03	11.7	Е	23.7	21/05	1017.4
51002	17.2N	157.8W	721	25.3	26.0	2.1	3.3	28/03	14.5	NE	24.0	11/17	1015.4
51003	19.2N	160.7W	727	25.7	26.5	2.0	3.4	21/07	11.1	NE	20.7	19/15	1015.2
51004	17.4N	152.5W	685	24.7	25.3	2.1	3.2	06/20	14.1	E	23.3	07/16	1014.9
51028	00.0N	153.9W	697	25.5	25.5	2.0	3.2	05/02	13.6	E	19.4	28/21	1010.6
ABAN6	44.3N	075.9W	743	9.4	14.1				5.1	S	21.6	04/08	1018.0
ALSN6	40.4N	073.8W	707	14.1	16.5	0.8	1.6	14/14	13.7	SW	39.7	14/13	1020.0
AUGA2 BLIA2	59.4N	153.4W 146.9W	1004 1457	1.0					16.0 12.4	W	52.3	16/02	999.3 1001.7
BURL1	60.8N 28.9N	146.9W 089.4W	743	5.4 23.5					12.4	N NE	36.0 33.1	19/18 08/13	1001.7
BUZM3	41.4N	071.0W	742	13.5		1.0	2.8	19/04	16.3	SW	41.5	14/16	1017.1
CARO3	43.3N	124.4W	736	10.4		1.0	2.0	17/04	10.2	NE	41.1	27/22	1020.2
CDRF1	29.1N	083.0W	742	22.5					8.9	NE	21.0	07/16	1020.2
CHLV2	36.9N	075.7W	740	17.6	20.0	0.8	0.9	29/16	13.9	N	48.6	18/12	1019.4
CLKN7	34.6N	076.5W	744	19.6					11.1	NE	28.2	18/02	1019.8
CSBF1	29.7N	085.4W	742	22.1					6.3	NE	21.9	23/08	1017.3
DBLN6	42.5N	079.3W	742	11.6					10.8	S	38.5	14/04	1018.9
DESW1	47.7N	124.5W	727	10.3					11.4	SE	49.2	28/06	1019.2
DISW3	47.1N	090.7W	733	7.1					12.0	W	36.2	22/11	1017.1
DPIA1	30.2N	088.1W	720	21.7					11.8	Ν	27.6	08/06	1018.4
DRFA2	60.5N	152.1W	1461	3.0					9.7	Ν	25.9	16/04	1000.8
DRYF1	24.6N	082.9W	495	26.1	27.5				15.2	NE	40.6	15/09	1013.6
DSLN7	35.2N	075.3W	735	20.5		1.2	2.8	18/17	15.3	N	43.4	18/09	1019.0
DUCN7	36.2N	075.8W	723	17.5					11.7	N	36.9	18/10	1021.5
FBIS1	32.7N	079.9W	741	20.2					10.2	NE	31.6	17/07	1023.8
FFIA2	57.3N	133.6W	728	7.3				10/01	14.1	SE	35.5	16/11	1009.9
FPSN7	33.5N	077.6W	741	21.6	27.6	1.4	7.8	18/01	15.6	NE	47.3	17/23	1018.9
FWYF1	25.6N	080.1W	741 676	26.5	27.6				16.1	E	56.9	15/22	1014.3
GDIL1 GLLN6	29.3N 43.9N	089.9W 076.4W	676 733	22.7 11.0	24.2				10.1	NE S	22.0 42.7	23/14 22/14	1017.6
IOSN3	43.9N 43.0N	076.4W 070.6W	733 743	11.0					16.0 15.5	S NW	42.7 39.3	22/14 14/18	1018.2 1017.4
KTNF1	29.8N	070.6W	743	21.3					7.4	NE	20.6	07/16	1017.4
LKWF1	29.8N 26.6N	085.0W	742	21.3	27.3				12.4	E	43.8	16/03	1017.2
LONF1	24.8N	080.9W	735	26.1	26.8				12.4	E	49.7	15/20	1013.4
LPOI1	48.1N	116.5W	699	10.3	13.2				7.2	S	31.7	31/20	1014.2
MDRM1	44.0N	068.1W	741	10.0					18.3	NW	43.2	14/21	1017.1
MISM1	43.8N	068.8W	744	10.0					17.7	S	48.4	14/18	1017.1
MLRF1	25.0N	080.4W	739	26.5	27.9				15.2	E	50.9	15/17	1017.1
MRKA2	61.1N	146.7W	1468	4.3					8.3	NE	26.2	21/22	1002.2
NWPO3	44.6N	124.1W	735	10.5					8.5	S	38.4	28/04	1020.2
PILM4	48.2N	088.4W	741						16.3	NW	44.9	22/19	
POTA2	61.1N	146.7W	1457	4.3					15.0	Ν	31.8	21/22	1001.0
PTAC1	39.0N	123.7W	740	11.9					8.6	Ν	22.2	27/12	1017.4



Buoy Climatological Data Summary

Continued from Page 106

BUOY	LAT	LONG	OBS	MEAN AIR TP (C)	MEAN SEA TP (C)	MEAN SIG WAVE HT (M)	MAX SIG WAVE HT (M)	MAX SIG WAVE HT (DA/HR)	SCALAR MEAN WIND SPEED (KNOTS)	PREV WIND (DIR)	MAX WIND (KTS)	MAX WIND (DA/HR)	MEAN PRESS (MB)
PTAT2	27.8N	097.1W	718	23.2	25.2				10.3	Е	22.8	18/04	1017.0
PTGC1	34.6N	120.6W	710	13.9	20.2				14.3	N	28.7	29/12	1016.1
ROAM4	47.9N	089.3W	291	5.3					17.2	W	41.1	23/02	1013.7
SANF1	24.4N	081.9W	743	26.4	28.3				14.2	Е	44.1	15/06	1013.2
SAUF1	29.8N	081.3W	743	23.7	24.8				12.6	NE	48.9	16/23	1017.2
SBIO1	41.6N	082.8W	744	12.1					12.5	SW	43.8	13/20	1018.6
SGNW3	43.8N	087.7W	741	9.9	9.0				11.7	S	28.7	08/00	1017.9
SISW1	48.3N	122.8W	656	10.1					7.7	W	37.1	28/13	1020.1
SMKF1	24.6N	081.1W	742	26.3	27.8				15.9	Е	55.2	15/15	1015.1
SPGF1	26.7N	079.0W	498	25.4					13.6	NE	35.6	16/11	1014.8
SRST2	29.7N	094.0W	735	21.0					8.2	Ν	23.0	08/16	1017.9
STDM4	47.2N	087.2W	744	7.4					18.4	W	49.3	22/22	1015.4
SUPN6	44.5N	075.8W	744	9.5	14.5				10.7	S	28.2	09/07	1017.6
THIN6	44.3N	076.0W	731	9.4									
TPLM2	38.9N	076.4W	744	14.9	17.2				10.7	S	28.1	18/17	1020.7
TTIW1	48.4N	124.7W	738	9.7									
Novem	199 nber 199	9											
41001	34.7N	072.6W	719	19.8	24.0	2.2	6.4	03/07	14.6	NW	34.0	30/23	1019.2
41002	32.3N	075.2W	716	20.8	23.9	2.0	4.0	30/20	12.3	Е	30.7	03/00	1019.4
41004	32.5N	079.1W	341	19.8	23.0	1.7	3.3	30/12	13.4	NE	29.0	30/09	1020.0
41008	31.4N	080.9W	719	18.8	20.2	1.2	3.0	30/11	11.3	Ν	28.8	30/11	1020.5
41009	28.5N	080.2W	1410	22.9	25.6	1.9	3.5	30/20	14.3	NE	30.1	03/06	1018.2
41010	28.8N	078.8W	400	23.0	24.9	2.5	3.6	30/16	14.0	Е	27.8	30/11	1019.1
42001	25.9N	089.6W	712	23.7	26.5	1.3	3.8	03/11	13.2	NE	24.7	02/22	1019.1
42002	25.9N	093.6W	709	23.6	25.8	1.1	3.0	25/23	11.7	NE	29.7	25/19	1020.3
42003	25.9N	085.9W	713	23.2	25.9	1.3	3.2	03/16	14.4	NE	25.5	03/03	1018.0
42007	30.1N	088.8W	694	18.6	21.0	0.6	1.6	01/02	10.1	NE	26.2	02/20	1021.5
42019	27.9N	095.4W	712	22.0	24.7	1.0	3.2	25/11	10.9	SE	27.6	25/06	1020.1
42020	26.9N	096.7W	712	22.9		1.2	3.7	25/10	11.4	SE	29.0	25/05	1019.8
42035	29.2N	094.4W	715	19.4	21.0	0.7	1.9	30/13	9.3	SE	27.8	02/13	1021.7
42036	28.5N	084.5W	701	21.0	23.6				12.9	NE	26.6	03/09	1019.1
42039	28.8N	086.0W	717	21.3	24.2	1.0	3.6	03/07	12.2	NE	27.0	03/03	1020.5
42040	29.2N	088.2W	717	21.0	24.5	1.0	3.2	30/08	11.8	Ν	28.0	03/05	1020.5
42053	29.6N	088.5W	462	20.6	24.1	0.9	2.1	03/03	12.5	Е	28.6	03/06	1021.1
44004	38.5N	070.7W	717	15.4	18.5	2.2	7.2	03/11	14.5	NW	33.2	03/09	1019.5
44005	42.9N	068.9W	718	8.2	9.6	1.9	5.0	04/02	16.2	S	31.7	17/16	1016.4
44007	43.5N	070.1W	716	7.1	8.5	1.1	3.9	03/10	13.4	S	28.8	03/09	1015.6
44008	40.5N	069.4W	713	11.5	13.6	2.1	6.9	03/18	14.3	NW	35.6	30/23	1018.1
44009	38.5N	074.7W	710	12.7	14.8	1.4	4.1	02/23	14.1	NW	33.2	02/22	1019.9
44011	41.1N	066.6W	717	11.3	12.2	2.4	6.2	03/20	14.8	W	33.2	17/20	1017.6
44013	42.4N	070.7W	716	8.2	9.4	0.9	3.0	11/09	13.8	S	29.3	16/21	1016.9
44014 44025	36.6N 40.3N	074.8W 073.2W	690 711	16.1 11.2	18.3 13.6	1.6 1.5	4.9 4.4	02/21 03/04	12.9 14.6	NW NW	34.6 31.1	02/21 03/00	1019.5 1018.3
		073.2W		4.3	5.3	1.5	5.1	03/04	14.0	NW	35.0	01/20	1018.3
45001 45002	48.1N 45.3N	087.8W	126 424	4.5	5.5	1.0	2.7	13/21	16.5	S	28.2	13/17	1016.7
45002	45.4N	082.8W	708	5.4	7.4	1.2	3.6	14/14	16.4	S	35.0	14/13	1015.9
45005	43.41N 47.6N	082.8W	201	4.7	5.2	1.2	5.8	02/02	17.8	NW	38.3	01/23	1013.9
45004	47.6N 41.7N	080.3 W 082.4W	712	4.7	9.1	0.6	2.2	11/09	17.8	SW	29.7	01/23	1014.2
45005	47.3N	082.4W	215	5.1	4.7	0.8	3.5	01/23	13.1	SW	34.8	01/18	1018.4
45006 45007	47.3N 42.7N	089.9W 087.0W	713	5.1 8.4	4.7 10.4	1.0	3.5	24/05	13.1	SW NW	34.8 29.0	24/04	1014.7
45007	44.3N	087.0W	117	8.0	10.4	1.0	4.2	03/16	20.7	NW	34.6	03/17	1018.9
46001	56.3N	148.2W	706	4.2	5.8	3.5	7.5	12/19	15.8	W	30.7	12/15	993.0
46005	46.1N	131.0W	660	11.2	12.7	3.9	7.8	27/23	16.3	s	35.0	08/20	1009.1
46005	40.8N	137.5W	655	12.2	13.3	3.8	9.1	18/12	16.3	W	31.5	17/20	1012.3
46012	40.3N 37.4N	122.7W	677	12.2	13.1	2.3	4.9	19/20	10.0		51.5	1.7.20	1012.3
46013	38.2N	123.3W	679	12.5	12.5	2.7	6.0	19/19	11.3	NW	33.4	07/21	1019.6
46014	39.2N	124.0W	687	12.3	12.6	2.6	5.9	19/17	11.2	SE	33.0	19/15	1018.7
46022	40.7N	124.5W	676	12.2	11.9	3.0	7.0	19/15	13.1	S	35.2	19/15	1018.2
46023	34.7N	121.0W	659	13.6	14.0	2.2	4.5	23/05	11.4	NW	31.1	21/20	1020.0
46025	33.8N	119.1W	681	15.5	16.9	1.2	2.9	21/23	6.7	W	25.6	21/23	1018.2
	37.8N	122.8W	675	12.6	13.1	2.2	5.0	19/20	10.7	NW	30.7	07/22	1019.6
46026	57.014												
46026 46027	41.8N	124.4W	661	11.7	11.3	2.9	6.7	19/17	12.2	SE	36.9	08/08	1017.0



್ರಿ Buoy Climatological Data Summary

Continued from Page 107

BUOY	LAT	LONG	OBS	MEAN AIR TP (C)	MEAN SEA TP (C)	MEAN SIG WAVE HT (M)	MAX SIG WAVE HT (M)	MAX SIG WAVE HT (DA/HR)	SCALAR MEAN WIND SPEED (KNOTS)	PREV WIND (DIR)	MAX WIND (KTS)	MAX WIND (DA/HR)	MEAN PRESS (MB)
46030	40.4N	124.5W	675	12.1	12.0	2.9	6.0	19/15	15.2	SE	39.2	08/03	1018.6
46035	56.9N	177.8W	484	1.7	3.7	3.9	11.3	18/06	19.5	NW	45.3	28/10	1003.2
46041	47.3N	124.8W	598	10.3	11.0	3.3	7.6	09/16	13.7	SE	35.0	09/08	1012.5
46042	36.7N	122.4W	684	13.0	12.8	2.3	4.8	19/21	10.2	NW	32.1	07/22	1019.8
46047	32.4N	119.5W	631	15.3	16.1	2.3	5.9	22/05	10.1	NW	30.5	21/20	1018.9
46050	44.6N	124.5W	681	11.1	11.1	3.5	7.2	09/23	15.7	S	35.8	09/16	1015.2
46053	34.2N	119.8W	591	14.5	15.2	1.5	3.2	21/02	7.1	W	25.6	21/07	1019.1
46054	34.3N	120.4W	697	14.0	14.4	2.3	5.1	20/07	11.5	NW	29.5	22/01	1018.5
46059 46060	38.0N 60.6N	130.0W 146.8W	688 1333	14.9 3.5	15.8 7.0	3.2 1.0	7.2	19/01 13/08	15.3 13.6	SW E	34.6 35.0	30/12 13/04	1016.0 996.5
46060	60.2N	146.8W	1355	3.3	7.0	2.2	2.8 5.9	13/08	18.2	E	33.0	04/18	996.3 995.3
46062	35.1N	140.0W	680	13.6	14.0	2.2	4.6	23/05	10.1	NW	27.6	08/01	1019.0
46063	34.2N	121.0 W	700	14.0	14.5	2.5	4.9	20/03	11.6	NW	29.0	21/20	1019.6
51001	23.4N	162.3W	585	24.6	25.7	2.5	4.9	04/11	13.5	Е	24.0	29/02	1018.7
51002	17.2N	157.8W	696	24.9	25.9	2.6	4.3	30/08	17.4	NE	26.3	27/21	1015.9
51003	19.2N	160.7W	709	25.3	26.2	2.5	4.3	29/14	13.9	NE	22.4	05/04	1015.3
51004	17.4N	152.5W	651	24.2	25.0	2.6	3.6	11/17	15.5	NE	23.3	30/04	1015.4
51028	00.0N	153.8W	683	24.4	24.5	1.8	2.4	30/18	14.1	Е	21.6	04/09	1010.1
ABAN6	44.3N	075.9W	718	6.5	9.5				5.3	S	20.1	24/12	1016.8
ALSN6	40.4N	073.8W	717	10.5	12.6	1.0	3.2	03/03	17.0	NW	40.0	16/22	1019.5
AUGA2	59.4N	153.4W	1408	-1.3					19.6	NE	55.4	04/19	996.6
BLIA2	60.8N	146.9W	1393	2.5					16.3	Ν	36.9	17/11	997.6
BURL1	28.9N	089.4W	718	19.8					11.2	NE	31.2	02/23	1021.1
BUZM3	41.4N	071.0W	713	9.9		1.2	4.1	03/08	18.0	NW	39.3	03/23	1018.1
CARO3	43.3N	124.4W	711	11.3					12.9	S	35.8	06/22	1016.5
CDRF1	29.1N	083.0W	716	18.2					7.2	NE	18.8	13/02	1019.9
CHLV2	36.9N	075.7W	707	14.1	15.8	1.1	3.1	12/03	15.6	N	44.8	02/21	1020.7
CLKN7	34.6N	076.5W	716	16.1					10.6	N	31.7	02/15	1020.8
CSBF1	29.7N	085.4W	707	17.7					5.6	NE	24.6	02/08	1020.4
DBLN6	42.5N	079.3W	717	8.3					14.8	SW	40.4	03/20	1018.7
DESW1 DISW3	47.7N 47.1N	124.5W 090.7W	688	9.5					16.2 13.3	SE SW	45.2	09/17 01/20	1013.0 1017.3
DISW5 DPIA1	30.2N	090.7W 088.1W	716 685	4.2 17.5					10.0	N	37.8 30.7	30/06	1017.3
DRFA2	60.5N	152.1W	1403	-2.2					9.5	N	25.9	20/01	998.1
DRYF1	24.6N	082.9W	716	23.5	25.2				14.8	NE	26.7	03/10	1016.7
DSLN7	35.2N	075.3W	715	17.7		1.4	3.1	30/20	16.5	N	45.3	02/16	1019.9
DUCN7	36.2N	075.8W	170	14.2		0.8	1.3	07/15	10.7	SW	27.8	07/13	1025.0
FBIS1	32.7N	079.9W	716	16.4					8.0	NE	23.3	02/11	1023.9
FFIA2	57.3N	133.6W	384	5.5					14.2	SE	41.6	01/11	1003.3
FPSN7	33.5N	077.6W	719	19.2		1.4	4.7	02/16	15.6	Ν	49.2	02/15	1020.3
FWYF1	25.6N	080.1W	715	24.0	25.6				17.3	NE	31.9	30/22	1016.6
GDIL1	29.3N	089.9W	536	18.6	20.0				8.5	NE	25.2	02/17	1021.4
GLLN6	43.9N	076.4W	714	7.5					18.6	W	47.2	04/02	1017.3
IOSN3	43.0N	070.6W	717	7.8					16.4	S	38.0	03/08	1015.9
KTNF1	29.8N	083.6W	718	16.8					6.3	NE	22.9	02/00	1020.0
LKWF1	26.6N	080.0W	717	23.2	24.7				13.5	NE	26.8	30/23	1017.3
LONF1	24.8N	080.9W	714	23.1	23.5 9.1				13.3	NE	25.4	03/11	1016.6
LPOI1 MDRM1	48.1N 44.0N	116.5W 068.1W	639 716	6.6 7.6	9.1				7.6 19.8	NE NW	30.7 43.3	12/20 03/17	1018.9 1015.5
MDRM1 MISM1	44.0N 43.8N	068.1 W 068.8W	716 716	7.6 7.3					19.8	W	43.3	03/17	1015.5
MLRF1	45.8N 25.0N	080.4W	716	24.0	25.5				16.9	W NE	42.3 30.4	13/02	1015.4
MRKA2	61.1N	146.7W	1399	0.3	23.3				10.9	NE	24.4	16/02	998.8
NWPO3	44.6N	140.7 W	696	10.6					11.4	S	39.5	24/22	1016.0
PILA2	59.7N	149.5W	637	1.7					17.6	N	34.9	19/15	995.8
PILM4	48.2N	088.4W	716						16.6	NW	44.3	01/20	
POTA2	61.1N	146.7W	1370	0.4					22.4	NE	38.2	17/04	997.1
PTAC1	39.0N	123.7W	708	12.1					10.8	SE	33.6	07/22	1019.0
PTAT2	27.8N	097.1W	657	20.7	22.1				9.8	SE	29.4	25/07	1020.4
PTGC1	34.6N	120.6W	703	13.4					11.5	Ν	36.3	22/02	1019.4
ROAM4	47.9N	089.3W	717	3.2					16.7	NW	43.7	01/23	1015.8
SANF1	24.4N	081.9W	717	23.2					15.4	NE	27.5	03/11	1015.9
SAUF1	29.8N	081.3W	715	19.7	20.6				10.8	Ν	29.5	30/11	1019.7
SBIO1	41.6N	082.8W	715	7.9					13.8	S	32.6	02/23	1019.0
SGNW3	43.8N	087.7W	717	6.7	7.8				11.0	S	38.6	10/23	1018.5
SISW1	48.3N	122.8W	534	8.5					12.6	SE	41.4	04/05	1013.9
SMKF1	24.6N	081.1W	715	23.4	25.7				16.7	NE	29.5	09/13	1017.5
SPGF1	26.7N	079.0W	716	23.1					13.0	NE	25.7	30/21	1017.5



Buoy Climatological Data Summary

Continued from Page 108

BUOY	LAT	LONG	OBS	MEAN AIR TP (C)	MEAN SEA TP (C)	MEAN SIG WAVE HT (M)	MAX SIG WAVE HT (M)	MAX SIG WAVE HT (DA/HR)	SCALAR MEAN WIND SPEED (KNOTS)	PREV WIND (DIR)	MAX WIND (KTS)	MAX WIND (DA/HR)	MEAN PRESS (MB)
SRST2	29.7N	094.0W	693	17.6					8.2	SE	23.5	02/18	1021.6
STDM4	47.2N	087.2W	718	4.3					19.1	S	46.5	02/02	1015.5
SUPN6	44.5N	075.8W	713	6.5	9.6				13.0	SW	39.2	03/23	1016.4
THIN6	44.3N	076.0W	681	6.7									
Decem	1999	•											
41001	34.7N	072.6W	380	17.9	22.3	2.6	7.5	01/11	15.1	NW	32.6	01/09	1020.5
41002	32.3N	075.2W	740	18.1	21.9	2.2	6.5	02/02	13.1	Ν	28.6	01/01	1020.0
41004	32.5N	079.1W	743	15.6	21.9	1.5	4.0	19/11	14.3	Ν	31.5	27/01	1020.5
41008	31.4N	080.9W	738	14.3	16.5	1.0	2.4	25/14	11.9	Ν	26.4	29/04	1021.4
41009	28.5N	080.2W	1480	19.9	23.8	1.4	3.4	02/16	13.2	NW	27.4	25/21	1020.3
41010	28.9N	078.5W	1481	21.1	24.1	1.8	4.5	02/19	13.2	Ν	28.2	29/04	1021.9
42001	25.9N	089.6W	736	22.0	25.2	1.4	3.4	13/21	13.8	SE	26.6	04/03	1019.5
42002	25.9N	093.6W	727	21.2	23.9	1.6	3.5	04/15	15.5	SE	30.1	13/05	1020.0
42003	25.9N	085.9W	733	22.1	26.3	1.4	2.7	28/14	13.9	E	28.2	28/10	1019.3
42007	30.1N	088.8W	740	14.1	16.9	0.7	2.3	21/13	12.4	S SE	31.3	21/03	1021.2
42019 42020	27.9N 26.9N	095.4W 096.7W	315 737	19.9 19.5	23.1	1.9 1.6	4.3 4.6	04/11 04/06	16.8 14.6	SE	29.3 28.0	03/06 05/05	1017.5 1019.3
42020	20.9N 29.2N	096.7W	726	19.5	16.7	1.0	2.9	04/08	14.6	SE	28.0	15/06	1019.3
42035	29.2N 28.5N	094.4W 084.5W	720	14.9	21.3	1.0	2.9	03/05	12.9	E	27.0	28/09	1020.8
42030	28.8N	086.0W	738	18.5	22.3	1.3	2.9	14/02	13.6	SE	26.2	18/23	1020.2
42040	29.2N	088.2W	739	17.6	22.5	1.3	4.5	21/08	14.2	N	32.4	21/07	1020.3
42041	27.2N	090.4W	456	19.5	24.4	1.4	3.6	21/08	13.2	N	30.1	18/18	1019.2
44004	38.5N	070.7W	738	12.4	17.8	2.6	7.3	01/05	16.6	NW	40.4	01/01	1017.7
44005	42.9N	068.9W	734	4.0	8.1	2.0	7.4	02/02	16.8	W	37.3	12/02	1015.0
44007	43.5N	070.1W	730	2.0	6.3	1.0	3.5	02/02	13.1	W	31.3	30/07	1015.2
44008	40.5N	069.4W	741	7.3	11.0	2.3	8.3	01/18	16.2	NW	37.1	01/09	1016.2
44009	38.5N	074.7W	737	7.7	11.2	1.4	4.0	01/07	14.7	NW	32.8	11/04	1019.1
44011	41.1N	066.6W	736	7.2	9.5	2.8	10.2	01/18	16.7	NW	46.4	01/14	1014.9
44013	42.4N	070.7W	741	3.3	7.3	1.1	4.5	01/18	14.7	W	36.7	11/18	1016.1
44014	36.6N	074.8W	690	11.0	16.9	1.6	4.8	01/10	14.1	NW	32.4	01/06	1018.9
44025	40.3N	073.2W	738	6.5	10.8				15.9	W	36.3	14/19	1017.3
45007	42.7N	087.0W	167	6.3	8.8	1.4	3.1	05/19	16.6	S	26.6	05/14	1017.7
46001	56.3N	148.2W	742	2.1	4.8	4.1	10.0	27/02	18.9	W	35.8	25/04	999.4
46005	46.1N	131.0W	481	9.5	10.9	4.0	8.3	09/17	17.1	W	37.1	17/19	1021.0
46006	40.8N	137.5W	361	11.6	12.1	4.4	7.5	04/16	18.8	SW	30.9	08/17	1024.2
46012	37.4N	122.7W	739	11.4	11.5	2.4	4.7	10/23				10/22	1023.5
46013	38.2N	123.3W	736	11.0	11.2	2.8	6.1	10/07	12.1	NW	29.1	10/23	1024.4
46014	39.2N	124.0W	740	10.5	11.5	2.9	6.1	10/07	9.8 9.7	N	28.6	09/04 09/03	1024.6 1025.7
46022 46023	40.7N	124.5W 121.0W	740	10.0	11.0	3.1	6.7	10/05 10/17		N NW	36.1	09/03	1023.7
46023	34.7N 33.8N	121.0W 119.1W	743 743	12.8 14.7	13.1 14.6	2.5 1.2	5.5 2.6	10/17	12.3 6.5	NW	30.7 26.0	08/02	1022.4
46025	37.8N	119.1 W 122.8W	738	14.7	14.0	2.3	5.0	10/21	10.0	NW	25.3	10/23	1019.8
46027	41.8N	122.6 W	714	9.8	10.8	2.9	5.8	10/08	10.0	SE	34.8	09/04	1024.1
46029	46.1N	124.4W	709	9.4	10.3	3.3	6.7	09/04	14.6	S	37.3	09/04	1022.1
46030	40.4N	124.5W	739	10.0	10.6	2.9	6.2	10/07	11.5	Ν	38.5	09/02	1025.9
46035	56.9N	177.8W	590	-3.6	2.3	2.6	6.3	30/13	17.5	Ν	39.8	08/18	1011.9
46041	47.3N	124.8W	645	8.6	10.3	3.0	6.3	09/04	12.9	SE	32.4	09/03	1021.4
46042	36.7N	122.4W	734	11.5	11.4	2.5	5.3	11/04	10.6	NW	25.1	11/01	1023.7
46047	32.4N	119.5W	723	14.1	14.4	2.5	5.4	11/00	11.0	NW	29.5	07/23	1020.3
46050	44.6N	124.5W	742	9.7	10.5	3.4	7.0	10/01	13.8	SW	41.2	09/03	1024.0
46053	34.2N	119.8W	744	13.7	13.7	1.6	2.9	06/17	7.1	W	29.9	08/01	1020.8
46054	34.3N	120.4W	735	13.3	12.5	2.5	5.3	10/22	12.4	NW	34.4	02/01	1020.6
46059	38.0N	130.0W	743	12.7	14.4	3.0	6.4	05/14	12.0	Ν	29.1	09/00	1027.0
46060	60.6N	146.8W	1423	1.5	5.9	1.1	4.0	22/10	13.5	SE	41.0	22/05	999.4
46061	60.2N	146.8W	1483	1.5	5.7	2.3	7.7	19/14	17.0	Е	43.7	19/11	998.7
46062	35.1N	121.0W	734	12.8	12.6	2.5	5.5	10/22	10.8	Ν	26.4	19/17	1021.6
46063	34.2N	120.7W	743	13.1	12.8	2.4	4.6	11/00	12.6	NW	28.6	02/23	1020.8
51001	23.4N	162.3W	248	23.4	24.5	3.2	6.8	25/02	14.9	Е	25.4	12/14	1016.3
51002	17.2N	157.8W	742	24.2	25.1	2.8	5.4	05/12	14.5	NE	25.4	06/20	1015.0
51003	19.2N	160.7W	516	24.6	25.5	2.6	4.8	04/22	13.8	Е	26.3	11/13	1015.8
51004	17.4N	152.5W	734	24.0									



Meteorological Services–Observations

U.S. Port Meteorological Officers

Headquarters

Vincent Zegowitz Voluntary Observing Ships Program Leader National Weather Service, NOAA 1325 East-West Hwy., Room 14112 Silver Spring, MD 20910 Tel: 301-713-1677 Ext. 129 Fax: 301-713-1598 E-mail: vincent.zegowitz@noaa.gov

Martin S. Baron VOS Assistant Program Leader National Weather Service, NOAA 1325 East-West Hwy., Room 14108 Silver Spring, MD 20910 Tel: 301-713-1677 Ext. 134 Fax: 301-713-1598 E-mail: martin.baron@noaa.gov

Tim Rulon Communications Program Manager National Weather Service, NOAA 1325 East-West Hwy., Room 14114 Silver Spring, MD 20910 Tel: 301-713-1677 Ext. 128 Fax: 301-713-1598 E-mail: timothy.rulon@noaa.gov marine.weather@noaa.gov

Mary Ann Burke, Editor Mariners Weather Log 6959 Exeter Court, #101 Frederick, MD 21703 Tel and Fax: 301-663-7835 E-mail: wvrs@earthlink.net

Atlantic Ports

Robert Drummond, PMO National Weather Service, NOAA 2550 Eisenhower Blvd, No. 312 P.O. Box 165504 Port Everglades, FL 33316 Tel: 954-463-4271 Fax: 954-462-8963 E-mail: robert.drummond@noaa.gov

Lawrence Cain, PMO National Weather Service, NOAA 13701 Fang Rd. Jacksonville, FL 32218 Tel: 904-741-5186 E-mail: larry.cain@noaa.gov Peter Gibino, PMO, Norfolk NWS-NOAA 200 World Trade Center Norfolk, VA 23510 Tel: 757-441-3415 Fax: 757-441-6051 E-mail: peter.gibino@noaa.gov

James Saunders, PMO National Weather Service, NOAA Maritime Center I, Suite 287 2200 Broening Hwy. Baltimore, MD 21224-6623 Tel: 410-633-4709 Fax: 410-633-4713 E-mail: james.saunders@noaa.gov

PMO, New Jersey National Weather Service, NOAA 110 Lower Main Street, Suite 201 South Amboy, NJ 08879-1367 Tel: 732-316-5409 Fax: 732-316-6543

Tim Kenefick, PMO, New York National Weather Service, NOAA 110 Lower Main Street, Suite 201 South Amboy, NJ 08879-1367 Tel: 732-316-5409 Fax: 732-316-7643 E-mail: timothy.kenefick@noaa.gov

Great Lakes Ports

Amy Seeley, PMO National Weather Service, NOAA 333 West University Dr. Romeoville, IL 60441 Tel: 815-834-0600 Ext. 269 Fax: 815-834-0645 E-mail: tim.seeley@noaa.gov

George Smith, PMO National Weather Service, NOAA Hopkins International Airport Federal Facilities Bldg. Cleveland, OH 44135 Tel: 216-265-2374 Fax: 216-265-2371 E-mail: George.E.Smith@noaa.gov

Gulf of Mexico Ports

John Warrelmann, PMO National Weather Service, NOAA Int'l Airport, Moisant Field Box 20026 New Orleans, LA 70141 Tel: 504-589-4839 E-mail: john.warrelmann@noaa.gov James Nelson, PMO National Weather Service, NOAA Houston Area Weather Office 1620 Gill Road Dickinson, TX 77539 Tel: 281-534-2640 x.277 Fax: 281-337-3798 E-mail: jim.nelson@noaa.gov

Pacific Ports

Derek Lee Loy Ocean Services Program Coordinator NWS Pacific Region HQ Grosvenor Center, Mauka Tower 737 Bishop Street, Suite 2200 Honolulu, HI 96813-3213 Tel: 808-532-6439 Fax: 808-532-5569 E-mail: derek.leeloy@noaa.gov

Robert Webster, PMO National Weather Service, NOAA 501 West Ocean Blvd., Room 4480 Long Beach, CA 90802-4213 Tel: 562-980-4090 Fax: 562-980-4089 Telex: 7402731/BOBW UC E-mail: bob.webster@noaa.gov

Robert Novak, PMO National Weather Service, NOAA 1301 Clay St., Suite 1190N Oakland, CA 94612-5217 Tel: 510-637-2960 Fax: 510-637-2961 Telex: 7402795/WPMO UC E-mail: w-wr-oak@noaa.gov

Patrick Brandow, PMO National Weather Service, NOAA 7600 Sand Point Way, N.E. Seattle, WA 98115-0070 Tel: 206-526-6100 Fax: 206-526-4571 or 6094 Telex: 7608403/SEA UC E-mail: pat.brandow@noaa.gov

Gary Ennen National Weather Service, NOAA 600 Sandy Hook St., Suite 1 Kodiak, AK 99615 Tel: 907-487-2102 Fax: 907-487-9730 E-mail: w-ar-adq@noaa.gov

Lynn Chrystal, OIC National Weather Service, NOAA



Meteorological Services

Continued from Page 110

Box 427 Valdez, AK 99686 Tel: 907-835-4505 Fax: 907-835-4598 E-mail: w-ar-adz@noaa.gov

Greg Matzen, Marine Program Mgr. W/AR1x2 Alaska Region National Weather Service 222 West 7th Avenue #23 Anchorage, AK 99513-7575 Tel: 907-271-3507 E-mail: greg.matzen@noaa.gov

SEAS Field Representatives

Mr. Robert Decker Seas Logistics 7600 Sand Point Way N.E. Seattle, WA 98115 Tel: 206-526-4280 Fax: 206-525-4281 E-mail: bob.decker@noaa.gov

Mr. Gregg Thomas NOAA-AOML GOOS Center 4301 Rickenbacker Causeway Miami, FL 33149 Tel: 305-361-4348 Fax: 305-361-4366 E-mail: thomas@aoml.noaa.gov

Mr. Robert Benway National Marine Fisheries Service 28 Tarzwell Dr. Narragansett, RI 02882 Tel: 401-782-3295 Fax: 401-782-3201 E-mail: rbenway@whsun1.wh.whoi.edu

Mr. Jim Farrington SEAS Logistics/ A.M.C. 439 WestWork St. Norfolk, VA 23510 Tel: 757-441-3062 Fax: 757-441-6495 E-mail: farrington@aoml.noaa.gov

Mr. Craig Engler Atlantic Oceanographic & Met. Lab. 4301 Rickenbacker Causeway Miami, FL 33149 Tel: 305-361-4439 Fax: 305-361-4366 Telex: 744 7600 MCI E-mail: engler@aoml.noaa.gov

NIMA Fleet Liaisons

Joe Schruender, East Coast Fleet Liaison Chris Janus, West Coast Fleet Liaison ATTN: GIMM (MS D-44) 4600 Sangamore Road Bethesda, MD 20816-5003 Tel: 301-227-3120 Fax: 301-227-4211 E-mail: schruender@nima.mil, janus@nima.mil

U.S. Coast Guard AMVER Center

Richard T. Kenney AMVER Maritime Relations Officer United States Coast Guard Battery Park Building New York, NY 10004 Tel: 212-668-7764 Fax: 212-668-7684 Telex: 127594 AMVERNYK E-mail: rkenney@batteryny.uscg.mil

Other Port Meteorological Officers

Australia

Headquarters

Tony Baxter Bureau of Meteorology 150 Lonsdale Street, 7th Floor Melbourne, VIC 3000 Tel: +613 96694651 Fax: +613 96694168

Melbourne

Michael T. Hills, PMA Victoria Regional Office Bureau of Meteorology, 26th Floor 150 Lonsdale Street Melbourne, VIC 3000 Tel: +613 66694982 Fax: +613 96632059

Fremantle

Captain Alan H. Pickles, PMA WA Regional Office 1100 Hay Street, 5th Floor West Perth WA 6005 Tel: +619 3356670 Fax: +619 2632297

Sydney

Captain E.E. (Taffy) Rowlands, PMA NSW Regional Office Bureau of Meteorology, Level 15 300 Elizabeth Street Sydney NSW 2000 Tel:+612 92961547 Fax: +612 92961589 Telex: AA24640

Canada

Randy Sheppard, PMO Environment Canada 1496 Bedford Highway, Bedford (Halifax) Nova Scotia B4A 1E5 902-426-6703 E-mail: randy.sheppard@ec.gc.ca

Jack Cossar, PMO Environment Canada Bldg. 303, Pleasantville P.O. Box 21130, Postal Station "B" St. John's, Newfoundland A1A 5B2 Tel: 709-772-4798 E-mail: jack.cossar@ec.gc.ca

Michael Riley, PMO Environment Canada Pacific and Yukon Region Suite 700, 1200 W. 73rd Avenue Vancouver, British Columbia V6P 6H9 Tel: 604-664-9136 Fax: 604-664-9195 E-mail: Mike.Riley@ec.gc.ca

Ron Fordyce, Supt. Marine Data Unit Rick Shukster, PMO Roland Kleer, PMO Environment Canada Port Meteorological Office 100 East Port Blvd. Hamilton, Ontario L8H 7S4 Tel: 905-312-0900 Fax: 905-312-0730 E-mail: ron.fordyce@ec.gc.ca

China

YU Zhaoguo Shanghai Meteorological Bureau 166 Puxi Road Shanghai, China

Denmark

Commander Lutz O. R. Niegsch PMO, Danish Meteorological Inst. Lyngbyvej 100, DK-2100 Copenhagen, Denmark Tel: +45 39157500 Fax: +45 39157300

United Kingdom

Headquarters Capt. E. J. O'Sullivan Marine Observations Manager Met. Office - Observations Voluntary (Marine) Scott Building

Meteorological Services

Continued from Page 111

Eastern Road Bracknell, Berkshire RG12 2PW Tel: +44-1344 855654 Fax: +44-1344 855921 Telex: 849801 WEABKA G

Bristol Channel Captain Austin P. Maytham, PMO P.O. Box 278, Companies House CrownWay, Cardiff CF14 3UZ Tel: + 44 029 2202 142223 Fax: +44 029 2022 5295

East England Captain John Steel, PMO Customs Building, Albert Dock Hull HU1 2DP Tel: +44 01482 320158 Fax: +44 01482 328957

Northeast England Captain Gordon Young, PMO Able House, Billingham Reach Ind. Estate Billingham, Cleveland TS23 lPX Tel: +44 0642 560993 Fax:+44 0642 562170

Northwest England Colin B. Attfield, PMO Room 331, Royal Liver Building Liverpool L3 1JH Tel:+44 0151 236 6565 Fax: +44 0151 227 4762

Scotland and Northern Ireland Captain Peter J. Barratt, PMO Navy Buildings, Eldon Street Greenock, Strathclyde PA16 7SL Tel: +44 01475 724700 Fax: +44 01475 892879

Southeast England Captain Harry H. Gale, PMO Trident House, 21 Berth, Tilbury Dock Tilbury, Essex RM18 7HL Tel: +44 01385 859970 Fax: +44 01375 859972

Southwest England Captain James M. Roe, PMO 8 Viceroy House, Mountbatten Business Centre Millbrook Road East Southampton SO15 IHY Tel: +44 023 8022 0632 Fax: +44 023 8033 7341

France

Yann Prigent, PMO Station Mét., Noveau Semaphore Quai des Abeilles, Le Havre



Tel: +33 35422106 Fax: +33 35413119

P. Coulon Station Météorologique de Marseille-Port 12 rue Sainte Cassien 13002 Marseille Tel: +33 91914651 Ext. 336

Germany

Henning Hesse, PMO Wetterwarte, An der neuen Schleuse Bremerhaven Tel: +49 47172220 Fax: +49 47176647

Jurgen Guhne, PMO Deutscher Wetterdienst Seewetteramt Bernhard Nocht-Strasse 76 20359 Hamburg Tel: 040 3190 8826

Greece

George E. Kassimidis, PMO Port Office, Piraeus Tel: +301 921116 Fax: +3019628952

Hong Kong

C. F. Wong, PMO Hong Kong Observatory Unit 2613, 26/F, Miramar Tower 14/F Ocean Centre 1 Kimberly Road Kowloon, Hong Kong Tel: +852 2926 3100 Fax: +852 2375 7555

Israel

Hani Arbel, PMO Haifa Port Tel: 972 4 8664427

Aharon Ofir, PMO Marine Department Ashdod Port Tel: 972 8 8524956

Japan

Headquarters Marine Met. Div., Marine Dept. Japan Meteorological Agency 1-34 Otemachi, Chiyoda-ku Tokyo, 100 Japan Fax: 03-3211-6908 Port Meteorological Officer Kobe Marine Observatory 14-1, Nakayamatedori-7-chome Chuo-ku, Kobe, 650 Japan Fax: 078-361-4472

Port Meteorological Officer Nagoya Local Meteorological Obs. 2-18, Hiyori-cho, Chikusa-ku Nagoya, 464 Japan Fax: 052-762-1242

Port Meteorological Officer Yokohama Local Met. Observatory 99 Yamate-cho, Naka-ku, Yokohama, 231 Japan Fax: 045-622-3520

Kenya

Ali J. Mafimbo, PMO PO Box 98512 Mombasa, Kenya Tel: +254 1125685 Fax: +254 11433440

Malaysia

NG Kim Lai Assistant Meteorological Officer Malaysian Meteorological Service Jalan Sultan, 46667 Petaling Selangor, Malaysia

Mauritius

Mr. S Ragoonaden Meteorological Services St. Paul Road, Vacoas, Mauritius Tel: +230 6861031 Fax: +230 6861033

Netherlands

John W. Schaap, PMO KNMI/PMO-Office Wilhelminalaan 10, PO Box 201 3730 AE De Bilt, Netherlands Tel: +3130 2206391 Fax: +3130 210849 E-mail: schaap@knmi.nl

New Zealand

Julie Fletcher, MMO MetService New Zealand Ltd. P.O. Box 722 Wellington, New Zealand Tel: +644 4700789 Fax: +644 4700772



Meteorological Services

Continued from Page 112

Norway

Tor Inge Mathiesen, PMO Norwegian Meteorological Institute Allegaten 70, N-5007 Bergen, Norway Tel: +475 55236600 Fax: +475 55236703

Poland

Jozef Kowalewski,PMO Institute of Meteorology and Water Mgt. Maritime Branch ul.Waszyngtona 42, 81-342 Gdynia Poland Tel: +4858 6205221 Fax: +4858 6207101 E-mail: kowalews@stratus/imgw.gdynia.pl

Saudi Arabia

Mahmud Rajkhan, PMO National Met. Environment Centre Eddah Tel:+ 9662 6834444 Ext. 325

Singapore

Edmund Lee Mun San, PMO Meteorological Service, PO Box 8 Singapore Changi Airport Singapore 9181 Tel: +65 5457198 Fax: +65 5457192

South Africa

C. Sydney Marais, PMO c/o Weather Office Capt Town International Airport 7525 Tel: + 27219340450 Ext. 213 Fax: +27219343296

Gus McKay, PMO Meteorological Office Durban International Airpot 4029 Tel: +2731422960 Fax: +2731426830

Sweden

Morgan Zinderland SMHI S-601 76 Norrköping, Sweden

Meteorological Services - Forecasts

Headquarters

Marine Weather Services Program Manager National Weather Service 1325 East-West Highway, Room 14126 Silver Spring, MD 20910 Tel: 301-713-1677 x. 126 Fax: 301-713-1598 E-mail: laura.cook@noaa.gov

Richard May Assistant Marine Weather Services Program Manager National Weather Service 1325 East-West Highway, Room 14124 Silver Spring, MD 20910 Tel: 301-713-1677 x. 127 Fax: 301-713-1598 E-mail: richard.may@noaa.gov

U.S. NWS Offices

Atlantic & Eastern Pacific Offshore & High Seas

David Feit National Centers for Environmental Prediction Marine Prediction Center Washington, DC 20233 Tel: 301-763-8442 Fax: 301-763-8085

Tropics

Chris Burr National Centers for Environmental Prediction Tropical Prediction Center 11691 Southwest 17th Street Miami, FL 33165 Tel: 305-229-4433 Fax: 305-553-1264 E-mail: burr@nhc.noaa.gov

Central Pacific High Seas

Tim Craig National Weather Service Forecast Office 2525 Correa Road, Suite 250 Honolulu, HI 96822-2219 Tel: 808-973-5280 Fax: 808-973-5281 E-mail: timothy.craig@noaa.gov

Alaska High Seas

Dave Percy National Weather Service 6930 Sand Lake Road Anchorage, AK 99502-1845 Tel: 907-266-5106 Fax: 907-266-5188

Coastal Atlantic

John W. Cannon National Weather Service Forecast Office P.O. Box 1208 Gray, ME 04039 Tel: 207-688-3216 E-mail: john.w.cannon@noaa.gov

Mike Fitzsimmons National Weather Service Office 810 Maine Street Caribou, ME 04736 Tel: 207-498-2869 Fax: 207-498-6378 E-mail: mikefitzsimmons@noaa.gov

Tom Fair/Frank Nocera National Weather Service Forecast Office 445 Myles Standish Blvd. Taunton, MA 02780 Tel: 508-823-1900 E-mail: thomas.fair@noaa.gov; frank.nocera@noaa.gov

Ingrid Amberger National Weather Service Forecast Office 175 Brookhaven Avenue Building NWS #1 Upton, NY 11973 Tel: 516-924-0499 (0227) E-mail: ingrid.amberger@noaa.gov

Meteorological Services Continued from Page 113

James A. Eberwine National Weather Service Forecast Office Philadelphia 732 Woodlane Road Mount Holly, NJ 08060 Tel: 609-261-6600 ext. 238 E-mail: james.eberwine@noaa.gov

Dewey Walston National Weather Service Forecast Office 44087 Weather Service Road Sterling, VA 20166 Tel: 703-260-0107 E-mail: dewey.walston@noaa.gov

Brian Cullen National Weather Service Office 10009 General Mahone Hwy. Wakefield, VA 23888-2742 Tel: 804-899-4200 ext. 231 E-mail: brian.cullen@noaa.gov

Robert Frederick National Weather Service Office 53 Roberts Road Newport, NC 28570 Tel: 919-223-5737 E-mail: robert.frederick@noaa.gov

Doug Hoehler National Weather Service Forecast Office 2015 Gardner Road Wilmington, NC 28405 Tel: 910-762-4289 E-mail: douglas.hoehler@noaa.gov

John F. Townsend National Weather Service Office 5777 South Aviation Avenue Charleston, SC 29406-6162 Tel: 803-744-0303 ext. 6 (forecaster) 803-744-0303 ext. 2 (marine weather recording)

Kevin Woodworth National Weather Service Office 5777 S. Aviation Avenue Charleston, SC 29406 Tel: 843-744-0211 Fax: 843-747-5405 E-mail: kevin.woodworth@noaa.gov

Andrew Shashy National Weather Service Forecast Office 13701 Fang Road Jacksonville, FL 32218 Tel: 904-741-5186

Randy Lascody National Weather Service Office 421 Croton Road



Melbourne, FL 32935 Tel: 407-254-6083

Michael O'Brien National Weather Service Forecast Office 11691 Southwest 17 Street Miami, FL 33165-2149 Tel: 305-229-4525

Great Lakes

Daron Boyce, Senior Marine Forecaster National Weather Service Forecast Office Hopkins International Airport Cleveland, OH 44135 Tel: 216-265-2370 Fax: 216-265-2371

Tom Paone National Weather Service Forecast Office 587 Aero Drive Buffalo, NY 14225 Tel: 716-565-0204 (M-F 7am-5pm)

Tracy Packingham National Weather Service Office 5027 Miller Trunk Hwy. Duluth, MN 55811-1442 Tel: 218-729-0651 E-mail: tracy.packingham@noaa.gov

Dave Guenther National Weather Service Office 112 Airport Drive S. Negaunee, MI 49866 Tel: 906-475-5782 ext. 676 E-mail: dave.gunther@noaa.gov

Terry Egger National Weather Service Office 2485 S. Pointe Road Green Bay, WI 54313-5522 Tel: 920-494-5845 E-mail: teriegger@noaa.gov

Robert McMahon National Weather Service Forecast Office Milwaukee N3533 Hardscrabble Road Dousman, WI 53118-9409 Tel: 414-297-3243 Fax: 414-965-4296 E-mail: robert.mcmahon@noaa.gov

Tim Seeley National Weather Service Forecast Office 333 West University Drive Romeoville, IL 60446 Tel: 815-834-0673 ext. 269 E-mail: amy.seeley@noaa.gov

Bob Dukesherer National Weather Service Office 4899 S. Complex Drive, S.E. Grand Rapids, MI 49512-4034 Tel: 616-956-7180 or 949-0643 E-mail: bob.dukesherer@noaa.gov

John Boris National Weather Service Office 8800 Passenheim Hill Road Gaylord, MI 49735-9454 Tel: 517-731-3384 E-mail: john.boris@noaa.gov

Bill Hosman National Weather Service Forecast Office 9200 White Lake Road White Lake, MI 48386-1126 Tel: 248-625-3309 Fax: 248-625-4834 E-mail: jeff.boyne@noaa.gov

Coastal Gulf of Mexico

Constantine Pashos National Weather Service Forecast Office 2090 Airport Road New Braunfels, TX 78130 Tel: 210-606-3600

Len Bucklin National Weather Service Forecast Office 62300 Airport Road Slidell, LA 70460-5243 Tel: 504-522-7330

Steve Pfaff, Marine Focal Point National Weather Service Forecast Office 300 Pinson Drive Corpus Christi, TX 78406 Tel: 512-289-0959 Fax: 512-289-7823

Rick Gravitt National Weather Service Office 500 Airport Blvd., #115 Lake Charles, LA 70607 Tel: 318-477-3422 Fax: 318-474-8705 E-mail: richard.gravitt@noaa.gov

Eric Esbensen National Weather Service Office 8400 Airport Blvd., Building 11 Mobile, AL 36608 Tel: 334-633-6443 Fax: 334-607-9773

Paul Yura National Weather Service Office 20 South Vermillion Brownsville, TX 78521

Brian Kyle National Weather Service Office Houston 1620 Gill Road Dickenson, TX 77539



Meteorological Services

Continued from Page 114

Tel: 281-337-5074 Fax: 281-337-3798

Greg Mollere, Marine Focal Point National Weather Service Forecast Office 3300 Capital Circle SW, Suite 227 Tallahassee, FL 32310 Tel: 904-942-8999 Fax: 904-942-9396

Dan Sobien National Weather Service Office Tampa Bay 2525 14th Avenue SE Ruskin, FL 33570 Tel: 813-645-2323 Fax: 813-641-2619

Scott Stripling, Marine Focal Point National Weather Service Office Carr. 190 #4000 Carolina, Puerto Rico 00979 Tel: 787-253-4586 Fax: 787-253-7802 E-mail: scott.stripling@noaa.gov

Coastal Pacific

William D. Burton National Weather Service Forecast Office Bin C15700 7600 Sand Point Way NE Seattle, WA 98115 Tel: 206-526-6095 ext. 231 Fax: 206-526-6094

Stephen R. Starmer National Weather Service Forecast Office 5241 NE 122nd Avenue Portland, OR 97230-1089 Tel: 503-326 2340 ext. 231 Fax: 503-326-2598

Rick Holtz National Weather Service Office 4003 Cirrus Drive Medford, OR 97504 Tel: 503-776-4303 Fax: 503-776-4344 E-mail: rick.holtz@noaa.gov

Jeff Osiensky National Weather Service Office 300 Startare Drive Eureka, CA 95501 Tel: 707-443-5610 Fax: 707-443-6195

Jeff Kopps National Weather Service Forecast Office 21 Grace Hopper Avenue, Stop 5 Monterey, CA 93943-5505 Tel: 408-656-1717 Fax: 408-656-1747

Chris Jacobsen National Weather Service Forecast Office 520 North Elevar Street Oxnard, CA 93030 Tel: 805-988-6615 Fax: 805-988-6613

Don Whitlow National Weather Service Office 11440 West Bernardo Ct., Suite 230 San Diego, CA 92127-1643 Tel: 619-675-8700 Fax: 619-675-8712

Andrew Brewington National Weather Service Forecast Office 6930 Sand Lake Road Anchorage, AK 95502-1845 Tel: 907-266-5105

Dave Hefner National Weather Service Forecast Office Intl. Arctic Research Ctr. Bldg./UAF P.O. Box 757345 Fairbanks, AK 99701-6266 Tel: 907-458-3700 Fax: 907-450-3737

Robert Kanan National Weather Service Forecast Office 8500 Mendenhall Loop Road Juneau, AK 99801 Tel and Fax: 907-790-6827

Tom Tarlton Guam Tel: 011-671-632-1010 E-mail: thomas.tarlton@noaa.gov&

United States Government	Credit card orders are welcome!
Order Processing Code:	Fax your orders (202) 512-2250
* 5862	Phone your orders (202) 512-1800
YES, please send subscriptions	to:
Mariners Weather Lo	og (MWL) at \$12.00 (\$15.00 foreign) per year (3 issues).
The total cost of my order is \$ Price includes regular shipping & handling and is subject to change.	For privacy protection, check the box below: Do not make my name available to other mailers
	Check method of payment:
Name or title (Please type or print) Company name Room, floor, suite	Check payable to: Superintendent of Documents
Street address	GPO Deposit Account
City State Zip code+4	VISA MasterCard Discover
Daytime phone including area code	(expiration date)
Purchase order number (optional) Mail to: Superintendent of Documents, PC	Authorizing signature 12/97 D Box 371954, Pittsburgh PA 15250-7954

Important: Please include this completed order form with your remittance. Thank you for your order!

U.S. Department of Commerce National Oceanic and Atmospheric Administration 1315 East-West Highway Distribution Unit Silver Spring, MD 20910 Attn: Mariners Weather Log

Address Correction Requested OFFICIAL BUSINESS PENALTY FOR PRIVATE USE \$300 Special Standard Rate

In this Issue:

Dynamic Fetch: Some Insight Into Rapid Increase in Sea Wave Height
The Life of a Sailor: A Collector's Vision
Great Lakes Wrecks: The Loss of the Eastland
Rendezvous with Mitch