




Mariners Weather Log

Vol. 42, No. 3

December 1998



The USS REGULUS, a U.S. Navy ship, aground in the harbor area of Hong Kong with rocks penetrating the hull as a result of Typhoon Rose (August 1971). This incident initiated the requirement for assistance in severe weather port decision-making as described in the article by Sam Brand, page 4.

Photograph courtesy of the U.S. Navy.



Mariners Weather Log

Mariners Weather Log





U.S. Department of Commerce William M. Daley, Secretary

National Oceanic and Atmospheric Administration Dr. D. James Baker, Administrator

National Weather Service John J. Kelly, Jr., Assistant Administrator for Weather Services

> National Environmental Satellite, Data, and Information Service Robert S. Winokur, Assistant Administrator

United States Navy Naval Meteorology and Oceanography Command RADM Kenneth E. Barbor USN, Commander

> Editorial Supervisor Martin S. Baron

Editor Mary Ann Burke

The Secretary of Commerce has determined that the publication of this periodical is necessary in the transaction of the public business required by law of this department. Use of funds for printing this periodical has been approved by the director of the Office of Management and Budget through December 1999.

The Mariners Weather Log (ISSN: 0025-3367) is published by the National Weather Service, Office of Meteorology, Integrated Hydrometeorological Services Core, Silver Spring, Maryland, (301) 713-1677, Ext. 134. Funding is provided by the National Weather Service, National Environmental Satellite, Data, and Information Service, and the United States Navy. Data is provided by the National Climatic Data Center.

Articles, photographs, and letters should be sent to:

Mr. Martin S. Baron, Editorial Supervisor Mariners Weather Log National Weather Service, NOAA 1325 East-West Highway, Room 14108 Silver Spring, MD 20910

Phone: (301) 713-1677 Ext. 134 Fax: (301) 713-1598 E-mail: martin.baron@noaa.gov

From the Editorial Supervisor

The Mariners Weather Log is now available on the World Wide Web. Beginning with the August 1998 issue, you can find the Log at **http://www.nws.noaa.gov/om/mwl/mwl.htm**. You will need the Adobe Acrobat Reader (available from the web site) to view the magazine.

We are privileged to have another article on the Automated Mutualassistance Vessel Rescue (AMVER) program, with several dramatic accounts of rescues at sea. In one notable incident, a fishing vessel, the SEA LION, adrift without engine power in the North Pacific during August 1998, began taking on water. In heavy seas, all ten crew members abandoned ship into a lifeboat. U.S. Coast Guard rescue coordinators located the AMVER vessel SOLAR WING a few miles away, and a boat-to-boat transfer was soon completed without loss of life.

We encourage all mariners to participate in the AMVER program. Now in its 40th year, AMVER has 12,000 participating ships from 143 nations. Over the last five years alone, AMVER has rescued over 1,500 people, most of whom would have perished were it not for this extraordinary program. It's very easy to join AMVER. Simply complete an SAR Questionnaire (SAR-Q), available by fax from the AMVER Maritime Relations Office. You then provide AMVER with your sail plan before leaving port and update your position once every 48 hours while underway. Should you require assistance at sea, alert the nearest rescue coordination center in one of several ways, including INMARSAT, Radiotelex, EPIRB, or the distress button on your satellite or DSC terminal.

For Voluntary Observing Ships, the special AMVER/SEAS software is now available to simplify preparation of weather and AMVER messages. When COMSAT receives weather messages formatted by this software, your vessel call sign and position is forwarded to the AMVER center (eliminating the need to send a separate AMVER position update), while the weather message goes to the National Weather Service. There is no cost to vessels using AMVER/SEAS software.

A Y2K compliant version of the AMVER/SEAS software is now available (AMVER/SEAS version 4.51), and vessels are encouraged to obtain free copies. You can download this software from the web at http://seas.nos.noaa.gov/seas.html.

For more information about AMVER, contact Mr. Rick Kenney, U.S. Coast Guard Maritime Relations Officer. For more information about the AMVER/SEAS software, contact Mr. Steve Cook, SEAS Program Manager. Both are listed in the back of this publication. Port Meteorological Officers and SEAS Field Representatives can also provide information about these valuable programs.

By the time this issue is in print, Mariners Weather Log readers with complimentary subscriptions will have received questionnaires through the mail. This is to update our mailing list. Please fill out and return the questionnaire promptly, no later than May 30, 1999.

Martin S. Baron J



Table of Contents

Severe Weather Port Evaluation Effort at the Naval Research Laboratory

Great Lake Shipwrecks—The Sinking of The Argus 11

AMVER Program—Rescues Up and Down the Pacific Ocean Demonstrate
the Value of AMVER Participation

Departments:

Physical Oceanography	21
Fam Float—S/S ARCO FAIRBANKS	
National Data Buoy Center	
Marine Weather Review	
North Atlantic, April–July 1998	
North Pacific, April–July 1998	
Tropical Atlantic and Tropical East Pacific, May-August 1998	
Climate Prediction Center, May–August 1998	
VOS Program	
VOS Cooperative Ship Reports	69
Buoy Climatological Data Summary	
Meteorological Services	
Observations	
Forecasts	



Severe Weather Port Evaluation Effort at the Naval Research Laboratory

Sam Brand Naval Research Laboratory 7 Grace Hopper Avenue Monterey, CA 93943 E-mail: brand@nrlmry.navy.mil

Abstract

The U.S. Navy operates throughout the world and many of the U.S. Navy ships are in port at any instant in time. Environmental phenomena such as strong winds, high waves, storm surge, restrictions to visibility, and thunderstorms can be hazardous to these ships while in these ports, or maneuvering in or out of port. Because the U.S. Navy recognized this as a serious concern to Navy ship captains, the Marine Meteorology Division of the Naval Research Laboratory, Monterey, California, was asked to evaluate the severe weather suitability of numerous ports and document the results. The resulting analyses provide decision-making guidance for ship captains as well as environmental information for operational forecasters. Well over a hundred port evaluations have been completed and disseminated.

This article will describe the development strategy for these port studies, provide insight into the details of the presentation of the information, and discuss the future direction and enhancements.

1. Introduction

U.S. Navy ship captains operating throughout the globe often find themselves in new port locations, with experience providing the cornerstone of operational safety, whether in peacetime or in time of conflict. Severe weather decision making can be extremely challenging for these ship captains. For example, when faced with an approaching tropical cyclone, a timely decision regarding the necessity and method of evasion must be reached. In complex regions such as the Mediterranean, the wind systems that are produced challenge the most skilled

ship captains. A number of "local" wind events, including the Mistral, Bora, Levante, etc., are characterized by rapid onset and cessation and greatly varying spatial variations. These winds can cause an unprepared ship captain to drag anchor or part mooring lines.

For over 20 years, the Naval Research Laboratory Marine Meteorology Division (formerly Naval Environmental Prediction Research Facility and Naval Oceanographic and Atmospheric Research Laboratory) has been developing severe weather port guidance for the U.S. Navy. The guidance research efforts can be categorized as follows:

- 1) Tropical Cyclone Haven Studies
- 2) Mediterranean Severe Weather Port Studies



Port Evaluation

Continued from Page 4

3) Regional Severe Weather Guide Development

The purpose of this article is to describe the development strategy for each of the above categories, provide insight into the details of the presentation of the information in hard copy and electronic form, and discuss future enhancements and requirements.

2. Tropical Cyclone Haven Studies

Tropical cyclones are among the most destructive weather phenomena a ship captain may encounter, whether the ship be in port or at sea. The dilemma to the ship captain is as follows: Should the ship remain in port, evade at sea, or if at sea, should the ship seek the shelter of a nearby port? In general, it is an oversimplification to label a harbor as merely good or bad. Consequently, enough information has to be conveyed for the ship commanding officer to reach a sound decision. The decision often is not based on weather conditions alone because the characteristics of the harbor and the ship itself must also be considered (Brand, 1978).

The Naval Research Laboratory (NRL) Marine Meteorology Division has developed tropical cyclone "havens" handbooks for the western Pacific/Indian Ocean region (Brand, 1996) and the Atlantic Ocean region (Turpin and Brand, 1982; Perryman et al, 1993). Figures 1 and 2 provide locator maps for the two regions and identify ports evaluated. The port evaluations themselves were based on extensive data collection efforts and discussions with local port and meteorological officials. The format for each of the port studies included the following:

- 1) A brief description of the port location and surrounding topography.
- 2) A brief description of the harbor and facilities.
- 3) Tropical cyclone climatological information for the port.
- Effects of storm surge and wave action within the harbor.
- 5) Effects of topography on tropical cyclone winds and seas.
- 6) Evasion rationale, including discussion of pertinent factors to consider in making a decision to remain in port or try to evade a tropical cyclone at sea.
- General conclusions concerning the harbor as a tropical cyclone haven.

As the typhoon and hurricane haven studies were completed, they were distributed to all U.S. Navy ships and shore locations in the Pacific and Atlantic areas.

3. Mediterranean Severe Weather Port Studies

The complex land and sea distributions in and around the Mediterranean have a strong influence on the synoptic and mesoscale weather affecting many port and harbor areas. In addition, because of the irregular coastline and numerous islands in the Mediterranean, swell can be refracted around barriers and come from directions which vary greatly from those of the wind and wind waves. Anchored ships may experience winds and seas from one direction and swell from a different direction. This can be extremely hazardous for close maneuvering, tending of vessels, refueling, and small boating operations.

During the past decade, the U.S. Navy identified 55 ports of interest in the Mediterranean region to be evaluated with respect to severe weather suitability. The following approach was used to develop the individual studies:

- 1) A literature search for reference material was performed.
- 2) Navy cruise reports were reviewed, if available.
- Navy personnel with current or previous area experience were interviewed.
- A preliminary report, which included questions on various local conditions, was developed.
- 5) Port visits were made by U.S. Navy and/or their representatives who gathered information through interviews with local harbor pilots, harbor masters, tug masters, meteorologists, etc. Local reference material was also obtained.
- 6) The cumulative information was reviewed, combined, and condensed for each port study.



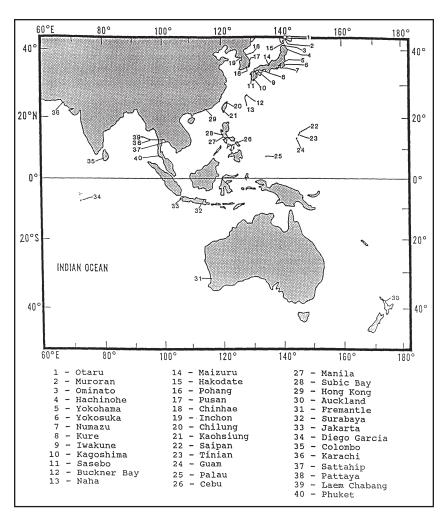



Figure 1. Locator map for the 40 ports evaluated for the typhoon haven studies for the western Pacific/ Indian Ocean regions.



METEOSAT-6 infrared satellite image of early April 1998 storm which affected the eastern North Atlantic. Note the layered frontal cloud band with high (cold) tops wrapping around the south and southeast sides of the center and cumulus-type clouds streaming into the "dry slot" farther to the south. The storm was near maximum intensity and centered near 39N 19W with 958 mb central pressure at the time of the image (1200 UTC 02 April 1998).

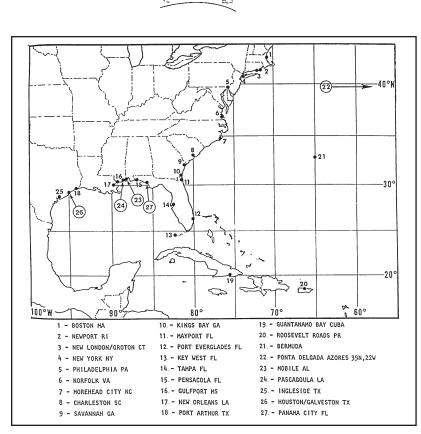


Figure 2. Locator map for the 29 ports evaluated for the hurricane haven studies for the North Atlantic Ocean.

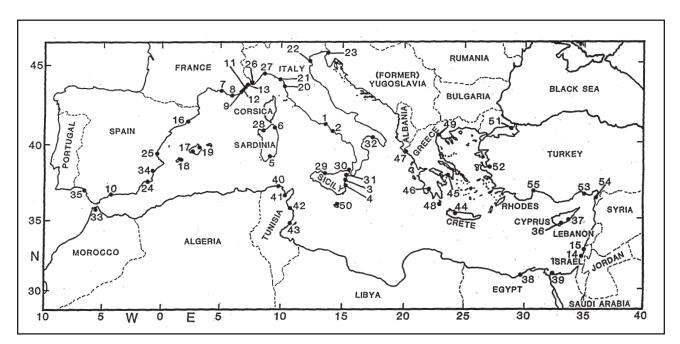


Figure 3. Mediterranean ports evaluated for the severe weather guide series. Port numbers are those listed in Table 1.



Port Evaluation

Continued from Page 5

Hard copy port studies were produced (U.S. Navy, 1988-1995) containing two port-specific information sections (preceded by a brief introduction offering general guidance). The first section summarized harbor conditions and was intended for use as a quick reference guide by ship captains, navigators, harbor officials, or other in-port or at-sea personnel. This section contained the following:

- 1) A brief narrative summary of severe weather hazards.
- 2) A table display of vessel location/situations, potential

severe weather hazards, advance indicators of the hazards, and effects of hazards and precautionary/ evasion actions.

- Local wind and wave conditions.
- Tables depicting wave conditions at selected harbor locations resulting from propagation of deep-water swell into the harbor.

The second section of the port study contained additional details and background information on hazardous conditions as a function of season. This section was designed to serve personnel who had a need for additional insights

No. Port	No. Port
1 GAETA, ITALY	29 PALERMO, ITALY
2 NAPLES, ITALY	30 MESSINA, ITALY
3 CATANIA, ITALY	31 TAORMINA, ITALY
4 AUGUSTA BAY, ITALY	32 TARANTO, ITALY
5 CAGLIARI, ITALY	33 TANGIER, MOROCCO
6 LA MADDALENA, ITALY	34 BENIDORM, SPAIN
7 MARSEILLE, FRANCE	35 ROTA, SPAIN
8 TOULON, FRANCE	36 LIMASSOL, CYPRUS
9 VILLEFRANCHE, FRANCE	37 LARNACA, CYPRUS
10 MALAGA, SPAIN	38 ALEXANDRIA, EGYPT
11 NICE, FRANCE	39 PORT SAID, EGYPT
12 CANNES, FRANCE	40 BIZERTE, TUNISIA
13 MONACO	41 TUNIS, TUNISIA
14 ASHDOD, ISRAEL	42 SOUSSE, TUNISIA
15 HAIFA, ISRAEL	43 SFAX, TUNISIA
16 BARCELONA, SPAIN	44 SOUDA BAY (CRETE), GREECE
17 PALMA, SPAIN	45 PIRAEUS, GREECE
18 IBIZA, SPAIN	46 KALAMATA, GREECE
19 POLLENSA BAY, SPAIN	47 KERKIRA (CORFU), GREECE
20 LIVORNO, ITALY	48 KITHIRA, GREECE
21 LA SPEZIA, ITALY	49 THESSALONIKI, GREECE
22 VENICE, ITALY	50 VALLETTA, MALTA
23 TRIESTE, ITALY	51 ISTANBUL, TURKEY
24 CARTAGENA, SPAIN	52 IZMIR, TURKEY
25 VALENCIA, SPAIN	53 MERSIN, TURKEY
26 SAN REMO, ITALY	54 ISKENDERUN, TURKEY
27 GENOA, ITALY	55 ANTALYA, TURKEY
28 PORTO TORRES, ITALY	

on severe weather hazards and related weather events, and was intended more for use by operational weather forecasters.

The 55 port evaluations were developed during the eight-year period 1988-1995. As they were completed, they were distributed to all U.S. Navy ships and shore locations in the Atlantic and Mediterranean regions in hard copy form. Because of interest in a compilation of the port studies as a ready-reference guide, the evaluations were condensed and disseminated as one handbook (Brand, 1997). In addition, to satisfy the demand for presentations via electronic media, the 55 port studies were also disseminated in CD-ROM form as well (U.S. Navy, 1995).

4. Regional Severe Weather Guide Development

A good example of a regional severe weather guide is the Puget Sound area port guide (Gilmore et al., 1996). The guide was developed in response to a Navy request to evaluate the severe weather in a region where there were many Navy assets concentrated in one general location. Its prime purpose was to aid ship captains and other Navy officials in evaluating adverse weather situations and assist them in making decisions whether to move to a better anchorage, move to another port in the Puget Sound area, or to remain in a specific harbor.

Table 1. Mediterranean ports evaluated by study number and port name.



Port Evaluation Continued from Page 8

Puget Sound is located in an area of complex topography. Strong southerly winds are common over Puget Sound during late autumn, winter and early spring. The most severe weather conditions are associated with fronts and low pressure systems approaching from the Pacific. The effects of strong winds across the Puget Sound region varies greatly from one location to another. Wind conditions that may adversely affect one area of the Sound may have little or no effect on another. Many of the sites evaluated in the guide are located adjacent to significant topographic features that either shield the port area from strong winds or enhance the wind flow at that location. Figure 4 shows the locations in Puget Sound of interest to the U.S. Navy that were evaluated in the severe weather guide.

The guide presented the following information for each of the port locations shown in Figure 4:

- 1) A brief description of port location and surrounding topography.
- 2) A brief description of the harbor and facilities.

- A description of normal and extreme weather conditions at the port.
- 4) A description of indicators of hazardous weather conditions.
- 5) A description of protective/ mitigating measures that can be taken.

In addition to the above, the guide provided a description of general environmental conditions in the Puget Sound area, a discussion of the weather patterns by season, a presentation of extreme weather events, and a section describing sources of weather forecasts and warnings.

Continued on Page 10

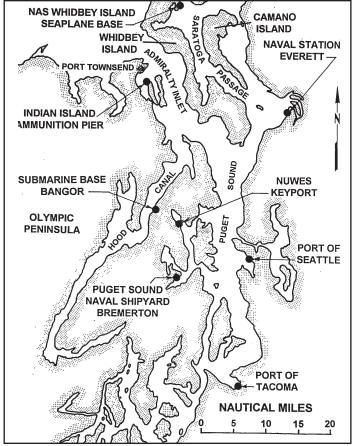


Figure 4. Locations in Puget Sound area (black dots) evaluated in severe weather guide.



Port Evaluation

Continued from Page 9

5. Future Direction

Navy decision makers ashore and afloat are requesting that all of the documents discussed above be placed into electronic format. The electronic implementation could be flexible and allow for both Web and CD-ROM customer demand. Another future enhancement could be the capability to provide ship captains a simulated entry or exit view, in animated form, of the harbor region under a wide variety of conditions, such as day versus night, restricted visibility, etc. This would be extremely useful as a training tool for ship captains not familiar with local reference points or hazards. The CD-ROM is an ideal vehicle for this kind of simulated training or rehearsal, particularly for U.S. Navy ship captains who continuously find themselves in unfamiliar port situations.

Requests for documents discussed in this article should be made in letter form to Naval Research Laboratory, Attn: Sam Brand, 7 Grace Hopper Avenue, Monterey, CA 93943-5502. For electronic examples of the Typhoon Havens Handbook and Hurricane Havens Handbook, refer to http://www. cnmoc.navy.mil.

The requirement for new or updates of port evaluations is continuous and will ensure severe weather port studies for many years to come. For example, the Navy recently requested 147 ports be evaluated in the European region. Many will be updates of previous studies, but most were new due to the ever-changing political scene in the European area. Navy ships are visiting many eastern European countries that they never thought they would be visiting a few years ago. In these new locations, the vulnerability to severe weather is still very real and significant.

Acknowledgments

Funding for this effort has been provided by the Commander, Naval Meteorology and Oceanography Command. Numerous U.S. Navy and contractor personnel have been involved in port visits and data gathering for the past two decades. In addition, the author would like to thank the hundreds of port, harbor, and meteorological officials who contributed input, comments, and suggestions to the studies.

References

Brand, S., 1978: Typhoon havens research program at the Naval Environmental Prediction Research Facility. Bull. Amer. Meteor. Soc., 59, 374-383.

Brand, S. (Editor), 1997: Mediterranean Ports Severe Weather Handbook. NRL/PU/7543—97-0030, 766 pp. [Available from Naval Research Laboratory, 7 Grace Hopper Avenue, Monterey, CA 93943.]

Gilmore, R.E., R.E. Englebretson, R.G. Handlers and S. Brand, 1996: Puget Sound Area Heavy Weather Port Guide. NRL/PU/7543—960028, 126 pp. [Available from the Naval Research Laboratory, 7 Grace Hopper Avenue, Monterey, CA 93943.]

Brand, S. (Editor), 1996: Typhoon havens handbook for the western Pacific and Indian Oceans, reprint 96. NRL/PU/7543—96-0025, 808 pp. [Available from Naval Research Laboratory, 7 Grace Hopper Avenue, Monterey, CA 93943.]

Perryman, D.C., R.E. Gilmore and R.E. Englebretson, 1993: Naval stations Mobile, Pascagoula, and Ingleside as hurricane havens. NRL/PU/7541—93-0009, 108 pp. [Available from Naval Research Laboratory, 7 Grace Hopper Avenue, Monterey, CA 93943.]

Turpin, R., and S. Brand, 1982: Hurricane havens handbook for the North Atlantic Ocean. NEPRF Technical Report 82-03, 614 pp. [Available from the Naval Research Laboratory, 7 Grace Hopper Avenue, Monterey, CA 93943.]

U.S. Navy, 1988-95: Severe weather guide Mediterranean ports, Nos. 1 - 55. [Available from Naval Research Laboratory, 7 Grace Hopper Avenue, Monterey, CA 93943.]

U.S. Navy, 1995: Marine climatic atlas of the world including Mediterranean severe weather port guides, CD-ROM. [Available from Fleet Numerical Meteorology and Oceanography Detachment, Federal Building, 151 Patton Avenue, Asheville, North Carolina 28801.]&



The Sinking of The Argus

Skip Gillham Vineland, Ontario, Canada


his fall marks the 85th anniversary of the great storm of 1913. For days the winds howled, building mountainous seas and hurling all forms of blinding precipitation. From November 7-11, 1913, the upper Great Lakes offered no safety for ship or sailor. Most avoided confrontation with the elements and waited in port. Others, caught by the wintry blast, found no place to hide. The casualty toll was enormous, with 251 lives lost, 12 ships sunk, and many others damaged. Among those lost with all hands was the ARGUS.

The ship ARGUS was built by the American Shipbuilding Co. and launched at Lorain, Ohio, on August 5, 1903. The 436 foot long freighter, originally known as the LEWIS WOODRUFF, went to work for the Gilchrist Transportation Company. The steam powered carrier could haul about 7000 tons of cargo per trip and usually brought iron ore or grain down the lakes and returned upbound with coal. Gilchrist transportation experienced hard times and when their fleet was disbanded, several vessels joined the Interlake Steamship Company. In 1913

LEWIS WOODRUFF was among the latter and sailed as the ARGUS.

ARGUS departed November 7, 1913, from Buffalo with a load of coal and got as far as Lake Huron. There, on November 9-10, it went down with all hands. Reports from the nearby GEORGE G. CRAW-FORD indicated the snow stopped falling long enough to watch the demise. Apparently, ARGUS got caught in the trough and could not pull out. The hull "crumpled like an egg shell" and sank. A total of 24 sailors perished. The ship was valued at \$136,000 (U.S. dollars in 1913).

Note: Skip Gillham is the author of 18 books, most related to Great Lakes ships and shipping. "Seaway Era Shipwrecks," released in 1994, tells the story of 100 ship accidents from the opening of the St. Lawrence Seaway in 1959. Copies are available from the author for a fee. J



The ARGUS sank November 9-10, 1913, on Lake Huron. Twentyfour sailors perished. Photo courtesy of Milwaukee Public Library.

Hurricane Andrew-1992



The National Hurricane Center Weathers the Storm

Debi Iacovelli Cape Coral, Florida

Debi Iacovelli is a freelance writer specializing in tropical meteorology. Her stories have appeared in Weatherwise, Mariner's Weather Log, the Navy's "Fathom" magazine, The American Weather Observer, and the Weather Watcher Review.

[Editors Note: This is a look back to 1992 (August 22-25), when the National Hurricane Center withstood the forces of Hurricane Andrew. The article was written in November 1992.]

ore than one hundred people stood silent, eyes wide open in sudden fright, as the crash shook the National Hurricane Center (NHC), which was located on the sixth floor of the IRE Building (Gables One Tower) in Coral Gables, Florida. On the roof above the 12th floor, the white dome that enclosed the radar unit shattered in the winds of Hurricane Andrew, shaking the entire building, sending the now-exposed radar unit crashing to the roof. "Hearts stopped for a second and everyone's eyes got real big," remembers Joel Cline, a meteorologist at the NHC who worked in the Tropical Satellite Analysis and Forecasting Unit, all the while thinking to himself, "It sounded like the radar fell off the roof!" The silence that descended on the crowd of media, photographers, weather specialists, and their family members was broken by the lone figure who walked out of the radar room. "I lost the scope" he said, with a look of disbelief.

"Somewhere about 4:45 to 4:50 am or so, all the systems blew away," according to the National Hurricane Center's Director, Dr. Robert Sheets. "The instrumentation blew away, the radome itself shattered and blew away. Even before that, we lost our satellite antennas; they were destroyed by the wind. The radar antenna itself was blown off of something like a little penthouse that sits on our roof. It's about fifteen feet above the normal roof level. So when it blew off, it fell onto the roof. It weighs a couple of tons and shook the whole building. Everybody sort of looked. I knew what it was and what had happened just based on the weight and the thud that took place. We didn't know how much damage that it may have caused on the roof, but fortunately, it did not cause any structural damage itself. The building was shaking from the wind anyway, sort of swaying a little bit."

The NHC and Miami's National Weather Service (NWS) shared the sixth floor of the IRE Building,



Hurricane Andrew Continued from Page 12

which was the only floor in the building with hurricane shutters. "We had encapsulated ourselves with the exterior shutters we have for our floor," said Sheets. "They were all closed early Sunday evening before the winds ever started to pick up. There we were, concrete floor above us, concrete floor below us, in this engineered building. So we felt reasonably safe from the elements of the hurricane."

Suddenly, around 3:30 am, the NHC lost electricity. Emergency generators roared to life. However, a problem with the generators prevented the Center's air conditioning system from operating. Temperatures climbed to 95 degrees inside the cramped quarters, and stayed there for the next few days. Because of the excessive heat, some of the computer systems had to be shut down.

Around 4:30 am, the eyewall of Hurricane Andrew began to cut a swath of destruction along South Florida's coastline. "Here at the Hurricane Center itself, we were just outside of the eyewall. That meant that we did not get the strongest conditions, but we got strong enough to cause considerable problems here," said Sheets. "On the roof of our building, which is an elevation of 150 feet or so, we measured sustained winds up to 120 to 125 mph, with gusts to 168 mph, about 3:30-4:00 in the morning, as the center approached the coast."

Joel Cline stood in the darkness at the back door of the IRE Building, watching in amazement, as the satellite dishes were blown away in the early morning hours. "The thing that impacted our work the most was the satellite dishes that blew away, because that allows us to see from Africa to Hawaii," says Cline. The duties of the fallen WSR-57 radar unit at the NHC were absorbed by other NWS radars. "We were using the new SR-88D (Doppler) radar out of Melbourne to track the hurricane as it moved across the state." said Sheets. "We had been doing that prior to our own radar failure, but continued that every fifteen minutes that we were bringing in the imagery; we had that in loop form; until it got well out of range, out over the Gulf of Mexico. We also had the Tampa radar that we were monitoring as it was moving along, and then the Key West radar. So, even though we lost our radar, we still had three others that were on it."

Anticipating the worst, early in the morning on Sunday, August 23rd, the NHC sent six of their staff to the National Meteorological Center (NMC, now known as NCEP [National Centers for Environmental Prediction]) Meteorological Operations Division in Washington. Among them were Jerry Jarrell, Deputy Director of the NHC, and hurricane specialist Miles Lawrence. This move was made because the forecast track had Andrew at the front door of the NHC. The NMC is the alternate site used to send out hurricane watches and warnings in case the NHC cannot operate. Although, in the end, the NHC never lost their forecasting abilities, once their satellite dishes were destroyed, they did require help from the NMC to get satellite data. Satellite imagery was sent by Ethernet line from Washington to Wallops Island, Virginia, then on to the NHC. Thus, satellite pictures continued to come in to the NHC, though delayed 40 minutes due to the rerouting. Although radar and satellite data was somewhat disrupted, reconnaissance aircraft flew into the hurricane continuously right up to the Miami coastline. When Andrew emerged in the Gulf of Mexico, the planes picked it up again. "We did not lose (reconnaissance) communications," according to Sheets. "We lost the direct link to the recon through the satellite link, but we were able to link those through Keesler Air Force Base and phone communications. So, we were at a reduced capacity, but continuing with the vital data."

The NHC held steadfastly to the computer forecast models of a possible landfall in the southern part of Florida, even when the hurricane weakened within a few millibars of being dismissed as a tropical system.

Andrew started to increase in forward motion on Saturday, August 22, but the track remained consistent. "In fact, our forecast, some 30 hours or so before the center moved across the coast was



Hurricane Andrew Continued from Page 13

within eight miles of where it made landfall" said Sheets. "We were about three hours slow in our forecast 30 hours before it struck. We had forecast that the center would cross the coast somewhere around 8:00 am on Monday morning, and it turned out to be closer to 5:00 am. So we were about three hours slow, but right on track with that."

When asked what he attributed to the accuracy in the forecast track of Hurricane Andrew, Cline responded, "It was a straightmoving storm. The synoptic patterns were well forecast by models, and the pattern was not one that was rapidly changing. When you have a straight-moving storm, as opposed to a recurvature, then it doesn't matter which ocean you're in, you're always going to come out with a fairly accurate landfall forecast. You could even look back at forecasts of others that have done that same thing. Hugo was a good forecast. From the time it went around Puerto Rico until it hit Charleston, the course it took was pretty much a straight line." According to Sheets, since pressures were extremely high to the north, that forced Andrew on a westward track rather than the normal recurvature out in the Atlantic. For a hurricane or a tropical storm that gets into that high of a latitude, they would normally start turning toward the north, as this storm did temporarily. Then the high pressure to the north strengthened, and it also got up under an upper level

anticyclone, so it was in a favorable area for strengthening.

While the winds and destruction raged outside, the forecasters had to concentrate on their duties inside, not on their personal losses. Many employees had their mates and children, along with other family members, at the NHC to ride out the storm together. This was a policy that Sheets insisted on if ever a hurricane hit the area. Sheets added, "I'd rather have their families up here rather than everyone worrying about them." As positive proof to this statement, after the radar fell and shook the building. Sheets went back to check on all the families huddled at the NHC. Although he was in the middle of what would prove to be the most terrible natural disaster to hit the United States, he never lost sight of the reality that the people under his roof were all living through a terrifying experience.

Even after being severely affected by the hurricane. Sheets and his department could not afford to contemplate what had happened because the West coast of Florida was expecting 120 mph winds as the storm moved out into the Gulf of Mexico. "Even though the hurricane was striking us, we still had the responsibility to put out warnings for Southwest Florida and the North Gulf Coast, because we knew it was going to go out into the Gulf and continue to strengthen," recalled Sheets. "Our primary thoughts were on continuing the forecast and warning process. There wasn't much we could do about this area at that

stage. We had already done as much as we could in terms of the forecasts and warnings that took place here."

It is ironic that the forecasters at the NHC can "see" over 8,000 miles of ocean and land, but during this night, they were only left to wonder what terrible devastation was occurring literally in their own back yards. "I knew that my family had been evacuated out of the area to the west part of the county," said Sheets. "I thought that they'd be reasonably safe there in a well constructed cinder block and stucco-type structure. But, I don't think any of us comprehended the degree of damage that had actually taken place until we got out into the community and saw what had happened."

In the rage of Andrew's winds, many NHC and NWS employees faced the terrible truth that they would never see their homes again. "I did what I could, but quite frankly, I live closest to the water," explained Cline. "I took pictures of my house and took my insurance papers with me. Although no employees were injured in the hurricane, many had no homes to come back to. "There were ten whose homes were either destroyed or not livable after the hurricane," said Sheets.

As Hurricane Andrew moved west, many at the NHC reflected on that long night spent battling the storm and the personal price they paid trying to help save lives. "I was on the 4:00 pm to midnight



Hurricane Andrew Continued from Page 14

shift, and had to be back on at 7:00 am" remembers Cline. "So then, during the height of the storm I could help out, because there was no way I was going to get to sleep. Early in the evening, right after I did the classification of the system at 8:00 pm, I knew a good deal about the hurricane. I got kind of quiet and started thinking about things. I was looking out the window and it's overcast, but not ominous. One of my friends, who is a producer for a TV network, walked over and said, 'What are you thinking about, Joel? What's going through your mind?" Cline replied, "No matter what we did, no matter how many hours Bob sits in front of your TV cameras, no matter how

many interviews he gives, no matter how many times people call here, no matter how many police went out to beat on doors and evacuate people off barrier islands, no matter how many Spanish stations, Haitian radio stations broadcast everything, people are alive now that will not be alive at 8:00 in the morning."

"It's a very sobering and a very true statement," said Cline. "That makes me feel worse than saying goodbye to my house. In essence, you have no control over whether your house is there or not. That's what insurance money is for, to rebuild or whatever. You can't rebuild a human life. Our job is to warn people so they get can out. You're not going to control it and you're not going to stop it from damaging any property. We're not here for that purpose. What we are here for is so people won't die. And you know that no matter what you do, or how good you do it, or how long you let people know, people will die. The next one that hits the United States, people will die. People in Galveston may remember, Mobile may remember Camille, people in Charleston remember Hugo, and people here will remember Andrew for a long time."

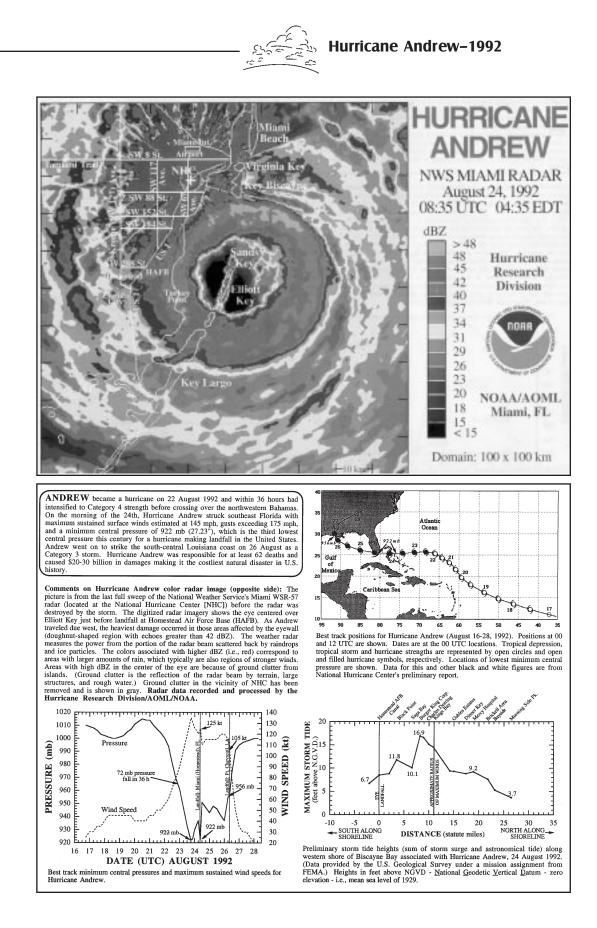
Acknowledgments

My gratitude to Dr. Robert Sheets, Joel Cline, and Vivian Jorge, who at the time worked at the National Hurricane Center. My thanks also to NOAA cartographer Kevin Shaw for his research.J

Hurricane Andrew Hits Fowey Rocks C-Man (Coastal Marine Automated Network) Station

n August of 1992, Fowey Rocks C-MAN station (FWIF1) was in the direct path of Hurricane Andrew. The Category four hurricane blew out all the glass in the structure, and most of the weather equipment on this C-MAN station was either destroyed or damaged. The intense winds bent the 30 foot high trolley mast that held the sensor cross arm, wind speed sensors, and remote barometer port. The mast

was bent 90 degrees to the west about 5 feet above its base. The cross arm and sensor mounts from the trolley mast were found about 150 feet west of the lighthouse base in 10 feet of water. The GOES antenna was broken off and the outboard solar panel was impacted by debris, leaving only the aluminum frame intact. Although Fowey Rocks took the brunt of Hurricane Andrew, it measured wind speed and direction, peak winds, sea level pressure, and temperature until the station failed due to the intensity of the hurricane. Wind was measured at 140 mph (two-minute average) with a five-second peak of 169 mph. This data helped forecasters verify meteorological information gathered from radar, satellites, and reconnaissance aircraft, along with provided data for further research after the storm.↓







Fowey Rocks C-MAN station before Hurricane Andrew.



Fowey Rocks trolley mast bent 90° by Hurricane Andrew.



Fowey Rocks C-MAN cross arm and sensor mounts under 10 feet of water.



Rescues Up and Down The Pacific Ocean Demonstrate the Value of AMVER Participation

Rick Kenney AMVER Maritime Relations Officer United States Coast Guard

In a dramatic series of rescues stretching the length of the Pacific Ocean, merchant ships were responsible for the recovery of 19 survivors in three emergency incidents over the course of a one month period. Quick location, and the quick reaction of masters and crews, made the literal difference between life and death at sea.

Fishermen Fished Out!

On August 15, 1998, the captain of an 80-foot fishing vessel, the SUN LION (Belize flag), radioed the U.S. Coast Guard in Juneau that his vessel had been adrift for 48 hours. The vessel then began taking on water in its engine room 375 miles south of Dutch Harbor, Alaska. Its Philippine crew of ten abandoned ship into a lifeboat in 10-foot seas and 20-knot winds. A Hercules C-130 aircraft was launched from USCG Air Station Kodiak. At the same time, a Japanese specialized cargo ship, the SOLAR WING, was located by rescue coordinators using the AMVER system. The C-130 vectored the merchant ship three miles to the location of the survivors, where a boat-to-boat transfer was accomplished. The ship carried the survivors to its next port of call in Tokyo, where it was presented with a U.S. Coast Guard Public Service Commendation.

Deliverers Delivered!

A leaking fuel line caused the 44foot sailboat KATHI II to catch fire 76 nm southeast of Baja, Mexico, on July 20, 1998. Two sailors delivering a friend's boat from Mexico to Newport Beach, California, were forced to abandon the boat, which soon became engulfed in flames. A 406 MHz EPIRB signal was received at the Coast Guard Command Center in San Diego, California, and a C-130 aircraft from the USCG Air Station in Sacramento, on a scheduled patrol nearby, was diverted. It located two persons in a life raft and dropped a radio to establish communications.

Again, rescuers queried the AMVER system and located the American President Lines ship, M/V PRESIDENT HOOVER, only 12 miles away. The two sailors were recovered after only five hours in the raft as the 900foot ship maneuvered within six feet of the raft and dropped its accommodation ladder. The ship carried Rick Wempe, described as "Captain Calm" by his "terrified" partner Tim Anderson, to Long Beach, California, where they were met by news media and





Grateful survivors from the SUN LION strike a pose with rescuers from the M/S SOLAR WING.





Rescues *Continued from Page 18*

interviewed about their rescue, which became the lead story on local newscasts that evening.

Anderson described a HOOVER crew member crouched at the bottom of the big ship's ladder as "being dunked as the ship rolled, yet telling me to walk on top of him to get on the ladder – he is the bravest man I ever met in my life!" Captain Peter Arnstadt, Master of the PRESIDENT HOOVER, put his extraordinary ship handling role in perspective during a television interview when he said: "that's what we get paid to do!" The retired Navy Captain also commented that the crew of the Coast Guard C-130 could have won the Navy's aerial bombing competition with their precise radio drop!

Back to the Future–New Ship on Maiden Voyage Saves Seven from Historic Sailing Craft

Combining the best elements of an exciting adventure novel, Coast Guard rescue coordinators in Honolulu relied on today's modern technology to save the crew of an historic mahogany catamaran sailing canoe, which replicated the purported design of ancient sailing vessels. On a voyage in planning for over seven years, the 75-foot FEATHERED SERPENT III was en route from Hawaii to Brisbane. Australia on August 20, 1998, via Fiji, as part of a multi-year circumnavigation expedition to prove suspected sea travel of ancient

Peruvians and possible contact with Pacific Islanders. The vessel encountered heavy weather which caused it to capsize and break up 1,400 nm south of Oahu.

The crew scrambled into life rafts, which were secured together with the wreckage. Among contemporary safety equipment carried aboard were VHF and single sideband (SSB) radios, celestial navigation equipment, and a 406 MHz EPIRB. It was the EPIRB's satellite signal that alerted rescue officials to the catamaran's plight. Among the resources marshaled to assist were a U.S. Coast Guard C-130 from Air Station Barbers Point. Hawaii: elements of the U.S. Navy's Pacific fleet and Third Fleet (opportunely returning from deployment); and a French container ship participating in AMVER, the DIRECT FALCON.

which diverted from a position 484 nm (or 28 steaming hours) away. An Urgent Marine Information Broadcast (UMIB) was also issued to all ships in the area.

One of those ships, the M/V EVER VICTORY, a Taiwanese bulk carrier on its maiden voyage from its builder's shipyard in Rio De Janeiro to Tokyo, responded to the UMIB and voluntarily diverted at best speed from its position only 195 nm away. The C-130 arrived on scene and dropped an additional life raft and radio to the survivors. At dawn, the EVER VICTORY appeared and picked up the survivors, all in good condition. The expedition's leader is Gene Savoy, a 70-yearold, well-known explorer noted for the discovery of several ancient cities in the Peruvian rain forests since the 1950s.

The Master of the EVER VIC-TORY, Captain D.M. Huang, normally participates in AMVER, but could not on the maiden voyage because reporting instructions had not yet been placed aboard. The critical difference in response time from a ship identified at a distance of 195 nm as opposed to 484 nm from the position of the emergency points up the advantage of maximum ship participation in AMVER by the world's merchant fleet!



Rick Wempe and Tim Anderson hold a souvenir life ring signed by PRESIDENT HOOVER crew. They were forced to abandon the sailboat KATHI II after she caught fire 76 nm southeast of Baja, Mexico.



Why Are the Tides So Predictable?

Bruce Parker National Ocean Service

Bruce Parker is the Chief of the Coast Survey Development Laboratory, National Ocean Service, NOAA.

Methods for precisely predicting the tide have been known for more than a 100 years, and cruder but still useful methods have been known for centuries, perhaps even back 2000 years. With only a few days of data from a tide gauge, the tide can be predicted at that location for years into the future. With six months of data, such predictions can be accurate to the nearest inch and the nearest couple of minutes.

I should clarify here that by the tide I mean the astronomical tide, namely, the tide that is predicted in national Tide Tables. That may be obvious to most readers of this column, but changes in water level,

including the changes due to wind and atmospheric pressure, are sometimes still referred to as the tide. During storms and hurricanes, the term storm tide is often used by the media. Wind and barometric pressure are part of the weather and so their affect on water level can vary greatly. When a tide prediction does not exactly match the measured water level, it is because of the wind and pressure and, in some places, because of river discharge. But the astronomical tide is another story and the key to its predictability is, of course, the word astronomical. The tide is caused by the gravitational effects of the moon and the sun. The rotations, revolutions, and orbits involving the Earth, moon, and sun are all periodic motions with fixed and precisely known time periods. We will see that the predictability of the tide can be traced back to the predictability of these astronomical motions.

To answer the question in the title of this column, we first need to describe how the tides are caused. Let's look at the moon first, because, being much closer than the sun, it is the largest generator of the tides. The Earth and moon both actually revolve around a common point, which, because the Earth is much more massive than the moon, is inside the Earth, but not at the Earth's center (see Figure 1). At the center of the Earth, there is a balance between the gravitational attraction of the moon (trying to pull the Earth and moon together) and the centrifugal force of the revolving Earth (trying to push the Earth outward away from the moon—but see last issue's column for the real explanation of this fictitious force). At a



Physical Oceanography

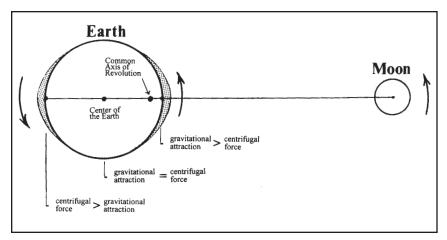


Figure 1. The Earth-Moon system (viewed from above the North Pole) revolving around a common axis (just inside the Earth). The Earth is shown with a hypothetical ocean covering the whole Earth (with no continents) and two bulges, resulting from the imbalances of gravitational and centrifugal forces.

Tides

Continued from Page 21

location on the Earth's surface closest to the moon, the gravitational attraction of the moon is greater than the centrifugal force. On the opposite side of the Earth, facing away from the moon, the centrifugal force is greater than the moon's gravitational attraction. Figure 1 shows a hypothetical ocean (covering the whole Earth with no continents) with two bulges, one facing the moon and one facing away from the moon. These bulges result from the two imbalances of gravitational and centrifugal forces. However, if we look at the side facing the moon, the force vertically upward from the Earth toward the moon overhead (due to the gravitational force of the moon being greater than the centrifugal force of the Earth's revolution) is so small compared to the Earth's gravitational force as to be insignificant.

So what then actually causes the bulges?

If we move away to another point on the Earth that is not directly under the moon, we see that the attractive force is still pointing toward the moon, but is no longer perfectly vertical relative to the Earth. The further away we get from the point under the moon, the less vertical the force is (see Figure 2). At these other points we now have both a vertical component of the force and a horizontal component, the latter one being parallel to the Earth's surface. This horizontal force, though small, has nothing opposing it, and so it can move the water in the ocean. One can see from Figure 2 that all the horizontal components shown tend to move the water into a bulge centered around the point that is directly under the moon. Similarly, on the other side of the Earth (where the centrifugal force is greater than the moon's gravitational attraction) another bulge results.

Continued on Page 23

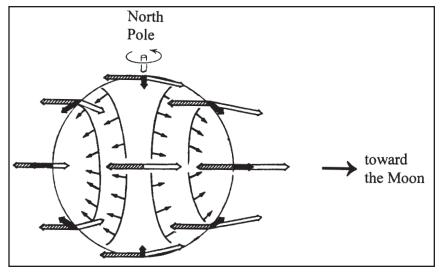


Figure 2. The tide generating forces (the thick black arrows) on the Earth resulting from the difference between gravitational attraction (the open arrows) and centrifugal force (the hatched arrows). The small black arrows are the horizontal components of the tide generating forces, which tend to move the water into the two bulges shown in Figure 1.



One can envision the Earth rotating under these bulges in this hypothetical ocean that covers the entire Earth. In one complete rotation in one day, there will be two high tides (when under a bulge) and two low tides (when halfway between bulges), and thus one entire tidal cycle would be completed in half a day. However, this is still an extreme simplification. Not only are the continents left out, but this assumes that the oceans respond instantly to the tide-generating force. There is a lot more to explain.

Let's add the continents in and look at one of the oceans, the Atlantic, for example. And lets also look at a bay connected to the Atlantic. The tide-generating force is extremely small, too small to cause a tide directly in the bay. Only in a large ocean are the cumulative effects of the tidegenerating force throughout the ocean large enough to produce a tide. What is actually generated is a very long wave with a fairly small amplitude, on the order of a foot or two (see Figure 3). However, when this wave reaches the reduced depths of the continental shelf, there is a partial reflection of the wave, and the part of the wave that continues toward the coast is increased in amplitude. At the coast, another reflection further increases the height of this tidal wave (NOT to be confused with the tsunami caused by an earthquake), now reaching at least a

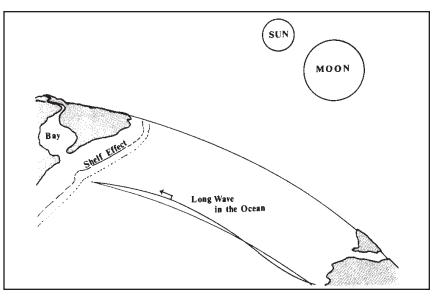


Figure 3. The tide generating forces caused by the moon and sun produce in the ocean a very long wave of relatively small amplitude. When this long wave reaches the continental shelf, then the coast, and finally propagates up a bay, it is amplified by an amount that depends on the length and depth of each of the basins.

few feet or more along most coasts. When the wave moves up into a bay, there can be even more amplification, depending on the depth and length of the bay, with the highest tidal ranges seen in the Bay of Fundy (on the order of 50 feet).

At this point I need to talk briefly about pendulums and coffee cups and bath tubs in order to explain what makes tides higher in some places than others, and ultimately to explain why tides are so predictable. There are two main parts in the study of tides, the part dealing with astronomy (which we will get back to in a minute) and the part dealing with the motion of water in a basin, namely, the hydrodynamics, which I will talk briefly about, as soon as we look at the pendulum. If we have a simple pendulum, say a ball hanging on a string, and we hit the ball sideways just once, and then let it swing back and forth, it will always take the same amount of time to complete one oscillation back and forth. This period of oscillation depends only on the length of the string, a longer string producing a longer period of oscillation. If we have a basin of water and we push down once on the water to get its surface oscillating back and forth (like a seesaw, with the center point not moving and the ends moving up and down) it also will have a period of oscillation. This natural period of oscillation of a basin depends both on its length and its depth. The longer the basin, the larger the period of oscillation;



Physical Oceanography

Tides Continued from Page 23

however, the deeper the basin, the smaller the period of oscillation. The length effect is more dominant. If, for example, we increase both the length and depth of a basin by say 100 times, the period of oscillation will increase by about 10 times (and the frequency of oscillation will decrease by 10 times). Thus, water in a tea cup will have a shorter period of oscillation (and will oscillate back and forth much faster) than water in a bath tub. The bathtub, in turn, has a much shorter of period of oscillation than the Atlantic Ocean (which has a natural period of about 19 hours).

When we hit the pendulum once, and let it go, the resulting oscillation is called a free oscillation. But we could keep hitting the pendulum at a regular time interval. Suppose the natural period of a pendulum is 6 seconds, but we hit the pendulum every 4 seconds, namely, before it has time to do a complete oscillation we send it back in the opposite direction again. If we keep this up, the period of oscillation of the pendulum is 4 seconds, and this is called a forced oscillation.

The same is true for water in a basin; if we push down on the water at a regular interval, we can cause the water to have a forced oscillation with a period that matches our interval of pushing. This is essentially what the tidegenerating forces do in the Atlantic Ocean, except that it is not a single push downward; it is continuous horizontal pushing of the water everywhere over the entire ocean with the direction varying over a 12.42 hour period (why this is more than twelve hours will be explained below when we get back to the astronomy part of the story). The small arrows in Figure 2 show the horizontal tide generating forces at one instant in time. As the Earth rotates, and we follow one point on the Earth's surface around, we can see that the direction of the force will rotate completely around the compass.

How large the tide range is depends on how close the natural period of the basin is to the period of the tide-generating force. Look again at the pendulum. If the pendulum does one complete oscillation from right to left and back again, and is just beginning to move to the left again as we hit it to the left, we impart the additional energy at just the right time and the pendulum swings higher than it would have. Likewise, if the natural period of the basin is the same as the period of the tidegenerating force, then the energy from the tidal forcing will be input just at the right time and the tide range will be larger. This is called resonance. The Atlantic Ocean is too wide for there to be resonance (its 19-hour natural period being much longer than 12.42 hours). [There may, however, have been a time in Earth's history, before continental drift got as far as is has today, when the Atlantic was smaller, and perhaps the tides

were larger.] The largest tide ranges in the world are in shallower basins with just the right length and depth combination, like the Bay of Fundy, or along ocean coasts with very wide continental shelves and the right depth, like off southern Argentina.

There is not enough space in this column to explain all aspects of the hydrodynamics of the tides, but for the purposes of answering the question in the title of this column, we really don't need to know any more about the hydrodynamics. It doesn't matter how the hydrodynamics has affected the tide range or the times of high water and low water. All that matters is that, because this is a forced oscillating system, the tide will oscillate with the periods determined by the relative motions of the Earth. moon, and sun. Then all we need to do is to analyze a few days (or months) of water level data in order to accurately predict the tide at the location where the data were taken. However, we need to go back to the astronomy because there is not just a single tidal period to consider. There are many different periods involved due to the complex nature of the orbit of the moon around the Earth and of the orbit of the Earth around the sun. To accurately predict the tide, one must consider the most important of these periods.

Let's start with the most important tidal period, the 12.42 hour period already mentioned. The Earth rotates on its axis, taking approxi-



mately 24 hours to go through a complete day-night cycle. If the moon was standing still, then the two high water bulges on the Earth mentioned above (see Figure 1 again) would be 12 hours apart. However, the moon is moving around the Earth in the same direction that the Earth is rotating. By the time the Earth has made one complete rotation (in 24 hours) the moon has moved a little, so it actually takes 24.84 hours before that same point on the Earth is directly under the moon again. And thus the two high water bulges are really separated by 12.42 hours (the principal lunar period). The tidal constituent representing this lunar period is called M2 (for moon, twice a day).

Another tidal period comes from the effect of the sun. Although the sun is much more massive than the moon, it is so far away that the tide generating force of the sun is less than half that of the moon. The principal solar constituent (called S2) has a period of exactly 12 hours, as one would expect. There are two times of the month when the moon and sun are in line with the Earth, at which time they both work together to produce higher tides, called spring tides (see Figure 4). This occurs when the sun and moon are on opposite sides of the Earth (full moon), or on the same side (new moon). When the moon is in first quarter or third quarter, the moon and sun work against each other and so the

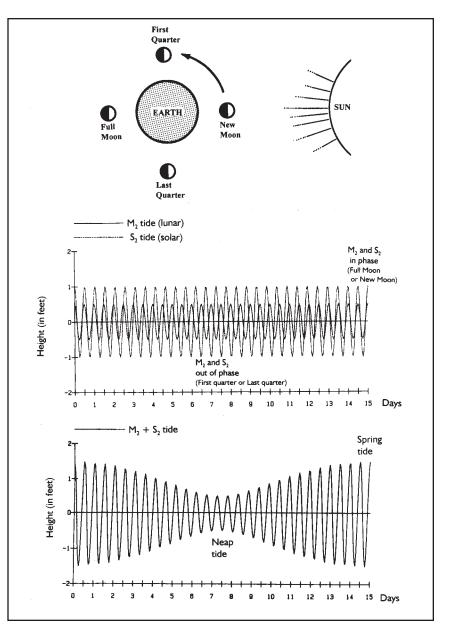


Figure 4. The combined effect of the moon and sun varies throughout the month. When the moon and sun are working with each other (at Full Moon and New Moon), one sees the highest tides (spring tides). At First Quarter and Last Quarter, the moon and sun work against each other, resulting in smaller tides (neap tides).

result is tides that are not as high, called neap tides.

Another tidal period comes from the fact that the moon's orbit

around the Earth is not a perfect circle, but is an ellipse. Thus the moon moves closest to the Earth (called perigee) and then to a point



farthest away (called apogee) and then to the closest point again in the orbit, the whole cycle taking 25.5 days. The tides will be larger when the moon is closest to the Earth (perigean tides) and smaller when the moon is farthest from the Earth (apogean tides). The period of this elliptical tidal constituent (called N2) is 12.66 hours, and it is a little trickier to understand where this number comes from. If two waves are added together, one with a larger amplitude and a period of 12.42 hours and one with a smaller amplitude and a period of 12.66 hours, the result will be a wave with a 12.42-hour period that slowly varies in amplitude over a 25.5-day period. In order words, one can represent the variation in tide range due to the changing distance of the moon from the Earth by simply adding a wave with 12.66-hour period to the

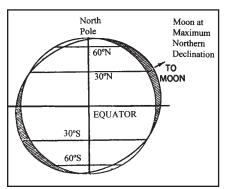


Figure 5. When the moon is at maximum declination north or south of the equator, the tidal bulge also shifts north or south. When this happens, certain locations on the Earth would rotate under only one high water bulge. principal lunar wave with period of 12.42 hours. We can use Figure 4 to illustrate this, if, in that figure, we replace S2 with N2, spring tide with perigean tide, and neap tide with apogean tide. The difference is that with the M2 plus S2 case there really are two distinct effects being added, but in the case of the changing distance between the moon and Earth, this directly varies the amplitude of the tide; and N2 is merely a convenient way (in combination with M2) to represent this variation of amplitude.

There are many other variations in the moon's orbit, the Earth's rotation, and the Earth's orbit about the sun, and these all can be represented by other tidal constituents with appropriate periods to represent the various affects on the tide's amplitude. I will mention only two others, because at some locations on the Earth they can lead to (with some help from hydrodynamics) only one high water per day instead of two. The moon is directly over the Earth's equator only two times a month. Half the time it moves north of the equator, and half the time it moves south of the equator. At the point when the moon is the farthest north of the equator (or farthest south) the bulge is shifted also. In Figure 5, one can see places north of 30°N where the Earth would rotate under only one high water bulge. In the real world, the size of a particular basin would determine whether these diurnal tidal periods would dominate over the semidiurnal periods described above. In many places there are

still two high waters a day, but one is larger than the other (and likewise for the low waters); this is referred to as a mixed tide.

Knowing the periods of these and other smaller tidal constituents, which are derived from the relative astronomical motions of the Earth, moon, and sun, one can analyze a data series of water level observations from a particular location. The result of such a harmonic analysis is an amplitude and phase for each of these tidal constituents, which represent how large each effect is at that particular location, and when in time the peak of each effect will take place [for example, relative to when the moon passes over (transits) that location]. The hydrodynamics affect both the amplitude and phase (timing) of each tidal constituent, but we really don't need to know the details of how it happened, only that it did happen. And, as long as the hydrodynamics stay the same, the tide predictions from these calculated harmonic constants (the amplitudes and phases) will be accurate. The hydrodynamics will stay the same as long as the length and depth of the basin stays the same. For small bays, shoaling or dredging can change the hydrodynamics and thus change the tide range and times of high and low waters.

The method of harmonic analysis was first invented by Sir William Thomson (Lord Kelvin) in 1867 and later refined by George



Darwin (son of Charles Darwin). To carry out a tide prediction in that era, long before computers, machines were built with gears and pulleys connected by a wire to a pen. Each tidal constituent had a different size rotating gear and a pin and yoke system connected to a pulley (see Figure 6). The pin and yoke system turned the rotating motion of the gear into a vertical up and down motion of the pulley, which moved the wire over it and thus moved the pen up and down on a roll of moving paper. The wire ran over a number of pulleys so all the constituent effects could be added together. The first tide predicting machine was a wooden model built for Kelvin in 1872, but later models were huge brass machines with dozens of finely made gears and

pulleys. The first one built in the U.S. was by William Ferrel in 1885.

Prior to the use of harmonic analysis, there were other less sophisticated methods based upon recognized relationships between the tides and the movements of the moon and sun. For example, for a particular place, high tide might occur a certain number of hours after the moon was directly overhead, and the highest (spring) tide might occur a certain number of days after full moon or after new moon. In many of the early maritime nations, tide prediction schemes were treasured family secrets passed on to the next generation. One of the earliest tide tables discovered was for London Bridge in the early 1200s.

The earliest recognition of the connection between the tides and

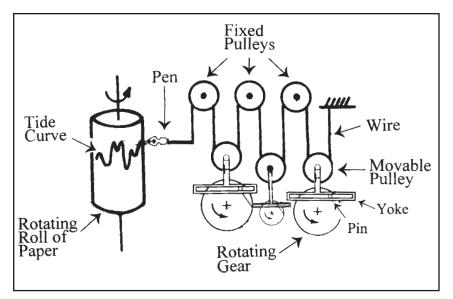


Figure 6. A schematic of an early tide prediction machine. Each gear and pulley combination represented one tidal constituent. The wire running over every pulley summed the motions and moved a pen on a moving roll of paper to draw a tide curve.

the moon appears to be by a Greek geographer, Pytheas of Massilia, around 325 B.C. Pytheas had traveled from his home in the Mediterranean Sea, which does not have a noticeable tide, to the British Isles, where he observed significant tides and even tried to measure them. Other Greek and Roman thinkers went on to describe many patterns in the tides and their similarity to motions of the moon and sun. Yet no one could come up with an explanation of how the moon and sun actually caused the tide. They were especially confused by there being two high waters a day, one of those occurring in the day when the moon was nowhere to be seen. A variety of strange ideas were proposed. Some regarded the Earth as an animal and attributed the tides to its respiration or to its alternate drinking in and spouting out of water. Others attributed it to the heat of the sun or to river discharges or to winds caused by the sun or moon striking the water. Even those that believed that the moon had to be the cause did not know how. In 1609, Kepler proposed that the tides were due to the gravitational attraction of the moon, but he seemed to think that the second high tide was due to the waters rushing back after the moon had pulled them westward, where they had hit a continent and were freed from the moon's pull as it continued around to the other side of the Earth. It was not until 1687 that Newton, in his book Principia, finally explained the cause of the tides, including the reason for two high waters per day.ْ



Marine Familiarization Float on Board the S/S ARCO FAIRBANKS—January 16-21, 1998

Dave Hefner, Marine Forecaster Fairbanks, Alaska

The S/S ARCO FAIR-BANKS was built by Bethlehem Steel in 1974. The ship is 880 feet long, and on this trip was carrying about 800,000 barrels of oil. This was trip number 556 for the ship. A typical journey of this type from Valdez, Alaska, to Cherry Point, Washington, can be completed in about three and one-half days with good sea conditions. However, this trip took just over five days, as we encountered rough weather and sea conditions along the way.

My trip began at 0400 from Valdez on Friday, January 16, 1998. The weather was beautiful with partly cloudy skies and plenty of stars out. The area was in a typical winter pattern of high pressure over the interior, providing some cold northeast winds.

With a complement of escort vessels, and a harbor pilot on board, we headed out through the Valdez Narrows into Prince William Sound. With the slower speed limits in the sound, we did not reach Hinchinbrook entrance to the Gulf of Alaska until noon on Friday.

The S/S ARCO FAIRBANKS receives marine facsimile data from both Kodiak and Point Reyes. From Kodiak, they receive the surface analysis and a 36-hour surface forecast, both prepared by the Anchorage forecast office. From Point Reyes, they receive a North Pacific surface analysis (from Japan to California), and a 12- and 24-hour forecast of winds and seas. These charts are all prepared by the National Centers for Environmental Prediction (NCEP), Marine Prediction Center (MPC). They also have access to marine text forecasts via **INMARSAT-C SafetyNET.**

Second Mate Statler spent quite a bit of time with me talking about weather. He has quite an interest in weather and considers himself an amateur observer. He was quite knowledgeable of general weather conditions. He said the ship takes an 18Z observation everyday. Their observation equipment consists of a barometer, barograph, thermometers for both air temperature and wet-bulb temperature, and a weather vane and cup anemometer.

Twenty-four hours into the trip, we started hitting swells of 10 to 15 feet. These were obviously swells generated by a distant storm, as we were under partly cloudy skies, with just a hint of layered clouds to the far south. Winds were only 15 to 20 kts. For a while, the swells were hitting us head on, with beautiful displays of water spraying high into the air off the bow. But soon the swells started to hit us at a bit of an angle and the water really started to wash over the main deck. By the time we reached about 55 north



Fam Float Continued from Page 28

latitude, we hit the back side of a strong storm, and winds increased northwest to 50 kts. The seas became quite chaotic, increasing to about 15 to 20 feet. In addition to the seas washing across the deck, we were receiving quite a bit of sea spray, even up to the windows on the bridge.

The normal cruising speed for this tanker is around 15 kts. For most of Saturday and Sunday we had only been traveling between 5 and 10 kts, putting us quite a bit



Photo of inbound tanker in Prince William Sound heading for Valdez to pick up a load of crude oil. Picture taken from the bridge of the outbound S/S ARCO FAIRBANKS.



Photo taken from the bridge of the S/S ARCO FAIRBANKS during a storm in the North Pacific en route to Cherry Point, Washington.

behind schedule. By 1000 Sunday, we were only abreast of the northern Queen Charlotte Islands, which is a little short of half way to Cherry Point, Washington. The seas did begin to smooth out, though swells remained 10 to 15 feet. By Monday evening we were only about 150 miles from Port Angeles.

We reached the Straits of Juan de Fuca Tuesday evening. We made a quick stop to pick up the harbor pilot near Port Angeles.

We reached Cherry Point at 0600 Wednesday. Cherry Point is very remote, located on the Washington coast north of Bellingham, and only about 10 miles from the Canadian border. The facilities are located out from moderately sized cliffs, and pipes carry the oil to a refinery at least one-half mile inland. There are two other unloading piers in the area, both being about one-half mile apart. One pier was for unloading bulk cargo, and the other one was for unloading oil. It takes about 24 to 28 hours to unload one of these tankers. Some of the crew told me that the return trip back to Valdez becomes significantly rougher given the same sea conditions, due to riding so much higher out of the water.

I truly enjoyed the trip as it was a real learning experience for me to see how marine conditions can vary on the open sea, especially the north Pacific. I appreciated the opportunity to sail with the crew of the S/S ARCO FAIRBANKS on this trip.↓

National Data Buoy Center



Northeast Pacific Cooperative Drifter Program

Michael K. Burdette National Data Buoy Center

nited States and Canadian forecasters are continually challenged in their efforts to prepare accurate forecasts for the coastal areas of the Northeast Pacific. The Gulf of Alaska and the North Pacific are well known as areas for development and intensification of major storm systems which pose a moderate to severe threat to the coastal and land areas of the U.S. and Canada. Although the Northeast Pacific is well served by U.S. and Canadian moored buoys and Voluntary Observing Ships, large expanses of ocean still exist where little meteorological information is available to forecasters.

This noted lack of meteorological observations, along with the

associated risk, was severely felt on October 11, 1984, when an under-forecasted, rapidly deepening storm, a "marine bomb," struck the West Coast of Canada. resulting in the loss of seven fishing vessels and five lives. Subsequent investigation into the incident, known as the "Le Blonde Report," highlighted the importance of understanding the physics of rapidly deepening storms, and developing methods for early detection. One action addressing requirements identified in the report was to supplement the existing moored buoy networks on the west coast with drifting buoys that could measure needed parameters such as wind speed and direction, pressure, and sea state, as future developments allowed.

Since that time, Environment Canada has attempted to maintain a network of 10-12 drifting buoys in the Northeast Pacific as an early warning network. The National Data Buoy Center (NDBC) has also deployed a few drifters in the area for other unrelated projects. Over the years, however, it has been difficult for Environment Canada to maintain the network with little or no assistance.

In 1997, the Atmospheric Environment Branch of Environment Canada contacted NDBC, recommending a joint effort to deploy and maintain a drifter array for three years. The resulting network would be larger, more reliable, and



Drifter Program

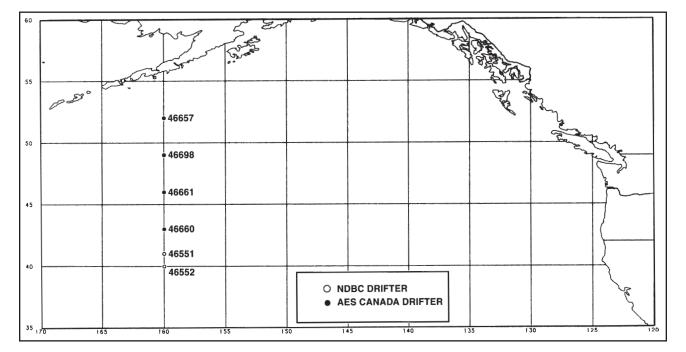
Continued from Page 30

more valuable than either could support individually.

In September 1998, the first six deployments were successfully made. Drifters measuring wind speed and direction, barometric pressure, air temperature, sea temperature, and location were placed along 160W longitude, at 40N, 41N, 43N, 46N, 49N, and 52N latitudes. The buoys are expected to slowly drift towards the west coast of the U.S. and Canada over the next two years. They will report through the Polar Orbiting Environmental Satellites, with data being distributed through Service Argos to the **Global Telecommunications** System. Data will be available to all west coast forecasters on the SSVX08 header. Marine interests should note that the data will also be plotted on standard National Centers for Environmental Prediction (NCEP) Surface Analysis Charts. One important point to be kept in mind when analyzing the data is that the winds are measured at one meter above the sea

surface and contain no adjustment to the standard 10-meter observation height. If not adjusted to 10meter height for use, the data will show a low wind speed bias.

NDBC and Environment Canada are expecting to add additional buoys to the array over the next two years. As current buoys drift slowly towards the coastlines of the U.S. and Canada, additional buoys will be deployed behind them. The result will be a comprehensive buoy array stretching from 160W toward the coastlines in 1999 and 2000.↓



Under the Northeast Pacific Cooperative Drifter Program, six drifting buoys were deployed in September 1998. This is a joint U.S. and Canadian effort. More buoys will be depoloyed over the next two years.



Marine Weather Review

Marine Weather Review North Atlantic Area April—July 1998

George P. Bancroft Meteorologist Marine Prediction Center

ike the North Pacific, the North Atlantic experienced its most active weather early in April. A series of frontal waves moved east or southeast from near the Canadian Maritimes, into the base of a mean upper low (trough) southeast of Greenland and amplified. The strongest of these became an intense storm in the eastern Atlantic, dropping 31 mb in 24 hours from 12Z April 1 to 12Z April 2, therefore qualifying as a meteorological "bomb" (see Figure 1). In the second panel or part of Figure 1, the storm has almost finished deepening, and actually bottomed out at 954 mb at 18Z April 2. This was the most intense storm in the North Atlantic during this April to July period. Note the 60 kt west wind southwest of the center. It is conceivable that this storm produced

hurricane force winds in the strongest portion of the storm. The third panel of Figure 1 shows the storm slowing. The system subsequently became stationary over Great Britain, increasing in size and dominating much of the eastern North Atlantic until April 8. This storm developed seas of 16 ft or higher from Great Britain south to near 40N in the eastern North Atlantic, with a maximum of 43 ft (13 meters) in the Bay of Biscay on April 3.

Figure 1 also shows a change in the upper air pattern in the western Atlantic to a trough near the U.S. east coast which continued into June, supporting a series of lows moving off the east coast, while a ridge developed in the eastern North Atlantic. Split flow over the western North Atlantic and parts of North America was apparent during this period, with separate northern and southern jet streams, perhaps the remnants of El Niño. This also led to cutoff lows at southern latitudes. Figure 2 is an example from this period, showing a separate 500 mb northern stream sending short wave troughs east and northeast toward the Greenland area, with associated surface development. A low is moving off the east coast and a cutoff low is shown forming near 33N 35W, with developing gale conditions. East coast low pressure developments beginning late in April remained below storm strength. However, one longlasting low, cut off at southern latitudes, off the Carolinas on May 11 remained for several days, resulting in a large area of north-

Marine Weather Review

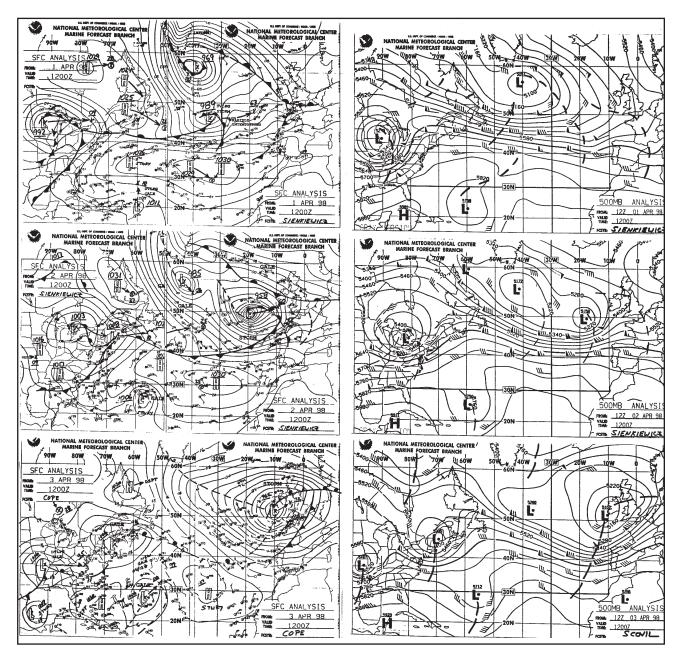


Figure 1. Three-panel display of surface and 500-mb analysis charts produced by the MPC for the dates April 1, 2, and 3, valid at 12Z, showing development of the most intense storm of the April to July 1998 period.

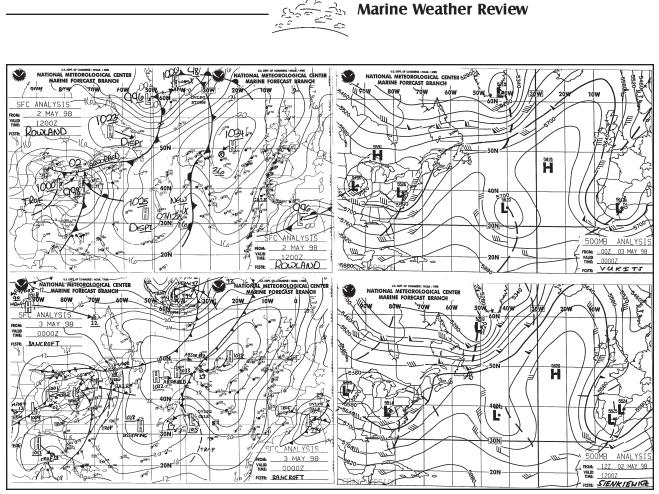


Figure 2. Two-panel display of surface analysis and corresponding 500-mb charts for 12Z May 2 and 00Z May 3, 1998, showing "split flow."

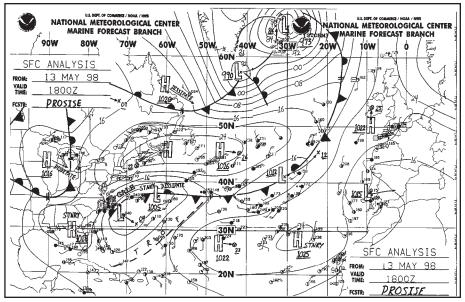


Figure 3. Surface analysis for 18Z May 13, 1998, showing a large cutoff low with gale winds off the east coast of the U.S.



North Atlantic Area Continued from Page 32

east gales over the western and northern offshore waters (Figure 3). Highest reported seas were 16 to 23 ft (5 to 7 meters). This sytem started to weaken on the 15th, but took until the 18th of May to move out and pass east of Newfoundland.

By early June, a blocking area of higher pressure in the Greenland area resulted in slow moving systems out of the northeastern U.S. to the Canadian Maritimes with winds of gale strength or less. One of these moved slowly from New England on June 3 as a complex gale, taking a week to reach Great Britain. The blocking receded north by the middle of June, allowing systems to turn north toward the Labrador Sea. The strongest of these moved off the New England coast on June 27 and intensified. Figure 4 depicts this development over a period of 30 hours to a mature system with strong gales reported around the south, west, and north sides at 06Z June 29. This was the system closest to being a storm in MPC's portion of the North Atlantic during the June to July period, a time when cyclonic activity is approaching a minimum for the year.

Reference

Joe Sienkiewicz and Lee Chesneau, *Mariner's Guide to the* 500-Millibar Chart (Mariners Weather Log, Winter 1995).↓

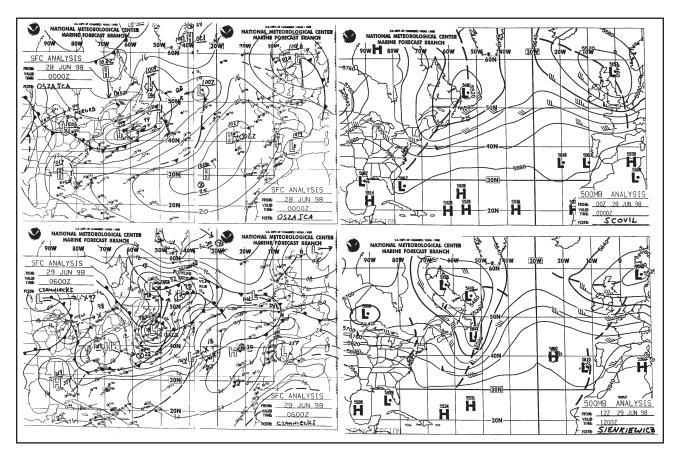
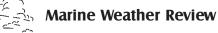



Figure 4. Two-panel display of surface and 500-mb analysis charts showing the development of a strong gale of June 28 at 00Z to June 29 at 06Z. The analysis time of 06Z was chosen for the second-panel surface analysis to show the system at maximum development.



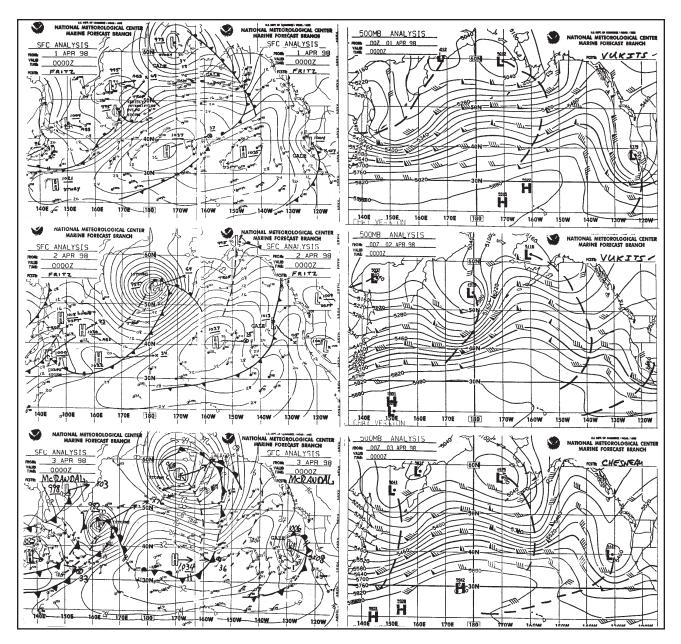
Marine Weather Review North Pacific Area April—July 1998

George P. Bancroft Meteorologist Marine Prediction Center

he weather pattern over the North Pacific was unusually active in April and May, with developing lows frequently tracking from near Japan to the Bering Sea, with some of these passing or redeveloping south of the Alaska Peninsula. April began with a weakening gale, formerly a storm, in the northern Bering Sea, with residual swells reported in the 20 to 32 ft range (6 to 10 meters) around the eastern Aleutians both on the North Pacific and Bering sides. The ships at 54N 170W and 54N 163W both reported 32 ft seas (10 meters) and west winds of 40 kt. This system was soon replaced by a rapidly intensifying developing storm, depicted in the first panel




GMS infrared satellite image of Bering Sea storm of April 9-10, 1998. Note the broad frontal cloud band with high (cold) tops northwest, north, and east of the storm center. The storm was near maximum intensity and centered near 58N 177W with 956 mb central pressure at the time of the image (2345 UTC 09 April 1998).



274


Figure 1. Three-panel display of surface and 500-mb analysis charts produced by MPC for the dates April 1, 2, and 3, 1998, with valid time 00Z.





24

Figure 2. Three-panel display of surface and 500-mb analysis charts produced by MPC for the dated April 8, 9, and 10, 1998, with valid time 00Z. The 500-mb chart valid for 00Z April 8 is a 12-hour forecast from a computer model used in this case in lieu of a 500-mb.



· · · ·

Figure 3. Three-panel display of surface and 500-mb analysis charts produced by the MPC for the dates April 15, 16, and 17, 1998, with valid time 00Z.



North Pacific Area Continued from Page 36

of Figure 1, approaching the western Aleutians at the start of April. The second two panels of Figure 1 show intensification of a 500 mb low. Storm force winds were observed by 12Z April 1 ahead of the front south of the center near 50N 173E. Central pressure dropped from 995 mb at 00Z April 1 to 955 mb at 00Z April 2, bottoming out at 954 mb at 06Z April 2, with the center moving through the southern Bering Sea. A southwest wind of 60 kt was observed southeast of the center at 53N 176W along with 43 ft seas (13 meters). Note

the ship reports in the third panel of Figure 1 with 45 to 60 kt in the southern Bering Sea at 00Z April 3. The ship at 54N 174W reported west winds 60 kt and also reported the highest seas in this event, 56 ft (17 meters). At 00Z April 2, buoy 46035 56N 178W reported an 8minute average wind of NE 45 kt. By 00Z April 3, gale force winds and seas to 23 ft (7 meters) extended down to 42N south of the eastern Aleutians as this system started to weaken in the southeast Bering Sea.

A similar rapid development in the western Pacific occurred on April 8-10 as depicted in Figure 2. A

storm developed 18 hours later near 50N 167E at 978 mb with a ship reporting NW 55 kt winds and 30 ft seas (9 meters) southwest of the center at 48N 163E (not shown). The storm center moved northeast and deepened to 958 mb by 18Z April 9. Winds of 45 to 60 kt and 33 to 50 ft seas (10 to 15 meters) were reported from ships around the central and eastern Aleutians and southwest Gulf of Alaska on April 9. The third panel of Figure 2 shows the system near maximum intensity at 00Z April 10. By 18Z April 10, the system was weakening to a

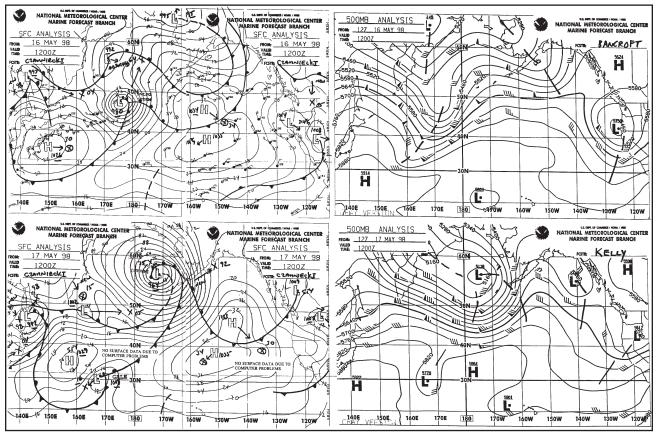


Figure 4. Two-panel display of surface and 500-mb analysis charts valid May 16 and 17, 1998, at 12Z.



North Pacific Area Continued from Page 40

gale in the northern Bering Sea, but a ship south of the center was still reporting a SW wind of 45 kt and 52 ft seas (16 meters).

In mid-April the only storm of the month to move into the northeast Pacific and pass south of the eastern Aleutians developed from a frontal wave south of the western Aleutians on the 14th near 47N 174E. The storm developed rapidly by 18Z on the 15th near 47N 169W, with a pressure of 975 mb. Figure 3 shows this development. At 00Z April 17, ship reports show winds of 45 to 55 kt south of the center, and seas were 23 to 36 ft (7 to 11 meters). The lowest pressure was 958 mb six hours before map time of the third panel of Figure 3. The center then drifted northeast into the Gulf of Alaska and weakened on the 18th, while secondary development on a front southwest of the old system subsequently spun up another storm near 48N 145W, although not as strong (976 mb at 06Z April 20).

Subsequent storm development occurred in the northwest Pacific late in April and into May, with systems tracking northeast into the Bering Sea. The strongest of these is shown in Figure 4 as northern and southern systems combine to form a storm, unusually intense for May, in the southeast Bering Sea by 12Z on May 17. Ship reports showed 50 kt winds near the eastern Aleutians at 00Z May 17 (not shown) and seas up to 25 ft (8 meters) in the eastern Bering Sea on May 17th and 18th. This was the last system of the 1997-98 fall-winter-spring period with storm force winds in MPC's North Pacific area.

In June, lows tracked east along the latitude of Japan then turned northeast toward the eastern Aleutians and western Gulf of Alaska, blocked by an upper ridge over the eastern Pacific. The strongest of these intensified to 975 mb as it moved north to the Alaska Peninsula and developed winds of 35 to 45 kt and seas 20 to 25 ft (6 to 8 meters) on June 7-8. See Figure 5. The north portion of

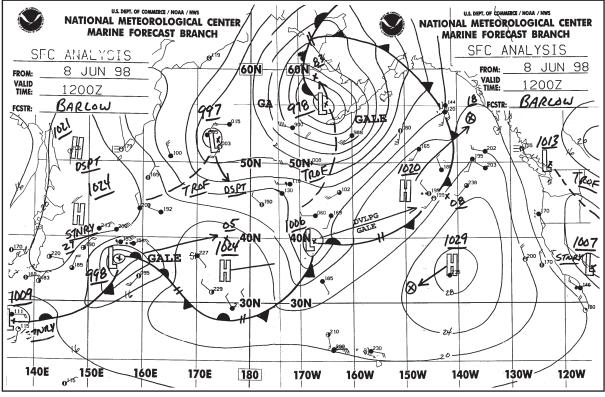


Figure 5. Surface analysis valid at 12Z June 8, 1998.



North Pacific Area Continued from Page 41

the upper ridge weakened in mid-June, allowing lows to move into the eastern Gulf of Alaska. By June's end, cyclonic activity weakened and much of the North Pacific was dominated by high pressure.

In July, the eastern Pacific ridge shifted west and allowed the westerlies to shift unusually far south for July off the west coast of North America. A series of lows moved from well west of northern California to the coast near Vancouver Island. The first panel of Figure 6 shows the pattern, a deep trough aloft over the northeast Pacific. The strong short wave trough approaching the coast is associated with the gale center approaching the British Columbia coast (second panel of Figure 6) with 40 kt south winds reported in the Vancouver Island and Washington offshore waters. Around this time, another deep upper trough was near Japan and supported the development of the deepest low of July on a front off Japan. The low deepened briefly to 984 mb when over the warm Kuroshio Current (third panel of Figure 6) before moving north toward the Kamchatka Peninsula and weakening.

Reference

Joe Sienkiewicz and Lee Chesneau, *Mariner's Guide to the* 500-Millibar Chart (Mariners Weather Log, Winter 1995).↓

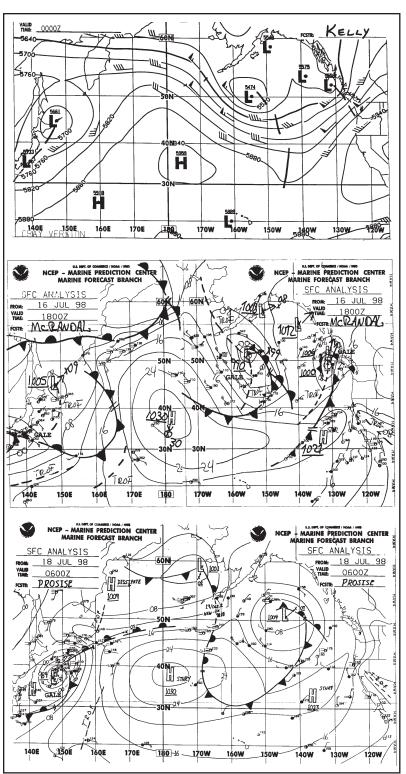


Figure 6. A 500-mb analysis valid at 00Z July 17, 1998, plus a surface analysis valid six hours prior to this time, and a third chart which is a surface analysis valid at 06Z July 18, 1998, showing significant July weather events.

Marine Weather Review Tropical Atlantic and Tropical East Pacific Areas May—August 1998

Dr. Jack Beven Andrew R. Shashy Tropical Prediction Center Tropical Analysis and Forecast Branch Miami, Florida

I. Introduction

A combination of a waning El Niño and the normal northward movement of the jet stream ended the series of strong winter storms in the TPC area. The Atlantic and Eastern Pacific Hurricane seasons both started slowly; however, by the end of August, both basins were showing near normal activity.

II. Ship Encounters with Tropical Cyclones

Ships generally avoid tropical cyclones, especially the central core region. Forecasts and warnings transmitted by radio facsimile and the International SafetyNET service usually enable ships to take evasive action long before encountering the storms. However, ships occasionally wind up in the core of a tropical cyclone. The greatest example of this occurred on 18 August 1927, when a ship measured an 887 mb pressure in a western Pacific typhoon. This is apparently a record low pressure measured by a ship. All lower pressures in tropical cyclones have been measured by reconnaissance aircraft.

A more recent example was on 6-7 September 1995, when the TEAL ARROW sailed into the eye of Atlantic Hurricane Luis. The ship reported a minimum pressure of 942 mb at 1800 UTC 6 September, which was very close to that reported by aircraft. It estimated 125 kt wind gusts and 50 ft seas as it passed through the eyewall.

Another example occurred on 25 August 1998, when the BRITISH HAWK sailed through the center of Hurricane Bonnie (Table 1). The ship reported maximum sustained winds of 75 kt at 1200 UTC, with a minimum pressure of 965.8 mb three hours later. The data suggest the ship was inside Bonnie's large and poorly defined eye. However, no maximum wind or minimum pressure data is available between the observations. Maximum combined seas reported by the ship were 33 ft at 1800 UTC.

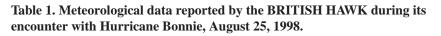
If a ship does encounter the core of a tropical cyclone, the crew should try to document the encounter as best as possible. The TPC normally asks for three hourly ship reports within 300 nm of a tropical cyclone. However, a ship in the core should try to report every hour to provide the TPC (or other warning centers) with the best possible information. Peak conditions between reports



Time (UTC)	Lat. (^o N)	Lon. (^o W)	Wind Dir./ Speed (kt)	Pressure (mb)
0900	29.7	74.7	050/60	997.7
1200	29.7	74.9	060/75	980.3
1500	29.2	75.3	290/50	965.8
1800	29.1	74.9	200/70	991.0
2100	29.3	74.2	180/50	1001.9

Tropical Prediction Center Continued from Page 43

should be noted in plain language remarks whenever possible. If such observations are not possible, the ships' Captain or weather observer could mail the TPC (or other warning centers) a log of the observations after the fact. This would prove useful in the TPC's post-analysis of the storm.



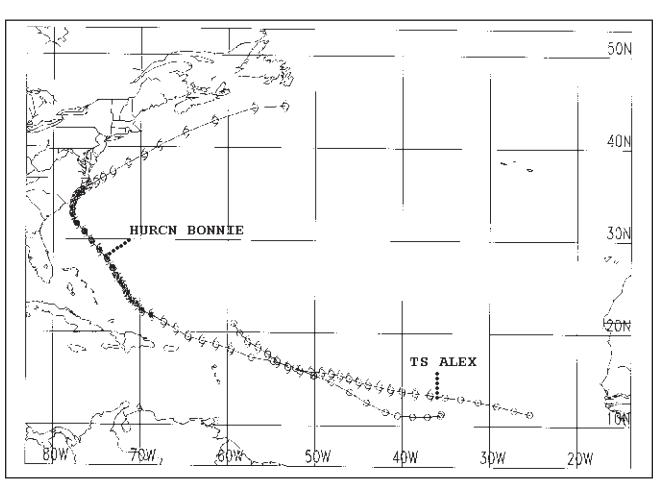


Figure 1. Preliminary tracks for Tropical Storm Alex and Hurricane Bonnie. Open circles represent tropical disturbance or tropical depression phase. Open symbols are tropical storm phase, while shaded symbols are hurricane phase.



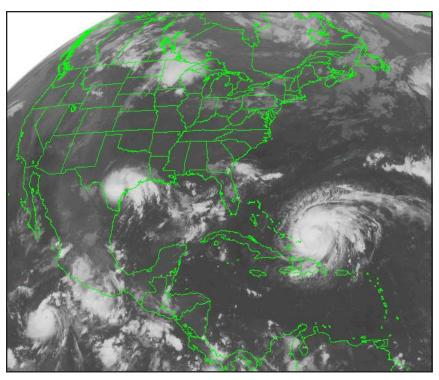


Figure 2. GOES-8 infrared image at 1215 UTC 22 August. Hurricane Bonnie is near the southeastern Bahamas, while Tropical Storm charley is making landfall in Texas. Hurricane Howard is intensifying in the Pacific. Image courtesy of the National Climatic Data Center.

Tropical Prediction Center *Continued from Page 44*

III. Significant Weather of the Period

<u>A. Tropical Cyclones</u>: The Atlantic produced two hurricanes and three other tropical storms during the May-August period, with the third storm (Earl) reaching hurricane strength in September. The Eastern Pacific produced eight named storms, of which five reached hurricane strength. There was also one Eastern Pacific tropical depression.

All information on the storms is preliminary and all times are UTC.

1. Atlantic

Tropical Storm Alex: A tropical wave moved off the African coast on 26 July (Figure 1). It became Tropical Depression One near 12N 27W the next day. Moving generally west, the cyclone reached tropical storm strength early on 29 July. Alex continued generally west through 31 July, then turned west-northwest on 1 August. An unfavorable environment limited strengthening, and Alex reached a peak intensity of 45 kt during the 30 July-1 August period. Steady weakening then occurred, and Alex dissipated near 21N 60W late on 2 August.

Alex never affected land during its life, and most ships avoided the cyclone. However, ship FNPH (FORT DESAIX) reported 64 kt winds (believed to be convective gusts) north of the center at 1800 UTC 1 August. Ships ELLE9 (CAPE HORN), 3ENX9 (ROYAL STAR), and ELVV2 (name unknown) encountered Alex just as it was developing, and their observations were invaluable in determining that a depression had formed.

Hurricane Bonnie: A large tropical wave gradually organized over the eastern and central tropical Atlantic in mid-July. It became Tropical Depression Two near 16N 51W on 19 August (Figure 1). Moving rapidly westnorthwest, the system reached tropical storm strength just northeast of the Leeward Islands on 20 August. Bonnie continued a slower west-northwest track on 21-22 August, with the storm reaching hurricane strength on 22 August (Figure 2). The hurricane slowed to an erratic northwest drift on 23-24 August while just east of the Bahama Islands. It reached its peak intensity of 100 kt on 24 August and maintained this intensity until it made landfall. A north-northwest motion developed on 25 August, with a turn to the north on 26 August. This brought Bonnie's center to the North Carolina coast at Cape Fear late on 26 August.

Bonnie slowed again as it made landfall and turned northeast. It



Tropical Prediction Center Continued from Page 45

was not until early on 28 August that the center moved back into the Atlantic near Manteo, North Carolina. Bonnie weakened to a tropical storm over land, but regained minimal hurricane strength as it moved offshore. Slow weakening occurred as Bonnie moved generally northeast, with the storm passing just south of Sable Island early on 30 August. Bonnie became extratropical later that day near 45N 52W.

Bonnie's large circulation affected the Leeward Islands, the Virgin Islands, Puerto Rico, the Bahamas, and the eastern parts of North and South Carolina. It also affected many ships, buoys, and automated stations besides the BRITISH HAWK. The Coastal Marine Automated Network (C-MAN) station at Frying Pan Shoals, North Carolina, reported a 10minute average wind of 76 kt, with a gust to 90 kt between 2000-2100 UTC 26 August. The station reported a minimum pressure of 964.6 mb at 1700 UTC. The SABRINA reported 60 kt winds with 75 kt gusts on 26 August, along with 23-26 ft seas. An oil rig near Sable Island reported 65 kt winds above the surface at 0300 UTC 30 August. Finally, a reconnaissance plane reported a 954 mb central pressure at 0151 UTC 24 August.

Bonnie is blamed for three deaths at this time. Damage figures are still incomplete, but may be in the hundreds of millions of dollars. Bonnie was one of the most researched hurricanes in history. Five NOAA and NASA research planes flew experimental missions in and around the storm. They were aided by the NASA Tropical Rainfall Measuring Mission (TRMM) satellite.

Tropical Storm Charley: A tropical wave accompanied by a broad area of low pressure moved into the southeast Gulf of Mexico on 19 August. The low moved west-northwest and organized into a tropical depression near 26N 95W on 21 August (Figure 3). The depression continued westnorthwest and became Tropical Storm Charley later that day. Charley steadily strengthened to a peak intensity of 50 kt as it made landfall on 22 August just north of Port Arkansas, Texas (Figure 2). The storm turned west and weakened to a low pressure area over south Texas later that day. While this was the end of Charley as a tropical cyclone, the remnant low continued to spread heavy rain through south Texas, causing severe flooding in Del Rio and elsewhere along the Rio Grande.

Oil Rig K7R8 reported 40 kt winds with gusts to 50 kt above the surface at 1647 UTC 21 August. Several additional reports of 40-60 kt gusts were received from the middle and upper Texas coast. Rockport, Texas, reported a 1000.7 mb pressure at 1053 UTC 22 August. There are no known ship reports of tropical stormforce winds.

Charley is blamed for 21 deaths, mainly due to the severe flooding around Del Rio.

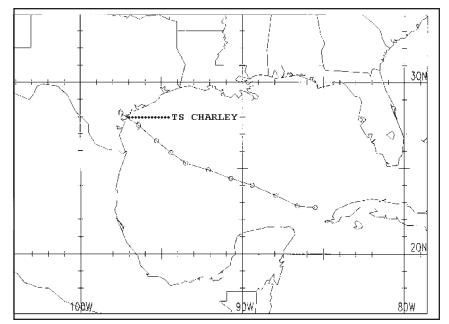


Figure 3. Preliminary track for Tropical Storm Charley. Open circles represent tropical disturbance or tropical depression phase. Open symbols represent tropical storm phase.

Tropical Prediction Center Continued from Page 46

Hurricane Danielle: A tropical wave over the eastern Atlantic organized into Tropical Depression Four near 14N 37W on 24 August. The cyclone moved steadily west-northwest through 29 August. The depression reached tropical storm strength later on 24 August and hurricane strength the next day. A peak intensity of 90 kt was estimated from satellite imagery on 26 August. Danielle slowly weakened to a minimal hurricane by 30 August due to a combination of unfavorable upper level winds and cold water left in the wake of Bonnie. Later on 30-31 August, Danielle gradually turned from a west-northwest to north-northeast track and re-intensified. At this time the storm was between the southeast United States and Bermuda (Figure 4).

Danielle was a smaller storm than its predecessor Bonnie, and ships generally avoided it during this period. The ship P3ZH4 (HYUNDAI TAKOMA) reported 35 kt winds at 0600 UTC 31 August.

Hurricane Earl: A tropical wave that moved off the African coast in mid-August moved into the southwest Gulf of Mexico on 30 August. An associated broad low pressure system organized into Tropical Depression Five near 22N 94W on 31 August, and became Tropical Storm Earl later that day (Figure 4).




Figure 4. GOES-8 visible image at 1815 UTC 31 August. Hurricane Danielle is off the southeast U.S. coast. Tropical Storm Earl is developing over the Gulf of Mexico. The cyclone forming south of Baja, California, would become Hurricane Isis in September. Image courtesy of the National Climatic Data Center.

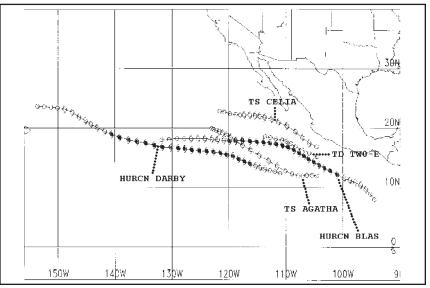


Figure 5. Preliminary tracks for Tropical Storm Agatha, Tropical Depression Two-E, Hurricane Blas, Tropical Storm Celia, and Hurricane Darby. Open circles represent tropical disturbance or tropical depression phase. Open symbols are tropical storm phase, while shaded symbols are hurricane phase.



Tropical Prediction Center

Continued from Page 47

2. Eastern Pacific

Tropical Storm Agatha: A

tropical wave crossed Central America on 7-8 June. This system slowly organized into Tropical Depression One-E near 12N 105W on 11 June (Figure 5). Further strengthening was slow, and the cyclone did not reach tropical storm strength until 13 June. Agatha reached a peak intensity of 55 kt on 14 June, then steadily weakened until it dissipated near 20N 123W on 16 June.

Agatha was far from land, and no known ships encountered the storm.

Tropical Depression Two-E:

Tropical Depression Two-E formed near 15N 106W on 19 June (Figure 5). The cyclone followed a general west-northwest track until it dissipated near 19N 114W on 22 June. Maximum sustained winds were estimated at 30 kt.

Hurricane Blas: A tropical wave caused increasing convection off the Pacific coast of Central America on 19 June. The activity gradually organized and became Tropical Depression Three-E near 8N 95W early on 22 June (Figure 5). Moving generally westnorthwest to northwest, the cyclone reached tropical storm strength later that day and hurricane strength the next day. Blas continued strengthening to a peak intensity of 120 kt on 25 June. Weakening started on 26 June as Blas turned west, and Blas was downgraded to a tropical storm by 28 June. The cyclone dissipated near 18N 132W on 30 June, with the residual low cloud swirl continuing west to south of the Hawaiian Islands by 5 July.

Ships avoided Blas, so there are no reports of tropical storm-force or greater winds. Blas may have indirectly enhanced rainfall over southern Mexico which led to mudslides that caused four deaths.

Tropical Storm Celia: A tropical wave spawned a tropical disturbance south of the Gulf of Tehuantepec on 13 July. The disturbance tracked west-northwest with little development for the next three days. It became better organized on 17 July, and it became a tropical depression near 17N 105W early that day. The cyclone reached tropical storm strength later that day. Celia turned west on 19 July as it reached a peak intensity of 50 kt. Weakening occurred after that, and Celia dissipated near 23N 122W on 21 July.

Several ships were caught between Celia and the Mexican coast. Ship KGTI (GREEN LAKE) reported 45 kt winds at 1200 UTC 17 July, which was the basis for naming Celia. Ship 4XGX (ZIK ISRAEL) reported 50 kt winds at 1700 UTC that day.

Hurricane Darby: A tropical wave started showing increased organization south of Acapulco on

19 July. Further development was slow, with the disturbance becoming a tropical depression early on 23 July near 12N 111W. This system would follow a general west to west-northwest track during its lifetime. The cyclone reached tropical storm strength later on 23 July and hurricane strength on 24 July. Darby twice reached a peak intensity of 100 kt, first on 25 July then from 26-28 July. The hurricane weakened to a tropical storm as it crossed into the Central Pacific Hurricane Center's area of responsibility on 29 July. Further weakening occurred, and Darby dissipated on 1 August near 24N 154W.

Darby was far from land and no known ships encountered the storm.

Hurricane Estelle: Tropical Depression Six-E formed near 15N 101W on 29 July. The depression moved west and reached tropical storm strength the next day. Estelle reached hurricane strength on 31 July while continuing west through 1 August. A peak intensity of 115 kt and a turn to the west-northwest occurred on 2 August. A turn back to the west took place on 4 August as Estelle weakened to a tropical storm. Estelle weakened to a depression the next day, and the system dissipated over the Central Pacific near 23N 149W on 8 August.

Estelle remained far from land and there are no reports of damage or casualties.



Tropical Prediction Center Continued from Page 48

Tropical Storm Frank: A persistent area of disturbed weather associated with a tropical wave organized into a tropical depression near 17N 112W on 6 August. The depression moved generally north and reached tropical storm strength on 8 August. Frank reached a peak intensity of 40 kt early on 9 August just west of Baja California. The storm weakened and turned northwest later that day. It dissipated near 29N 117W on 10 August.

Ship C6LF9 (DOMINICA) reported 30-35 kt winds on 8-9 August, which was the basis for upgrading the depression to a tropical storm. Frank affected southern and central Baja California and the adjacent Gulf of California with locally gusty winds and heavy rains. There are no reports of damage or casualties at this time.

Hurricane Georgette: Tropical Depression Eight-E formed near 12N 110W on 11 August. Moving west-northwest, the cyclone reached tropical storm strength later that day. Georgette followed a general west-northwest to northwest track for the rest of its life. The storm reached hurricane strength on 12 August and a peak intensity of 100 kt on 14 August. Steady weakening then developed, with Georgette becoming a tropical storm and then a depression on 16 August. The system dissipated early on 17 August near 25N 127W.

Ship KGTI (GREEN LAKE)

reported 35 kt winds at 0600 UTC 14 August. It and several other ships encountered large swells (up to 24 ft) generated by Georgette. There are no reports of damage or casualties at this time.

Hurricane Howard: Tropical Depression Nine-E formed near 11N 97W on 20 August. Moving west-northwest, the cyclone reached both tropical storm and hurricane strength the next day. Howard continued west-northwest as it strengthened to a peak intensity of 130 kt on 23 August. After a slight weakening, Howard reached a secondary peak intensity of 115 kt while turning west on 25 August. The hurricane turned west-northwest and weakened on 27 August. It fell to tropical storm status on 28 August and tropical depression status on 29 August. Howard dissipated on 30 August near 20N 134W.

An unidentified ship reported 40 kt winds and a 1005 mb pressure at 0000 UTC 21 August. There are no reports of damage or casualties at this time.

B. Other Significant Events: A complex low pressure system centered north of the TPC area of responsibility affected the Atlantic north of 25N and west of 50W between 9-16 May. The lows produced 20-30 kt winds and 8-13 ft seas across this region.↓

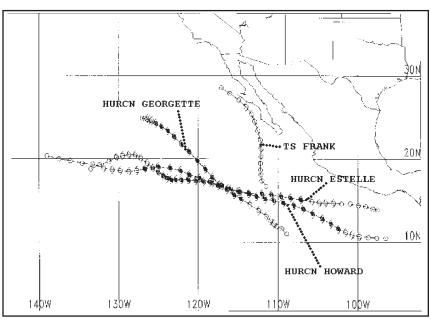
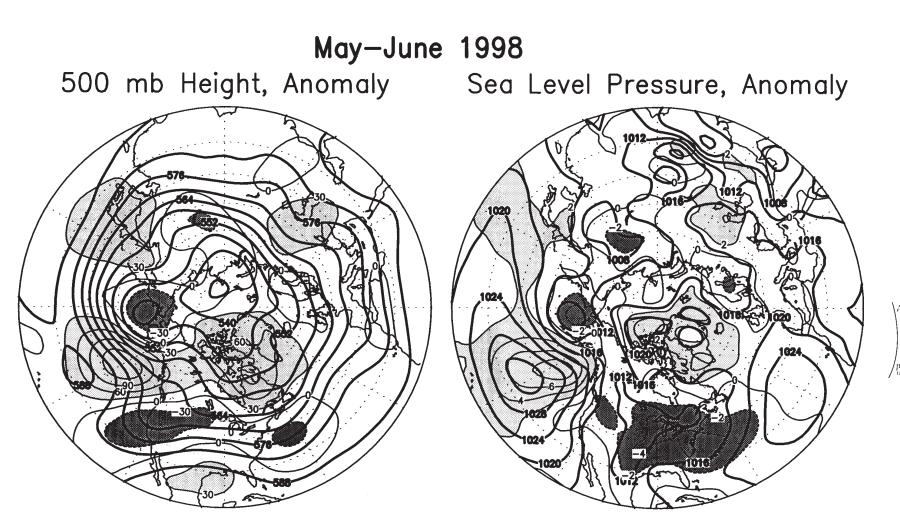
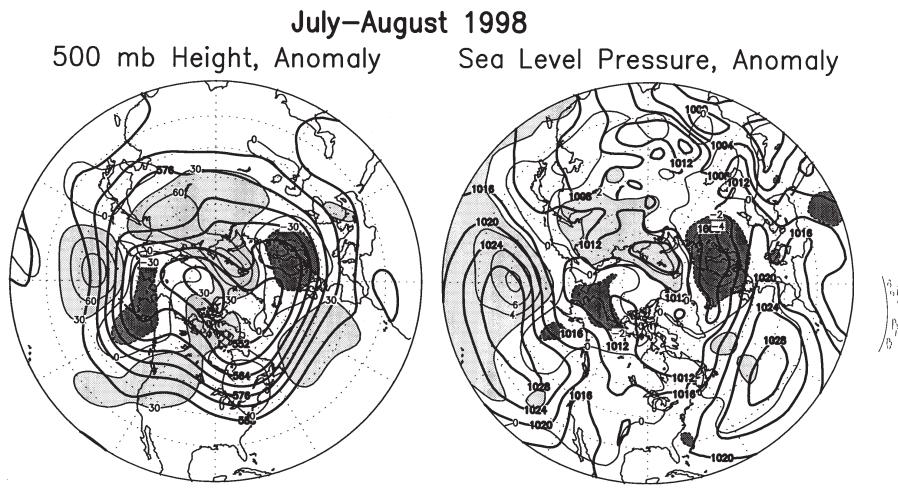


Figure 6. Preliminary tracks for Hurricane Estelle, Tropical Storm Fran, Hurricane Georgette, and Hurricane Howard. Open circles represent tropical disturbance or tropical depression phase. Open symbols are tropical storm phase, while shaded symbols are hurricane phase.



The chart on the left shows the two-month mean 500-mb height contours at 60 m intervals in solid lines, with alternate contours labeled in decameters (dm). Height anomalies are contoured in dashed lines at 30 m intervals. Areas where the mean height anomaly was greater than 30 m above normal have light shading, and areas where the mean height anomaly was more than 30 m below normal have heavy shading

The chart on the right shows the two-month mean sea level pressure at 4-mb intervals in solid lines, labeled in mb. Anomalies of SLP are contoured in dashed lines and labeled at 2-mb intervals, with light shading in areas more than 2 mb above normal, and heavy shading in areas in excess of 2 mb below normal.



The chart on the left shows the two-month mean 500-mb height contours at 60 m intervals in solid lines, with alternate contours labeled in decameters (dm). Height anomalies are contoured in dashed lines at 30 m intervals. Areas where the mean height anomaly was greater than 30 m above normal have light shading, and areas where the mean height anomaly was more than 30 m below normal have heavy shading

The chart on the right shows the two-month mean sea level pressure at 4-mb intervals in solid lines, labeled in mb. Anomalies of SLP are contoured in dashed lines and labeled at 2-mb intervals, with light shading in areas more than 2 mb above normal, and heavy shading in areas in excess of 2 mb below normal.



Voluntary Observing Ship Program

Martin S. Baron National Weather Service Silver Spring, Maryland

NWS Observing Handbook No. 1 to be Updated

We are working to update the 1995 edition of NWS Observing Handbook No. 1, Marine Surface Weather Observations. The revised edition should be ready Fall 1999.

While there have been no code changes since the 1995 edition was published, we are making some corrections and adding new material. As a result of GMDSS implementation, there have been many changes to Shipboard communication methods, so we have rewritten Chapter 3, "Transmitting The Observation." Here are highlights of the changes to be incorporated in the new edition.

<u>Pages 2-7</u> — We have corrected a mistake here: i_w is reported as 3 or 4, not as 03 or 04 as indicated in the August 1995 edition. Under How To Code, the new text will be:

U.S. VOS Program vessels report wind speed in knots. Use 3 when estimating wind speed in knots, or 4 when measuring wind speed with an anemometer in knots.

Some vessels in foreign VOS programs report wind speed in meters per second. These vessels should use 0 when estimating wind speed in meters per second, or 1 when measuring wind speed with an anemometer in meters per second.

Code

Figure

- 0 Wind speed estimated in meters per second
- 1 Wind speed obtained from anemometer in meters per second
- 3 Wind Speed estimated in knots
- 4 Wind Speed obtained from anemometer in knots

<u>Pages 2-40</u> — We have added information on how Great Lakes vessels should report sea level pressure. The text being added is:

For Great Lakes vessels: PMOs in Cleveland and Chicago calibrate your barometers to read sea level pressure using the elevation of Lake Erie in the correction factor. From other Great Lakes, to obtain sea level pressure



Continued from Page 52

you must know the difference in elevation between Lake Erie and the lake your on, and add or subtract a correction.

From Lake Huron or Lake Michigan (both 10 feet above Lake Erie), please add .4 hp to your pressure reading before reporting. For Lake Superior (30 feet above Lake Erie), add 1.1 hp. For Lake Ontario (325 feet below Lake Erie), subtract 12 hp.

<u>Chapter 3, "Transmitting The Observation"</u> — We have rewritten the entire chapter. Highlights from the new chapter include:

STATIONS ACCEPTING VOS WEATHER OBSERVATIONS

Weather observations sent by ships participating in the VOS program are sent at no cost to the ship except as noted.

The stations listed accept weather observations which enter an automated system at National Weather Service headquarters. This system is not intended for other types of messages. To communicate with NWS personnel, see phone numbers and e-mail addresses at the beginning of this manual.

INMARSAT

Follow the instructions with your INMARSAT terminal for sending a telex message. Use the special dialing code 41 (except when using the SEAS/AMVER software in compressed binary format with INMARSAT C), and do not request a confirmation. Here is a typical procedure for using an INMARSAT transceiver:

- 1. Select appropriate Land Earth Station Identity (LES-ID). See the table below.
- 2. Select routine priority.
- 3. Select duplex telex channel.
- 4. Initiate the call. Wait for the GA+ signal.
- 5. Select the dial code for meteorological reports, 41+.
- 6. Upon receipt of our answerback, NWS OBS MHTS, transmit the weather message starting with BBXX and the ship's call sign. The message must be ended with 5 periods. Do not send any preamble.

41 +

```
NWS OBS MHTS
```

BBXX WLXX 29003 99131 70808 41998 60909 10250 2021/ 4011/ 52003 71611 85264 22234 00261 20201 31100 40803.....

The 5 periods indicate the end of the message, and must be included after each report. Do not request a confirmation.

GA+



VOS Program Continued from Page 53

Land-Earth Station Identify (LES-ID) of the U.S. INMARSAT stations Accepting Ships Weather (BBXX) and Oceanographic (JJYY) Reports

		Station ID							
Operator	Service	AOR-W	AOR-E	IOR	POR				
COMSAT	А	01	01	01	01				
COMSAT	В	01	01	01	01				
COMSAT	С	001	101	321	201				
COMSAT	C (AMVER/SEAS)	001	101	321	201				
STRATOS/IDB	A (octal ID)	13-1	13-1	13-1	13-1				
STRATOS/IDB	A (decimal ID)	11-1	11-1	11-1	11-1				
STRATOS/IDB	В	013	013	013	013				

Use abbreviated dialing code 41. **Do not request a confirmation**

If your ship's Inmarsat terminal does not contain a provision for using abbreviated dialing code 41, TELEX address **0023089406** may be used via COMSAT. Please note that the ship will incur telecommunication charges for any messages sent to TELEX address 0023089406 using any Inmarsat earth station other than COMSAT.

Some common mistakes include: (1) failure to end the message with five periods when using INMARSAT A, (2) failure to include BBXX in the message preamble, (3) incorrectly coding the Date, Time, Latitude, Longitude, or quadrant of the globe, (4) requesting a confirmation (which increases cost to NWS).

Using The SEAS/AMVER Software

The National Oceanic and Atmospheric Administration (NOAA) in cooperation with the U.S. Coast Guard Automated Mutual-assistance VEssel Rescue program (AMVER) and COMSAT, has developed a PC software package known as AMVER/SEAS which simplifies the creation of AMVER and meteorological (BBXX) reports. The U.S. Coast Guard is able to accept, at no cost to the ship, AMVER reports transmitted via Inmarsat-C in a compressed binary format, created using the AMVER/SEAS program. Typically, in the past, the cost of transmission for AMVER messages has been assumed by the vessel. When ships participate in both the SEAS and AMVER programs, the position of ship provided in the meteorological report is forwarded to the Coast Guard as a supplementary AMVER position report to maintain a more accurate plot. To obtain the AMVER/SEAS program contact your U.S. PMO or AMVER/SEAS representative listed at the beginning of this handbook.

If using the NOAA AMVER/SEAS software, follow the instructions outlined in the AMVER/SEAS User's Manual. When using Inmarsat-C, use the compressed binary format and 8-bit X.25 (PSDN) addressing (31102030798481), rather than TELEX if possible when reporting weather.

Common errors when using the AMVER/SEAS include sending the compressed binary message via the code 41 or a plain text message via the X.25 address. Only COMSAT can accept messages in the compressed



Continued from Page 54

binary format. Text editors should not be utilized in sending the data in the compressed binary format as this will corrupt the message.

Telephone (Landline, Cellular, Satphone, Etc.)

The following stations will accept VOS weather observations via telephone. Please note that the ship will be responsible for the cost of the call in this case.

GLOBE WIRELESS	650-726-6588
MARITEL	228-897-7700
WLO	334-666-5110

The National Weather Service is developing a dial-in bulletin board to accept weather observations using a simple PC program and modem. The ship will be responsible for the cost of the call when using this system. For details contact:

CDR Tim Rulon, NOAA W/OM12 SSMC2 Room 14114 1325 East-West Highway Silver Spring, MD 20910 USA 301-713-1677 Ext. 128 301-713-1598 (Fax) timothy.rulon@noaa.gov marine.weather@noaa.gov

Reporting Through United States Coast Guard Stations

U.S. Coast Guard stations accept SITOR (preferred) or voice radiotelephone weather reports. Begin with the BBXX indicator, followed by the ships call sign and the weather message.

U.S. Coast Guard High Seas Communication Stations

						Ship	Ship	
			SEL		ITU	Xmit	Rec	
Location	(CALL)	Mode	CAL	MMSI #	CH#	Freq	Freq	Watch
Boston	(NMF)	Voice		003669991	424	4134	4426	Night ³
Boston	(NMF)	Voice		003669991	601	6200	6501	24Hr
Boston	(NMF)	Voice		003669991	816	8240	8764	24Hr
Boston	(NMF)	Voice		003669991	1205	12242	13089	Day ³
Chesapeake	(NMN)	SITOR	1097		604	6264.5	6316	Night ²
Chesapeake	(NMN)	SITOR	1097		824	8388	8428	24Hr
Chesapeake	(NMN)	SITOR	1097		1227	12490	12592.5	24hr
Chesapeake	(NMN)	SITOR	1097		1627	16696.5	16819.5	24Hr
Chesapeake	(NMN)	SITOR	1097		2227	22297.5	22389.5	Day ²
Chesapeake	(NMN)	Voice		003669995	424	4134	4426	Night ²



Continued from Page 55

Lengting	(CALL)	Mada	SEL	MMCI #	ITU	Ship Xmit	Ship Rec	Wetah
Location	(CALL)	Mode	CAL	MMSI #	CH#	Freq	Freq	Watch
Chesapeake	(NMN)	Voice		003669995	601	6200	6501	24Hr
Chesapeake	(NMN)	Voice		003669995	816	8240	8764	24Hr
Chesapeake	(NMN)	Voice		003669995	1205	12242	13089	Day ²
Miami	(NMA)	Voice		003669997	601	6200	6501	24Hr
Miami	(NMA)	Voice		003669997	1205	12242	13089	24Hr
Miami	(NMA)	Voice		003669997	1625	16432	17314	24Hr
New Orleans	(NMG)	Voice		003669998	424	4134	4426	24Hr
New Orleans	(NMG)	Voice		003669998	601	6200	6501	24Hr
New Orleans	(NMG)	Voice		003669998	816	8240	8764	24Hr
New Orleans	(NMG)	Voice		003669998	1205	12242	13089	24Hr
Kodiak	(NOJ)	SITOR	1106		407	4175.5	4213.5	Night
Kodiak	(NOJ)	SITOR	1106		607	6266	6317.5	24Hr
Kodiak	(NOJ)	SITOR	1106		807	8379.5	8419.5	Day
Kodiak	(NOJ)	Voice		003669899 ¹	***	4125	4125	24Hr
Kodiak	(NOJ)	Voice		003669899 ¹	601	6200	6501	24Hr
Pt. Reyes	(NMC)	SITOR	1096		620	6272.5	6323.5	Night
Pt. Reyes	(NMC)	SITOR	1096		820	8386	8426	24Hr
Pt. Reyes	(NMC)	SITOR	1096		1620	16693	16816.5	Day
Pt. Reyes	(NMC)	Voice		003669990	424	4134	4426	24Hr
Pt. Reyes	(NMC)	Voice		003669990	601	6200	6501	24Hr
Pt. Reyes	(NMC)	Voice		003669990	816	8240	8764	24Hr
Pt. Reyes	(NMC)	Voice		003669990	1205	12242	13089	24Hr
Honolulu	(NMO)	SITOR	1099		827	8389.5	8429.5	24hr
Honolulu	(NMO)	SITOR	1099		1220	12486.5	12589	24hr
Honolulu	(NMO)	SITOR	1099		2227	22297.5	22389.5	Day
Honolulu	(NMO)	Voice		003669993 ¹	424	4134	4426	Night ⁴
Honolulu	(NMO)	Voice		003669993 ¹	601	6200	6501	24Hr
Honolulu	(NMO)	Voice		003669993 ¹	816	8240	8764	24Hr
Honolulu	(NMO)	Voice		003669993 ¹	1205	12242	13089	Day^4
Guam	(NRV)	SITOR	1100		812	8382	8422	24hr
Guam	(NRV)	SITOR	1100		1212	12482.5	12585	Night
Guam	(NRV)	SITOR	1100		1612	16689	16812.5	24hr
Guam	(NRV)	SITOR	1100		2212	22290	22382	Day
Guam	(NRV)	Voice		0036699941	601	6200	6501	Night ⁵
Guam	(NRV)	Voice		003669994 ¹	1205	12242	13089	Day ⁵
Guun	(1111)	10100		00000000	1205	12272	15007	Duy

¹ MF/HF DSC has not yet been implemented at these stations.

² 2300-1100 UTC Nights, 1100-2300 UTC Days

³ 2230-1030 UTC Nights, 1030-2230 UTC Days

- ⁴ 0600-1800 UTC Nights, 1800-0600 UTC Days
- ⁵ 0900-2100 UTC Nights, 2100-0900 UTC Days

Stations also maintain an MF/HF DSC watch on the following frequencies: 2187.5 kHz, 4207.5 kHz, 6312 khz, 8414.5 Khz, 12577 kHz and 16804.5 kHz.

Voice frequencies are carrier (dial) frequencies. SITOR and DSC frequencies are assigned frequencies.



Continued from Page 56

Note that some stations share common frequencies.

An automated watch is kept on SITOR. Type "HELP+" for the of instructions or "OBS+" to send the weather report.

For the latest information on Coast Guard frequencies, visit their webpage at: http://www.navcen.uscg.mil/marcomms

U.S. Coast Guard Group Communication Stations

U.S. Coast Guard Group communication stations monitor VHF marine channels 16 and 22A and/or MF radiotelephone frequency 2182 kHz (USB). Great Lakes stations do not have MF installations.

The following stations have MF DSC installations and also monitor 2187.5 kHz DSC. Additional stations are planned. Note that although a station may be listed as having DSC installed, that installation may not have yet been declared operational. The U.S. Coast Guard is not expected to have the MF DSC network installed and declared operational until 2003 or thereafter.

The U.S. Coast Guard is not expected to have an VHF DSC network installed and declared operational until 2005 or thereafter.

STATION

STATION			1111151 #
CAMSLANT Chesapeake VA	MF/HF		003669995
COMMSTA Boston MA	MF/HF	Remoted to CAMSLANT	003669991
COMMSTA Miami FL	MF/HF	Remoted to CAMSLANT	003669997
COMMSTA New Orleans LA	MF/HF	Remoted to CAMSLANT	003669998
CAMSPAC Pt Reyes CA	MF/HF		003669990
COMMSTA Honolulu HI	MF/HF	Remoted to CAMSPAC	003669993
COMMSTA Kodiak AK	MF/HF		003669899
Group Atlantic City NJ	MF		003669903
Group Cape Hatteras NC	MF		003669906
Group Southwest Harbor	MF		003669921
Group Eastern Shore VA	MF		003669932
Group Mayport FL	MF		003669925
Group Long Island Snd	MF		003669931
Act New York NY	MF		003669929
Group Ft Macon GA	MF		003669920
Group Astoria OR	MF		003669910

Reporting Through Specified U.S. Commercial Radio Stations

If a U.S. Coast Guard station cannot be communicated with, and your ship is not INMARSAT equipped, U.S. commercial radio stations can be used to relay your weather observations to the NWS. When using SITOR, use the command "OBS +", followed by the BBXX indicator and the weather message. **Example:**

OBS + BBXX WLXX 29003 99131 70808 41998 60909 10250 2021/ 40110 52003 71611 85264 22234 00261 20201 31100 40803

Continued on Page 58

MMSI #



VOS Program Continued from Page 57

Commercial stations affiliated with Globe Wireless (KFS, KPH, WNU, WCC, etc.) accept weather messages via SITOR or morse code (not available at all times).

Commercial Stations affiliated with Mobile Marine Radio, Inc. (WLO, KLB, WSC) accept weather messages via SITOR, with Radiotelephone and Morse Code (weekdays from 1300-2100 UTC only) also available as backups.

MARITEL Marine Communication System accepts weather messages via VHF marine radiotelephone from near shore (out 50-60 miles), and from the Great Lakes.

Globe Wireless

Location	(CALL)	Mode	SEL CAL	MMSI#	ITU CH#	Freq	Ship Xmit Freq	Ship Rec Watch
			CHE			Treq	-	
Slidell,	(WNU)	SITOR			401	4172.5	4210.5	24Hr
Louisina	(WNU)	SITOR				4200.5	4336.4	24Hr
	(WNU)	SITOR			627	6281	6327	24Hr
	(WNU)	SITOR			819	8385.5	8425.5	24Hr
	(WNU)	SITOR			1257	12505	12607.5	24Hr
	(WNU)	SITOR			1657	16711.5	16834.5	24Hr
Barbados,	(8PO)	SITOR			409	4176.5	4214.5	24Hr
	(8PO)	SITOR			634	6284.5	6330.5	24Hr
	(8PO)	SITOR			834	8393	8433	24Hr
	(8PO)	SITOR			1273	12513	12615.5	24Hr
	(8PO)	SITOR			1671	16718.5	16841.5	24Hr
San	(KPH)	SITOR			413	4178.5	4216	24Hr
Fransisco,	(KPH)	SITOR			613	6269	6320	24Hr
California	(KPH)	SITOR			813	8382.5	8422.5	24Hr
	(KPH)	SITOR			822	8387	8427	24Hr
	(KPH)	SITOR			1213	12483	12585.5	24Hr
	(KPH)	SITOR			1222	12487.5	12590	24Hr
	(KPH)	SITOR			1242	12497.5	12600	24Hr
	(KPH)	SITOR			1622	16694	16817.5	24Hr
	(KPH)	SITOR			2238	22303	22395	24Hr
	(KFS)	SITOR			403	4173.5	4211.5	24Hr
	(KFS)	SITOR				6253.5	436.4	24Hr
	(KFS)	SITOR			603	6264	6315.5	24Hr
	(KFS)	SITOR				8323.5	8526.4	24Hr
	(KFS)	SITOR			803	8377.5	8417.5	24Hr
	(KFS)	SITOR			1203	12478	12580.5	24Hr
	(KFS)	SITOR			1247	12500	12602.5	24Hr
	(KFS)	SITOR				16608.5	17211.4	24Hr
	(KFS)	SITOR			1647	16706.5	16829.5	24Hr
	(KFS)	SITOR			2203	22285.5	22377.5	24Hr
Hawaii	(KEJ)	SITOR				4154.5	4300.4	24Hr
	(KEJ)	SITOR			625	6275	6326	24Hr
	(KEJ)	SITOR			830	8391	8431	24Hr
	(KEJ)	SITOR			1265	12509	12611.5	24Hr
	(KEJ)	SITOR			1673	16719.5	16842.5	24Hr
Delaware,	(WCC)	SITOR			10,0	6297	6334	24Hr
USA	(WCC)	SITOR			816	8384	8424	24Hr



Continued from Page 58

			SEL		ITU		Ship Xmit	Ship Rec
Location	(CALL)	Mode	CAL	MMSI#	CH#	Freq	Freq	Watch
	(WCC)	SITOR			1221	12487	12589.5	24Hr
	(WCC)	SITOR			1238	12495.5	12598	24Hr
	(WCC)	SITOR			1621	16693.5	16817	24Hr
Argentina	(LSD836)	SITOR				4160.5	4326	24Hr
C	(LSD836)	SITOR				8311.5	8459	24Hr
	(LSD836)	SITOR				12379.5	12736	24Hr
	(LSD836)	SITOR				16560.5	16976	24Hr
	(LSD836)	SITOR				18850.5	19706	24Hr
Guam	(KHF)	SITOR			605	6265	316.5	24Hr
	(KHF)	SITOR			808	8380	8420	24Hr
	(KHF)	SITOR			1301	12527	12629	24Hr
	(KHF)	SITOR			1726	16751	16869	24Hr
	(KHF)	SITOR			1813	18876.5	19687	24Hr
	(KHF)	SITOR			2298	22333	22425	24Hr
Newfoundland,	(VCT)	SITOR			414	4179	4216.5	24Hr
Canada	(VCT)	SITOR			416	4180	4217.5	24Hr
	(VCT)	SITOR			621	6273	6324	24Hr
	(VCT)	SITOR			632	6283.5	6329.5	24Hr
	(VCT)	SITOR			821	8386.5	8426.5	24Hr
	(VCT)	SITOR			838	8395	8435	24Hr
	(VCT)	SITOR			1263	12508	12610.5	24Hr
	(VCT)	SITOR			1638	16702	16825	24Hr
Cape Town,	(ZSC)	SITOR			408	4176	4214	24Hr
South Africa	(ZSC)	SITOR			617	6271	6322	24Hr
	(ZSC)	SITOR			831	8391.5	8431.5	24Hr
	(ZSC)	SITOR			1244	12498.5	12601	24Hr
	(ZSC)	SITOR			1619	16692.5	16816	24Hr
	(ZSC)	SITOR			1824	18882	19692.5	24Hr
Bahrain,	(A9M)	SITOR			419	4181.5	4219	24Hr
Arabian Gulf	(A9M)	SITOR				8302.5	8541	24Hr
	(A9M)	SITOR				12373.5	12668	24Hr
	(A9M)	SITOR				16557.5	17066.5	24Hr
	(A9M)	SITOR				18853.5	19726	24Hr
Gothenburg,	(SAB)	SITOR			228	2155.5	1620.5	24Hr
Sweden	(SAB)	SITOR				4166.5	4259	24Hr
	(SAB)	SITOR			626	6275.5	6326.5	24Hr
	(SAB)	SITOR			837	8394.5	8434.5	24Hr
	(SAB)	SITOR			1291	12522	12624	24Hr
	(SAB)	SITOR			1691	16728.5	16851.5	24Hr
Norway	(LFI)	SITOR				2653	1930	24Hr
	(LFI)	SITOR				4154.5	4339	24Hr
	(LFI)	SITOR				6250.5	6467	24Hr
	(LFI)	SITOR				8326.5	8683.5	24Hr
	(LFI)	SITOR				12415.5	12678	24Hr
	(LFI)	SITOR			105	16566.5	17204	24Hr
Awanui,	(ZLA)	SITOR			402	4173	4211	24Hr
New Zealand	(ZLA)	SITOR			602	6263.5	6315	24Hr
	(ZLA)	SITOR			802	8377	8417	24Hr
	(ZLA)	SITOR			1202	12477.5	12580	24Hr
	(ZLA)	SITOR			1602	16684	16807.5	24Hr



Continued from Page 59

Location	(CALL)	Mode	SEL CAL	MMSI#	ITU CH#	Freq	Ship Xmit Freq	Ship Rec Watch	
Perth, Western Austrailia	(ZLA) (VIP) (VIP) (VIP) (VIP) (VIP)	SITOR SITOR SITOR SITOR SITOR SITOR			406 806 1206 1210 1606	18859.5 4175 8379 12479.5 12481.5 16686	19736.4 4213 8419 12582 12584 16809.5	24Hr 24Hr 24Hr 24Hr 24Hr 24Hr 24Hr	

The frequencies listed are used by the stations in the Global Radio network for both SITOR and GlobeEmail. Stations listed as being 24hr may not be operational during periods of poor propagation.

For the latest information on Globe Wireless frequencies, visit their webpage at: http://www.globewireless. com.

Stations and channels are added regularly. Contact any Globe Wireless station/channel or visit the website for an updated list. Information on Morse frequencies available upon request.

Mobile Marine Radio Inc.

Location	(CALL)	Mode	SEL CAL	MMSI#	ITU CH#	Ship Xmit Freq	Ship Rec Freq	Watch
Mobile, AL	(WLO)	SITOR	1090	003660003	406	4175	4213	24Hr
,	(WLO)	SITOR	1090	003660003	410	4177	4215	24Hr
	(WLO)	SITOR	1090	003660003	417	4180.5	4218	24Hr
	(WLO)	SITOR	1090	003660003	606	6265.5	6317	24hr
	(WLO)	SITOR	1090	003660003	610	6267.5	6319	24hr
	(WLO)	SITOR	1090	003660003	615	6270	6321	24hr
	(WLO)	SITOR	1090	003660003	624	6274.5	6325.5	24Hr
	(WLO)	SITOR	1090	003660003	806	8379	8419	24Hr
	(WLO)	SITOR	1090	003660003	810	8381	8421	24hr
	(WLO)	SITOR	1090	003660003	815	8383.5	8423.5	24hr
	(WLO)	SITOR	1090	003660003	829	8390.5	8430.5	24Hr
	(WLO)	SITOR	1090	003660003	832	8392	8432	24Hr
	(WLO)	SITOR	1090	003660003	836	8394	8434	24Hr
	(WLO)	SITOR	1090	003660003	1205	12479	12581.5	24Hr
	(WLO)	SITOR	1090	003660003	1211	12482	12584.5	24Hr
	(WLO)	SITOR	1090	003660003	1215	12484	12586.5	24Hr
	(WLO)	SITOR	1090	003660003	1234	12493.5	12596	24Hr
	(WLO)	SITOR	1090	003660003	1240	12496.5	12599	24Hr
	(WLO)	SITOR	1090	003660003	1251	12502	12604.5	24Hr
	(WLO)	SITOR	1090	003660003	1254	12503.5	12606	24Hr
	(WLO)	SITOR	1090	003660003	1261	12507	12609.5	24hr
	(WLO)	SITOR	1090	003660003	1605	16685.5	16809	24hr
	(WLO)	SITOR	1090	003660003	1611	16688.5	16812	24Hr
	(WLO)	SITOR	1090	003660003	1615	16690.5	16814	24Hr
	(WLO)	SITOR	1090	003660003	1625	16695.5	16818.5	24Hr
	(WLO)	SITOR	1090	003660003	1640	16703	16826	24Hr
							Contin	ued on Page 61



Continued from Page 60

Location	(CALL)	Mode	SEL CAL	MMSI#	ITU CH#	Ship Xmit Freq	Ship Rec Freq	Watch
		CITCO D	1000	00000000	1.614	1 (50 5	1 (0.20	2.411
	(WLO)	SITOR	1090	003660003	1644	16705	16828	24Hr
	(WLO)	SITOR	1090	003660003	1661	16713.5	16836.5	24Hr
	(WLO)	SITOR	1090	003660003	1810	18875	19685.5	24Hr
	(WLO)	SITOR	1090	003660003	2210	22289	22381	24Hr
	(WLO)	SITOR	1090	003660003	2215	22291.5	22383.5	24Hr
	(WLO)	SITOR	1090	003660003	2254	22311	22403	24Hr
	(WLO)	SITOR	1090	003660003	2256	22312	22404	24Hr
	(WLO)	SITOR	1090	003660003	2260	22314	22406	24Hr
	(WLO)	SITOR	1090	003660003	2262	22315	22407	24Hr
	(WLO)	SITOR	1090	003660003	2272	22320	22412	24Hr
	(WLO)	SITOR	1090	003660003	2284	22326	22418	24Hr
	(WLO)	SITOR	1090	003660003	2510	25177.5	26105.5	24Hr
	(WLO)	SITOR	1090	003660003	2515	25180	26108	24Hr
	(WLO)	DSC		003660003		4208	4219	24Hr
	(WLO)	DSC		003660003		6312.5	6331.0	24Hr
	(WLO)	DSC		003660003		8415	8436.5	24Hr
	(WLO)	DSC		003660003		12577.5	12657	24Hr
	(WLO)	DSC		003660003		16805	16903	24Hr
	(WLO)	Voice		003660003	405	4077	4369	24Hr
	(WLO)	Voice			414	4104	4396	24Hr
	(WLO)	Voice			419	4119	4411	24Hr
	(WLO)	Voice		003660003	607	6218	6519	24Hr
	(WLO)	Voice		003660003	824	8264	8788	24Hr
	(WLO)	Voice			829	8279	8803	24Hr
	(WLO)	Voice			830	8282	8806	24Hr
	(WLO)	Voice		003660003	1212	12263	13110	24Hr
	(WLO)	Voice			1226	12305	13152	24Hr
	(WLO)	Voice			1607	16378	17260	24Hr
	(WLO)	Voice			1641	16480	17362	24Hr
	(WLO)	VHF Voice			CH 25,84			24Hr
	(WLO)	DSC Call		003660003				24Hr
	(WLO)	DSC Work		003660003	CH 84			24Hr
	(WLO)	CW				434	434	Day
	(WLO)	CW				4250	4250	Day
	(WLO)	CW				6446.5	6446.5	Day
	(WLO)	CW				8445	8445	Day
	(WLO)	CW				8472	8472	Day
	(WLO)	CW				8534	8534	Day
	(WLO)	CW				8658	8658	Day
	(WLO)	CW				12660	12660	Day
	(WLO)	CW				12704.5	12704.5	Day
	(WLO)	CW				13024.9	13024.9	Day
	(WLO)	CW				16969	16969	Day
	(WLO)	CW				17173.5	17173.5	Day
	(WLO)	CW				22686.5	22686.5	Day
Tuckerton,	(WSC)	SITOR	1108		419	4181.5	4219	24Hr
NJ	(WSC)	SITOR	1108		832	8392	8432	24Hr
	(WSC)	SITOR	1108		1283	12518	12620.5	24Hr
		OTTOD	1100		1600	16727	16850	24Hr
	(WSC) (WSC)	SITOR SITOR	1108 1108		1688 1805	18872.5	19683	24Hr 24Hr



Continued from Page 61

			0 E I			Ship	Ship	
	(0.17.1)		SEL		ITU	Xmit	Rec	
Location	(CALL)	Mode	CAL	MMSI#	CH#	Freq	Freq	Watch
	(WSC)	SITOR	1108		2295	22331.5	22423.5	24Hr
	(WSC)	CW				482	482	24Hr
	(WSC)	CW				4316	4316	24Hr
	(WSC)	CW				6484.5	6484.5	24Hr
	(WSC)	CW				8680	8680	24Hr
	(WSC)	CW				12789.5	12789.5	24Hr
	(WSC)	CW				16916.5	16916.5	24Hr
Seattle, WA	(KLB)	SITOR	1113		408	4176	4214	24Hr
,	(KLB)	SITOR	1113		608	6266.5	6318	24Hr
	(KLB)	SITOR	1113		818	8385	8425	24Hr
	(KLB)	SITOR	1113		1223	12488	12590.5	24Hr
	(KLB)	SITOR	1113		1604	16685	16808.5	24Hr
	(KLB)	SITOR	1113		2240	22304	22396	24Hr
	(KLB)	CW				488	488	24Hr
	(KLB)	CW				4348.5	4348.5	24Hr
	(KLB)	CW				8582.5	8582.5	24Hr
	(KLB)	CW				12917	12917	24Hr
	(KLB)	CW				17007.7	17007.7	24Hr
	(KLB)	CW				22539	22539	24Hr
	(ILD)	0					/	

WLO Radio is equipped with an operational Thrane & Thrane TT-6200A DSC system for VHF and MF/HF general purpose digital selective calling communications.

To call a Mobile Marine Radio Inc. coast station facility on Morse Code 'CW', use a frequency from the worldwide channels listed below.

CW Calling Frequencies: 4184.0, 6276.0, 8368.0, 12552.0, 16736.0, 22280.5, 25172.0 4184.5, 6276.5, 8369.0, 12553.5, 16738.0, 22281.0

Ship Telex Automatic System Computer Commands and Guidelines for Contacting Mobile Marine Radio Stations

Ship Station Response	Land Station Response	
1) INITIATE ARQ CALL		
	2) RTTY CHANNEL	
	3) "WHO ARE YOU"	
	(Requests Ship Answerback)	
4) SHIP'S ANSWERBACK IDENTITY		
	5) GA+?	
6) Send Command		
OBS+ (Weather Observations)		
OPR+ (Operator Assistance)		
HELP+ (Operator Procedure)		
	7) MOM	Continued on Page 63



VOS Program Continued from Page 62

8) MSG+?

9) SEND MESSAGE10) KKKK (End of Message Indicator, WAIT for System Response DO NOT DISCONNECT)

12) SHIP'S ANSWERBACK

11) RTTY CHANNEL

13) SYSTEM REFERENCE, INFORMATION, TIME, DURATION14) GA+?

15) GO TO STEP 6, or16) BRK+? Clear Radio Circuit)

Stations listed as being 24-hr may not be operational during periods of poor propagation.

For the latest information on Mobile Marine Radio frequencies, visit their webpage at: http://www.wloradio.com.

MARITEL STATIONS

INSTRUCTIONS FOR MARITEL

Key the mike for five seconds on the working channel for that station. You should then get a recording telling you that you have reached the MARITEL system, and if you wish to place a call, key your mike for an additional five seconds. A MARITEL operator will then come on frequency. Tell them that you want to pass a marine weather observation.

For the latest information on MARITEL frequencies, visit their webpage at: http://www.maritelinc.com.

STATIONS VHF CH	ANNEL(S)	HAWAII		Cleveland, OH (Erie)	86
		Haleakala,HI (Maui)	26	Buffalo, NY (Erie)	28
WEST COAST		Palehua, HI (Oahu)	27		
Bellingham, WA	28,85			NORTH EAST COAST	
Port Angeles, WA	25	GREAT LAKES		Portland, ME	24,28,87
Camano Island, WA	24	Duluth, MN (Superior)	84	Gloucester, MA	25
Seattle, WA	26	Ontonagon, MI (Superior)	86	Boston, MA	26
Tacoma, WA	28	Copper Harbor (Superior)	87	Hyannisport, MA	28
Tumwater, WA	85	Grand Marias (Superior)	84	Nantucket, MA	85
Astoria, OR	24,26	Sault Ste Marie (Superior)	86	New Bedford, MA	24,26
Rainer, OR	28	Port Washington, WI (Mich)	85	Providence, RI	27
Portland, OR	26	Charlevoix (Michican)	84	Narragansett, RI	84
Newport, OR	28	Chicago, IL (Michican)	27	New London, CT	26,86
Coos Bay, OR	25	Roger City (Huron)	28	Bridgeport, CT	27
Santa Cruz, CA	27	Alpena, MI (Huron)	84	Staten Island, NY	28
Santa Barbara, CA	86	Tawas City, MI (Huron)	87	Sandy Hook, NJ	24
Redondo Bch, CA	27,85,87	Port Huron, MI (Huron)	25	Toms River, NJ	27
		Detroit, MI (Erie)	28	Ship Bottom, NJ	28



VOS Program Continued from Page 63

Beach Haven, NJ	25	Jacksonville, FL	26	Port Arthur, TX	27
Atlantic City, NJ	26	Daytona Bch, FL	28	Lake Charles, LA	28,84
Cape May, NJ	24	Cocoa Bch, FL	26	Erath, LA	87
Philadelphia, PA	26	Vero Bch, FL	27	Morgan City, LA	24,26
Delaware WW Odessa, DE	28	St Lucie, FL	26	Houma, LA	86
Delaware WW Lewes, DE	27	W Palm Bch, FL	28	Venice, LA	27,28,86
Bethany Beach, DE	86	Ft Lauderdale, FL	84	New Orleans, LA	24,26,87
Ocean City, MD	26	Miami, FL	24,25	Hammond, LA	85
North Bay, MD	24	Key Largo, FL	27,28	Hopedale, LA	85
Virginia Bch, VA	26,27	Marathon, FL	27	Gulfport, MS	28
		Key West, FL	26,84	Pascagoula, MS	27
CHESAPEAKE BAY				Pensacola, FL	26
Baltimore, MD	25,26	GULF COAST		Ft Walton Bch, FL	28
Cambridge, MD	28	Port Mansfield, TX	25	Panama City, FL	26
Point Lookout, MD	26	Corpus Christi, TX	26,28	Apalachicola, FL	28
Belle Haven, VA	25	Port O'Conner, TX	24	Crystal River, FL	28
		Matagorda, TX	84	Port Richie, FL	25
SOUTH EAST COAST		Freeport, TX	25,27	Clearwater, FL	26
Morehead City, NC	28	Galveston, TX	24	Tampa Bay, FL	24
Wilmington, NC	26	Arcadia, TX	87	Venice, FL	27
Georgetown, SC	24	Houston, TX	26	Ft Myers, FL	26
Charleston, SC	26	High Island, TX	85	Naples, FL	25
Savannah, GA	27				

Military Communications Circuits

Navy, Naval, and U.S. Coast Guard ships wishing to participate in the VOS program may do so by sending unclassified weather observations in synoptic code (BBXX format) to the following Plain Language ADdress (PLAD):

SHIP OBS NWS SILVER SPRING MD

As weather observations received by NWS are public data, vessels should check with their local command before participating in the VOS Program.

New Recruits - May through August 1998

During the four-month period ending August 31, 1998, PMOs recruited 33 vessels as weather observers/ reporters in the National Weather Service (NWS) Voluntary Observing Ship (VOS) Program. Thank you for joining the program.

All Voluntary Observing Ships are asked to follow the worldwide weather reporting schedule—by reporting weather four times daily at 0000, 0600, 1200, and 1800 UTC. The United States and Canada have a three-hourly weather reporting schedule from coastal waters out 200 miles from shore, and from anywhere on the Great Lakes. From these coastal areas, please report weather at 0000, 0300, 0600, 0900, 1200, 1500, 1800, and 2100 ZULU or UTC, whenever possible.



Continued from Page 64

PMOs attend SEAS/AMVER Training

National Weather Service PMOs attended one of two SEAS/AMVER training sessions held at COMSAT headquarters in Bethesda, Maryland, near Washington, D.C., September 15-16, 1998, and November 3-4, 1998. The purpose of the training was for the PMOs to become familiar with the software and help them provide training to ship's officers. Also present at the meetings were Vince Zegowitz (Marine Observations Program Leader), Martin Baron (Assistant Program Leader, Marine Observations), Tim Rulon (GMDSS Program Manager), Bill Woodward (head of the SEAS Program Office, who led the effort to develop the software), and SEAS Field Representatives Jim Farrington (Norfolk) and Warren Krug (Miami).

The SEAS/AMVER software has been developed to simplify preparation of weather and Automated Mutual Assistance Vessel Rescue (AMVER) messages. When COMSAT receives your weather message as formatted by this software, your call sign and position is forwarded to the AMVER center (other INMARSAT stations do not currently perform this service). Please contact any United States PMO to obtain this free software.

National Weather Service Voluntary Observing Ship Program

New Recruits from May 1 to August 31, 1998

NAME OF SHIP	CALL	AGENT NAME	RECRUITING PMO
ALEGRIA	ZCCK5	MAX FONVIELLE	MIAMI, FL
APOLLOGRACHT	PCSV	C.V. SCHEEPVAARTONDERNEMING APOLLOGRACHT	BALTIMORE, MD
ATLANTIC NOVA	3FWT4	BARBER INTERNATIONAL LTD	SEATTLE, WA
BUNGA SAGA EMPAT	9MBM9	MAYAYSIAN INTERNATIONAL SHIPPING CO., INC	SEATTLE, WA
CAMARINA	MVGY5	DENHOLM SHIP MGMT. LTD.	NEW ORLEANS, LA
CAPE JACOB	WJBA	CAPE JACOB @ AMERICAN OVERSEAS MARINE CORP	NEW ORLEANS, LA
CHARLOTTE SCHULTE	P3WE4	TRANSCO AGENCIES	NORFOLK, VA
EASTERN BRIDGE	C6JY9	ROPNER SHIP MANAGEMENT LIMITED	BALTIMORE, MD
ENDEAVOR	WCE5063	FARRELL LINES	NORFOLK, VA
ETERNAL WIND	3FIX7	WORLD MARINE COMPANY, LTD	BALTIMORE, MD
EVER APEX	3FCX7	THE WORLD TRADE CENTER	BALTIMORE, MD
EVER DIADEM	3FOF8	EVERGREEN AMERICA CORP	NEW YORK CITY, NY
GULF STAR	3FQY7	STAR MARITIME	NEW ORLEANS, LA
HYUNDAI EXPLORER	3FTG4	HYUNDAI AMERICA SHIPPING AGENCY, INC	SEATTLE, WA
KANIN	ELEO2	SPLOSNA PLOVBA	NEW ORLEANS, LA
KENNICOTT	WCY2920	ALASKA MARINE HIGHWAY SYSTEM D.O.T.	SEATTLE, WA
LEISE MAERSK	OXGR2	MAERSK LINE	SAN FRANCISCO, CA
LIBRA SANTOS	V2AF1	INCHAPE SHIPPING SERVICES	NORFOLK, VA
MAERSK GENOA	DGUC	MAERSK INC, GIELADA FARMS	NEW YORK CITY, NY
MAERSK TAIKI	9VIG	A. P. MOLLER SINGAPORE PTE. LTD.	BALTIMORE, MD
MEKHANIK KALYUZHNIY	UFLO	FESCO AGENCIES N.A., INC	SEATTLE, WA
NOAAS GORDON GUNTER	WTEO	NMFS FACILITY	NEW ORLEANS, LA
OCEAN PALM	3FDO7	FUYOKAIUN SHIPMANAGEMENT CORP.	SEATTLE, WA
ORIENTAL ROAD	3FXT6	PORT METEOROLOGICAL OFFICER	HOUSTON, TX
PRESIDENT HOOVER	WCY2883	AMERICAN SHIP MANAGEMENT	SAN FRANCISCO, CA
REGINA MAERSK	OZIN2	MAERSK INC., GIRALDA FARMS	NEW YORK CITY, NY
RUBIN PHOENIX	3FFT7	INCHAPE SHIPPING SERVICES	NORFOLK, VA
STAR TRONDANGER	LAQQ2	WESTFAL-LARSEN MANAGEMENT A/S	BALTIMORE, MD
SUCO DO BRASIL	ELAQ5	MARITIME SERVICES ALEUROPA GMBH	BALTIMORE, MD
TASCO	LAON2	WILHELMSEN LINES, REFLECTIONS II, SUITE 480	NORFOLK, VA
USCGC HEALY WAGB-20	NZZZ	USCGC HEALY WAGB-20	SEATTLE, WA
VISAYAS VICTORY	DZVP	STAR SHIPPING (NY) INC	BALTIMORE, MD
WESTERN BRIDGE	C6JQ9	ROPNER SHIP MANAGEMENT LIMITED	BALTIMORE, MD



VOS Program Awards and Presentations Gallery



PMO Jim Saunders of Baltimore presenting award to Captain Scribner of the **ITB JACKSONVILLE**.



PMO Jim Saunders of Baltimore presenting award to Second Officer Peter Q. Merka of the **M/V AGULHAS**.






A 1997 VOS Plaque was awarded to the **WESTWARD VENTURE** for the high quality of surface weather observations. Pictured with PMO Pat Brandow of Seattle from the left are Second Mate Mick Richie and Captain Don Charland.



The **WESTWOOD HALLA** was one of the ships recognized in 1997 by PMO Pat Brandow. Pictured is Captain Hans Joachim Kruschka.



OCEAN CLIPPER receiving 1997 outstanding VOS Program support award from PMO Jack Warrelman. Standing rear: L -Mark Buyes R - Jody Elfert; Standing L-R Ch. Mate Marshall Perez, DPOs David Fazioli, Don Vandelinder, Mike Billings, Ch. Mate Jonathon Samual; Sitting: DPO Michelle Gorman; Kneeling: DPO Fred Blackden; Not Shown: DPOs Ted Agon, Darin Hilton, Chris Serrano.





The GOLDEN GATE BRIDGE comes through once again with one of the top honors for 1997 in the VOS awards program. Pictured form left to right are Third Mate Arjun Ravikant, Chief Mate C.S. Batibrolu, Seattle PMO Pat Brandow, Captain T. Yamamoto, and Radio Officer S. Sarkar.



PMO Bob Drummond of Miami presents a 1997 VOS award to Captain James V. Sieler of the **R/V SEWARD JOHNSON**



PMO George Smith of Cleveland presents a 1997 award to Captain James Van Dongen of the **INDIANA HARBOR**. The vessel is 1000 feet long and 150 feet wide.



VOS Coop Ship Reports — May through August 1998

The National Climatic Data Center compiles the tables for the VOS Cooperative Ship Report from radio messages. The values under the monthly columns represent the number of weather reports received. Port Meteorological Officers supply ship names to the NCDC. Comments or questions regarding this report should be directed to NCDC, Operations Support Division, 151 Patton Avenue, Asheville, NC 28801, Attn: Dimitri Chappas (828-271-4055 or dchappas@ncdc.noaa.gov).

IST LT ALEX BONNYMANWMFZNew York City08IST LT BALDOMERO LOPEZWIKVJacksonville00A. V. KASTNERZCAM9Jacksonville041AALSMEERGRACHTPCAMLong Beach4230ACDIA FORESTD5D1New Orleans087ACT 7GWANNewark1757ADAM E. CORNELIUSWCF1451Chicago3878ADVANTAGEWPPONorfolk152ADUANTAGEWPPONorfolk152ADUANTAGEWPPONorfolk12763AL. AWDAH9 KWAHouston12763AL. AWDAH9 KKFHouston1511ALSHUHADAA9 KKFHouston1511ALBEMARLE ISLANDC6LU3Newark7316ALBEMARLE ISLANDC6U3Newark7316ALBENN OCLAUSENELBM4Norfolk75250ALEXANDER VON HUMBOLDY3CWMiami7316ALLIGATOR AMERICAJPALSeattle4833ALLIGATOR RAWERY3FXX4Oakland5154ALLIGATOR RAWERY3FXX4Oakland4147ALLIGATOR RORTYGCPSeattle146ALAWDANSGO4Houston354344ALLEGIANCEWSKDNorfolk752ALLIGATOR RAWERY3FXX4Oakland4147ALLIGATOR	0 43 74 35	120 0 65 40 56	128 43
ISTLT BALDOMERO LOPEZWIKVJacksonville00A. V. KASTNERZCAM9Jacksonville041AALSMEERGRACHTPCAMLong Beach4230ACADIA FORESTD5DINew Orleans087ACT 7GWANNewark1757ADAM E. CORNELUSWCF7451Chicago3878ADVANTAGEWPPONorfolk152AGDLEKOUGVMiami3328AGULHAS3ELE9Baltimore59101AL AWDAH9KWAHouston12763AL SAMIDOON9KKFHouston1511ALSAMIDON9KKFHouston1511ALBENARLE ISLANDCGLU3Newark7316ALEDEN VCLAUSENELRM4Norfolk250ALEMANACGOG4Houston5643ALLIGATOR AMERICAJPALSeattle4833ALLIGATOR AMERICAJPALSeattle3210ALLIGATOR COLUMBUS3ETV8Seattle10ALLIGATOR COLUMBUS3ETV8Seattle10ALLIGATOR RORTORKGDJHOUSTON3624ALLIGATOR RORTORJFAKSOakland5154ALLIGATOR RORTORSEBJNorfolk3772ALSAMIDEO VON HUMBOLDSEATHSeattle10ALLIGATOR AMERICAJFAKSeattle3210ALLIGATOR STRENGTH3FX4	43 74	0 65 40	
A. V. KASTNERZCAM9Jacksonville041AALSMEERGRACHTPCAMLong Beach4230ACADIA FORESTDSDINew Orleans087ACT 7GWANNewark1757ACT 1GYXGNewark8757ACT 1GYXGNewark8757ADAM E. CORNELIUSWCF7451Chicago3878ADVANTAGEWPPONorfolk152AGDLEKOUGVMiami3328AGULHASSILE9Baltimore59101AL AWDAH9KWAHouston12763AL-FUNTAS9KKXMiami3412AL SHUHADAA9KKHHouston1511ALBEMARLE ISLANDC6LU3Newark7316ALBENNI DAWNELAC5Houston58496ALDEN W. CLAUSENELBM4Norfolk250ALEGANDER VON HUMBOLDY3CWMiami728656ALLIGATOR BRAVERY3FXX4Oakland5154ALLIGATOR RAVERY3FX4Oakland5154ALLIGATOR RAVERY3FX4Oakland5164ALLIGATOR RIDRENGTH3FAK5Oakland4147ALLIGATOR RAVERY3FTV8Seattle146ALLIGATOR RIDREBBIMiami593685ALLIGATOR RAVERYBBIMiami593685ALLIGATOR RAVERYBBIMiami593	74	65 40	43
AALSMEERGRACHTPCAMLong Beach4230ACADIA FORESTD5DINew Orleans087ACT 7GWANNewark8757ACT 1GYXGNewark8757ADAM E.CORNELIUSWCF7451Chicago3878ADVANTAGEWPPONorfolk152AGDLEKOUGVMiami3328AGULHAS3ELE9Baltimore59101AL AWDAH9KWAHouston12763AL FUNTAS9KKFHouston1511AL SAMIDOON9KKFHouston1511ALBEMARLEISLANDC6LU3Newark7316ALBERNI DAWNELACSHouston58496ALDEN W. CLAUSENELBM4Norfolk250ALEXANDER VON HUMBOLDY3CWMiami728656ALKMANC6OG4Houston5643ALLIGATOR AMERICAJPALSeattle3210ALLIGATOR AMERICAJFXX4Oakland5154ALLIGATOR COLUMBUS3ETV8Seattle350ALLIGATOR FORTUNEELFK7Seattle146ALLIGATOR COLYJFUGSeattle4828ALLIGATOR CONDRKGMHouston3624ALLIGATOR CONDRKGMHouston3624ALLIGATOR RATERGG22Houston3543ALLIGATOR RATERGG22HO3643<		40	
ACADIA FORESTD5DINew Orleans087ACT 7GWANNewark1757ACT 1GYXGNewark1757ADAM E. CORNELIUSWCF7451Chicago3878ADVANTAGEWPPONorloik152ADDLEKOUGVMiani3328AGULEKOUGVMiani3412AL AWDAH9KKAHouston12763AL, FUNTAS9KKXMiani3412AL SAMIDOON9KKFHouston610ALSHUHADAA9KKHHouston1511ALBEMARLE ISLANDC6LU3Newark7316ALDEN W. CLAUSENELBM4Norfolk250ALEXANDER VON HUMBOLDY3CWMiami728656ALLIGATOR BRAVERY3FXX4Oakland5154ALLIGATOR COLUMBUS3FTV8Seattle3210ALLIGATOR NERICAJPALSeattle350ALLIGATOR ROR COLUMBUS3FTV8Seattle10ALLIGATOR ROR STRENGTH3FAKSOakland4147ALLIGATOR STRENGTH3FAKSOakland6543ALLIGATOR STRENGTH3FAKSOakland62129ALLIGATOR STRENGTH3FAKSOakland62129ALLIGATOR STRENGTH3FAKSOakland62129AMERICA STARGGI2Houston3643ALLIGATOR STRENGTH3FAKS	35		180
ACT 7GWANNewark1757ACT 1GYXGNewark8757ADAM E. CORNELIUSWCF7451Chicago3878ADVANTAGEWPPONorfolk152AGDLEKOUGVMiami3328AGULHAS3ELE9Baltimore59101AL AWDAH9KWAHouston12763AL FUNTAS9KKAMiami3412AL SAMIDOON9KKFHouston610ALSHUHADAA9KKHHouston1511ALBEMARLE ISLANDCGLU3Newark7316ALBENARLE ISLANDCGCU3Newark250ALEXANDER VON HUMBOLDY3CWMiami728656ALLGATOR AMERICAJPALSeattle4833ALLIGATOR AMERICAJPALSeattle4833ALLIGATOR RAVERY3FXX4Oakland5154ALLIGATOR COLUMBUS3ETV8Seattle10ALLIGATOR FORTUNEELFK7Seattle10ALLIGATOR COLOMBUSSETV8Seattle4828ALLIGATOR RENGTH3FAK5Oakland4147ALLIGATOR STRENGTH3FAK5Oakland6843ALLIGATOR BRIDGE3ETH9Oakland62129AMERICA NCONDORWJRGNorfolk30AMERICAN CONDORKJRGNorfolk30AMERICAN CONDORKJRGNorfolk		56	147
ACT IGYXGNewark8757ADAM E. CORNELIUSWCF7451Chicago3878ADVANTAGEWPPONorfolk152AGDLEKOUGVMiami3328AGULHAS3ELE9Baltimore59101AL AWDAH9KWAHouston12763AL AWDAH9KKFHouston610ALSHUHADAA9KKFHouston1511ALBEMARLE ISLANDCGLU3Newark7316ALBENNI DAWNELAC5Houston58496ALDEN W. CLAUSENELBM4Norfolk250ALEXANDER VON HUMBOLDY3CWMiami728656ALKMANC6OG4Houston5643ALLIGATOR BRAVERY3FXX4Oakland5154ALLIGATOR COLUMBUS3ETV8Seattle320ALLIGATOR GLORYELFN7Seattle350ALLIGATOR GLORYELFN8Seattle10ALLIGATOR TOR STRENGTH3FAK5Oakland4147ALLIGATOR STRENGTH3FBAS5Oakland42219ALLIGATOR STRENGTHSGBJNorfolk3543AMBRICA STARGGI2Houston3624ALPENAWAV4647Cleveland8772ALLIGATOR STRENGTHSGBJNorfolk3543AMBASSADOR BRIDGE3ETH9Oakland62129AMERICA STARGGI2Housto	55	20	198
ADAM E. CORNELIUSWCF7451Chicago3878ADVANTAGEWPPONorfolk152AGDLEKOUGVMiami3328AGULHAS3ELE9Baltimore59101AL AWDAH9KWAHouston12763AL FUNTAS9KKAMiami3412AL SAMIDOON9KKFHouston610ALSHUHADAA9KKHHouston1511ALBEMARLE ISLANDCGLU3Newark7316ALBENNI DAWNELAC5Houston58496ALDEN W. CLAUSENELBM4Norfolk250ALEXANDER VON HUMBOLDY3CWMiami728656ALLIGATOR AMERICAJPALSeattle333ALLIGATOR AMERICAJPALSeattle350ALLIGATOR FORTUNEELFK7Seattle350ALLIGATOR FORTUNEELFK8Seattle10ALLIGATOR GLORYELJP2Seattle10ALLIGATOR IBERTYJFUGSeattle10ALLIGATOR STRENGTH3FAK5Oakland4147ALMERIA LYKESWGMJHouston3624ALPENAWAV4647Cleveland8772ALLIGATOR STRENGTHSFAK5Oakland4147ALLIGATOR STRENGTHSFAK5Oakland62129AMERICA NAROBBIMiani593685AMAZONS6BJNorfolk <t< td=""><td>65</td><td>73</td><td>212</td></t<>	65	73	212
ADVANTAGEWPPONorfolk152AGDLEKOUGVMiami3328AGULHAS3ELE9Baltimore59101AL AWDAH9KWAHouston12763AL AWDAH9KWAHouston610AL SHUHADA9KKFHouston610ALSHUHADAA9KKFHouston1511ALBEMARLE ISLANDC6LU3Newark7316ALDEN W. CLAUSENELBM4Norfolk250ALEXANDER VON HUMBOLDY3CWMiami728656ALLIGIANCEWSKDNorfolk752ALLIGATOR AMERICAJPALSeattle4833ALLIGATOR RAVERY3FXX4Oakland5154ALLIGATOR FORTUNEELFK7Seattle3210ALLIGATOR HOPEELFK7Seattle146ALLIGATOR HOPEELFK7Seattle146ALLIGATOR HOPEELFN8Seattle10ALLIGATOR HOPEELFN8Seattle10ALLIGATOR RENGTH3FAK5Oakland4147ALMERIA LYKESWGMJHouston3624ALPENAWAV4647Cleveland8772ALTAIRDBBIMiami593685AMAZONS6BJNorfolk3543AMBASSADOR BRIDGE3ETH9Oakland62129AMERICAN CONDORWIRGNewark0105<	45	63	252
AGDLEKOUGVMiani3328AGULHAS3ELE9Baltimore59101AL AWDAH9KWAHouston12763AL FUNTAS9KKXMiami3412ALSAMIDOON9KKFHouston610AL SHUHADAA9KKFHouston1511ALSAMIDON9KKFHouston1511ALSAMIDADA9KKHHouston1511ALBEMARLE ISLANDC6LU3Newark7316ALBERNI DAWNELACSHouston58496ALDEN W.CLAUSENELBM4Norfolk250ALEXANDER VON HUMBOLDY3CWMiami728656ALLMANC60G4Houston5643ALLIGATOR AMERICAJPALSeattle4833ALLIGATOR RAVERY3FXX4Oakland5154ALLIGATOR FORTUNEELFK7Seattle3210ALLIGATOR FORTUNEELFK7Seattle10ALLIGATOR IDERTYJFUGSeattle10ALLIGATOR STRENGTH3FAK5Oakland4147ALPENAWAV4647Cleveland8772ALTARDBBIMiami593685AMAZONS6BJNorfolk3543AMERICA STARC6/Z2Houston2364AMERICAN CONDORWIRGNewark0105AMERICAN CONDORWIRGNewark0105 <t< td=""><td>18</td><td>0</td><td>134</td></t<>	18	0	134
AGULHAS3ELE9Baltimore59101AL AWDAH9KWAHouston12763AL FUNTAS9KKXMiami3412AL SAMIDOON9KKFHouston610AL SHUHADAA9KKHHouston1511ALBEMALE ISLANDC6L03Newark7316ALBERNI DAWNELAC5Houston58496ALDEN W. CLAUSENELBM4Norfolk250ALEXANDER VON HUMBOLDY3CWMiami728656ALLGATOR AMERICAJPALSeattle4833ALLIGATOR AMERICAJPALSeattle4833ALLIGATOR ROPTUNEELFK7Seattle3210ALLIGATOR FORTUNEELFK7Seattle350ALLIGATOR GLORYELJP2Seattle10ALLIGATOR GLORYELJP2Seattle10ALLIGATOR ROPEELFK8Seattle10ALLIGATOR ROR GLORYBAK5Oakland4147ALLIGATOR COLUMBUSSETV8Seattle10ALLIGATOR COLONBAK5Oakland4147ALLIGATOR GLORYELFN8Seattle10ALLIGATOR COLONWGMJHouston3624ALLIGATOR STRENGTH3FAK5Oakland4147ALMERICA NCORMORANTKGOPJacksonville50AMERICA STARC6JZ2Houston2364AMERICAN CONDOR </td <td>80</td> <td>0</td> <td>133</td>	80	0	133
AL AWDAH9KWAHouston12763AL FUNTAS9KKXMiami3412AL SAMIDOON9KKFHouston610AL SHUHADAA9KKHHouston1511ALBEMARLE ISLANDC6LU3Newark7316ALBERNI DAWNELAC5Houston58496ALDEN W. CLAUSENELBM4Norfolk250ALEXANDER VON HUMBOLDY3CWMiami728656ALKMANC6OG4Houston5643ALLEGIANCEWSKDNorfolk752ALLIGATOR AMERICAJPALSeattle4833ALLIGATOR COLUMBUS3ETV8Seattle3210ALLIGATOR FORTUNEELFK7Seattle350ALLIGATOR GLORYELJP2Seattle10ALLIGATOR HOPEELFK8Seattle10ALLIGATOR RORYJFUGSeattle4828ALLIGATOR STRENGTH3FAK5Oakland4147ALMERIA LYKESWGMJHouston3624ALPENAWAV4647Cleveland8772ALTAIRDBBIMiami593685AMZZONS6BJNorfolk3543AMBASSADOR BRIDGE3ETH9Oakland62129AMERICAN CONDORWIRGNewark0105AMERICAN CONDORWIRGNorfolk350AMERICAN CONDORKMJAJacksonville	42	43	146
AL FUNTAS9KKXMiami3412AL SAMIDOON9KKFHouston610AL SHUHADAA9KKHHouston1511ALBEMARLE ISLANDC6LU3Newark7316ALBERNI DAWNELAC5Houston58496ALDEN W. CLAUSENELBM4Norfolk250ALEXANDER VON HUMBOLDY3CWMiami728656ALKMANC6OG4Houston5643ALLEGIANCEWSKDNorfolk752ALLIGATOR AMERICAJPALSeattle4833ALLIGATOR RAVERY3FXX4Oakland5154ALLIGATOR FORTUNEELFK7Seattle3210ALLIGATOR FORTUNEELFK7Seattle350ALLIGATOR HOPEELFN8Seattle10ALLIGATOR HOPEELFN8Seattle10ALLIGATOR STRENGTH3FAK5Oakland4147ALMERIA LYKESWGMJHouston3624ALPENAWAV4647Cleveland8772ALTAIRDBBIMiami593685AMAZONS6BJNorfolk3543AMBASSADOR BRIDGE3ETH9Oakland62129AMERICAN CONDORWIRGNewark0105AMERICAN CONDORWIRGNewark0105AMERICAN CONDORANTKGOPJacksonville50AMERICAN CONDORANTKGOPJacks	56	48	264
AL SAMIDOON9KKFHouston610AL SHUHADAA9KKHHouston1511ALBEMALE ISLANDC6LU3Newark7316ALBERNI DAWNELAC5Houston58496ALDEN W. CLAUSENELBM4Norfolk250ALEXANDER VON HUMBOLDY3CWMiani728656ALKMANC6OG4Houston5643ALLEGIANCEWSKDNorfolk752ALLIGATOR AMERICAJPALSeattle4833ALLIGATOR RAVERY3FXX4Oakland5154ALLIGATOR RORTUNEELFK7Seattle3210ALLIGATOR GLORYELJP2Seattle146ALLIGATOR RIPORTUNEELFK7Seattle10ALLIGATOR RIPORTUNEELFN8Seattle10ALLIGATOR RIPORTUNEELFN8Seattle4828ALLIGATOR RIPORTUNEBINHouston3624ALLIGATOR RIPORTUNEBBIMiami593685ALLIGATOR STRENGTH3FAK5Oakland4147ALMERIA LYKESWGMJHouston3624ALPENAWAV4647Cleveland8772AITAIRDBBIMiami593685AMAZONS6BJNorfolk3543AMBASSADOR BRIDGE3ETH9Oakland62129AMERICAN CONDORWJRGNewark0105AMERICAN CONDOR	356	65	611
AL SHUHADAA9KKHHouston1511AL BEMARLE ISLANDCGLU3Newark7316AL BERNI DAWNELAC5Houston58496ALDEN W. CLAUSENELBM4Norfolk250ALEXANDER VON HUMBOLDY3CWMiami728656ALKMANCGOG4Houston5643ALLEGIANCEWSKDNorfolk752ALLIGATOR AMERICAJPALSeattle4833ALLIGATOR COLUMBUS3ETV8Seattle3210ALLIGATOR FORTUNEELFK7Seattle350ALLIGATOR GLORYELJP2Seattle10ALLIGATOR STRENGTHJFAK5Oakland4147ALLIGATOR STRENGTHJFAK5Oakland4147ALLIGATOR STRENGTHBBIMiami59685AMAZONS6BJNorfolk3543AMAZONS6BJNorfolk3543AMBASSADOR BRIDGE3ETH9Oakland62129AMERICAN CONDORWIRGNewark0105AMERICAN CONDORWIRGNewark00AMERICAN CONDORKMIAJacksonville00AMERICAN CONDORKMIAJacksonville00AMERICAN CORMORANTKGOPJacksonville00AMERICAN CORMORANTKGOPJacksonville00AMERICAN CANCORMORANTKGOPJacksonville00 <t< td=""><td>21</td><td>3</td><td>70</td></t<>	21	3	70
ALBEMARLE ISLANDC6LU3Newark7316ALBERNI DAWNELAC5Houston58496ALDEN W. CLAUSENELBM4Norfolk250ALEXANDER VON HUMBOLDY3CWMiami728656ALKMANC6OG4Houston5643ALLEGIANCEWSKDNorfolk752ALLIGATOR AMERICAJPALSeattle4833ALLIGATOR BRAVERY3FXX4Oakland5154ALLIGATOR FORTUNEELFK7Seattle350ALLIGATOR FORTUNEELFK7Seattle146ALLIGATOR HOPEELFK7Seattle10ALLIGATOR KLORYJFUGSeattle4828ALLIGATOR KLORYJFUGSeattle4828ALLIGATOR STRENGTH3FAK5Oakland4147ALMERIA LYKESWGMJHouston3624ALPENAWAV4647Cleveland8772ALTAIRDBBIMiani593685AMAZONS6BJNorfolk3543AMBASSADOR BRIDGE3ETH9Oakland62129AMERICAN CONDORWIRGNewark0105AMERICAN CORMORANTKGOPJacksonville50AMERICAN CORMORANTKGOPJacksonville50AMERICAN CORMORANTKGOPJacksonville00AMERICAN MERLINWRGYNorfolk30AMERICAN MERLIN	9	27	97
ALBERNI DAWNELAC5Houston58496ALDEN W. CLAUSENELBM4Norfolk250ALEXANDER VON HUMBOLDY3CWMiami728656ALKMANC60G4Houston5643ALLEGIANCEWSKDNorfolk752ALLIGATOR AMERICAJPALSeattle4833ALLIGATOR BRAVERY3FXX4Oakland5154ALLIGATOR FORTUNEELFK7Seattle350ALLIGATOR GLORYELJP2Seattle146ALLIGATOR RORTUNEELFK7Seattle146ALLIGATOR RORTUNEELFK7Seattle146ALLIGATOR RORTUNEELFN8Seattle10ALLIGATOR RUBERTYJFUGSeattle4828ALLIGATOR STRENGTH3FAK5Oakland4147ALMERIA LYKESWGMJHouston3624ALPENAWAV4647Cleveland8772ALTAIRDBBIMiami593685AMAZONS6BJNorfolk3543AMBASSADOR BRIDGE3ETH9Oakland62129AMERICAN CONDORWJRGNewark0105AMERICAN CORMORANTKGOPJacksonville50AMERICAN CORMORANTKGOPJacksonville50AMERICAN MERLINWRGYNorfolk30AMERICANALADX2New Orleans024AMERIGO VESPUCCI<	51	3	80
ALDEN W. CLAUSENELBM4Norfolk250ALEXANDER VON HUMBOLDY3CWMiami728656ALKMANC60G4Houston5643ALLEGIANCEWSKDNorfolk752ALLIGATOR AMERICAJPALSeattle4833ALLIGATOR BRAVERY3FXX4Oakland5154ALLIGATOR COLUMBUS3ETV8Seattle3210ALLIGATOR FORTUNEELFK7Seattle350ALLIGATOR GORYELJP2Seattle146ALLIGATOR LIBERTYJFUGSeattle10ALLIGATOR STRENGTH3FAK5Oakland4147ALMERIA LYKESWGMJHouston3624ALZIARDBBIMiami593685AMAZONS6BJNorfolk3543AMBASSADOR BRIDGE3ETH9Oakland62129AMERICA STARCGIZ2Houston2364AMERICAN CONDORWIRGNewark0105AMERICAN CONDORKIJAJacksonville50AMERICAN CORMORANTKGOPJacksonville50AMERICAN KALIONKMJAJacksonville00AMERICAN MERLINWRGYNorfolk30AMERICAN MERLINWRGYNorfolk30	72	103	264
ALEXANDER VON HUMBOLDY3CWMiami728656ALKMANC60G4Houston5643ALLEGIANCEWSKDNorfolk752ALLIGATOR AMERICAJPALSeattle4833ALLIGATOR BRAVERY3FXX4Oakland5154ALLIGATOR COLUMBUS3ETV8Seattle3210ALLIGATOR COLUMBUS3ETV8Seattle350ALLIGATOR GLORYELFK7Seattle350ALLIGATOR HOPEELFK7Seattle10ALLIGATOR HOPEELFN8Seattle10ALLIGATOR NOR STRENGTH3FAK5Oakland4147ALMERIA LYKESWGMJHouston3624ALPENAWAV4647Cleveland8772ALTAIRDBBIMiami593685AMAZONS6BJNorfolk3543AMBASSADOR BRIDGE3ETH9Oakland62129AMERICA STARCGIZ2Houston2364AMERICAN CONDORWJRGNewark0105AMERICAN KALINWRGYNorfolk30AMERICAN MERLINWRGYNorfolk30AMERICANALADX2New Orleans024AMERIGO VESPUCCIICBANorfolk819	73	10	637
ALKMANC60G4Houston5643ALLEGIANCEWSKDNorfolk752ALLIGATOR AMERICAJPALSeattle4833ALLIGATOR BRAVERY3FXX4Oakland5154ALLIGATOR COLUMBUS3ETV8Seattle3210ALLIGATOR FORTUNEELFK7Seattle350ALLIGATOR GLORYELJP2Seattle146ALLIGATOR HOPEELFN8Seattle10ALLIGATOR ILBERTYJFUGSeattle4828ALLIGATOR STRENGTH3FAK5Oakland4147ALMERIA LYKESWGMJHouston3624ALPENAWAV4647Cleveland8772ALTAIRDBBIMiami593685AMAZONS6BJNorfolk3543AMBASSADOR BRIDGE3ETH9Oakland62129AMERICA STARC6IZ2Houston2364AMERICAN CONDORWJRGNewark0105AMERICAN CORMORANTKGOPJacksonville50AMERICAN MERLINWRGYNorfolk30AMERICANALADX2New Orleans024AMERIGO VESPUCCIICBANorfolk819	53	36	114
ALLEGIANCEWSKDNorfolk752ALLIGATOR AMERICAJPALSeattle4833ALLIGATOR BRAVERY3FXX4Oakland5154ALLIGATOR COLUMBUS3ETV8Seattle3210ALLIGATOR FORTUNEELFK7Seattle350ALLIGATOR GLORYELJP2Seattle146ALLIGATOR HOPEELFK8Seattle10ALLIGATOR RUBERTYJFUGSeattle4828ALLIGATOR STRENGTH3FAK5Oakland4147ALLIGATOR STRENGTH3FAK5Oakland4147ALLIGATOR STRENGTHBFAK5Oakland4147ALLIGATOR STRENGTHSFAK5Oakland4147ALMERIA LYKESWGMJHouston3624ALPENAWAV4647Cleveland8772ALTAIRDBBIMiami593685AMAZONS6BJNorfolk3543AMBASSADOR BRIDGE3ETH9Oakland62129AMERICAN CONDORWJRGNewark0105AMERICAN CONDORWJRGNewark0105AMERICAN MERLINWRGYNorfolk30AMERICANALADX2New Orleans024AMERICANALADX2New Orleans024AMERIGO VESPUCCIICBANorfolk819	293	242	1919
ALLIGATOR AMERICAJPALSeattle4833ALLIGATOR BRAVERY3FXX4Oakland5154ALLIGATOR COLUMBUS3ETV8Seattle3210ALLIGATOR COLUMBUS3ETV8Seattle350ALLIGATOR FORTUNEELFK7Seattle350ALLIGATOR GLORYELIP2Seattle146ALLIGATOR HOPEELFN8Seattle10ALLIGATOR IJBERTYJFUGSeattle4828ALLIGATOR STRENGTH3FAK5Oakland4147ALMERIA LYKESWGMJHouston3624ALPENAWAV4647Cleveland8772ALTAIRDBBIMiami593685AMAZONS6BJNorfolk3543AMBASSADOR BRIDGE3ETH9Oakland62129AMERICAN CONDORWJRGNewark0105AMERICAN CORMORANTKGOPJacksonville50AMERICAN MERLINWRGYNorfolk30AMERICAN MERLINWRGYNorfolk30AMERICANALADX2New Orleans024AMERICANALADX2New Orleans024	23	54	176
ALLIGATOR BRAVERY3FXX4Oakland5154ALLIGATOR COLUMBUS3ETV8Seattle3210ALLIGATOR COLUMBUS3ETV8Seattle350ALLIGATOR FORTUNEELFK7Seattle350ALLIGATOR GLORYELJP2Seattle146ALLIGATOR ROPEELFN8Seattle10ALLIGATOR RIBERTYJFUGSeattle4828ALLIGATOR STRENGTH3FAK5Oakland4147ALMERIA LYKESWGMJHouston3624ALPENAWAV4647Cleveland8772ALTAIRDBBIMiami593685AMAZONS6BJNorfolk3543AMBRICA STARC6JZ2Houston2364AMERICAN CONDORWJRGNewark0105AMERICAN CORMORANTKGOPJacksonville50AMERICAN MERLINWRGYNorfolk30AMERICANALADX2New Orleans024AMERICANALADX2New Orleans024	49	34	142
ALLIGATOR COLUMBUS3ETV8Seattle3210ALLIGATOR FORTUNEELFK7Seattle350ALLIGATOR GLORYELJP2Seattle146ALLIGATOR GLORYELP2Seattle10ALLIGATOR HOPEELFN8Seattle10ALLIGATOR TIBERTYJFUGSeattle4828ALLIGATOR STRENGTH3FAK5Oakland4147ALMERIA LYKESWGMJHouston3624ALPENAWAV4647Cleveland8772ALTAIRDBBIMiami593685AMAZONS6BJNorfolk3543AMBRICA STARC6JZ2Houston2364AMERICAN CONDORWJRGNewark0105AMERICAN FALCONKMJAJacksonville50AMERICAN MERLINWRGYNorfolk30AMERICANALADX2New Orleans024AMERICANALADX2New Orleans024	63	31	175
ALLIGATOR FORTUNEELFK7Seattle350ALLIGATOR GLORYELJP2Seattle146ALLIGATOR GLORYELFN8Seattle10ALLIGATOR HOPEELFN8Seattle4828ALLIGATOR STRENGTH3FAK5Oakland4147ALLGATOR STRENGTHBAK5Oakland3624ALLGATOR STRENGTHBBIMiami593685AMAZONS6BJNorfolk3543AMBASSADOR BRIDGE3ETH9Oakland62129AMERICAN CONDORWJRGNewark0105AMERICAN CORMORANTKGOPJacksonville50AMERICAN MERLINWRGYNorfolk330AMERICAN MERLINWRGYNorfolk30AMERICANALADX2New Orleans024AMERICANALADX2New Orleans024AMERICANALADX2Norfolk819	104	44	253
ALLIGATOR GLORYELJP2Seattle146ALLIGATOR HOPEELFN8Seattle10ALLIGATOR HOPEELFN8Seattle4828ALLIGATOR LIBERTYJFUGSeattle4828ALLIGATOR STRENGTH3FAK5Oakland4147ALMERIA LYKESWGMJHouston3624ALPENAWAV4647Cleveland8772ALTAIRDBBIMiami593685AMAZONS6BJNorfolk3543AMBASSADOR BRIDGE3ETH9Oakland62129AMERICA STARC6IZ2Houston2364AMERICAN CONDORWJRGNewark0105AMERICAN CORMORANTKGOPJacksonville50AMERICAN MERLINWRGYNorfolk30AMERICANALADX2New Orleans024AMERICANALADX2New Orleans024AMERICAN KESPUCCIICBANorfolk819	20	77	139
ALLIGATOR HOPEELFN8Seattle10ALLIGATOR LIBERTYJFUGSeattle4828ALLIGATOR STRENGTH3FAK5Oakland4147ALMERIA LYKESWGMJHouston3624ALPENAWAV4647Cleveland8772ALTAIRDBBIMiami593685AMAZONS6BJNorfolk3543AMBASSADOR BRIDGE3ETH9Oakland62129AMERICA STARC6IZ2Houston2364AMERICAN CONDORWIRGNewark0105AMERICAN CORMORANTKGOPJacksonville50AMERICAN MERLINWRGYNorfolk30AMERICANALADX2New Orleans024AMERICANAICBANorfolk819	0	0	35
ALLIGATOR LIBERTYJFUGSeattle4828ALLIGATOR STRENGTH3FAK5Oakland4147ALMERIA LYKESWGMJHouston3624ALPENAWAV4647Cleveland8772ALTAIRDBBIMiami593685AMAZONS6BJNorfolk3543AMBRICA STARC6JZ2Houston2364AMERICAN CONDORWJRGNewark0105AMERICAN FALCONKGOPJacksonville50AMERICAN MERLINWRGYNorfolk30AMERICANALADX2New Orleans024AMERICANALADX2Norfolk819	14	12	46
ALLIGATOR STRENGTH3FAK5Oakland4147ALMERIA LYKESWGMJHouston3624ALPENAWAV4647Cleveland8772ALTAIRDBBIMiami593685AMAZONS6BJNorfolk3543AMBASSADOR BRIDGE3ETH9Oakland62129AMERICA STARC6JZ2Houston2364AMERICAN CONDORWJRGNewark0105AMERICAN FALCONKMJAJacksonville50AMERICAN MERLINWRGYNorfolk30AMERICANALADX2New Orleans024AMERIGO VESPUCCIICBANorfolk819	0	0	1
ALMERIA LYKESWGMJHouston3624ALPENAWAV4647Cleveland8772ALTAIRDBBIMiami593685AMAZONS6BJNorfolk3543AMBASSADOR BRIDGE3ETH9Oakland62129AMERICA STARC6JZ2Houston2364AMERICAN CONDORWJRGNewark0105AMERICAN CORMORANTKGOPJacksonville50AMERICAN MERLINWRGYNorfolk30AMERICANALADX2New Orleans024AMERIGO VESPUCCIICBANorfolk819	67	18	161
ALPENAWAV4647Cleveland8772ALTAIRDBBIMiami593685AMAZONS6BJNorfolk3543AMBASSADOR BRIDGE3ETH9Oakland62129AMERICA STARC6IZ2Houston2364AMERICAN CONDORWJRGNewark0105AMERICAN CORMORANTKGOPJacksonville50AMERICAN MERLINWRGYNorfolk30AMERICANALADX2New Orleans024AMERIGO VESPUCCIICBANorfolk819	48	58	194
ALTAIRDBBIMiami593685AMAZONS6BJNorfolk3543AMBASSADOR BRIDGE3ETH9Oakland62129AMERICA STARC6IZ2Houston2364AMERICAN CONDORWJRGNewark0105AMERICAN CORMORANTKGOPJacksonville50AMERICAN FALCONKMIAJacksonville00AMERICAN MERLINWRGYNorfolk30AMERICANALADX2New Orleans024AMERIGO VESPUCCIICBANorfolk819	30	48	138
AMAZONS6BJNorfolk3543AMBASSADOR BRIDGE3ETH9Oakland62129AMERICA STARC6JZ2Houston2364AMERICAN CONDORWJRGNewark0105AMERICAN CORMORANTKGOPJacksonville50AMERICAN FALCONKMJAJacksonville00AMERICAN MERLINWRGYNorfolk30AMERICANALADX2New Orleans024AMERIGO VESPUCCIICBANorfolk819	28	58	245
AMBASSADOR BRIDGE3ETH9Oakland62129AMERICA STARC6JZ2Houston2364AMERICAN CONDORWJRGNewark0105AMERICAN CORMORANTKGOPJacksonville50AMERICAN FALCONKMJAJacksonville00AMERICAN MERLINWRGYNorfolk30AMERICANALADX2New Orleans024AMERIGO VESPUCCIICBANorfolk819	576	671	2525
AMERICA STARC6JZ2Houston2364AMERICAN CONDORWJRGNewark0105AMERICAN CORMORANTKGOPJacksonville50AMERICAN FALCONKMJAJacksonville00AMERICAN MERLINWRGYNorfolk30AMERICANALADX2New Orleans024AMERIGO VESPUCCIICBANorfolk819	49	21	148
AMERICAN CONDORWJRGNewark0105AMERICAN CORMORANTKGOPJacksonville50AMERICAN FALCONKMJAJacksonville00AMERICAN MERLINWRGYNorfolk30AMERICANALADX2New orleans024AMERIGO VESPUCCIICBANorfolk819	57	61	309
AMERICAN CORMORANTKGOPJacksonville50AMERICAN FALCONKMJAJacksonville00AMERICAN MERLINWRGYNorfolk30AMERICANALADX2New Orleans024AMERIGO VESPUCCIICBANorfolk819	100	52	239
AMERICAN FALCONKMJAJacksonville00AMERICAN MERLINWRGYNorfolk30AMERICANALADX2New Orleans024AMERIGO VESPUCCIICBANorfolk819	70	93	268
AMERICAN MERLINWRGYNorfolk30AMERICANALADX2New Orleans024AMERIGO VESPUCCIICBANorfolk819	99	0	104
AMERICANALADX2New Orleans024AMERIGO VESPUCCIICBANorfolk819	72	24	96
AMERIGO VESPUCCI ICBA Norfolk 8 19	55	0	58
	15	12	51
ANAHUAC FLEV3 Long Reach 5 26	22	0	49
	17	22	70
ANASTASIS 9HOZ Miami 0 15	3	1	19
ANATOLIY KOLESNICHENKO UINM Seattle 19 8	12	17	56
ANDERS MAERSK OXIT2 Long Beach 62 70	72	37	241
ANKERGRACHT PCQL Baltimore 31 48	20	15	114
ANNA MAERSK OYKS2 Long Beach 5 45	35	55	140
APL CHINA V7AL5 Seattle 18 52	38	55	163
APL JAPAN V7AL7 Seattle 35 29	171	71	306
APL KOREA WCX8883 Seattle 29 0	0	0	29
APL SINGAPORE WCX8812 Seattle 101 0	0	0	101
APL THAILAND WCX8882 Seattle 83 0	0	0	83
APOLLOGRACHT PCSV Baltimore 34 3	0	1	38
ARABIAN SEA C6QS Miami 0 12	15	21	48
ARCO ALASKA KSBK Long Beach 6 34	10	0	50
ARCO ANCHORAGE WCIO Long Beach 0 12	3	0	15

VOS Cooperative Ship Reports

Continued from Page 69

SHIPNAME	CALL	PORT	MAY	JUN	JUL	AUG	TOTAL
ARCO CALIFORNIA	WMCV	Long Beach	1	0	9	24	34
ARCO FAIRBANKS	WGWB	Long Beach	12	12	8	14	46
ARCO INDEPENDENCE	KLHV	Long Beach	17	24	19	6	66
ARCO JUNEAU	KSBG	Long Beach	0	12	10	3	25
ARCO PRUDHOE BAY	KPFD WH DE	Long Beach	1	0	4	0	5
ARCO SAG RIVER ARCO SPIRIT	WLDF KHLD	Long Beach Long Beach	8 19	18 14	11 14	4	41 49
ARCO JEXAS	KNFD	Long Beach	19	14	14	19	38
ARCTIC SUN	ELQB8	Long Beach	12	14	57	36	121
ARCTIC UNIVERSAL	4QUL	Baltimore	75	63	46	61	245
ARGONAUT	KFDV	Newark	15	26	54	44	139
ARIES	KGBD	New York City	0	0	94	37	131
ARINA ARCTICA	OVYA2	Miami	137	42	77	84	340
ARKTIS LIGHT	OZBL2	Miami	0	73	18	108	199
ARKTIS SPRING	OWVD2	Miami	0	59	42	48	149
ARMCO	WE6279	Cleveland	53 67	50	74 75	72	249
ARTHUR M. ANDERSON ARTHUR MAERSK	WE4805 OXRS2	Chicago Long Beach	40	58 59	75 49	76 6	276 154
ASPHALT COMMANDER	WFJN	New Orleans	40	18	19	2	39
ATLANTIC	3FYT	Miami	230	219	207	226	882
ATLANTIC BULKER	3FSO4	Miami	4	44	0	58	106
ATLANTIC CARTIER	C6MS4	Norfolk	24	0	18	10	52
ATLANTIC COMPANION	SKPE	Newark	22	17	25	32	96
ATLANTIC COMPASS	SKUN	Norfolk	37	16	37	16	106
ATLANTIC CONCERT	SKOZ	Norfolk	17	40	9	0	66
ATLANTIC CONVEYOR	C6NI3	Norfolk	5	9	7	3	24
ATLANTIC ERIE	VCQM	Baltimore	12	11	19	16	58
ATLANTIC NOVA	3FWT4	Seattle	13	0	0	0	13
ATLANTIC OCEAN	C6T2064	Newark	15	0	0	51	66
ATLANTIC SUPERIOR ATLANTIS	C6BT8 KAQP	Baltimore New Orleans	0 30	32 0	23 15	22 11	77 56
AUCKLAND STAR	C6KV2	Baltimore	30	54	52	58	203
AUSTRAL RAINBOW	WEZP	New Orleans	6	12	64	27	109
AUTHOR	GBSA	Houston	35	54	27	39	155
AXEL MAERSK	OXSF2	Oakland	0	26	52	83	161
B. T. ALASKA	WFQE	Long Beach	8	104	20	31	163
BARBARA ANDRIE	WTC9407	Chicago	10	23	12	32	77
BARBICAN SPIRIT	DVFS	Miami	44	102	29	42	217
BARRINGTON ISLAND	C6QK	Miami	68	38	84	71	261
BAY BRIDGE	ELES7 P3HR2	Seattle	31 0	17	25 51	14 88	87
BELGRANO BELLONA	3FEA4	Houston Jacksonville	3	45 0	0	88 0	184 3
BERING SEA	C6YY	Miami	39	94	0	0	133
BERNARDO QUINTANA A	C6KJ5	New Orleans	43	41	2	24	110
BLEST FUTURE	DUHE	Seattle	1	0	0	0	1
BLOSSOM FOREVER	DZSL	Seattle	0	30	64	119	213
BLUE GEMINI	3FPA6	Seattle	79	34	24	8	145
BLUE HAWK	D5HZ	Norfolk	32	0	0	0	32
BLUENOVA	3FDV6	Seattle	21	66	56	10	153
BLUE RIDGE	KNJD	Oakland	3	0	0	0	3
BONN EXPRESS BOSPORUS BRIDGE	DGNB 2EMV2	Houston	666 72	676 73	138	178 48	1658
BOW TRIGGER	3FMV3 3FOT3	Oakland New York City	0	42	65	34	265 141
BPADMIRAL	ZCAK2	Houston	0	17	8	1	26
BREMEN EXPRESS	9VUM	Norfolk	0	308	659	613	1580
BRIGHT PHOENIX	DXNG	Seattle	80	56	77	51	264
BRIGHT STATE	DXAC	Seattle	44	0	0	0	44
BRIGIT MAERSK	OXVW4	Oakland	28	53	58	45	184
BRISBANE STAR	C6LY4	Seattle	64	31	9	24	128
BRITISH ADVENTURE	ZCAK3	Seattle	16	2	19	56	93
BRITISH RANGER	ZCAS6	Houston	90 55	65	55	94 54	304
BROOKLYN BRIDGE BRUCE SMART	3EZJ9 ELOF4	Oakland Oakland	55 63	61 25	64 61	54 0	234 149
BRUCE SMARI BT NAVIGATOR	VRIU	New Orleans	03	25	0	10	31
				0		4	4
BT NESTOR		New York City	0	0	0		4
BT NESTOR BUCKEYE	ZCBL4 WAQ3520	New York City Cleveland	0 0	105	0 46	58	209
	ZCBL4						
BUCKEYE	ZCBL4 WAQ3520	Cleveland	0	105	46	58	209
BUCKEYE BUNGA ORKID DUA BUNGA ORKID SATU BUNGA SAGA TIGA	ZCBL4 WAQ3520 9MBQ4 9MBQ3 9MBM8	Cleveland Seattle Seattle Seattle	0 21 24 0	105 0 0 49	46 47 0 104	58 18 0 83	209 86 24 236
BUCKEYE BUNGA ORKID DUA BUNGA ORKID SATU BUNGA SAGA TIGA BURNS HARBOR	ZCBL4 WAQ3520 9MBQ4 9MBQ3 9MBM8 WQZ7049	Cleveland Seattle Seattle Seattle Chicago	0 21 24 0 170	105 0 49 120	46 47 0 104 178	58 18 0 83 150	209 86 24 236 618
BUCKEYE BUNGA ORKID DUA BUNGA ORKID SATU BUNGA SAGA TIGA	ZCBL4 WAQ3520 9MBQ4 9MBQ3 9MBM8	Cleveland Seattle Seattle Seattle	0 21 24 0	105 0 0 49	46 47 0 104	58 18 0 83	209 86 24 236



VOS Cooperative Ship Reports

Continued from Page 70

SHIPNAME	CALL	PORT	MAY	JUN	JUL	AUG	TOTAL
CALIFORNIA CURRENT	ELMG2	New Orleans	40	30	67	18	155
CALIFORNIA HIGHWAY	3FHQ4	Seattle	7	0	0	0	7
CALIFORNIA JUPITER	ELKU8	Long Beach Seattle	44 0	58	25	49	176
CALIFORNIA LUNA CALIFORNIA MERCURY	3EYX5 JGPN	Seattle	41	31 0	31 37	27 1	89 79
CALIFORNIA MERCUR I CALIFORNIA PEGASUS	3EPB6	Oakland	18	19	12	17	66
CALIFORNIA SATURN	ELKU9	Norfolk	0	8	15	6	29
CALIFORNIA TRITON	S6DB	Long Beach	0	8	0	0	8
CALIFORNIA ZEUS	ELJP8	Oakland	0	24	35	151	210
CANBERRA	GBVC	Miami	0	8	6	9	23
CAPEBREEZE	DUGK	Seattle	0	12	2	15	29
CAPE CHARLES	3EFX5	Seattle	16	15	12	15	58
CAPE HENRY CAPE HENRY	3ENQ9 KNJH	Norfolk Norfolk	16 16	21 0	16 0	22 0	75 16
CAPE MAY	JBCN	Norfolk	30	10	11	10	61
CAPERISE	KAFG	Norfolk	0	10	0	0	1
CAPE WASHINGTON	WRGH	Baltimore	Ő	48	ů 0	Ő	48
CAPT STEVEN L BENNETT	KAXO	New Orleans	24	0	0	0	24
CARDIGAN BAY	ZCBF5	New York City	61	45	58	50	214
CARIBBEAN BULKER	C6PL3	New Orleans	52	0	0	0	52
CARLA A. HILLS	ELBG9	Oakland	80	31	103	27	241
CAROLINA	WYBI	Jacksonville	24	0	0	0	24
CASON J. CALLAWAY	WE4879	Chicago	29	96	63	112	300
CELEBRATION	ELFT8	Miami	2 4	0	25	43 7	70
CENTURY CENTURY HIGHWAY #2	ELQX6 3EJB9	Miami Long Beach	4 20	14 11	15 5	19	40 55
CENTURY HIGHWAY NO. 1	3FFJ4	Houston	20	3	22	0	34
CENTURY HIGHWAY_NO. 3	8JNP	Houston	11	16	13	20	60
CENTURY LEADER NO. 1	3FBI6	Houston	24	36	15	40	115
CGM PROVENCE	DEGM	Houston	0	20	10	12	42
CHARLES E. WILSON	WZE4539	Cleveland	0	58	30	22	110
CHARLES ISLAND	C6JT	Miami	64	62	12	42	180
CHARLES LYKES	3EJT9	Baltimore	33	12	60	37	142
CHARLES M. BEEGHLEY	WL3108	Cleveland	5	120	106	37	268
CHARLES PIGOTT	5LPA	Oakland	0	0	84	32	116
CHASTINE MAERSK	OWNJ2 KNCX	New York City	0	44 25	27 75	34 44	105 144
CHELSEA CHEMBULK FORTITUDE	3ESF7	New York City Norfolk	0	25 0	33	44 55	144 88
CHEMICAL PIONEER	KAFO	Houston	24	20	58	142	244
CHESAPEAKE TRADER	WGZK	Houston	43	9	77	54	183
CHEVRON ARIZONA	KGBE	Miami	23	20	2	0	45
CHEVRON ATLANTIC	C6KY3	New Orleans	66	89	47	0	202
CHEVRON COLORADO	KLHZ	Oakland	0	40	100	35	175
CHEVRON EDINBURGH	VSBZ5	Oakland	105	38	3	166	312
CHEVRON EMPLOYEE PRIDE	C6MC5	Baltimore	54	47	14	0	115
CHEVRON FELUY	ELIN ELRC4	Houston New Orleans	0	0	77 0	0 17	77 17
CHEVRON MARINER CHEVRON MISSISSIPPI	WXBR	Oakland	42	26	41	32	17
CHEVRON NAGASAKI	A8BK	Oakland	42 91	20	74	50	215
CHEVRON PERTH	C6KQ8	Oakland	63	0	0	0	63
CHEVRON SOUTH AMERICA	ZCAA2	New Orleans	73	101	20	46	240
CHIEF GADAO	WEZD	Oakland	37	10	78	66	191
CHILEAN EXPRESS	3EME7	Norfolk	0	1	0	5	6
CHINA HOPE	ELQF5	Seattle	0	0	0	2	2
CHIQUITA BARU	ZCAY7	Jacksonville	44	44	31	56	175
CHIQUITA BELGIE	C6KD7	Baltimore	50	36	47	34	167
CHIQUITA BREMEN CHIQUITA BRENDA	ZCBC5 ZCBE9	Miami Miami	36 58	30 47	33 72	38 78	137 255
CHIQUITA DEUTSCHLAND	C6KD8	Baltimore	40	62	56	27	185
CHIQUITA ELKESCHLAND	ZCBB9	Miami	22	72	67	55	216
CHIQUITA FRANCES	ZCBD9	Miami	60	52	51	60	223
CHIQUITA ITALIA	C6KD5	Baltimore	38	36	27	19	120
CHIQUITA JEAN	ZCBB7	Jacksonville	50	41	20	30	141
CHIQUITA JOY	ZCBC2	Miami	56	58	26	19	159
CHIQUITA NEDERLAND	C6KD6	Baltimore	51	8	19	12	90
CHIQUITA ROSTOCK	ZCBD2	Miami	65	43	53	41	202
CHIQUITA SCANDINAVIA	C6KD4	Baltimore	62	32	28	23	145
CHIQUITA SCHWEIZ	C6KD9	Baltimore	39	76	38	48	201
CHITTINAD TRADITION CHO YANG ATLAS	VTRX DQVH	New Orleans Seattle	5 48	0 0	0 0	0 0	5 48
CHOYANG VISION	9VOQ	Seattle	48 21	23	82	80	206
CIELO DI FIRENZE	V2SM	Long Beach	0	158	24	48	230
CIELO DI FIRENZE		Long Beach	0	130	24	40	250

VOS Cooperative Ship Reports

Continued from Page 71

SHIP NAME	CALL	PORT	MAY	JUN	JUL	AUG	TOTAL
CITY OF DURBAN	GXIC	Long Beach	88	62	84	53	287
CLEVELAND	KGXA	Houston	17	64	40	97	218
CLIFFORD MAERSK	OXME2	Newark	0	0	0	11 9	11
CMS ISLAND EXPRESS COASTAL EAGLE POINT	J8NX WHMK	Miami Houston	10 0	12 1	17 0	9	48 1
COLUMBIA BAY	WRB4008	Houston	7	0	0	0	7
COLUMBIA STAR	WSB2018	Cleveland	133	163	90	63	449
COLUMBIA STAR	C6HL8	Long Beach	79	63	52	72	266
COLUMBINE	3ELQ9	Baltimore	24	6	51	96	177
COLUMBUS AMERICA	ELSX2	Norfolk	56	3	30	54	143
COLUMBUS AUSTRALIA	ELSX3	Houston	48 48	38	48	37	171
COLUMBUS CALIFORNIA COLUMBUS CANADA	ELUB7 ELQN3	Long Beach Seattle	48 0	29 34	43 83	45 75	165 192
COLUMBUS NEW ZEALAND	ELSX4	Newark	0	23	20	11	54
COLUMBUS QUEENSLAND	ELUB9	Norfolk	7	13	23	20	63
COLUMBUS VICTORIA	ELUB6	Long Beach	101	46	50	57	254
CONDOLEEZZA RICE	C6OK	Baltimore	57	0	0	0	57
CONTSHIP AMERICA	3EIP3	Houston	66	13	11	21	111
COPACABANA	PPXI 2FED 5	Norfolk	22 0	0	34 0	23	79
CORAL HIGHWAY CORDELIA	3FEB5 3ESJ3	Jacksonville Long Beach	8	16 20	38	1 10	17 76
CORMORANT ARROW	C6IO9	Seattle	5	20	3	2	17
CORNELIA MAERSK	OXIF2	Norfolk	0	29	0	0	29
CORNUCOPIA	KPJC	Oakland	13	1	2	9	25
CORPUS CHRISTI	WMRU	Houston	0	13	180	3	196
CORWITH CRAMER	WTF3319	Norfolk	39	0	71	0	110
COSMOWAY	3EVO3	Seattle	12	0	0	5	17
COURIER COURTNEY BURTON	KCBK WE6970	Houston Cleveland	0 111	20 169	32 83	15 77	67 440
COURTNEY BURION COURTNEY L	ZCAQ8	Baltimore	53	169	83 36	0	440 97
CRISTOFORO COLOMBO	ICYS	Norfolk	0	8	0	6	14
CROATIA EXPRESS	9HZC3	New York City	0	1	2	3	6
CROWN OF SCANDINAVIA	OXRA6	Miami	85	87	100	98	370
CROWN PRINCESS	ELGH5	Miami	0	188	36	3	227
CSK UNITY	9VPU	Seattle	0	62	13	24	99
CSL ATLAS	C6IL3 D5XH	Baltimore Seattle	13 1	0 20	0 4	0 11	13 36
CSL CABO CSS HUDSON	CGDG	Norfolk	49	20 49	4 49	42	189
DAGMAR MAERSK	DHAF	New York City	53	9	0	-12	62
DAISHIN MARU	3FPS6	Seattle	82	0	0	22	104
DANIA PORTLAND	OXEH2	Miami	58	50	2	33	143
DARYA PREETH	VRUX8	Long Beach	0	25	0	0	25
DAWN PRINCESS	ELTO4	Miami	11	0	0	0	11
DELAWARE TRADER DENALI	WXWL WSVR	Long Beach Long Beach	73 27	22 90	0 67	55 40	150 224
DESTINY	3FKZ3	Miami	92	90 46	128	161	427
DG COLUMBIA	PPSL	Norfolk	43	78	156	64	341
DIAMOND STAR	VCBW	New Orleans	0	2	0	5	7
DIRCH MAERSK	OXQP2	Long Beach	34	51	40	32	157
DIRECT CONDOR	DQEB	Long Beach	0	51	58	43	152
DIRECT EAGLE	C6BJ9 C6MP7	Long Beach	0	57	18	29	104
DIRECT FALCON DIRECT KEA	C6MP7 C6MP8	Long Beach Long Beach	0 46	48 57	67 30	41 52	156 185
DIRECT KIWI	C6MP9	Long Beach	46 29	57 69	30 48	52 26	185
DIRECT KOOKABURRA	C6MQ2	Long Beach	41	19	25	34	119
DOCK EXPRESS 10	PJRO	Baltimore	55	32	29	1	117
DOCK EXPRESS 20	PJRF	Baltimore	1	61	0	40	102
DOCTOR LYKES	3ELF9	Baltimore	25	29	87	25	166
DORTHE MAERSK	DHPD	New York City	0	37	28	18	83
DORTHE OLDENDORFF DRAGOR MAERSK	ELQJ6 OXPW2	Seattle Long Beach	8 7	24 0	92 0	8 0	132 7
DUBROVNIK EXPRESS	9HOO3	Norfolk	0	29	21	24	74
DUCHESS	KRCJ	Newark	0	6	1	0	7
DUHALLOW	ZCBH9	Baltimore	70	72	95	58	295
DUNCAN ISLAND	C6JS	Miami	47	108	79	46	280
DUSSELDORFEXPRESS	S6IG	Long Beach	381	667	209	8	1265
E.P. LE QUEBECOIS	CG3130	Norfolk	40	220	231	236	727
EAGLE BEAUMONT	S6JO	New York City	2	0	0	0	2
EARL W. OGLEBAY EASTERN BRIDGE	WZE7718 C6JY9	Cleveland Baltimore	0 0	5 0	0 0	0 84	5 84
ECSTASY	ELNC5	Miami	0	39	20	84 82	141
EDELWIESS	VRUM3	Seattle	39	0	20	47	108



Continued from Page 72

SHIPNAME	CALL	PORT	MAY	JUN	JUL	AUG	TOTAL
EDGAR B. SPEER	WQZ9670	Chicago	147	69	93	76	385
EDWARD L. RYERSON	WM5464	Chicago	16	0	0	0	16
EDWIN H. GOTT EDYTH L	WXQ4511	Chicago Baltimore	90 23	142 11	0 12	305 8	537 54
EIDELWEISS	C6YC 3FGE2	Seattle	23 5	0	12	8	54 5
ELATION	3FOC5	Miami	31	0	0	0	31
ELISE SHULTE	P3NP4	Miami	0	23	58	2	83
ELLEN KNUDSEN	LAKZ4	Norfolk	0	0	1	0	1
ELLIOTT BAY	DZFF	Seattle	53	64	130	50	297
ELSBERG	J8PG	Miami	8	0	0	0	8
ELTON HOYT II	WE3993	Cleveland	0	58	41	2	101
EMPIRE STATE ENCHANTMENT OF THE SEAS	KKFW LAXA4	New York City Miami	11 2	63 0	44 0	0	118 2
ENDEAVOR	WAUW	New York City	8	0	0	0	8
ENDURANCE	WAUU	New York City	16	0	0	0	16
ENERGY ENTERPRISE	WBJF	Baltimore	1	0	0	0	1
ENGLISH STAR	C6KU7	Long Beach	66	79	83	71	299
EQUINOX	DPSC	Baltimore	0	37	36	19	92
EUROPA	DLAL	Miami	0	0	4	8	12
EVER DELUXE	3FBE8	Norfolk	14	0	0	0	14
EVER GAINING EVER GARDEN	BKJO BKHB	Norfolk Norfolk	0	0	0	5 7	5 7
EVER GARDEN EVER GATHER	BKHA	Newark	0	0	11	6	17
EVER GENERAL	BKHY	Baltimore	7	4	0	0	11
EVER GIVEN	BKJJ	Long Beach	0	1	0	0	1
EVER GLEEFUL	BKJY	Long Beach	0	12	0	0	12
EVER GUARD	3ESL2	Seattle	0	2	0	0	2
EVER GUEST	BKJH	Norfolk	2	2	0	8	12
EVER LAUREL	BKHH	Long Beach	4	0	0	0	4
EVER LEVEL EVER RACER	BKHJ 3FJL4	Miami Norfolk	0 0	15 0	25 6	1 11	41 17
EVER REPUTE	3FRZ4	New York City	0	0	0	4	4
EVER RESULT	3FSA4	Norfolk	0	9	15	0	24
EVER RIGHT	3FML3	Long Beach	0	4	0	0	4
EVER ROUND	3FQN3	Long Beach	4	1	0	0	5
EVER ULTRA	3FEJ6	Seattle	0	36	43	42	121
EVER UNION	3FFG7	Seattle	6	0	35	27	68
EVER UNIQUE	3FXQ6	Seattle	3	0	0	8	11
EVER UNISON EVER UNITED	3FTL6 3FMQ6	Long Beach Seattle	0	1	62 0	43 2	106 3
EXCELSIOR	V7AZ2	Baltimore	32	107	20	44	203
EXEMPLAR	V7AZ3	Baltimore	0	48	62	60	170
EXPORT PATRIOT	WCJY	Newark	0	10	72	88	170
FAIRLIFT	PEBM	Norfolk	35	54	39	43	171
FAIRMAST	PJLC	Norfolk	31	0	2	0	33
FANAL TRADER	VRUY4	Seattle	64	25	92	84	265
FANTASY	ELKI6	Miami	19 109	22 88	18 54	9 549	68 800
FARALLON ISLAND FASCINATION	FARIS 3EWK9	Oakland Miami	8	30	34	25	800 96
FAUST	WRYX	Jacksonville	45	26	58	36	165
FERNCROFT	LLEJ3	Long Beach	0	10	40	8	58
FIDELIO	WQVY	Jacksonville	31	55	106	34	226
FLAMENGO	PPXU	Norfolk	0	0	118	77	195
FLORAL LAKE	3FFA5	Seattle	0	3	0	0	3
FOREST CHAMPION	3FSH3	Seattle	0	37	0	0	37
FOREST TRADER	A8GJ	Seattle	0	0	12	22	34
FRANCES HAMMER FRANCES L	KRGC C6YE	Jacksonville Baltimore	0 1	23 216	47 37	42 17	112 271
FRANCES E FRANKFURT EXPRESS	9VPP	New York City	21	210	22	5	73
FRED R. WHITE JR	WAR7324	Cleveland	35	37	0	0	73
FREEPORT EXPRESS	V2AJ5	New York City	0	24	49	32	105
G AND C PARANA	LADC2	Long Beach	17	0	0	0	17
GALAXY ACE	VRUI2	Jacksonville	0	0	0	19	19
GALVESTON BAY	WPKD	Houston	51	20	119	71	261
GEETA	VRUL7	New Orleans	0	0	0	1	1
GEORGE A. SLOAN	WA5307	Chicago	73	81	64	87 26	305
GEORGE A. STINSON GEORGE H. WEVERHAEUSER	WCX2417	Cleveland Oakland	119 50	142 114	38 59	36	335 249
GEORGE H. WEYERHAEUSER GEORGE SCHULTZ	C6FA7 ELPG9	Baltimore	50 47	53	59 49	26 47	249 196
GEORGE WASHINGTON BRIDGE	JKCF	Long Beach	47 80	33 46	101	47 57	284
GEORGIA RAINBOW II	3ERJ8	Jacksonville	49	8	37	0	94

VOS Cooperative Ship Reports

Continued from Page 73

SHIP NAME	CALL	PORT	MAY	JUN	JUL	AUG	TOTAL
GINGA MARU	JFKC	Long Beach	0	0	98	88	186
GLOBAL MARINER	WWXA	Baltimore	24	7	33	0	64
GLOBAL NEXTAGE	XYLV	Seattle	0	1	0	0	1
GLORIOUS SUCCESS	DUHN	Seattle	10	46	28	18	102
GLORIOUS SUN	DVTR	Seattle	0	0	71	61	132
GOLDEN BEAR	NMRY KIOH	Oakland Long Baseh	65 82	170 52	0 5	0 184	235 323
GOLDEN GATE GOLDEN GATE BRIDGE	3FWM4	Long Beach Seattle	82 51	52	55	55	212
GOPHER STATE	WCJV	Norfolk	0	0	0	1	1
GRANDEUR OF THE SEAS	ELTO9	Miami	24	0	Õ	0	24
GREAT LAND	WFDP	Seattle	64	31	25	61	181
GREEN BAY	KGTH	Long Beach	0	91	24	9	124
GREEN ISLAND	KIBK	New Orleans	0	34	33	9	76
GREEN LAKE	KGTI	Baltimore	74	158	65	86	383
GREEN MAYA	3ETA5	Seattle	0 1	13 8	15 3	12 7	40
GREEN RAINIER GREEN RIDGE	3ENI3 WRYL	Seattle Seattle	10	8 0	13	79	19 102
GREEN SASEBO	3EUT5	Seattle	10	24	47	31	102
GRETKE OLDENDORFF	ELQJ7	Seattle	0	166	0	36	202
GROTON	KMJL	Newark	42	37	62	12	153
GROWTH RING	3ECN7	Seattle	0	67	0	0	67
GUANAJUATO	ELMH8	Jacksonville	12	33	134	35	214
GUAYAMA	WZJG	Jacksonville	25	43	148	142	358
GULFCURRENT	ELMF9	New Orleans	0	191	17	0	208
GULF SPIRIT	ELIH8	Houston	0	0	0	16	16
GULL ARROW GYPSUM BARON	C6KB4	Baltimore	0	1	10 44	0 44	11
GYPSUM KING	ZCAN3 ZCAN2	Norfolk Miami	0	31 49	44 48	44 44	119 141
H. LEE WHITE	WZD2465	Cleveland	0	37	40	44	37
HADERA	ELBX4	Baltimore	0	2	0	2	4
HANJIN BARCELONA	3EXX9	Long Beach	0	11	12	0	23
HANJIN BREMEN	D7YG	Seattle	10	0	1	3	14
HANJIN FELIXSTOWE	D9TJ	Seattle	11	2	0	3	16
HANJIN HAMBURG	D9TP	Long Beach	0	4	0	0	4
HANJIN KAOHSIUNG	D9TW	Seattle	9	5	5	0	19
HANJIN LE HAVRE	D9SY	Seattle	0	5 0	8 0	7 7	20
HANJIN OAKLAND HANJIN PORTLAND	D9SG 3FSB3	Long Beach Newark	0	4	6	1	7 19
HANJIN SEATTLE	D9SF	Seattle	9	0	0	0	9
HANJIN SHANGHAI	3FGI5	Newark	0	11	5	12	28
HANJIN SINGAPORE	D9TX	Long Beach	0	0	0	3	3
HANJIN TOKYO	3FZJ3	New York City	1	5	4	0	10
HANJIN VANCOUVER	D9TK	Long Beach	13	0	0	0	13
HANSA CARRIER	ELTY7	Norfolk	0	22	22	0	44
HARBOUR BRIDGE	ELJH9	Seattle	43	19	20	24	106
HEICON	P3TA4	Norfolk	3	37	11	0	51
HEIDELBERG EXPRESS HEKABE	DEDI C6OU2	Houston New Orleans	690 0	475 11	360 30	677 33	2202 74
HELVETIA	OXRO2	Jacksonville	0	26	52	33 7	85
HENRY HUDSON BRIDGE	JKLS	Long Beach	0	60	46	85	191
HERBERT C. JACKSON	WL3972	Cleveland	0	41	26	29	96
HOEGH CLIPPER	C6IM8	Seattle	0	3	1	0	4
HOEGH DRAKE	ZHEN7	Norfolk	0	31	0	0	31
HOEGH DYKE	C6OX2	Long Beach	26	11	9	19	65
HOEGH MERIT	C6IN3	Seattle	0	12	6	0	18
HOEGH MINERVA	C6IM6	Seattle	0	54	18	0	72
HOLCK LARSEN HONSHU SILVIA	VTFJ 3EST7	Cleveland Seattle	2 63	2 92	2 30	0 43	6 228
HOOD ISLAND	C6LU4	Newark	45	12	21	30	108
HOUSTON	FNXB	Houston	14	42	44	49	149
HOUSTON EXPRESS	DLBB	Houston	40	29	32	63	164
HUAL INGRITA	LAUX2	Jacksonville	0	6	2	0	8
HUAL ROLITA	LAVG4	Jacksonville	0	0	14	0	14
HUMACAO	WZJB	Norfolk	33	29	141	78	281
HUMBERGRACHT	PEUQ	Houston	30	33	36	18	117
HUME HIGHWAY	3EJO6	Jacksonville	4	25	27	19	75
HYUNDAI DISCOVERY	3FFR6	Seattle	35	39	45	48	167
HYUNDAI DYNASTY	P3BA7	Long Beach	0	54	48	40	142
HYUNDAI FIDELITY HYUNDAI EOPTUNE	DNAG 3ELG6	Long Beach Seattle	0	59	29 31	97 23	185
HYUNDAI FORTUNE HYUNDAI FREEDOM	3FLG6 3FFS6	Seattle	11 5	11 60	31 11	23 13	76 89
HYUNDAI INDEPENDENCE	3FDY6	Seattle	31	90	39	38	198
	51 5 10	Seattle	51	20	57	50	170



Continued from Page 74

HYUNDAI LIBERTY IMAGINATION INDIAN OCEAN INDIANA HARBOR INLAND SEAS INSPIRATION IOWA TRADER IRENA ARCTICA ISLA DE CEDROS ISLA DE CEDROS ISLA GRAN MALVINA ISLAND BREEZE ISLAND PRINCESS ITB BALTIMORE ITB MOBILE ITB NEW YORK IVER EXPLORER IVER EXPLORER IVER EXPRESS IWANUMA MARU J. DENNIS BONNEY J.A.W. IGLEHART JACKLYN M. JACKSONVILLE JADE ORIENT JADE PACIFIC	3FFT6 3EWJ9 C6T2063 WXN3191 WC16214 3FOA5 KNDM OXTS2 3FOA6 LQOK C6KP GBBM WXKM KXDB WVDG PEXV PEXX 3ESU8 ELLE2 WTP4966 WCV7620 WNDG ELRY6 ELRY5	Seattle Miami New York City Cleveland Chicago Miami Houston Miami Seattle Newark Miami Long Beach Baltimore New York City Newark Houston Houston Seattle Baltimore Cleveland Chicago Baltimore	$ \begin{array}{c} 14\\21\\31\\185\\2\\19\\0\\57\\76\\0\\4\\41\\4\\1\\8\\0\\22\\23\\121\\0\\65\\127\end{array} $	$\begin{array}{c} 6\\ 19\\ 0\\ 123\\ 13\\ 111\\ 3\\ 98\\ 6\\ 18\\ 32\\ 1\\ 13\\ 36\\ 17\\ 0\\ 10\\ 83\\ 28\\ 19\\ 61\\ \end{array}$	$23 \\ 26 \\ 0 \\ 95 \\ 10 \\ 46 \\ 0 \\ 97 \\ 10 \\ 2 \\ 29 \\ 3 \\ 39 \\ 9 \\ 24 \\ 4 \\ 8 \\ 19 \\ 15 \\ 0 \\ 0 \\ 15 \\ 0 \\ 0 \\ 15 \\ 0 \\ 0 \\ 0 \\ 0 \\ 0 \\ 0 \\ 0 \\ 0 \\ 0 \\ $	$\begin{array}{c} 0\\ 36\\ 0\\ 100\\ 7\\ 29\\ 17\\ 127\\ 9\\ 0\\ 0\\ 26\\ 13\\ 48\\ 6\\ 7\\ 17\\ 211\\ 93\\ 0\\ \end{array}$	$\begin{array}{c} 43\\ 102\\ 31\\ 503\\ 32\\ 205\\ 20\\ 379\\ 101\\ 20\\ 65\\ 34\\ 106\\ 101\\ 47\\ 33\\ 58\\ 434\\ 136\\ 84\\ \end{array}$
INDIAN OCEAN INDIANA HARBOR INLAND SEAS INSPIRATION IOWA TRADER IRENA ARCTICA ISLA DE CEDROS ISLA DE CEDROS ISLA GRAN MALVINA ISLAND BREEZE ISLAND PRINCESS ITB BALTIMORE ITB MOBILE ITB NEW YORK IVER EXPLORER IVER EXPLORER IVER EXPRESS IWANUMA MARU J. DENNIS BONNEY J.A.W. IGLEHART JACKLYN M. JACKSONVILLE JADE ORIENT JADE PACIFIC	C6T2063 WXN3191 WCJ6214 3FOA5 KNDM OXTS2 3FOA6 LQOK C6KP GBBM WXKM KXDB WVDG PEXV PEXX 3ESU8 ELLE2 WTP4966 WCV7620 WNDG ELRY6	New York City Cleveland Chicago Miami Houston Miami Seattle Newark Miami Long Beach Baltimore New York City Newark Houston Houston Seattle Baltimore Cleveland Chicago Baltimore	$\begin{array}{c} 31\\ 185\\ 2\\ 19\\ 0\\ 57\\ 76\\ 0\\ 4\\ 4\\ 41\\ 8\\ 0\\ 22\\ 23\\ 121\\ 0\\ 65\end{array}$	$\begin{array}{c} 0 \\ 123 \\ 13 \\ 111 \\ 3 \\ 98 \\ 6 \\ 18 \\ 32 \\ 1 \\ 13 \\ 36 \\ 17 \\ 0 \\ 10 \\ 83 \\ 28 \\ 19 \end{array}$	$\begin{array}{c} 0\\ 95\\ 10\\ 46\\ 0\\ 97\\ 10\\ 2\\ 29\\ 3\\ 39\\ 9\\ 24\\ 4\\ 8\\ 19\\ 15 \end{array}$	$\begin{array}{c} 0\\ 100\\ 7\\ 29\\ 17\\ 127\\ 9\\ 0\\ 26\\ 13\\ 48\\ 6\\ 7\\ 17\\ 211\\ 93 \end{array}$	$\begin{array}{c} 31 \\ 503 \\ 32 \\ 205 \\ 20 \\ 379 \\ 101 \\ 20 \\ 65 \\ 34 \\ 106 \\ 101 \\ 47 \\ 33 \\ 58 \\ 434 \\ 136 \end{array}$
INDIANA HARBOR INLAND SEAS INSPIRATION IOWA TRADER IRENA ARCTICA ISLA DE CEDROS ISLA GRAN MALVINA ISLAND BREEZE ISLAND PRINCESS ITB BALTIMORE ITB MOBILE ITB NEW YORK IVER EXPLORER IVER EXPRESS IWANUMA MARU J. DENNIS BONNEY J.A.W IGLEHART JACKLYN M. JACKSONVILLE JADE ORIENT JADE PACIFIC	WXN3191 WC16214 3FOA5 KNDM OXTS2 3FOA6 LQOK C6KP GBBM WXKM KXDB WVDG PEXV PEXX 3ESU8 ELLE2 WTP4966 WCV7620 WNDG ELRY6	Cleveland Chicago Miami Houston Miami Seattle Newark Miami Long Beach Baltimore New York City Newark Houston Houston Seattle Baltimore Cleveland Chicago Baltimore	185 2 19 0 57 76 0 4 4 41 8 0 22 23 121 0 65	123 13 111 3 98 6 18 32 1 13 36 17 0 10 83 28 19 1	95 10 46 0 97 10 2 29 3 39 9 24 4 8 19 15	$ \begin{array}{c} 100 \\ 7 \\ 29 \\ 17 \\ 127 \\ 9 \\ 0 \\ 0 \\ 26 \\ 13 \\ 48 \\ 6 \\ 7 \\ 17 \\ 211 \\ 93 \\ \end{array} $	$503 \\ 32 \\ 205 \\ 20 \\ 379 \\ 101 \\ 20 \\ 65 \\ 34 \\ 106 \\ 101 \\ 47 \\ 33 \\ 58 \\ 434 \\ 136 \\ 136 \\ 101 \\ 101 \\ 101 \\ 101 \\ 101 \\ 101 \\ 101 \\ 101 \\ 101 \\ 101 \\ 101 \\ 101 \\ 101 \\ 101 \\ 101 \\ 101 \\ 101 \\ 101 \\ 101 \\ 101 \\ 101 \\ 101 \\ 101 \\ 101 \\ 101 \\ 101 \\ 101 \\ 101 \\ 101 \\ 101 \\ 101 \\ 101 \\ 101 \\ 101 \\ 101 \\ 101 \\ 101 \\ 101 \\ 101 \\ 101 \\ 101 \\ 101 \\ 101 \\ 101 \\ 101 \\ 101 \\ 101 \\ 101 \\ 101 \\ 101 \\ 101 \\ 101 \\ 101 \\ 101 \\ 101 \\ 101 \\ 101 \\ 101 \\ 101 \\ 101 \\ 101 \\ 101 \\ 101 \\ 101 \\ 101 \\ 101 \\ 101 \\ 101 \\ 101 \\ 101 \\ 101 \\ 101 \\ 101 \\ 101 \\ 101 \\ 101 \\ 101 \\ 101 \\ 101 \\ 101 \\ 101 \\ 101 \\ 101 \\ 101 \\ 101 \\ 101 \\ 101 \\ 101 \\ 101 \\ 101 \\ 101 \\ 101 \\ 101 \\ 101 \\ 101 \\ 101 \\ 101 \\ 101 \\ 101 \\ 101 \\ 101 \\ 101 \\ 101 \\ 101 \\ 101 \\ 101 \\ 101 \\ 101 \\ 101 \\ 101 \\ 101 \\ 101 \\ 101 \\ 101 \\ 101 \\ 101 \\ 101 \\ 101 \\ 101 \\ 101 \\ 101 \\ 101 \\ 101 \\ 101 \\ 101 \\ 101 \\ 101 \\ 101 \\ 101 \\ 101 \\ 101 \\ 101 \\ 101 \\ 101 \\ 101 \\ 101 \\ 101 \\ 101 \\ 101 \\ 101 \\ 101 \\ 101 \\ 101 \\ 101 \\ 101 \\ 101 \\ 101 \\ 101 \\ 101 \\ 101 \\ 101 \\ 101 \\ 101 \\ 101 \\ 101 \\ 101 \\ 101 \\ 101 \\ 101 \\ 101 \\ 101 \\ 101 \\ 101 \\ 101 \\ 101 \\ 101 \\ 101 \\ 101 \\ 101 \\ 101 \\ 101 \\ 101 \\ 101 \\ 101 \\ 101 \\ 101 \\ 101 \\ 101 \\ 101 \\ 101 \\ 101 \\ 101 \\ 101 \\ 101 \\ 101 \\ 101 \\ 101 \\ 101 \\ 101 \\ 101 \\ 101 \\ 101 \\ 101 \\ 101 \\ 101 \\ 101 \\ 101 \\ 101 \\ 101 \\ 101 \\ 101 \\ 101 \\ 101 \\ 101 \\ 101 \\ 101 \\ 101 \\ 101 \\ 101 \\ 101 \\ 101 \\ 101 \\ 101 \\ 101 \\ 101 \\ 101 \\ 101 \\ 101 \\ 101 \\ 101 \\ 101 \\ 101 \\ 101 \\ 101 \\ 101 \\ 101 \\ 101 \\ 101 \\ 101 \\ 101 \\ 101 \\ 101 \\ 101 \\ 101 \\ 101 \\ 101 \\ 101 \\ 101 \\ 101 \\ 101 \\ 101 \\ 101 \\ 101 \\ 101 \\ 101 \\ 101 \\ 101 \\ 101 \\ 101 \\ 101 \\ 101 \\ 101 \\ 101 \\ 101 \\ 101 \\ 101 \\ 101 \\ 101 \\ 101 \\ 101 \\ 101 \\ 101 \\ 101 \\ 101 \\ 101 \\ 101 \\ 101 \\ 101 \\ 101 \\ 101 \\ 101 \\ 101 \\ 101 \\ 101 \\ 101 \\ 101 \\ 101 \\ 101 \\ 101 \\ 101 \\ 101 \\ 101 \\ 101 \\ 101 \\ 101 \\ 101 \\ 101 \\ 101 \\ 101 \\ 101 \\ 101 \\ 101 \\ 101 \\ 101 \\ 101 \\ 101 \\ 101 \\ 101 \\ 101 \\ 101 \\ 101 \\ 101 \\ 101 \\ 101 \\ 101 \\ 101 \\ 101 \\ 101 \\ 101 \\ 101 \\ 101 \\ 101 \\ 101 \\ 101 \\ 101 \\ 101 \\ 101 \\ 101 \\ 101 \\ 101 \\ 101 \\ 101 \\ 101 \\ 101 \\ 101 \\ $
INLAND SEAS INSPIRATION IOWA TRADER IRENA ARCTICA ISLA DE CEDROS ISLA GRAN MALVINA ISLAND BREEZE ISLAND PRINCESS ITB BALTIMORE ITB MOBILE ITB NEW YORK IVER EXPLORER IVER EXPRESS IWANUMA MARU J. DENNIS BONNEY J.A.W. IGLEHART JACKLYN M. JACKSONVILLE JADE ORIENT JADE PACIFIC	WCJ6214 3FOA5 KNDM OXTS2 3FOA6 LQOK C6KP GBBM WXKM KXDB WVDG PEXV PEXV PEXV PEXV 3ESU8 ELLE2 WTP4966 WCV7620 WNDG ELRY6	Chicago Miami Houston Miami Seattle Newark Miami Long Beach Baltimore New York City Newark Houston Houston Seattle Baltimore Cleveland Chicago Baltimore	$\begin{array}{c} 2\\ 19\\ 0\\ 57\\ 76\\ 0\\ 4\\ 41\\ 8\\ 0\\ 22\\ 23\\ 121\\ 0\\ 65 \end{array}$	$ \begin{array}{r} 13\\ 111\\ 3\\ 98\\ 6\\ 18\\ 32\\ 1\\ 13\\ 36\\ 17\\ 0\\ 10\\ 83\\ 28\\ 19\\ \end{array} $	$ \begin{array}{c} 10\\ 46\\ 0\\ 97\\ 10\\ 2\\ 29\\ 3\\ 39\\ 9\\ 24\\ 4\\ 8\\ 19\\ 15\\ \end{array} $	7 29 17 127 9 0 0 26 13 48 6 7 17 211 93	$\begin{array}{c} 32\\ 205\\ 20\\ 379\\ 101\\ 20\\ 65\\ 34\\ 106\\ 101\\ 47\\ 33\\ 58\\ 434\\ 136\\ \end{array}$
INSPIRATION IOWA TRADER IRENA ARCTICA ISLA DE CEDROS ISLA GRAN MALVINA ISLAND BREEZE ISLAND PRINCESS ITB BALTIMORE ITB MOBILE ITB NEW YORK IVER EXPLORER IVER EXPLORER IVER EXPLORER IVER EXPRESS IWANUMA MARU J. DENNIS BONNEY J.A.W. IGLEHART JACKSONVILLE JADE ORIENT JADE PACIFIC	3FOA5 KNDM OXTS2 3FOA6 LQOK C6KP GBBM WXKM KXDB WVDG PEXV PEXV PEXV PEXV SESU8 ELLE2 WTP4966 WCV7620 WNDG ELRY6	Miami Houston Miami Seattle Newark Miami Long Beach Baltimore New York City Newark Houston Houston Seattle Baltimore Cleveland Chicago Baltimore	$ \begin{array}{c} 19\\0\\57\\76\\0\\4\\4\\4\\1\\8\\0\\22\\23\\121\\0\\65\end{array} $	$ \begin{array}{c} 111\\ 3\\ 98\\ 6\\ 18\\ 32\\ 1\\ 13\\ 36\\ 17\\ 0\\ 10\\ 83\\ 28\\ 19\\ \end{array} $	46 0 97 10 2 29 3 39 9 24 4 8 19 15	29 17 127 9 0 0 26 13 48 6 7 17 211 93	$205 \\ 20 \\ 379 \\ 101 \\ 20 \\ 65 \\ 34 \\ 106 \\ 101 \\ 47 \\ 33 \\ 58 \\ 434 \\ 136 $
IOWA TRADER IRENA ARCTICA ISLA DE CEDROS ISLA GRAN MALVINA ISLAND BREEZE ISLAND PRINCESS ITB BALTIMORE ITB MOBILE ITB NEW YORK IVER EXPLORER IVER EXPLORER IVER EXPRESS IWANUMA MARU J. DENNIS BONNEY J.A.W IGLEHART JACKSONVILLE JADE ORIENT JADE PACIFIC	KNDM OXTS2 3FOA6 LQOK C6KP GBBM WXKM KXDB WVDG PEXV PEXX 3ESU8 ELLE2 WTP4966 WCV7620 WNDG ELRY6	Houston Miami Seattle Newark Miami Long Beach Baltimore New York City Newark Houston Houston Seattle Baltimore Cleveland Chicago Baltimore	$\begin{array}{c} 0\\ 57\\ 76\\ 0\\ 4\\ 4\\ 41\\ 8\\ 0\\ 22\\ 23\\ 121\\ 0\\ 65 \end{array}$	3 98 6 18 32 1 13 36 17 0 10 83 28 19	0 97 10 2 29 3 39 9 24 4 8 19 15	17 127 9 0 26 13 48 6 7 17 211 93	$\begin{array}{c} 20\\ 379\\ 101\\ 20\\ 65\\ 34\\ 106\\ 101\\ 47\\ 33\\ 58\\ 434\\ 136\\ \end{array}$
IRENA ARCTICA ISLA DE CEDROS ISLA GRAN MALVINA ISLAND BREEZE ISLAND PRINCESS ITB BALTIMORE ITB MOBILE ITB NEW YORK IVER EXPLORER IVER EXPRESS IWANUMA MARU J. DENNIS BONNEY J.A.W. IGLEHART JACKSONVILLE JADE ORIENT JADE PACIFIC	OXTS2 3FOA6 LQOK C6KP GBBM WXKM KXDB WVDG PEXV PEXX 3ESU8 ELLE2 WTP4966 WCV7620 WNDG ELRY6	Miami Seattle Newark Miami Long Beach Baltimore New York City Newark Houston Houston Seattle Baltimore Cleveland Chicago Baltimore	$57 \\ 76 \\ 0 \\ 4 \\ 41 \\ 8 \\ 0 \\ 22 \\ 23 \\ 121 \\ 0 \\ 65$	98 6 18 32 1 13 36 17 0 10 83 28 19	97 10 2 29 3 39 9 24 4 8 19 15	127 9 0 26 13 48 6 7 17 211 93	379 101 20 65 34 106 101 47 33 58 434 136
ISLA DE CEDROS ISLA GRAN MALVINA ISLAND BREEZE ISLAND PRINCESS ITB BALTIMORE ITB MOBILE ITB NEW YORK IVER EXPLORER IVER EXPRESS IWANUMA MARU J. DENNIS BONNEY J.A.W. IGLEHART JACKLYN M. JACKSONVILLE JADE ORIENT JADE PACIFIC	3FOA6 LQOK C6KP GBBM WXKM KXDB WVDG PEXV PEXX 3ESU8 ELLE2 WTP4966 WCV7620 WNDG ELRY6	Seattle Newark Miami Long Beach Baltimore New York City Newark Houston Houston Seattle Baltimore Cleveland Chicago Baltimore	$ \begin{array}{r} 76\\0\\4\\4\\41\\8\\0\\22\\23\\121\\0\\65\end{array} $	6 18 32 1 13 36 17 0 10 83 28 19	10 2 29 3 39 9 24 4 8 19 15	9 0 26 13 48 6 7 17 211 93	$ \begin{array}{c} 101\\ 20\\ 65\\ 34\\ 106\\ 101\\ 47\\ 33\\ 58\\ 434\\ 136\\ \end{array} $
ISLA GRAN MALVINA ISLAND BREEZE ISLAND PRINCESS ITB BALTIMORE ITB MOBILE ITB NEW YORK IVER EXPLORER IVER EXPRESS IWANUMA MARU J. DENNIS BONNEY J.A.W. IGLEHART JACKLYN M. JACKSONVILLE JADE ORIENT JADE PACIFIC	LQOK C6KP GBBM WXKM KXDB WVDG PEXV PEXX 3ESU8 ELLE2 WTP4966 WCV7620 WNDG ELRY6	Newark Miami Long Beach Baltimore New York City Newark Houston Houston Seattle Baltimore Cleveland Chicago Baltimore	$\begin{array}{c} 0 \\ 4 \\ 4 \\ 41 \\ 8 \\ 0 \\ 22 \\ 23 \\ 121 \\ 0 \\ 65 \end{array}$	18 32 1 13 36 17 0 10 83 28 19	2 29 3 39 9 24 4 8 19 15	0 0 26 13 48 6 7 17 211 93	20 65 34 106 101 47 33 58 434 136
ISLAND BREEZE ISLAND PRINCESS ITB BALTIMORE ITB MOBILE ITB NEW YORK IVER EXPLORER IVER EXPLORER IVER EXPRESS IWANUMA MARU J. DENNIS BONNEY J.A.W. IGLEHART JACKLYN M. JACKSONVILLE JADE ORIENT JADE PACIFIC	C6KP GBBM WXKM KXDB WVDG PEXV PEXX 3ESU8 ELLE2 WTP4966 WCV7620 WNDG ELRY6	Miami Long Beach Baltimore New York City Newark Houston Houston Seattle Baltimore Cleveland Chicago Baltimore	4 4 41 8 0 22 23 121 0 65	32 1 13 36 17 0 10 83 28 19	29 3 39 9 24 4 8 19 15	0 26 13 48 6 7 17 211 93	65 34 106 101 47 33 58 434 136
ISLAND PRINCESS ITB BALTIMORE ITB MOBILE ITB NEW YORK IVER EXPLORER IVER EXPRESS IWANUMA MARU J. DENNIS BONNEY J.A.W. IGLEHART JACKLYN M. JACKSONVILLE JADE ORIENT JADE PACIFIC	GBBM WXKM KXDB WVDG PEXV PEXX 3ESU8 ELLE2 WTP4966 WCV7620 WNDG ELRY6	Long Beach Baltimore New York City Newark Houston Houston Seattle Baltimore Cleveland Chicago Baltimore	4 41 8 0 22 23 121 0 65	1 13 36 17 0 10 83 28 19	3 39 9 24 4 8 19 15	26 13 48 6 7 17 211 93	34 106 101 47 33 58 434 136
ITB BALTIMORE ITB MOBILE ITB NEW YORK IVER EXPLORER IVER EXPRESS IWANUMA MARU J. DENNIS BONNEY J.A.W. IGLEHART JACKLYN M. JACKSONVILLE JADE ORIENT JADE PACIFIC	WXKM KXDB WVDG PEXV PEXX 3ESU8 ELLE2 WTP4966 WCV7620 WNDG ELRY6	Baltimore New York City Newark Houston Seattle Baltimore Cleveland Chicago Baltimore	41 8 0 22 23 121 0 65	13 36 17 0 10 83 28 19	39 9 24 4 8 19 15	13 48 6 7 17 211 93	106 101 47 33 58 434 136
ITB MOBILE ITB NEW YORK IVER EXPLORER IVER EXPRESS IWANUMA MARU J. DENNIS BONNEY J.A.W. IGLEHART JACKLYN M. JACKSONVILLE JADE ORIENT JADE PACIFIC	KXDB WVDG PEXV PEXX 3ESU8 ELLE2 WTP4966 WCV7620 WNDG ELRY6	New York City Newark Houston Seattle Baltimore Cleveland Chicago Baltimore	8 0 22 23 121 0 65	36 17 0 10 83 28 19	9 24 4 8 19 15	48 6 7 17 211 93	101 47 33 58 434 136
ITB NEW YORK IVER EXPLORER IVER EXPRESS IWANUMA MARU J. DENNIS BONNEY J.A.W. IGLEHART JACKLYN M. JACKSONVILLE JADE ORIENT JADE PACIFIC	WVDG PEXV PEXX 3ESU8 ELLE2 WTP4966 WCV7620 WNDG ELRY6	Newark Houston Seattle Baltimore Cleveland Chicago Baltimore	0 22 23 121 0 65	17 0 10 83 28 19	24 4 8 19 15	6 7 17 211 93	47 33 58 434 136
IVER EXPLORER IVER EXPRESS IWANUMA MARU J. DENNIS BONNEY J.A.W. IGLEHART JACKLYN M. JACKSONVILLE JADE ORIENT JADE PACIFIC	PEXV PEXX 3ESU8 ELLE2 WTP4966 WCV7620 WNDG ELRY6	Houston Houston Seattle Baltimore Cleveland Chicago Baltimore	22 23 121 0 65	0 10 83 28 19	4 8 19 15	7 17 211 93	33 58 434 136
IVER EXPRESS IWANUMA MARU J. DENNIS BONNEY J.A.W. IGLEHART JACKLYN M. JACKSONVILLE JADE ORIENT JADE PACIFIC	PEXX 3ESU8 ELLE2 WTP4966 WCV7620 WNDG ELRY6	Houston Seattle Baltimore Cleveland Chicago Baltimore	23 121 0 65	10 83 28 19	8 19 15	17 211 93	58 434 136
IWANUMA MARU J. DENNIS BONNEY J.A.W. IGLEHART JACKLYN M. JACKSONVILLE JADE ORIENT JADE PACIFIC	3ESU8 ELLE2 WTP4966 WCV7620 WNDG ELRY6	Seattle Baltimore Cleveland Chicago Baltimore	121 0 65	83 28 19	19 15	211 93	434 136
J. DENNIS BONNEY J.A.W. IGLEHART JACKLYN M. JACKSONVILLE JADE ORIENT JADE PACIFIC	ELLE2 WTP4966 WCV7620 WNDG ELRY6	Baltimore Cleveland Chicago Baltimore	0 65	28 19	15	93	136
J.A.W. IGLEHART JACKLYN M. JACKSONVILLE JADE ORIENT JADE PACIFIC	WTP4966 WCV7620 WNDG ELRY6	Cleveland Chicago Baltimore	65	19			
JACKLYN M. JACKSONVILLE JADE ORIENT JADE PACIFIC	WCV7620 WNDG ELRY6	Chicago Baltimore		(1			84
JACKSONVILLE JADE ORIENT JADE PACIFIC	WNDG ELRY6	Baltimore		61	19	18	225
JADE ORIENT JADE PACIFIC	ELRY6		51	122	29	65	267
JADE PACIFIC		Seattle	12	10	4	0	26
	LLINIJ	Seattle	0	8	15	0	23
JAHRE SPIRIT	LAWS2	Houston	5	0	0	0	5
JAMES	ELRR6	New Orleans	15	36	46	40	137
JAMES N. SULLIVAN	ELPG8	Baltimore	0	19	6	0	25
JAMES R. BARKER	WYP8657	Cleveland	126	168	48	88	430
JAPAN SENATOR	DNJS	Norfolk	0	65	67	52	184
JEAN LYKES	WUBV	Houston	0	58	0	0	58
JEB STUART	WRGQ	Oakland	0	117	6	5	128
JO CLIPPER	PFEZ	Baltimore	26	35	21	26	108
JO ELM	PFFD	Baltimore	0	32	20	18	70
JOHN G. MUNSON	WE3806	Chicago	58	124	114	113	409
JOHN J. BOLAND	WF2560	Cleveland	0	69	21	61	151
JOHN PURVES	WCB5820	Chicago	25	0	0	0	25
JOHN YOUNG	ELNG9	Oakland	71	0	84	0	155
JOIDES RESOLUTION	D5BC	Norfolk	1	225	81	58	365
JOSEPH H. FRANTZ	WA6575	Cleveland	0	78	24	28	130
JOSEPH L. BLOCK	WXY6216	Chicago	37	51	37	68	193
JOSEPH LYKES	ELRZ8	Houston	0	1	0	0	1
JUBILANT	ELKA7	Jacksonville	1	0	0	11	12
JUBILEE	3FPM5	Long Beach	8	10	0	0	18
JULIUS HAMMER	KRGJ	Jacksonville	24	32	68	23	147
JUNO ISLAND	3FRF7	Seattle	35	0	0	0	35
КАНО	WZ2043	Chicago	0	11	0	0	11
KAIJIN	3FWI3	Seattle	123	6	0	0	129
KANSAS TRADER	KSDF	Houston	0	23	48	141	212
KAPITAN BYANKIN	UAGK	Seattle	33	115	42	42	232
KAPITAN GNEZPILOV	UQMF	Seattle	0	15	15	3	33
KAPITAN KONEV	UAHV	Seattle	30	49	117	66	262
KAPITAN MAN	UJCQ	Seattle	9	1	9	13	32
KAPITAN SERYKH	UGOZ WDS5272	Seattle	0	42 0	55	45	142
KAREN ANDRIE KAUAI	WBS5272	Chicago Long Basah	18		42	24	84 193
KAUAI KAYE E. BARKER	WSRH WCE2012	Long Beach Cleveland	20	55	57	61	
	WCF3012	Houston	162	198	58	72	490 278
KAZIMAH KELLIE CHOUEST	9KKL KUS1038	Norfolk	88 0	54 0	79 0	57 2	278
KELLIE CHOUEST KEN KOKU	3FMN6	Seattle	38	0	0	26	64
KEN SHIN	YJQS2	Seattle	23	57	50	20 47	177
KENAI	WSNB	Houston	36	19	8	35	98
KENNETH E. HILL	C6FA6	Newark	43	26	47	60	176
KENNETH T. DERR	C6FA3	Newark	43	20	81	18	153
KENTUCKY HIGHWAY	JKPP	Norfolk	47	0	0	7	155
KHALEEJ BAY	DHSB	Houston	0	0	0	1	1
KINSMAN INDEPENDENT	WUZ7811	Cleveland	141	189	96	119	545
KNOCK ALLAN	ELOI6	Houston	71	0	5	7	83
KOELN EXPRESS	9VBL	New York City	206	665	697	168	1736
KOMET	V2SA	Miami	31	37	37	37	142
KOMET KOMSOMOLETS PRIMORYA	EMEK	Seattle	0	37	52	35	142
KURAMA	3EOF7	Newark	0	3	6	2	11
KURE	3FGN3	Seattle	15	0	74	35	124

VOS Cooperative Ship Reports

Continued from Page 75

LAKE CHARLESKPTBNew OrleansOLAWRENCE H. GIANELLAWLBXNorfolk20LEE A. TREGURTHAWUR8857Cleveland33LEGEND OF THE SEASELRR5New Orleans17LEONARD J. COWLEYCG2959Norfolk06LEOPARDIV7AV8Baltimore06LIBERTY SEAKPZHNew Orleans4LIBERTY STARWCBPNew Orleans55LIBERTY SUNWCOBHouston06	$\begin{array}{cccccccccccccccccccccccccccccccccccc$	34 91 15 16 0 0 0 0 0 50 3 0 0 105 19	26 17 12 11 0 0 24 0 108 40 10	63 117 84 122 17 16 27 41 228
LAWRENCE H. GIANELLAWLBXNorfolk24LEE A. TREGURTHAWUR8857Cleveland33LEGEND OF THE SEASELRR5New Orleans14LEONARD J. COWLEYCG2959Norfolk06LEOPARDIV7AV8Baltimore06LIBERTY SEAKPZHNew Orleans4LIBERTY STARWCBPNew Orleans55LIBERTY SUNWCOBHouston06	$\begin{array}{cccccccccccccccccccccccccccccccccccc$	15 16 0 0 0 0 50 3 0 105	12 11 0 24 0 108 40	84 122 17 16 27 41 228
LEE A. TREGURTHAWUR8857Cleveland33LEGEND OF THE SEASELRR5New Orleans12LEONARD J. COWLEYCG2959Norfolk02LEOPARDIV7AV8Baltimore02LIBERTY SEAKPZHNew Orleans4LIBERTY STARWCBPNew Orleans55LIBERTY SUNWCOBHouston02	$\begin{array}{cccccccccccccccccccccccccccccccccccc$	$ \begin{array}{c} 16\\0\\0\\0\\0\\50\\3\\0\\105\end{array} $	11 0 0 24 0 108 40	122 17 16 27 41 228
LEGEND OF THE SEASELRR5New Orleans12LEONARD J. COWLEYCG2959Norfolk0LEOPARDIV7AV8Baltimore0LIBERTY SEAKPZHNew Orleans4LIBERTY STARWCBPNew Orleans5LIBERTY SUNWCOBHouston0	$\begin{array}{cccc} 7 & 0 \\ 0 & 16 \\ 0 & 3 \\ 1 & 0 \\ 4 & 16 \\ 0 & 15 \\ 2 & 0 \\ 4 & 46 \\ 0 & 134 \\ 2 & 50 \end{array}$	0 0 0 50 3 0 105	0 0 24 0 108 40	17 16 27 41 228
LEONARD J. COWLEYCG2959NorfolkLEOPARDIV7AV8BaltimoreLIBERTY SEAKPZHNew OrleansLIBERTY STARWCBPNew OrleansLIBERTY SUNWCOBHouston	$\begin{array}{cccc} 0 & 16 \\ 0 & 3 \\ 1 & 0 \\ 4 & 16 \\ 0 & 15 \\ 2 & 0 \\ 4 & 46 \\ 0 & 134 \\ 2 & 50 \end{array}$	0 0 50 3 0 105	0 24 0 108 40	16 27 41 228
LEOPARDIV7AV8BaltimoreLIBERTY SEAKPZHNew Orleans4LIBERTY STARWCBPNew Orleans55LIBERTY SUNWCOBHouston56	$\begin{array}{cccc} 0 & 3 \\ 1 & 0 \\ 4 & 16 \\ 0 & 15 \\ 2 & 0 \\ 4 & 46 \\ 0 & 134 \\ 2 & 50 \end{array}$	0 0 50 3 0 105	24 0 108 40	27 41 228
LIBERTY SEAKPZHNew Orleans4LIBERTY STARWCBPNew Orleans5LIBERTY SUNWCOBHouston6	$\begin{array}{cccc} 1 & 0 \\ 4 & 16 \\ 0 & 15 \\ 2 & 0 \\ 4 & 46 \\ 0 & 134 \\ 2 & 50 \end{array}$	0 50 3 0 105	0 108 40	41 228
LIBERTY STARWCBPNew Orleans5-LIBERTY SUNWCOBHouston6-	$\begin{array}{cccc} 4 & 16 \\ 0 & 15 \\ 2 & 0 \\ 4 & 46 \\ 0 & 134 \\ 2 & 50 \end{array}$	50 3 0 105	108 40	228
LIBERTY SUN WCOB Houston	$\begin{array}{cccc} 0 & 15 \\ 2 & 0 \\ 4 & 46 \\ 0 & 134 \\ 2 & 50 \end{array}$	3 0 105	40	
	4 46 0 134 2 50	0 105	1	58
LIBERTY WAVE KRHZ Norfolk	0 134 2 50			3
LIHUE WTST Seattle 14	2 50	10	30	195
5			13	166
LINDA OLDENDORF ELRR2 Baltimore 12		45	9	116
	3 10 9 25	9	3	25
LNG AQUARIUS WSKJ Oakland 113 LNG CAPRICORN KHLN New York City 66		76 22	86 0	315 97
LNG LEO WDZB New York City 1.		47	28	108
	0 0		36	36
LNG TAURUS WDZW New York City 6.		51	84	211
	0 0	36	112	148
LOA ELOF7 Long Beach	2 0	0	0	2
	0 36	2	44	82
	0 62	42	62	166
	4 26 7 0	5 0	144 0	179
	7 0 8 1	19	10	57 38
	2 0	19	22	24
	5 0	0	0	5
LT PRAGATI VVDX Seattle 20		0	0	206
LT. ODYSSEY VTKB Cleveland	0 0	0	3	3
	0 41	0	0	41
LUCY OLDENDORFF ELPA2 Long Beach 1:		0	2	37
LUISE OLDENDORFF 3FOW4 Seattle 6		47	94	230
	0 43 6 0	74 0	70 0	187 56
	4 10	113	41	168
M/V FRANCOIS L.D. FNEQ Norfolk 1'		0	41	103
MACKINAC BRIDGE JKES Long Beach 60		91	48	255
MADISON MAERSK OVJB2 Oakland 2-	4 20	57	5	106
MAERSK CALIFORNIA WCX5083 Houston	0 0	0	107	107
MAERSK CONSTELLATION WRYJ Oakland 33		37	284	354
	0 195	194	186	575
	1 129	172	162	464
MAERSK GANNETGJLKMiamiOMAERSK GIANTOU2465Miami23:	0 21 5 219	7 233	58 235	86 922
	0 0	233	233	922
	0 20	50	49	119
MAERSK SOMERSET MQVF8 New Orleans 60		79	28	212
	0 19	8	36	63
MAERSK SUN S6ES Seattle 7	1 88	36	0	195
	0 0	15	16	31
	7 0	0	0	7
MAGLEBY MAERSK OUSH2 Newark 22 MALLADA SUITRA VISO		14	20	74
MAHARASHTRAVTSQSeattleMAHIMAHIWHRNOakland44	0 86 8 53	0 67	15 60	101 228
MARIMARI WHKN Oakland 44 MAIRANGI BAY GXEW Long Beach 66		80 80	60 59	228 276
	0 26	92	11	129
MAJESTIC MAERSK OUJH2 Newark 1		49	43	149
MANGAL DESAI VTJS Cleveland 2		7	1	36
MANHATTAN BRIDGE 3FWL4 Long Beach 30		68	42	165
MANOA KDBG Oakland 4		66	81	259
MANUKAI KNLO Oakland 19		53	67	197
	0 44	30	61	135
MARCARRIERV2VMNewark24MARCHEN MAERSKOWDO2Long Beach22		0	1	244
	2 11 1 5	54 51	30 1	117 58
MARGARET LYKES WGXO Houston 5		79	28	177
MARGRETHE MAERSK OYSN2 Long Beach 12		30	47	124
	0 0	15	37	52
MARIE MAERSK OULL2 Newark 30		26	106	208
MARIT MAERSK OZFC2 Oakland 3	1 26	35	47	139



Continued from Page 76

SHIP NAME	CALL	PORT	MAY	JUN	JUL	AUG	TOTAL
MARK HANNAH	WYZ5243	Chicago	7	47	48	15	117
MARLIN	6ZXG	New Orleans	0	0	0	67	67
MARSTA MAERSK	OUNO5	Norfolk	5	11	22	49	87
MATHILDE MAERSK	OUUU2	Long Beach	19	17	69 52	34	139
MATSONIA MAUI	KHRC WSLH	Oakland Long Beach	90 43	73 30	52 109	90 90	305 272
MAUI MAURICE EWING	WLDZ	Newark	43 28	30 26	20	90 47	121
MAYAGUEZ	WZJE	Jacksonville	0	35	201	87	323
MAYVIEW MAERSK	OWEB2	Oakland	18	102	40	19	179
MC-KINNEY MAERSK	OUZW2	Newark	19	17	48	31	115
MEDALLION	OYEK2	Jacksonville	0	0	4	14	18
MEDUSA CHALLENGER	WA4659	Cleveland	92	108	132	117	449
MEKHANIK MOLDOVANOV	UIKI	Seattle	22	0	0	0	22
MELBOURNE HIGHWAY	3ERW2	Long Beach	0 39	0 81	0 200	4 35	4 355
MELBOURNE STAR MELVILLE	C6JY6 WECB	Newark Long Beach	39 98	230	200	35 0	355 347
MERCHANT PREMIER	VROP	Houston	31	30	19	38	109
MERCHANT PRINCE	C6HQ8	Houston	30	16	10	69	127
MERIDIAN	C6IP3	Miami	0	14	34	18	66
MERLION ACE	9VHJ	Long Beach	0	16	15	16	47
MESABI MINER	WYQ4356	Cleveland	164	0	0	197	361
METEOR	DBBH	Houston	210	207	200	214	831
METTEMAERSK	OXKT2	Long Beach	15	21	19	85	140
MICHIGAN	WRB4141	Chicago	11	89	197	0	297
MIDDLETOWN MING ASIA	WR3225 BDEA	Cleveland New York City	44 11	51 0	24 0	38 6	157 17
MING ASIA MING PLEASURE	BLII	Long Beach	0	38	17	39	94
MOANA PACIFIC	P3EK7	Long Beach	0	4	2	0	6
MOKIHANA	WNRD	Oakland	56	61	46	73	236
MOKU PAHU	WBWK	Oakland	74	54	18	5	151
MORELOS	PGBB	Houston	47	52	58	172	329
MORMACSKY	WMBQ	New York City	0	0	3	11	14
MORMACSTAR	KGDF	Houston	0	30	217	42	289
MORMACSUN	WMBK	Norfolk	28	10	8	9	55
MOSEL ORE	ELRE5	Norfolk	66	61	251	59	437
MSC BOSTON MSC JESSICA	9HGP4 C6BK6	New York City Newark	8 78	0 12	0 34	0	8 124
MSC NEW YORK	9HIG4	New York City	3	0	0	0	3
MUNKEBOMAERSK	OUNI5	New York City	17	14	138	25	194
MV MIRANDA	3FRO4	Norfolk	44	0	0	0	44
MYRON C. TAYLOR	WA8463	Chicago	27	84	104	105	320
MYSTIC	PCCQ	Long Beach	0	9	37	45	91
NADA II	ELAV2	Seattle	16	0	0	0	16
NAJA ARCTICA	OXVH2	Miami	77	62	120	102	361
NATIONAL DIGNITY	DZRG	Long Beach	8	7	14	9	38
NATIONAL HONOR	DZDI DZPK	Long Beach	9 0	16 18	3 9	3 11	31 38
NATIONAL PRIDE NAUTICAS MEXICO	XCMM	Long Beach Houston	0	18	9	21	38 21
NEDLLOYD ABIDJAN	S6BP	Long Beach	18	52	136	12	218
NEDLLOYD DELFT	PGDD	Houston	56	57	51	64	228
NEDLLOYD HOLLAND	KRHX	Houston	32	148	52	121	353
NEDLLOYD MONTEVIDEO	PGAF	Long Beach	32	22	1	44	99
NEDLLOYD RALEIGH BAY	PHKG	Houston	21	34	36	38	129
NEDLLOYD ROTTERDAM	PGEI	Newark	1	0	0	0	1
NEDLLOYD VAN DAJIMA	PGDB	Houston	43	64	50	68	225
NEDLLOYD VAN DIEMEN	PGFE	Houston	39	47	46	45	177
NEGO LOMBOK	DXQC	Seattle	0	62	31	21	114
NELVANA NEPTUNE ACE	YJWZ7 JFLX	Baltimore Long Beach	16 15	67 66	70 13	22 55	175 149
NEPTUNE JADE	9VNQ	Norfolk	0	9	6	4	149
NEI TONE JADE NEPTUNE RHODONITE	ELJP4	Long Beach	19	39	32	21	111
NEW CARISSA	3ELY7	Seattle	243	33	24	43	343
NEW HORIZON	WKWB	Long Beach	52	29	0	6	87
NEW NIKKI	3FHG5	Seattle	81	39	47	74	241
NEWARK BAY	WPKS	Houston	26	56	35	144	261
NEWPORT BRIDGE	3FGH3	Oakland	17	13	18	17	65
NOAA DAVID STARR JORDAN	WTDK	Seattle	42	7	8	26	83
NOAA SHIP ALBATROSS IV	WMVF	Norfolk New Orleans	91	97 147	304	73	565
NOAA SHIP CHAPMAN	WTED	New Orleans	175	147	169	106	597
NOAA SUIDDELAWADE II	VNDD	Now Voul City	140	<i>c</i> 0	205	==	171
NOAA SHIP DELAWARE II NOAA SHIP FERREL	KNBD WTEZ	New York City Norfolk	142 54	69 66	205 125	55 255	471 500

VOS Cooperative Ship Reports

Continued from Page 77

SHIP NAME	CALL	PORT	MAY	JUN	JUL	AUG	TOTAL
NOAA SHIP MCARTHUR	WTEJ	Seattle	36	99	105	33	273
NOAA SHIP MILLER FREEMAN	WTDM	Seattle	197	381	136	229	943
NOAA SHIP OREGON II	WTDO	New Orleans	0	190	160	162	512
NOAA SHIP RAINIER	WTEF	Seattle	60	97	78	81	316
NOAA SHIP T. CROMWELL	WTDF	Seattle	82	413	177	130	802
NOAA SHIP WHITING	WTEW	Baltimore	148 0	65	212	197	622
NOBEL STAR NOL AMBER	KRPP S6CY	Houston Seattle	0	8 2	21 11	6 0	35 13
NOL DELPHI	ZCBF6	Houston	63	0	48	58	169
NOL DIAMOND	9VYT	Long Beach	0	Ő	2	5	7
NOL LAGENO	ZCBF2	New York City	0	58	59	46	163
NOL RISSO	ZCBE6	New York City	32	50	35	24	141
NOL RUBY	9VOP	Seattle	0	6	0	0	6
NOL STENO	ZCBD4	New York City	14	13	23	29	79
NOL STENO NOL TOPAZ	ZCBF4 9VOW	New York City	16 0	44 7	38 9	57 8	155 24
NOL ZIRCON	9VOW 9VOS	Seattle Long Beach	0	29	17	13	24 59
NOLIZWE	MQLN7	New York City	241	45	72	128	486
NOMZI	MTQU3	Baltimore	131	105	239	81	556
NOORDAM	PGHT	Miami	1	0	0	0	1
NORASIA SHANGHAI	DNHS	New York City	26	4	29	29	88
NORD JAHRE TRANSPORTER	LACF4	Baltimore	0	15	8	0	23
NORD PARTNER	P3XC5	New York City	0	39	35	61	135
NORDMAX	P3YS5	Seattle	64	11	335	82	492
NORDMORITZ	P3YR5	Seattle Norfolk	93 6	33 0	79 0	54 0	259
NORDSTRAND NORTHERN LIGHTS	P3NV5 WFJK	New Orleans	56	116	154	54	6 380
NORTHERN LION	A8IE	Long Beach	0	142	67	0	209
NORWAY	C6CM7	Miami	ů 0	10	3	3	16
NTABENI	3EGR6	Houston	45	56	68	80	249
NUERNBERG EXPRESS	9VBK	Houston	730	689	729	718	2866
NUEVO LEON	XCKX	Houston	47	62	35	31	175
NUEVO SAN JUAN	KEOD	Norfolk	32	77	74	70	253
NYK SEABREEZE	ELNJ3	Seattle	6 7	32	24	18	80
NYK SPRINGTIDE NYK STARLIGHT	S6CZ 3FUX6	Houston Long Beach	10	6 31	12 41	15 52	40 134
NYK SUNRISE	3FYZ6	Seattle	58	26	27	34	145
NYK SURFWIND	ELOT3	Seattle	4	1	0	0	5
OCEAN BELUGA	3FEI6	Jacksonville	56	8	2	6	72
OCEAN CAMELLIA	3FTR6	Seattle	68	51	188	58	365
OCEAN CITY	WCYR	Houston	0	11	18	105	134
OCEAN CLIPPER	3EXI7	New Orleans	65	0	63	119	247
OCEAN HARMONY	3FRX6	Seattle	0 6	40	30	15	85
OCEAN LAUREL OCEAN LILY	3FLX4 3EQS7	Seattle Seattle	8	1 0	4 0	32 0	43 8
OCEAN ORCHID	3ECQ9	Seattle	0	11	9	0	20
OCEAN SERENE	DURY	Seattle	71	78	51	11	211
OGLEBAY NORTON	WAQ3521	Cleveland	83	21	8	11	123
OLEANDER	PJJU	Newark	5	46	39	136	226
OLIVEBANK	3ETQ5	Baltimore	17	4	27	37	85
OLYMPIAN HIGHWAY	3FSH4	Seattle	0	0	0	11	11
OMI COLUMBIA	KLKZ	Oakland	63	11	10	15	99
OOCL AMERICA OOCL CALIFORNIA	ELSM7	Oakland Seattle	20	12	44	53 23	129
OOCL CHINA	ELSA4 ELSU8	Long Beach	28 54	13 121	12 56	47	76 278
OOCL ENVOY	ELSUS ELNV7	Seattle	31	27	22	17	97
OOCL FAIR	ELFV2	Long Beach	29	19	34	33	115
OOCL FAME	ELRO3	Seattle	0	42	14	12	68
OOCL FIDELITY	ELFV8	Long Beach	32	219	25	25	301
OOCL FORTUNE	ELFU8	Norfolk	105	31	20	47	203
OOCL FREEDOM	VRCV	Norfolk	22	39	54	45	160
OOCL FRONTIER	VRUC6	Seattle	0	22	17	14	53
OOCL HONG KONG	VRVA5	Oakland	11	40 54	39 40	31	121
OOCL INNOVATION OOCL INSPIRATION	WPWH KRPB	Houston Houston	130 38	54 146	40 51	266 140	490 375
OOCL JAPAN	ELSU6	Long Beach	58 64	70	57	46	237
ORANGE BLOSSOM	ELEI6	Newark	5	0	0	40	5
ORANGE WAVE	ELPX7	Newark	0	0	8	3	11
ORIANA	GVSN	Miami	43	34	22	37	136
ORIENTE GRACE	3FHT4	Seattle	33	21	19	14	87
ORIENTE HOPE	3ETH4	Seattle	53	33	67	46	199
ORIENTE NOBLE	3FVF5	Seattle	26	18	5	22	71



Continued from Page 78

SHIPNAME	CALL	PORT	MAY	JUN	JUL	AUG	TOTAL
ORIENTE PRIME	3FOU4	Seattle	0	20	23	17	60
OURO DO BRASIL	ELPP9	Baltimore	15	26	42	41	124
OVERSEAS ALASKA	WEHV	Seattle	0	12	7	19	38
OVERSEAS ARCTIC	KLEZ	New Orleans	0	14	23	36	73
OVERSEAS CHICAGO	KBCF	Oakland	5	11	131	7	154
OVERSEAS HARRIET	WRFJ	Houston Jacksonville	0 60	23 24	12 46	30 33	65 163
OVERSEAS JOYCE OVERSEAS JUNEAU	WUQL WWND	Seattle	10	24 46	46	55 11	67
OVERSEAS JONEAU OVERSEAS MARILYN	WFQB	Houston	0	21	33	12	66
OVERSEAS NEW ORLEANS	WFKW	Houston	26	5	18	68	117
OVERSEAS NEW YORK	WMCK	Houston	16	1	11	17	45
OVERSEAS OHIO	WJBG	Oakland	47	62	74	53	236
OVERSEAS VIVIAN	KAAZ	Norfolk	0	0	1	1	2
OVERSEAS WASHINGTON	WFGV	Houston	0	3	44	79	126
P&O NEDLLOYD CHILE	DVRA	New York City	20 0	0	3	0	23
PACASIA PACDUKE	ELKM7 A8SL	Seattle Seattle	8	27 24	18 33	27 8	72 73
PACIFIC ARIES	ELJQ2	Seattle	7	24	0	0	30
PACIFIC HIRO	3FOY5	Seattle	Ó	0	0	42	42
PACIFIC HOPE	3EOK8	Seattle	0	21	36	0	57
PACIFIC RAINBOW II	3FCY5	Seattle	0	14	5	7	26
PACIFIC SANDPIPER	GDRJ	Miami	63	83	53	29	228
PACIFIC SELESA	DVCK	Seattle	27	0	0	0	27
PACIFIC SENATOR	ELTY6	Long Beach	0	47	20	37	104
PACIFIC WAVE PACMERCHANT	3EXQ9 5MCB	Long Beach Seattle	0	1 10	17 11	18 6	36 27
PACOCEAN	XYLA	Seattle	2	2	0	0	4
PACROSE	YJQK2	Seattle	2	14	10	92	118
PACSEA	XYKX	Seattle	8	15	0	17	40
PACSTAR	XYLB	Seattle	23	50	77	20	170
PARIS	ELTY4	Houston	1	0	0	0	1
PAUL BUCK	KDGR	Houston	0	0	0	103	103
PAUL H. TOWNSEND	WF9016	Cleveland	0	35	0	0	35
PAUL R. TREGURTHA	WYR4481	Cleveland	69 13	99 18	172	75 22	415 68
PEGASUS HIGHWAY PEGGY DOW	3FMA4 PJOY	New York City Long Beach	13 70	46	15 30	63	209
PFC EUGENE A. OBREGON	WHAQ	Norfolk	0	40	5	80	85
PFC JAMES ANDERSON JR	WJXG	Newark	24	0	0	23	47
PHILADELPHIA	KSYP	Baltimore	26	47	47	54	174
PHILIP R. CLARKE	WE3592	Chicago	38	104	92	39	273
PHOENIX DIAMOND	3EGS6	Norfolk	0	10	34	33	77
PIERRE FORTIN	CG2678	Norfolk	223	226	225	235	909
PINO GLORIA	3EZW7	Seattle	15	14	34	41	104
PISCES EXPLORER PISCES PIONEER	MWQD5 MWQE5	Long Beach Long Beach	21 40	21 61	34 20	28 30	104 151
POLAR EAGLE	ELPT3	Long Beach	40 51	36	20 53	53	193
POLYNESIA	D5NZ	Long Beach	92	192	104	93	481
POROS	P3DX6	New Orleans	0	0	2	0	2
POTOMAC TRADER	WXBZ	Houston	43	12	17	48	120
POYANG	ELAX2	Long Beach	3	43	55	60	161
PRESIDENT ADAMS	WRYW	Oakland	55	58	69	72	254
PRESIDENT EISENHOWER	KRJG	Long Beach	2	50	98	56	206
PRESIDENT F. ROOSEVELT	KRJF WCV2002	Long Beach	0	77	73	39	189
PRESIDENT HOOVER	WCY2883 WRYC	Oakland Oakland	54 71	0 20	0 82	0 28	54 201
PRESIDENT JACKSON PRESIDENT KENNEDY	WRYC WRYE	Oakland	33	20 32	82 17	28 46	201 128
PRESIDENT POLK	WRYD	Oakland	62	58	49	40 60	229
PRESIDENT TRUMAN	WNDP	Oakland	18	44	24	39	125
PRESQUE ISLE	WZE4928	Chicago	144	203	81	89	517
PRIDE OF BALTIMORE II	WUW2120	Baltimore	74	0	0	168	242
PRINCE OF OCEAN	3ECO9	Seattle	62	0	58	57	177
PRINCE OF TOKYO 2	3EUU6	Seattle	0	43	283	35	361
PRINCE WILLIAM SOUND	WSDX VBUC4	Long Beach	18	64	13	54	149
PRINCESS CLIPPER PRINCESS OF SCANDINAVIA	VRUC4 OWEN2	Norfolk Miami	27 129	0 49	0 64	0 104	27 346
PROJECT ARABIA	PJKP	Miami	20	49 26	64 48	104 57	546 151
PROJECT ARABIA PROJECT ORIENT	PJAG	Baltimore	20 15	32	48	9	66
PUDONG SENATOR	DQVI	Seattle	55	0	0	58	113
PUERTO CORTES	C6IM2	Jacksonville	0	Ő	1	23	24
PUSAN SENATOR	DQVG	Seattle	25	22	7	0	54
QUEEN ELIZABETH 2	GBTT	New York City	50	20	49	55	174
QUEEN OF SCANDINAVIA	OUSE6	Miami	52	78	58	48	236

VOS Cooperative Ship Reports

Continued from Page 79

OTEENSLAND STAR CO22 Housson 122 73 203 77 475 RL PEEPFER WRIP Long Boch 65 23 52 12 162 RL PEEPFER WRIP Long Boch 65 23 52 15 3 15 3 15 3 15 3 15 3 15 3 15 3 15 3 15 3 15 3 14 3 3 14 3 3 14 10 0 0 3 14 15 15 15 15 15 15 16 16 16 16 16 16 16 16 16 16 16 16 16 16 16 16 16 16 16 16 16 16 16 16 16 16 16 16 16 16 16 16 16 16 16 16 16 16 </th <th>SHIPNAME</th> <th>CALL</th> <th>PORT</th> <th>MAY</th> <th>JUN</th> <th>JUL</th> <th>AUG</th> <th>TOTAL</th>	SHIPNAME	CALL	PORT	MAY	JUN	JUL	AUG	TOTAL
L.J.PEELPER WRIP Log Bach 65 23 52 12 16 RANIPADMIN LICO5 Oakland 0 41 9 35 RANIPADMIN ELCO5 Oakland 0 41 9 35 RANIPADMIN WCW'77 Chacap 0 50 46 47 153 REPLAIN WOYA3 Hesson 0 55 46 47 153 REPLAINERSI WF207 Chevaland 53 11 38 47 169 REPLAINERSI LAZA Merrin 4 0 0 0 4 REPLAINERSI LLZA Merrin 6 17 3 0 0 4 REPLAINERSI LLZA New York Circus 0 0 0 4 10 0 0 4 10 10 13 14 453 13 14 453 14 453 14 453 14 453 14 453 14 453 14 453 16 14 <	QUEENSLAND STAR	C6JZ3	Houston	122		203	77	
RANT PARAMENT ATSR Nor Description Description <thdescription< th=""> Description Descrip</thdescription<>								
RAYMONDE CALVIN ELCO5 Oakiand 0 41 9 9 99 REGINA J V2AC3 Mani 0 20 0 0 39 REGINA J V2AC3 Mani 0 20 10 0 39 REGINA J MCYAN Housson 0 20 10 0 39 REDIN JUTT MCYAN Housson 0 10 13 10 10 10 10 10 10 10 10 10 10 10 10 10 10 10 10 10 10 10 10 10 10 10 10 10 10 10 10 10 10 10 10 10 10 10 10 10 10 10 10 10 10 10 10 10 10 10 10 10 10 10 10 10 10 10 10 10 10 10 10 10 10 10 10 10 10 10 10 10 10 10 10 10 10 10 10 10 10 10 10 10 10<								
REBECCALINN WCW797 Chicago 3 0 0 00 03 REPUASE MQVA3 Houston 0 59 16 0.3 REPUASE WT2307 Chestand 50 144 85 75 154 REPUASE WT2307 Chestand 50 14 85 75 154 REPUASE WT2307 Chestand 0 0 0 3 4 7 REPUASE WEX04000 0 0 13 4 7 16 RECARD (CMATTHESEN WEBY Jacksorville 0 0 0 14 RCHARD (CMER) WT16 Chestand 10 10 18 44 453 RONAD WT16 Houston 11 200 188 44 453 RONAD WT16 Houston 11 200 12 12 12 15 RONAD HT65 Bargeo 10 <t< td=""><td></td><td></td><td></td><td></td><td></td><td></td><td></td><td></td></t<>								
REGINA J YAC3 Mami 0 29 10 0 39 REVILS RIAVA MCYACS Hoston 0 29 46 47 152 RESERVIE WF2707 Cleveland 50 141 38 75 334 RESERVIT HID2 Nordok 53 11 38 57 334 RECHARD (MTTTTTTTTTTTTTTTTTTTTTTTTTTTTTTTTTTTT								
RESERVIE WE'207 Cleveland 50 144 85 75 854 RESOLUTE KEPGULTE KAPGU Norfolk 53 11 85 75 154 RIAPSOLVOTTILEAS LAZK4 Mamin 4 0 0 7 14 RIAPSOLVOTTILEAS LAZK4 Mamin 4 0 0 0 4 RIAPSOLVOTTILEAS LAZK4 Mamin 0 13 10 4 0 0 0 3 ROGENDONO CEBER New Valc Ciny 4 0 0 0 4 30 14 33 14 382 ROSTA LATL2 Mamin 0 13 10 4 382 362 14 382 ROVAL EDERNY DEXW Norfolk 56 0 0 15 14 362 12 12 12 12 12 12 12 14 362 363 12		V2AC3			29	10		
RESOLUTE Nerolk 53 11 38 57 19 RIMOR FOREST ELF03 New Orleans 0 82 39 47 168 RIMOR FOREST ELF03 New Orleans 0 82 39 47 168 RICHARD ANTHIESEN WIEV7 Clacedand 6 10 0 0 23 RICHARD CMATTHIESEN WIEV7 Clacedand 63 10 89 974 ROGER RIOUGH WZPRI64 Chicago 10 18 79 99 74 ROGER RIOUGH WZPRI64 Manin 0 35 0 48 193 ROSEL CURENT JEF6 Houston 10 0 12 22 22 20 12 22 20 12 22 20 12 20 22 20 13 30 75 23 13 3 75 23 13 23 23 23 23 23 23 23 24 24 24 24 24 24 24 <t< td=""><td></td><td></td><td></td><td></td><td></td><td></td><td></td><td></td></t<>								
RIARSONY OFTHE SEAS LAZK4 Mamin 4 0 0 0 4 108 RICHARD COMTTHESEN WLDV Jacksonville 0 0 0 23 RICHARD RESS WB7276 Cleveland 6 101 0 0 0 3 RICHARD RESS WB7276 Cleveland 6 101 0 0 0 4 ROSSE Control CLRE New York Chy 4 0 0 0 4 3 ROSSE CORTA LATL2 New Ordenan 83 0 0 0 4 4 4 4 4 4 4 4 4 4 4 4 4 4 4 4 4 4 4 4 4 4 4 4 4 4 4 4 4 4 4 4 4 4 4 4 4 4 4 4 4 4 4 4 4 4 4 4 4 4 4 4								
RINNE FORESTELFQ3New Orleans0%23947103RICHARD MATTHESENWLP2376Cleveland6170023RICHARD MATTHESENWLP2376Cleveland617004ROGER RIVELLEKAOUNew Orleans530004ROGER RIVELLEKAOUNew Orleans530004ROMANWTECNew Orleans530004ROMANWTECNew Orleans530006ROSEL CURERENTJEFI6Heuston000056ROYAL DETRNITYDUSNeofolk5000056ROYAL MAESTY3ETG9Mami077292222ROYAL MAESTY3ETG9Scatile100282765RURIN NOREPUZMScatile058302422ROYAL MAESTYTOPAScatile058302422RURIN NOREPUZMScatile058302425SALOMEDUTHMami01670242424242424242424242424242424242424242424242424242424242424 </td <td></td> <td></td> <td></td> <td></td> <td></td> <td></td> <td></td> <td></td>								
RICHARD ELSA WLDY Jacksomville 0 0 3 4 7 RICHARD ELSAS WLDY Loveland 6 17 0 0 23 RIC ENCO CIRRE New York City 4 0 0 0 4 ROGER RLOUGH WZP8 (64 Chicago 103 79 40 24 39 ROGER RLOUGH WZP8 (64 Chicago 10 40 44 453 ROGER RLOUGH WAT Namin 10 13 20 42 22 ROYLE RENTY JERGO Manin 0 7 13 2 222 ROYLL MENCISS GIRP Long Beech 27 17 2 21 18 ROYLL MENCISS GIRP Long Beech 27 17 2 22 14 ROYLE MINICAS Satist 2 53 15 2 2 14 ROYL MINICAS Satist 2 14								
RIO ENCO CBRE New York City 4 0 0 0 4 ROGER RLOUGH WZPI64 Chicago 103 103 103 103 104 104 ROGER RLOUGH WTEC New Orleans 853 0 48 251 1822 ROSTA LD IB. ROWN HEC New Orleans 0 0 0 0 4 302 ROSTA LD IB. ROWN JATT2 Mamin 0 0 0 0 0 0 0 0 0 0 0 0 12 22 22 22 22 12 12 0 12 22 22 23 12 0 12 22 22 23 15 9 15 6 0 13 13 9 75 22 15 14 14 24 222 22 15 15 14 14 24 22 22 23 15 15 3 0 13 13 15 15 3 10 12 12								
ROGER REVELLE KAOU New Orleans 0.3 0.03 7.9 8.9 7.10 ROMALD H. BROWN WTEC New Orleans 8.3 0.0 4.8 2.51 3.82 ROSSEL CURRENT J.RIG Houston 1.1 2.10 1.88 4.4 4.33 ROSSEL CURRENT J.RIG Houston 1.0 0.0 4.4 0.0 4.0 4.0 4.00 4.00 4.0 4.00 4.00 4.00 4.00 4.00 4.00 4.00 4.00 4.00 4.00 4.00 4.00 4.00 4.00 4.00 4.00 4.00 4.00 4.00 4.00 4.00 4.00 4.00 4.00 4.00 4.00 4.00 4.00 4.00 4.00 4.00 4.00 4.00 4.00 4.00 4.00 4.00 4.00 4.00 4.00 4.00 4.00 4.00 4.00 4.00 4.00 4.00 4.00 4.00 4.00	RICHARD REISS							
ROCER REVELLE KAOU New Örlenns 85 0 0 4.6 101 RONALD H. BROWN WTC New Örlenns 83 0 44 281 ROSTA LATL2 Marni 0 0.5 0 4 453 ROYER KCBH Houston 0 0 0 6 6 0 0 0 6 6 0 0 0 56 ROYAL ETERNITY DLYW Nardia 0 7.1 3 2.2 22 11 84 ROYAL PRICESS GRRP Long Beach 2.7 1.7 2.9 11 84 RUBIN ROAR Scatta 0 1.5 1.5 1.6 1.2 1.2 1.2 1.2 1.2 1.2 1.2 1.2 1.2 1.2 1.2 1.2 1.2 1.2 1.2 1.2 1.2 1.2 1.2 1.2 1.2 1.2 1.2 1.2 1.2 <t< td=""><td></td><td></td><td></td><td></td><td></td><td></td><td></td><td></td></t<>								
RONALD H. BROWN WTEC New Orleans 83 0 95 9.0 4 82 ROSSTA LCTL2 Mami 0.0 1.1 2.10 1.88 4.4 453 ROSSEL CURRENT BRIG Houston 0.0 0.0 4.0 4.0 ROYAL MAERTSY BETCO Mami 0.0 7 1.3 2.2 2.2 ROYAL MAERTSY BETCO Mami 0.0 7 2.9 2.1 8.6 RUBIN BORA-RZA JEYNYS Seattle 1.0 0 2.0 1.6 2.2 9.0 1.4 2.4 2.22 1.6 1.6 1.0 1.5 2.0 1.6 1.1 8.0 2.2 1.6 1.5 2.0 1.6 1.1 8.0 2.2 1.6 1.5 1.6 1.6 1.4 2.0 2.2 1.6 1.5 1.6 1.6 1.4 2.0 2.2 1.6 1.5 1.6 1.6 1.6 <td></td> <td></td> <td></td> <td></td> <td></td> <td></td> <td></td> <td></td>								
ROSTA LATL2 Mami 0 35 0 4 39 ROSSEL CURRENT JRPI6 Houston 0 20 4 43 ROYLE TERNITY KCBH Houston 0 0 4 43 ROYLA LETRNITY JETG9 Mami 0 7 13 2 22 ROYLA MAIESTY JETG9 Mami 0 28 17 65 RUBIN RONARZA JENYS Seattle 0 12 2 0 14 RUBIN STAR TLAS Seattle 0 12 2 0 14 RUBIN STAR SFLAS Seattle 0 16 5 22 13 SAMUELCINN CGOB Oakiand 10 7 5 32 25 SAMUELCINN CGOB Oakiand 10 0 0 4 9 0 24 0 24 33 16 22 54 24 2								
ROSSEL CURRENTJRF16Houston1121018844443ROYLRKCHHHouston000064ROYLL MALESTYDUXWNorfolk5600056ROYLL MALESTYDUXWNorfolk560713222ROYLL PRINCESSGBRPLong Beach27765561010282765RUBIN NORAZASPNY5Seattle525955632291424222RUBIN FARAJFIASSeattle05313975753631142422214242221424222333434343434343434343434343434343434343434343434343434343434343434343434343434343434343434343434343434343434343434343434343434343434343434343434343434343434343434343434343434343434343434								
ROYAL LETERNITY DUXW Norfolk 56 0 0 0 56 ROYAL MAIRSTY BETG9 Mami 0 7 13 22 22 ROYAL MAIRSTY GBRP Long Beach 27 29 11 84 RUBIN RONANZA SFN5 Seattle 52 59 55 63 229 RUBIN STAR MIGA Seattle 0 53 13 9 75 RUBIN STAR SFLA Optical 0 55 59 14 24 223 SAGA CREST LATH4 Mami 0 5 58 29 119 SAMIDEL CINN CGA Houston 28 0 23 145 SAMUELL LARNACOST CGB42 Oakland 10 7 5 32 54 SAMUELL, RISLEY CG2060 Oakland 10 8 14 76 327 SAMUELL, RISLEY CG300 Oakland 10								
ROYAL MAILESTY3ETG9Miami0713222RUBIN KORCSSGRAPLog Beach77791184RUBIN KOREDYZMSeattle100282765RUBIN KOREDYZMSeattle0122014RUBIN KOREYIQASSeattle0122014RUBIN STAR3TA5Seattle0158529119SAGA CRESTLATH4Mamin0167023SALOMESCCLNewark058529119SAMHULEL GINNKDGAHouston28023145196SAMUEL L COBBKCDJOakland0024024SAMUEL L COBBKCDJOakland00018SANTELL COBBKCDJOakland15861476327SAN MICKONDGGDHouston15300122SAN FELNPADOKNHouston1530024SAN FELNPADGGDHouston13772244819SAN MARCOSELND4Jackonville481929035SAN KANCACOSELND4Jackonville33172240112SAN MARCOSELND4Jackonville3100555SAN MARCOS <td>ROVER</td> <td>KCBH</td> <td>Houston</td> <td>0</td> <td></td> <td></td> <td></td> <td>4</td>	ROVER	KCBH	Houston	0				4
ROYAL PRINCISSSGIRPLong Baach?7?7?91184RUBIN NOXAZAJFNV5Seattle100282765RUBIN FORLDVZMSeattle2595563229RUBIN FERALJYQA8Seattle0122014RUBIN FERAL3FIA5Seattle0122014SAGA CRESTLATH4Marni0167023SAGA CRESTLATH4Marni0167023SALDMESCCLNewrAr058529119SAMUEL GINNCGOBOakland10753254SAMUEL LOBBCCDOakland107532212SAMUEL RINE FYCG2960Norfoik151861476327SAN FERNANDODGGDHouston1530018SAN FERNANDODGGDHouston15300120SAN SAN FERNANDODGGDHouston3172240120SAN SAN SAN SANDODIGFNer Vark Crigi33172240120SAN SAN SAN SANDODIGFNer Vark Crigi31533137SAN SAN SANDODIGFSeattle010555SAN SAN SANDODIGGDHouston1530122								
RUBIN KODANZA 3FNV5 Semile 10 0 2.8 2.7 65 RUBIN KOBE YYQA Seattle 0 1.2 0 1.4 RUBIN KORA 3FA5 Seattle 0 1.2 2 0 1.4 RUBIN STAR 3FA5 Seattle 0.5 1.5 1.4 2.4 2.22 RUBIN STAR 3FA5 Seattle 2.5 1.5 1.4 2.4 2.22 SAMOEL ATTHA Mamin 0 1.6 7 0 2.33 SAMUEL GINN CSOB Oakland 49 0 0 0 49 SAMUEL COBN KCD4 Oakland 0 0 2.4 0 2.37 SANDEL L COBB KCD1 Oakland 0 0 0 0 1.8 3.6 1.4 6 2.37 SAN ELANDO DGCD Meron 1.5 3.6 1.4 1.6 2.4 8.3 SANTERANDO DGCD Meron 3.7 1.5 2.4 8.3 3.6<								
RUEIN KOBEDYZMSeattle52595563229RUEIN STARSFLASSeattle0122014RUEIN STARSFLASSeattle0122014RUEIN STARSFLASSeattle0167022SAGC CRESTLATH4Manni0167023SALDMESCCLNewark0167023SAM HOUSTONKDGAHouston28000049SAMUEL GINNCGCBOakland100753254SAMUEL RISLEYCG260Norfolk151861476327SAN SANTONOLATN4Norfolk151861476327SAN FERNANDODGGDHouston377152488SAN FERNANDODIGFNew York City33172240112SAN SIDROELV08Norfolk24102436120SAN KERNANDODIGFNew York City33172240120SAN KERNANDODIGFNew York City33172240120SAN KERNANDODIGFNew York City76174462650SAN KERNANDODIGFNew York City761744623120SANKD MOONFEK22Seattle011 <t< td=""><td></td><td></td><td></td><td></td><td></td><td></td><td></td><td></td></t<>								
RUBIN STAR SPIAS Seattle 0 53 13 9 75 RUBIN STAR SFIAS Seattle 0 15 14 24 222 RUBIN STRLA 3FAP5 Seattle 0.5 159 14 24 222 SALOME SOCL Newark 0 5 85 29 119 SAMUEL ATTH4 Mamin 0 10 7 5 32 54 SAMUEL GINN CGOB Oakland 10 7 5 32 54 SAMUEL LOBB CCDI Oakland 10 7 5 32 54 SANTELACOBB CCDI Oakland 10 7 5 32 54 SANTERNCO DGGP New Orleans 44 62 50 66 11 85 SAN FERNANDO DGGD Houston 33 17 22 40 12 SAN FERNANDO DGGP New Yark Ciry 33 17 53 9 35 SAN MARCOS								
RUBIN STAR SFLAS Seattle 0 12 2 0 14 SAGA CREST LATH4 Miami 0 16 7 0 23 SALOME SCL Newark 0 5 85 29 119 SAM UCISTON KDGA Houston 28 0 23 145 196 SAMUEL GINN CGC0B Oakland 10 7 5 32 24 SAMUEL COBBB KCDJ Oakland 10 7 5 32 24 SAMUEL RISLEY CG2960 Norfolk 151 86 14 76 327 SAN TELPE DNEN Houston 37 7 15 24 83 SAN FERANDO DGGD Houston 37 7 15 24 83 SAN FERANCISCO DIGF New York Ciry 33 17 22 40 122 SANNA CRCOS ELND4 Jackonville 48 19 289 0 355 SANTA CRIRSITNA FKE2								
SACA CRESTLATH4Miami0167023SALOMESGCLNewark058.52.9119SAM HOLSTONKDGAHouston2.8000009SAMUEL RINNC660BOakland10753.25.4SAMUEL LACOSTC67A2Oakland10753.25.4SANUEL LCOBBCG2960Norfolk1518.61.47.6327SAN ANTONIOLATN4New Oricans4.46.2505.62.12SAN FELPEDNENHouston1.53001.8SAN FERNANDODGGDHouston3.771.52.48.3SAN FRANCISCODIGFNew York City3.3771.52.48.3SAN FRANCISCODIGFNew York City3.3771.52.48.3SAN MARCOSELND4Jacksonville4.892.9002.4SANK DALURELBEXQ3Seattle003.597.7SANTA CHRISTINA3FAE5Seattle01.35.93.7SANTA CHRISTINA3FAE5Seattle01.24.62.64.21SANTA CHRISTINA3FAE5Seattle01.24.62.64.21SANTA CHRISTINA3FAE5Seattle01.24.62.64.21SANTA				0			0	
SALOMESGCLNewark058529119SAM HOLSTONKDGAHouston28023145196SAMUEL GINNC60BOakland4900049SAMUEL LCOBBKCD1Oakland0024024SAMUEL LCOBBKCD1Oakland00240237SANTELRANCOSTCG2960Norloik151861476327SAN ANTONIOLATIN4New Orleans44245056212SAN FERANDODGGDHouston37711240112SAN FERANDODGGFNew York City33172240112SAN SIDROELND4Jacksonville48192890356SANV INCENTEDNGVNorloik005534317SANTA CHRISTINA3FAEGSeattle0105534317SANTA CHRISTINA3FAEGSeattle011246263421SANTA CHRISTINA3FAEGSeattle011246263421SANTA CHRISTINA3FAEGSeattle011246263421SANTA CHRISTINA3FAEGSeattle011246263421SANTA CHRISTINA3FAEGSeattle011246263421SANTA CHRISTINA3FAEG <td< td=""><td></td><td></td><td>Seattle</td><td></td><td>159</td><td></td><td></td><td></td></td<>			Seattle		159			
SAM HOLSTON KDGA Houston 28 0 23 145 196 SAMUEL H. ARMACOST C6OB Oakland 10 7 5 32 54 SAMUEL L. COBB KCDJ Oakland 0 0 24 0 24 SAMUEL SLEY CC2960 Norlolk 151 86 14 76 327 SAN FERNANDO LATNA New Orleans 44 62 50 56 212 SAN FERNANDO DGGD Houston 15 3 0 0 18 SAN FERNANDO DIGF New York City 33 17 22 40 112 SAN MARCOS ELNDA Hacksonville 48 19 289 0 356 SANKO LATREL DKOV Norlok 0 0 0 0 25 37 SANKO MOON JFKE2 Seattle 0 13 5 9 27 SANTA SABELLALOON DFS1 Long Baach 0 0 0 5 5 SA								
SAMUEL GINN CG0B Oakland 49 0 0 9 SAMUEL COBB KCDJ Oakland 10 7 5 32 54 SAMUEL COBB KCDJ Oakland 0 0 24 0 24 SAMUEL RISLEY CC2960 Norloik 151 86 14 76 327 SAN FERNNDO DGGD Houston 15 3 0 0 18 SAN FERNNDO DGGD Houston 37 7 15 24 48 SAN FERNNDO DGGD Houston 37 7 15 24 48 SAN FERNNDO DGGD Houston 37 7 15 24 43 SAN TORNO ELVGR Norloik 24 0 0 24 53 SAN VINCENTE DNGV Norloik 28 0 13 5 9 27 SANTA CHRISTINA 3FAE6 Seattle 0 14 64 31 7 SANTA CHRISTINA JFAE6 Seat								
SAMUEL H. ARMACOST CGFA2 Oakland 10 7 5 32 54 SAMUEL, COBB KCDJ Oakland 0 0 24 0 24 SAMUEL, COBB KCDJ Oakland 151 86 14 76 327 SAN ARTONIO LATN4 New Orleans 44 62 50 56 212 SAN FERLIPE DNEN Houston 15 3 0 0 18 SAN FERLISCO DIGF New York City 33 17 22 40 122 SAN SIBRO ELND4 Jacksonville 48 19 289 0 356 SAN VICENTE DNGV Norfoik 0 0 0 122 54 317 SANKO AUREL 3 EXAND Seattle 0 10 15 34 317 SANKO AUREL JEXEZ Seattle 0 10 12 46 263 421 SANTA INSANELELALOON DPSI Long Beach 0 0 0 5 5								
SAMULE L COBB KCDJ Oakland 0 0 24 0 24 SAMULE RISLEY CG2960 Norfolk 151 86 14 76 327 SAN ANTONIO LAIN4 New Orleans 44 62 50 56 212 SAN FERNANDO DGGD Houston 37 7 15 24 83 SAN FERNANDO DIGF New York City 33 17 22 40 112 SAN FERNANDO DIGF New York City 33 17 22 40 120 SAN SIDRO ELVG8 Norfolk 24 0 0 0 24 SAN MARCOS ELND4 Jacksonville 48 19 289 0 356 SANKOLAUREL 3EXQ3 Scattle 0 0 5 54 317 SANTA CHRISTINA 3FAE6 Seattle 80 148 55 34 317 SANTA CHRISTINA SFAE2 Seattle 0 12 46 67 381 SANTAC								
SAN ANTONIO LATN4 New Orleans 44 62 50 56 212 SAN FELPA DNEN Houston 15 3 0 0 18 SAN FERNANDO DGGD Houston 37 7 15 24 83 SAN FERNANDO DIGF New York City 33 17 22 40 112 SAN SIDRO ELVG8 Norfolk 48 19 289 0 356 SAN VINCENTE DNGV Norfolk 0 0 0 120 SANKO LAUREL 3EXQ3 Seattle 0 13 5 9 27 SANKO MOON 3FKE2 Seattle 80 148 55 34 317 SANTA CHRISTINA 3EAE6 Seattle 0 12 46 263 421 SANTA CHRISTINA 3FAE6 Seattle 0 12 46 43 17 46 43 14 43 317 56 55 54 54 421 55 55 54 421 <td></td> <td></td> <td></td> <td>0</td> <td></td> <td></td> <td></td> <td></td>				0				
SAN FELIPE DNEN Houston 15 3 0 0 18 SAN FERNANDO DGGD Houston 37 7 15 24 83 SAN FERNANDO DIGF New York City 33 17 22 40 112 SAN MARCOS ELNDA Jacksonville 48 19 289 0 356 SAN VINCENTE DNGV Norfolk 0 0 52 60 112 SANKO AUREL 3EXQ3 Seattle 0 0 5 9 277 SANKA CHRISTINA 3FAE6 Seattle 0 0 0 5 5 SANTA ISABELJALCON DPS1 Long Beach 0 0 0 5 5 SARAMATI 9VIW Baltimore 3 0 1 21 25 SCHORZON ELOC8 New York City 76 174 64 67 331 93 SCHACKENBORG OYUY4 Houston 0 2 5 19 26 SCHACKENBORG </td <td></td> <td></td> <td></td> <td></td> <td></td> <td></td> <td></td> <td></td>								
SAN FRANCISCO DIGCD Houston 37 7 15 24 83 SAN FRANCISCO DIGF New York City 33 17 22 40 112 SAN ISIDRO ELVG8 Norfolk 24 0 0 0 24 SAN MARCOS ELND4 Jacksonville 48 19 289 0 356 SAN VINCENTE DNGV Norfolk 0 0 52 60 112 SANKOLAUREL BEXQ3 Seattle 0 13 5 9 27 SANTA CHRISTINA JFAE6 Seattle 80 148 55 34 317 SANTA CHRISTINA JFAE6 Seattle 0 0 0 0 5 5 SANTA CHRISTINA JFAE6 Seattle 0 112 46 263 421 SANTA CHRISTINA JFAE6 Seattle 0 10 12 25 5 160 21 25 5 170 26 34 311 5 22 5								
SAN FRANCISCO DIGF New York Ciry 33 17 22 40 112 SAN ISIDRO ELVG8 Norfolk 24 0 0 0 24 SAN MARCOS ELND4 Jacksonville 48 19 289 0 356 SAN VINCENTE DNGV Norfolk 0 29 31 60 120 SANKOLAUREL BEXQ3 Seattle 0 0 5 9 27 SANKOLAUREL BEXQ3 Seattle 0 14 5 34 317 SANKOLAUREL DPSI Long Beach 0 0 0 5 5 SANTA ISABELLALOON PPSI Long Beach 0 112 46 263 421 SARAMATI 9VIW Baltimore 3 0 1 21 25 SCHORIZON ELOC8 New York City 76 174 64 67 381 SEA COMMERCE ELGH7 Miami 0 22 40 191 74 337 SEA								
SAN BIDRO ELVG8 Norfolk 24 0 0 0 24 SAN MARCOS ELND4 Jacksonville 48 19 289 0 356 SAN VINCENTE DNGV Norfolk 0 29 31 60 120 SANKOLAUREL 3EXQ3 Seattle 0 0 52 60 112 SANKO MOON 3FKE2 Seattle 0 0 0 5 5 SANTA CHRISTINA 3FAE6 Seattle 80 148 55 34 317 SANTORIN 2 P3ZL4 Seattle 0 10 0 5 5 SANTORIN 2 P3ZL4 Seattle 0 112 46 263 421 SARAMATI 9VIW Baltimore 3 0 1 21 25 SCHORIZON ELOC8 New York City 76 174 64 67 381 SEA FLORIDA 3EKI3 New Orleans 0 41 61 41 43 7 49 63								
SAN VINCENTE DNGV Norfolk 0 29 31 60 120 SANKO LAUREL 3EXQ3 Seattle 0 0 52 60 112 SANKO MOON 3FKE2 Seattle 0 13 5 9 27 SANTA CHRISTINA 3FAE6 Seattle 80 148 55 34 317 SANTA ISABELLALOON DPS1 Long Beach 0 0 0 5 5 SANTORIN2 PSZL4 Seattle 0 112 46 263 421 SANTORIN2 PSZL4 Seattle 0 12 25 5 5 5 5 5 5 5 5 5 5 5 5 5 5 5 5 5 5 5 5 5 5 5 5 5 5 5 5 5 5 5 5 5 5 5 5 5 5 5 5 5 5 5 5 5 5 5 5								
SANKO LAUREL3EXQ3Seattle005260112SANKO MOON3FKE2Seattle0135927SANTA CHRISTINA3FAE6Seattle01485534317SANTA ISABELLALOONDPSILong Beach00055SANTORIN 2P3ZL4Seattle011246263421SARAMATI9VIWBaltimore3012125SCHORZONELOC8New York City761746467381SCHACKENBORGOYUY4Houston0251926SEA COMMERCEELGH7Miami029333193SEA FLORIDA3EKI3New Orleans0416141143SEA FOXKBGKJacksonville324019174337SEA INITIATIVEDEBBHouston015283073SEA LICNKIJVJacksonville490059108SEA MAJESTYDGOOJacksonville49006928SEA PRINCESSKRCPNew Orleans650261597SEA PRAYWRNNew Orleans650261597SEA PRAYWRNNew Orleans650261597SEA PRAYWRANNew Orleans65026				48				
SANKO MOON $3FKE2$ Seattle0135927SANTA CHRISTINA $3FAE6$ Seattle801485534317SANTA ISABELLALOONDPSILong Beach011246263421SANTA ISABELLALOONPJZL4Seattle011246263421SANTA ISABELLALOONPUWBalimore3012125SCHORIZONELOC8New York City761746467381SCHACKENBORGOYUY4Houston029333193SEA FLORIDA3EK13New Orleans0416141143SEA FOXKBGKJacksonville324019174337SEA INITIATIVEDEBBHouston4374963SEA ILONKILVJacksonville150062110322SEA ILONKILVJacksonville150062110322SEA ILONKILVJacksonville150062110322SEA ILONKILVJacksonville150062110322SEA ILONKILVJacksonville150062110322SEA MARINERJRF9Miami6801069SEA PRINCESSKRCPNew Orleans650261597SEA ANDEELGH4Norfolk<								
SANTA CHRISTINA 3EAE6 Seattle 80 148 55 34 317 SANTA ISABELLALOON DPSI Long Beach 0 0 0 5 5 SANTOR IS P3ZL4 Seattle 0 112 46 263 421 SARAMATI 9VIW Baltimore 3 0 1 21 25 SCHORZON ELOC8 New York City 76 174 64 67 381 SCHACKENBORG OYUY4 Houston 0 2 5 19 26 SEA COMMERCE ELGH7 Miami 0 29 33 31 93 SEA FOX KBGK Jacksonville 32 40 191 74 337 SEA INITIATIVE DEB Houston 0 15 28 30 73 SEA ISLE CITY WCYQ Houston 0 15 0 28 36 SEA MAIESTY DYAA Seattle 0 0 10 69 32 108 SEA MAIESTY<								
SANTA ISABELLALOON DPSI Long Beach 0 0 0 5 5 SANTORIN 2 P3ZL4 Seatule 0 112 46 263 421 SARAMATI 9VIW Baltimore 3 0 1 21 22 SC HORIZON ELOC8 New York City 76 174 64 67 381 SCHACKENBORG OYUY4 Houston 0 2 5 19 26 SEA COMMERCE ELGH7 Miami 0 29 33 31 93 SEA FLORIDA 3EKI3 New Orleans 0 41 61 41 143 SEA ISLE CITY KBCK Jacksonville 32 40 191 74 367 SEA ISLE CITY WCYQ Houston 0 15 28 30 73 SEA LION KILV Jacksonville 150 0 62 10 322 SEA ALION DGOO Jacksonville 150 0 28 166 16 16 16 <t< td=""><td></td><td></td><td></td><td></td><td></td><td></td><td></td><td></td></t<>								
SANTORIN 2 P3ZL4 Seattle 0 112 46 263 421 SARAMATI 9VIW Baltimore 3 0 1 21 25 SCHORIZON ELOC8 New York City 76 174 64 67 381 SCHACKENBORG OYUY4 Houston 0 2 5 19 26 SEA COMMERCE ELGH7 Miami 0 29 33 31 93 SEA FLORIDA 3EKI3 New Orleans 0 41 61 41 143 SEA FOX KBGK Jacksonville 32 40 191 74 337 SEA INITIATIVE DEBB Houston 4 3 7 49 63 SEA LION KIJV Jacksonville 150 0 62 110 322 SEA LION KJLV Jacksonville 150 0 69 18 54 SEA MAIESTY DGOO Jacksonville 10 0 13 15 0 28 SEA NAIE								
SARAMATI 9VIW Baltimore 3 0 1 21 25 SC HORIZON ELOC8 New York City 76 174 64 67 381 SCHACKENBORG OYUY4 Houston 0 2 5 19 26 SEA COMMERCE ELGH7 Miami 0 29 33 31 93 SEA FLORIDA 3EKI3 New Orleans 0 41 61 41 143 SEA FLORIDA 3EKI3 New Orleans 0 41 63 37 49 63 SEA ISLE CITY WCYQ Houston 0 15 28 30 73 SEA ISLE CITY WCYQ Houston 0 15 28 30 73 SEA ALION KLV Jacksonville 150 0 62 110 322 SEA MARINER JSF9 Miami 68 0 1 0 69 SEA APRINCESS KRCP New Orleans 6 50 26 15 97 SEA SPRAY </td <td></td> <td></td> <td></td> <td></td> <td></td> <td></td> <td></td> <td></td>								
SCHACKENBORG OYUY4 Houston 0 2 5 19 26 SEA COMMERCE ELGH7 Miami 0 29 33 31 93 SEA FLORIDA 3EKI3 New Orleans 0 41 61 41 143 SEA FOX KBGK Jacksonville 32 40 191 74 337 SEA INITIATIVE DEBB Houston 0 15 28 30 73 SEA ISLE CITY WCYQ Houston 0 15 28 30 73 SEA LINN DGOO Jacksonville 150 0 62 110 322 SEA MAJESTY DYAA Seattle 0 50 91 45 186 SEA PRINCESS KRCP New Orleans 6 50 26 15 97 SEA VARCER ELQI8 Jacksonville 21 15 13 7 56 SEA PRAY WRXN Newark 0 4 9 8 21 SEA VISDOM 3FU06 </td <td></td> <td></td> <td>Baltimore</td> <td>3</td> <td>0</td> <td>1</td> <td>21</td> <td></td>			Baltimore	3	0	1	21	
SEA COMMERCE ELGH7 Miami 0 29 33 31 93 SEA FLORIDA 3EKI3 New Orleans 0 41 61 41 143 SEA FLORIDA KBGK Jacksonville 32 40 191 74 337 SEA INITIATIVE DEBB Houston 4 3 7 49 63 SEA ISLE CITY WCYQ Houston 0 15 28 30 73 SEA ISLE CITY WCYQ Houston 0 15 28 30 73 SEA ISLE CITY WCYQ Jacksonville 150 0 62 110 322 SEA ISLE CITY DGOO Jacksonville 49 0 0 59 108 SEA MAIESTY DYAA Seattle 0 50 91 45 186 SEA MARINER JBFF9 Miami 68 0 1 0 69 SEA PRINCESS KRCP New Orleans 6 50 26 15 97 SEA TRADE			-					
SEA FLORIDA 3EKI3 New Orleans 0 41 61 41 143 SEA FOX KBGK Jacksonville 32 40 191 74 337 SEA INITIATIVE DEBB Houston 4 3 7 49 63 SEA ISLE CITY WCYQ Houston 0 15 28 30 73 SEA LION KJLV Jacksonville 150 0 62 110 322 SEA MAJESTY DGOO Jacksonville 49 0 0 59 108 SEA MARINER J8FF9 Miami 68 0 1 0 69 SEA PRINCESS KRCP New Orleans 6 50 26 15 97 SEA ARCER ELQ18 Jacksonville 21 15 13 7 56 SEA SPRAY WRXN New Ark 0 4 9 8 21 SEA VIGOR P3ZH4 Miami 13 0 0 0 14 SEA WISDOM 3FUO6								
SEA FOX KBGK Jacksonville 32 40 191 74 337 SEA INITIATIVE DEBB Houston 4 3 7 49 63 SEA ISLE CITY WCYQ Houston 0 15 28 30 73 SEA LION KJLV Jacksonville 150 0 62 110 322 SEA LYNX DGOO Jacksonville 49 0 0 59 108 SEA MARINER J8FF9 Miami 68 0 1 0 69 SEA PRINCESS KRCP New Orleans 6 50 26 15 97 SEA RACER ELQ18 Jacksonville 21 15 13 7 56 SEA SPRAY WRXN Newark 0 4 9 8 21 SEA NICES KRCP Newark 0 14 0 0 14 SEA SPRAY WRXN Newark 0 14 0 0 14 SEA VIGOR P3ZH4 Miami </td <td></td> <td></td> <td></td> <td></td> <td></td> <td></td> <td></td> <td></td>								
SEA INITIATIVEDEBBHouston4374963SEA ISLE CITYWCYQHouston015283073SEA LIONKJLVJacksonville150062110322SEA LYNXDGOOJacksonville490059108SEA MAJESTYDYAASeattle0509145186SEA MARINERJ8FF9Miami6801069SEA NOVIAELRV2Miami01315028SEA PRINCESSKRCPNew Orleans650261597SEA RACERELQI8Jacksonville211513756SEA TRADEELGH4Norfolk0140014SEA VIGORP3ZH4Miami1300013SEA WOLFKNFGJacksonville45214792295SEA-LAND CHARGERV7AZ2Long Beach04451157SEA-LAND VICTORYDIDYNew York City338322598								
SEA ISLE CITYWCYQHouston015283073SEA LIONKJLVJacksonville150062110322SEA LYNXDGOOJacksonville490059108SEA MAJESTYDYAASeattle0509145186SEA MARINERJSFPMiami6801069SEA NOVIAELRV2Miami01315028SEA PRINCESSKRCPNew Orleans650261597SEA RACERELQI8Jacksonville211513756SEA SPRAYWRXNNewark049821SEA VIGORP3ZH4Miami130014SEA WISDOM3FU06Seattle351404594SEA WOLFKNFGJacksonville45214792295SEA-LAND CHARGERV7AZ2Long Beach04430122SEA-LAND VICTORYDIDYNew York City338322598								
SEA LYNX DGOO Jacksonville 49 0 0 59 108 SEA MAJESTY DYAA Seattle 0 50 91 45 186 SEA MARINER J8FF9 Miami 68 0 1 0 69 SEA NOVIA ELRV2 Miami 0 13 15 0 28 SEA PRINCESS KRCP New Orleans 6 50 26 15 97 SEA SPRAY ELQ18 Jacksonville 21 15 13 7 56 SEA NICOR ELGH4 Norfolk 0 44 9 8 21 SEA VIGOR P32H4 Miami 13 0 0 14 SEA VIGOR P32H4 Miami 13 0 0 13 SEA WISDOM 3FUO6 Seattle 35 14 0 45 94 SEA VIGOR KNFG Jacksonville 4 52 147 92 295 SEA-LAND CHARGER V7AY2 Long Beach 0 <t< td=""><td>SEA ISLE CITY</td><td>WCYQ</td><td>Houston</td><td>0</td><td>15</td><td>28</td><td>30</td><td>73</td></t<>	SEA ISLE CITY	WCYQ	Houston	0	15	28	30	73
SEA MAJESTY DYAA Seattle 0 50 91 45 186 SEA MARINER J8FF9 Miami 68 0 1 0 69 SEA NOVIA ELRV2 Miami 0 13 15 0 28 SEA PRINCESS KRCP New Orleans 6 50 26 15 97 SEA RACER ELQI8 Jacksonville 21 15 13 7 56 SEA SPRAY WRXN Newark 0 4 9 8 21 SEA VIGOR P3ZH4 Norfolk 0 14 0 0 13 SEA VISDOM 3FUO6 Seattle 35 14 0 45 94 SEA VISDOM 3FUO6 Seattle 35 14 0 45 94 SEA WOLF KNFG Jacksonville 4 52 147 92 295 SEA-LAND CHARGER V7AY2 Long Beach								
SEA MARINERJ8FP9Miami 68 0 1 0 69 SEA NOVIAELRV2Miami 0 13 15 0 28 SEA PRINCESSKRCPNew Orleans 6 50 26 15 97 SEA RACERELQ18Jacksonville 21 15 13 7 56 SEA SPRAYWRXNNewark 0 4 9 8 21 SEA TRADEELGH4Norfolk 0 14 0 0 14 SEA VIGOR $93ZH4$ Miami 13 0 0 0 13 SEA WISDOM $3FUO6$ Seattle 35 14 0 45 94 SEA VIGGRY7AY2Long Beach 0 42 64 51 157 SEA-LAND CHARGERY7AZ8Long Beach 58 0 34 30 122 SEA/LAND VICTORYDIDYNew York City 3 38 32 25 98								
SEA NOVIA ELRV2 Miami 0 13 15 0 28 SEA PRINCESS KRCP New Orleans 6 50 26 15 97 SEA RACER ELQ18 Jacksonville 21 15 13 7 56 SEA SPRAY WRXN Newark 0 4 9 8 21 SEA TRADE ELGH4 Norfolk 0 14 0 0 14 SEA VIGOR P3ZH4 Miami 13 0 0 0 13 SEA WISDOM 3FU06 Seattle 35 14 0 45 94 SEA WOLF KNFG Jacksonville 4 52 147 92 295 SEA-LAND CHARGER V7AY2 Long Beach 0 42 64 51 157 SEA-LAND VICTORY DIDY New York City 3 38 32 25 98								
SEA PRINCESS KRCP New Orleans 6 50 26 15 97 SEA RACER ELQ18 Jacksonville 21 15 13 7 56 SEA SPRAY WRXN Newark 0 4 9 8 21 SEA TRADE ELGH4 Norfolk 0 14 0 0 14 SEA VIGOR P3ZH4 Miami 13 0 0 0 13 SEA WISDOM 3FUO6 Seattle 35 14 0 45 94 SEA WOLF KNFG Jacksonville 4 52 147 92 295 SEA-LAND CHARGER V7AY2 Long Beach 0 42 64 51 157 SEA/LAND VICTORY DIDY New York City 3 38 32 25 98								
SEA SPRAY WRXN Newark 0 4 9 8 21 SEA TRADE ELGH4 Norfolk 0 14 0 0 14 SEA VIGOR P3ZH4 Miami 13 0 0 0 13 SEA VIGOR P3ZH4 Miami 13 0 0 0 13 SEA WISDOM 3FUO6 Seatule 35 14 0 45 94 SEA WOLF KNFG Jacksonville 4 52 147 92 295 SEA-LAND CHARGER V7AY2 Long Beach 0 42 64 51 157 SEA-LAND EAGLE V7AZ8 Long Beach 58 0 34 30 122 SEA/LAND VICTORY DIDY New York City 3 38 32 25 98								
SEA TRADE ELGH4 Norfolk 0 14 0 0 14 SEA VIGOR P3ZH4 Miami 13 0 0 0 13 SEA VIGOR P3ZH4 Miami 13 0 0 0 13 SEA WISDOM 3FUO6 Seattle 35 14 0 45 94 SEA WOLF KNFG Jacksonville 4 52 147 92 295 SEA-LAND CHARGER V7AY2 Long Beach 0 42 64 51 157 SEA-LAND EAGLE V7AZ8 Long Beach 58 0 34 30 122 SEA/LAND VICTORY DIDY New York City 3 38 32 25 98								
SEA VIGOR P3ZH4 Miami 13 0 0 0 13 SEA WISDOM 3FU06 Seattle 35 14 0 45 94 SEA WISDOM Microsofte 4 52 147 92 295 SEA-LAND CHARGER V7AY2 Long Beach 0 42 64 51 157 SEA-LAND EAGLE V7AZ8 Long Beach 58 0 34 30 122 SEA/LAND VICTORY DIDY New York City 3 38 32 25 98								
SEA WISDOM 3FU06 Seattle 35 14 0 45 94 SEA WOLF KNFG Jacksonville 4 52 147 92 295 SEA-LAND CHARGER V7AY2 Long Beach 0 42 64 51 157 SEA-LAND CHARGEE V7AZ8 Long Beach 58 0 34 30 122 SEA/LAND VICTORY DIDY New York City 3 38 32 25 98								
SEA WOLF KNFG Jacksonville 4 52 147 92 295 SEA-LAND CHARGER V7AY2 Long Beach 0 42 64 51 157 SEA-LAND CHARGER V7AY2 Long Beach 58 0 34 30 122 SEA/LAND VICTORY DIDY New York City 3 38 32 25 98								
SEA-LAND CHARGER V7AY2 Long Beach 0 42 64 51 157 SEA-LAND EAGLE V7AZ8 Long Beach 58 0 34 30 122 SEA/LAND VICTORY DIDY New York City 3 38 32 25 98								
SEA-LAND EAGLE V7AZ8 Long Beach 58 0 34 30 122 SEA/LAND VICTORY DIDY New York City 3 38 32 25 98								
	SEA-LAND EAGLE	V7AZ8	Long Beach		0	34	30	122
SEABOARD SUN ELRV6 Jacksonville 4 35 17 18 74								
	SEABOARD SUN	ELRV6	Jacksonville	4	35	17	18	74



Continued from Page 80

SHIPNAME	CALL	PORT	MAY	JUN	JUL	AUG	TOTAL
SEABOARD UNIVERSE	ELRU3	Miami	15	25	65	29	134
SEABREEZE I	3FGV2	Miami	11	14	13	9	47
SEALAND ANCHORAGE SEALAND ARGENTINA	KGTX DGVN	Seattle Jacksonville	50 9	44 0	47 0	44 0	185 9
SEALAND ARGENTINA SEALAND ATLANTIC	KRLZ	Norfolk	24	12	1	33	9 70
SEALAND CHALLENGER	WZJC	Newark	74	56	63	35	228
SEALAND CHAMPION	V7AM9	Oakland	37	23	75	51	186
SEALAND COMET	V7AP3	Oakland	12	16	7	86	121
SEALAND CONSUMER	WCHF	Long Beach	47	7	40	18	112
SEALAND CRUSADER	WZJF	Jacksonville	81	89	120	29	319
SEALAND DEFENDER	KGJB	Oakland	41	34	29	105	209
SEALAND DEVELOPER	KHRH	Long Beach	29 72	58 63	48 50	52 62	187
SEALAND DISCOVERY SEALAND ENDURANCE	WZJD KGJX	Jacksonville Long Beach	21	60	8	35	247 124
SEALAND ENDERANCE SEALAND ENTERPRISE	KRGB	Oakland	74	103	162	68	407
SEALAND EXPEDITION	WPGJ	Jacksonville	64	5	175	25	269
SEALAND EXPLORER	WGJF	Long Beach	46	21	47	106	220
SEALAND EXPRESS	KGJD	Long Beach	24	377	10	45	456
SEALAND FREEDOM	V7AM3	Seattle	23	80	35	51	189
SEALAND HAWAII	KIRF	Houston	63	42	48	33	186
SEALAND INDEPENDENCE	WGJC	Long Beach	0	25	126	67	218
SEALAND INNOVATOR	WGKF	Oakland	90	41	60	31	222
SEALAND INTEGRITY	WPVD	Houston	111	165	87	148	511
SEALAND INTREPID	V7BA2	Norfolk	33	0	0	0	33
SEALAND KODIAK SEALAND LIBERATOR	KGTZ KHRP	Seattle Oakland	21 63	1 25	19 19	20 18	61 125
SEALAND LIBERATOR SEALAND MARINER	V7AM5	Seattle	03	23 72	57	18	125
SEALAND MARINER	V7AP6	Oakland	31	25	87	65	208
SEALAND METEOR	V7AP7	Long Beach	8	43	27	80	158
SEALAND NAVIGATOR	WPGK	Long Beach	44	82	93	79	298
SEALAND PACER	KSLB	Newark	18	12	10	15	55
SEALAND PACIFIC	WSRL	Long Beach	68	71	99	54	292
SEALAND PATRIOT	KHRF	Oakland	61	16	95	52	224
SEALAND PERFORMANCE	KRPD	Norfolk	82	229	57	47	415
SEALAND PRODUCER	WJBJ	Long Beach	94	78	98	58	328
SEALAND QUALITY	KRNJ VZAD8	Jacksonville	9	25	204	22 26	260
SEALAND RACER SEALAND RELIANCE	V7AP8 WFLH	Long Beach Long Beach	17 87	43 61	24 80	20 84	110 312
SEALAND RELIANCE SEALAND SPIRIT	WFLG	Oakland	36	0	11	50	97
SEALAND TACOMA	KGTY	Seattle	45	63	24	58	190
SEALAND TRADER	KIRH	Oakland	89	47	96	82	314
SEALAND VOYAGER	KHRK	Seattle	57	35	105	59	256
SEARIVER BATON ROUGE	WAFA	Oakland	14	9	0	6	29
SEARIVER BAYTOWN	KFPM	Oakland	0	0	10	5	15
SEARIVER BENICIA	KPKL	Long Beach	1	2	8	20	31
SEARIVER LONG BEACH	WHCA	Long Beach	13	0	0	14	27
SEARIVER NORTH SLOPE SEARIVER SAN FRANCISCO	KHLQ	Oakland Oakland	8 9	1 10	0 13	0 26	9 58
SEARIVER SAN FRANCISCO SEAWIND CROWN	KAAC 3EIY6	Miami	9	51	13 57	26 31	58 139
SEILLEAN	3FPF6	Long Beach	0	108	112	117	337
SENSATION	3ESE9	Miami	16	48	37	44	145
SETO BRIDGE	JMQY	Oakland	0	43	59	65	167
SEVEN OCEAN	DULR	Seattle	0	1	15	7	23
SEWARD JOHNSON	WST9756	Miami	96	0	0	339	435
SGT WILLIAM A BUTTON	WJLX	Norfolk	0	0	31	19	50
SGT. METEJ KOCAK	WHAC	Norfolk	10	13	12	34	69
SHELLY BAY	3EKH3	Miami	18	73	59	59	209
SHIRAOI MARU	3ECM7	Seattle	82	76	77	52	287
SIBOHELLE SIDNEY STAR	LAQN4 C6JY7	Norfolk Houston	0 59	10 64	7 30	18 56	35 209
SIETE OCEANOS	DYBX	Seattle	0	57	0	0	209 57
SINCERE GEMINI	3FFG3	Seattle	0	5	0	1	6
SINCERE SUCCESS	VRUC5	Seattle	ů 0	2	22	9	33
SKAUBRYN	LAJV4	Seattle	24	21	27	15	87
SKAUGRAN	LADB2	Seattle	61	9	3	2	75
SKOGAFOSS	V2QT	Norfolk	0	44	29	40	113
SKY PRINCESS	GYYP	Miami	0	26	114	24	164
SNOW CRYSTAL	C6ID8	New York City	0	42	43	58	143
SOKOLICA	ELIG5	Baltimore	2	8	28	35	73
		Doltima ono	0	18	13	5	36
SOL DO BRASIL	ELQQ4	Baltimore					
SOL DO BRASIL SOLAR WING SONG OF AMERICA	ELQQ4 ELJS7 LENA3	Jacksonville Miami	42 7	37 20	40 16	29 6	148 49

VOS Cooperative Ship Reports

Continued from Page 81

SHIPNAME	CALL	PORT	MAY	JUN	JUL	AUG	TOTAL
SONORA	ХСТЈ	Houston	39	309	37	32	417
SOREN TOUBRO	VTFM	Cleveland	1	167	34	7	209
SOUTH FORTUNE	3FJC6	Seattle	61	0	0	0	61
SOUTHERN LION	V7AW8	Long Beach	38	7	19	8	72
SPERO SPRING GANNET	LAON4 3EVB3	Seattle Seattle	80 92	46 43	47 5	74 22	247
SPRING WAVE	9VXB	Seattle	92 19	43 25	23	48	162 115
ST BLAIZE	J8FO	Norfolk	52	0	44	38	134
ST. CLAIR	WZA4027	Cleveland	0	118	0	0	118
STAR ALABAMA	LAVU4	Long Beach	10	2	7	5	24
STAR AMERICA	LAVV4	Jacksonville	37	30	132	7	206
STAR DOVER	LAEP4	Seattle	6	0	0	0	6
STAR EAGLE	LAWO2	Houston	30	12	14	25	81
STAR EVVIVA	LAHE2	Jacksonville	9 43	42	29	14 52	94
STAR FLORIDA STAR FUJI	LAVW4 LAVX4	Houston Seattle	43 14	24 35	32 19	52 22	151 90
STAR FOI	LADR4	Long Beach	33	14	19	0	90 65
STAR GRINDANGER	ELFT9	Norfolk	4	0	0	0	4
STAR HANSA	LAXP4	Jacksonville	1	Õ	0	0	1
STAR HARDANGER	LAXD4	Baltimore	5	119	45	79	248
STAR HERDLA	LAVD4	Baltimore	34	16	30	22	102
STAR HOYANGER	LAXG4	Long Beach	0	0	1	0	1
STAR SKARVEN	LAJY2	Miami	36	33	28	41	138
STAR SKOGANGER	LASS2	Houston	12	7	5	12	36
STAR STRONEN	LAHG2 PHSG	Houston Miami	22 12	0	4 0	62 0	88 12
STATENDAM STELLA LYKES	WGXN	Houston	27	17	14	131	12
STEPAN KRASHENINNIKOV	UYPO	Seattle	5	2	5	8	20
STEPHAN J	V2JN	Miami	95	145	133	131	504
STEWART J. CORT	WYZ3931	Chicago	33	5	23	81	142
STOLT CONDOR	D5VF	Newark	9	0	2	0	11
STOLT HELLULAND	ELJZ7	New York City	0	3	0	0	3
STONEWALL JACKSON	KDDW	New Orleans	68	11	75	33	187
STRONG CAJUN	KALK	Norfolk	25	0	0	0	25
STRONG VIRGINIAN SUGAR ISLANDER	KSPH KCKB	Oakland Houston	0	50 1	33 0	15 0	98 1
SUMMER BREEZE	ZCBB4	Miami	2	45	42	22	111
SUMMER MEADOW	ZCAY8	Long Beach	0	10	13	7	30
SUN DANCE	3ETQ8	Seattle	12	14	23	14	63
SUN PRINCESS	ELSJ2	Miami	0	0	4	2	6
SUNBELT DIXIE	D5BU	Baltimore	16	17	15	49	97
SUNDA	ELPB8	Houston	64	43	54	58	219
SUSAN W. HANNAH	WAH9146	Chicago	11	209	0	0	220
SVEN OLTMANN	V2JP CCCN8	Miami	32	27 0	22 0	29 0	110
SWAN ARROW T/V STATE OF MAINE	C6CN8 NTNR	Baltimore Norfolk	4 12	0 44	0	0	4 59
TADEUSZ OCIOSZYNSKI	SQGI	Houston	0	0	7	0	7
TAI CHUNG	BHFL	Seattle	0	0	29	19	48
TAIHE	BOAB	Long Beach	53	42	34	90	219
TAI SHING	BHFR	Seattle	0	11	37	13	61
TAIHO MARU	3FMP6	Seattle	114	32	27	21	194
TAIKO	LAQT4	New York City	9	2	3	1	15
TAKAYAMA	LACQ5	New York City	5	35	68	120	228
TALABOT TALLAHASSEE DAY	LAQU4 WRA4829	Miami Houston	4 0	53	3 0	63	123 45
TALLAHASSEE BAY TANABATA	LAZO4	Baltimore	18	45 21	16	0 0	43 55
TAPIOLA	LAOQ2	Norfolk	3	0	0	0	3
TARAGO	C6LS7	Long Beach	0	Ő	18	0	18
TARONGA	LACU5	Jacksonville	0	0	38	0	38
TELLUS	WRYG	Baltimore	56	35	24	34	149
TEPOZTECO II	ZCAZ7	Seattle	0	11	3	24	38
TEQUI	3FDZ5	Seattle	19	32	15	0	66
TEXAS	LMWR3	Baltimore	0	0	21	43	64
TEXAS CLIPPER	KVWA	Houston	0	37	35	0	72
TILLIE LYKES TMM MEXICO	WMLH	Houston	73	136	42	58 206	309
TMM MEXICO TMM OAXACA	XCMG ELUA5	Houston Houston	15 60	59 44	37 19	306 0	417 123
TMM VERACRUZ	ELFU9	Norfolk	24	44 20	30	15	89
TOBIAS MAERSK	MSJY8	Long Beach	24 22	20 25	3	0	50
TOKIO EXPRESS	9VUY	Long Beach	357	6	118	603	1084
TOLUCA	3EFY7	Long Beach	0	9	5	4	18



Continued from Page 82

SHIP NAME	CALL	PORT	MAY	JUN	JUL	AUG	TOTAL
TORBEN	V2TI	Norfolk	0	15	0	12	27
TORM AMERICA	J8FI5	New York City	0	19	0	0	19
TORM FREYA	OXDF3	Norfolk	27	32	30	32	121
TOWER BRIDGE	ELJL3	Seattle	14	14	12	15	55
TRADE APOLLO TRANSWORLD BRIDGE	VRUN7 ELJJ5	New York City Seattle	25 60	51 60	63 55	39 43	178 218
TRINITY	WRGL	Houston	55	0	0	43	55
TRITON	WTU2310	Chicago	63	0	0	0	63
TROPIC DAY	J8PC	Miami	0	Ő	16	Ő	16
TROPIC FLYER	J8NV	Miami	0	0	15	24	39
TROPIC ISLE	J8PA	Miami	0	18	11	14	43
TROPIC JADE	J8NY	Miami	0	19	19	14	52
TROPIC KEY	J8PE	Miami	13	32	0	0	45
TROPIC LURE	J8PD	Miami	19	11	12	14	56
TROPIC MIST	J8NZ	Miami	16	0	0	0	16
TROPIC SUN	3EZK9	New Orleans	63	45	33	37	178
TROPIC TIDE TROPICALE	3FGQ3 ELBM9	Miami New Orleans	38 1	16 40	35 0	41 4	130 45
TRSL ARCTURUS	MSQQ8	Baltimore	0	18	22	4	40
TRUST 38	3EUY3	Baltimore	0	75	59	0	134
TUI PACIFIC	P3GB4	Seattle	53	0	0	0	53
TURMOIL	9VGL	New York City	14	13	3	2	32
TYSON LYKES	WMLG	Houston	31	47	48	20	146
USCGC ACACIA (WLB406)	NODY	Chicago	0	3	16	9	28
USCGC ACTIVE WMEC 618	NRTF	Seattle	91	0	119	20	230
USCGC ACUSHNET WMEC 167	NNHA	Oakland	20	0	43	3	66
USCGC ALERT (WMEC 630)	NZVE	Seattle	0	7	0	0	7
USCGC BOUTWELL WHEC 719	NYCQ	Seattle	0	6	5	0	11
USCGC BRAMBLE (WLB 392)	NODK	Cleveland	0	0	3	1	4
USCGC CHASE (WHEC 718)	NLPM	Long Beach	0	0	1	0	1
USCGC COURAGEOUS USCGC DAUNTLESS WMEC 624	NCRG NDTS	Norfolk Houston	0	0 25	2 19	1 88	3 132
USCGC DAUNTLESS WMEC 024 USCGC DILIGENCE WMEC 616	NMUD	Norfolk	0	0	7	4	132
USCGC DURABLE (WMEC 628)	NRUN	Houston	0	3	0	12	15
USCGC EAGLE (WIX 327)	NRCB	Miami	Ő	4	Ő	1	5
USCGC HAMILTON WHEC 715	NMAG	Long Beach	0	0	0	5	5
USCGC HARRIET LANE	NHNC	Norfolk	31	9	13	16	69
USCGC HORNBEAM	NODM	Norfolk	0	4	0	0	4
USCGC LEGARE	NRPM	Norfolk	0	2	0	25	27
USCGC MELLON (WHEC 717)	NMEL	Seattle	0	28	0	85	113
USCGC MIDGETT (WHEC 726)	NHWR	Seattle	0	2	25	61	88
USCGC PLANETREE	NRPY	Seattle	0	0	34	4	38
USCGC POLAR SEA_(WAGB 1 USCGC RELIANCE WMEC 615	NRUO NJPJ	Seattle Miami	140 1	0 2	0 2	6 1	146 6
USCGC SASSAFRAS	NODT	Oakland	0	0	1	1	2
USCGC SEDGE (WLB 402)	NODU	Seattle	0	0	3	8	11
USCGC SENECA	NFMK	Norfolk	31	0	30	26	87
USCGC SPENCER	NWHE	Norfolk	5	0	0	0	5
USCGC STEADFAST (WMEC 62	NSTF	Seattle	0	3	84	0	87
USCGC STORIS (WMEC 38)	NRUC	Seattle	12	10	20	6	48
USCGC SUNDEW (WLB 404)	NODW	Chicago	1	2	0	6	9
USCGC SWEETBRIER WLB 405	NODX	Seattle	7	6	17	6	36
USCGC TAHOMA	NCBE	Norfolk	29	13	13	96	151
USCGC TAMPA WMEC 902	NIKL	Norfolk	0	0	0	97	97
USCGC THETIS	NYWL	Jacksonville	23	0	0	39	62
USCGC VALIANT (WMEC 621) USCGC VENTUROUS WMEC 625	NVAI NVES	Miami Oakland	0 13	38 9	0 78	23 0	61 100
USCGC WOODRUSH (WLB 407)	NODZ	Seattle	0	5	3	1	9
USNS ALGOL	NAMW	Jacksonville	0	0	0	1	1
USNS APACHE (T-ATF 172)	NIGP	Norfolk	40	20	14	39	113
USNS BOWDITCH	NWSW	New Orleans	0	0	51	53	104
USNS CAPELLA	NBXO	Jacksonville	0	0	23	0	23
USNS DENEBOLA	NDSP	Newark	0	0	8	0	8
USNS GUS W. DARNELL	KCDK	Houston	13	4	6	46	69
USNS HAYES	NRLW	Jacksonville	0	0	109	0	109
USNS HENSON	NENB	New Orleans	48	0	0	0	48
USNS JOHN MCDONNELL (T-A	NJMD	New Orleans	0	93	20	0	113
USNS LARAMIE T-AO 203	NLAR	New Orleans	0	2	0	0	2
USNS PATHFINDER T-AGS 60	NGKK	New Orleans	0	0	86	57	143
USNS PATUXENT	NPCZ	New Orleans	63	120	72	48	303
USNS PECOS	NPEC	Oakland	0	504	11	0	515

VOS Cooperative Ship Reports

Continued from Page 83

USNS SATURN T-AFS-10NADHUSNS SIOUXNIOVUSNS SIRUS (T-AFS 8)NPGAUSNS SIRUS (T-AFS 8)NPGAUSNS STIPPECANOE (TAO-199NTIPUSNS SUROUX (T-AO 202)NYUKUSNS YUKON (T-AO 202)NYUKVASILTY BURKHANOVUZHCVEGA9VJSVENUS DIAMOND9VRRVENUS DIAMOND9VRRVENA ACORDE3EAG4VICTORIAGBBAVIRGINIA3EBW4VISAYAN GLORY3EH17VIVALACU2WALTER J. MCCARTHYWXU3434WASHINGTON HIGHWAYJKHHWASHINGTON SENATORDEAZWAVELETDVDJWECOMAWSD7079WESTERN BRIDGEC6IQ9WESTWARDWZL8190WESTWARDWZL8190WESTWARDWZL8190WESTWOOD ABLINDAC6CE7WESTWOOD BELINDAC6CE7WESTWOOD JAGOC6CW9WESTWOOD JAGOC6CW9WESTWOOD JAGOC6CW9WESTWOOD JAGOC6CW9WESTWOOD JAGOC6CW9WULLIAM E. CRAINELOR2WILLIAM E. CRAINELOR2WILLIAM E. MUSSMAND5OEWOLVERINEWAFBZIM ADIALA4XGRZIM ADIALA4XGRZIM ADRIATIC4XFBZIM ADRIATIC4XFDZIM ADRIATIC4XFDZIM ADRIATIC4XFDZIM ADRIATIC4XFDZIM ADRIATIC4XFDZIM ADRIATIC4XFDZIM ADRIATIC	Norfolk Oakland Norfolk New Orleans New Orleans Seattle Houston Houston Seattle Miami Seattle Seattle Seattle Long Beach Seattle Baltimore Long Beach Seattle Baltimore Long Beach Seattle Seattle Seattle Seattle Seattle Seattle Seattle Seattle Seattle Seattle Seattle Seattle Seattle Seattle Seattle Seattle Seattle Seattle Seattle Seattle Seattle Seattle Seattle Seattle Seattle Seattle Seattle Seattle Seattle Seattle Seattle Seattle Seattle Seattle Seattle Seattle Seattle Seattle Seattle Seattle Seattle Seattle Seattle Seattle Seattle Seattle Seattle Seattle Seattle Seattle Seattle Seattle Seattle Seattle Seattle Seattle Seattle Seattle Seattle Seattle Seattle Seattle Seattle Seattle Seattle Seattle Seattle Seattle Seattle Seattle Seattle Seattle Seattle Seattle Seattle Seattle Seattle Seattle Seattle Seattle Seattle Seattle Seattle Seattle Seattle Seattle Seattle Seattle Seattle Seattle Seattle Seattle Seattle Seattle Seattle Seattle Seattle Seattle Seattle Seattle Seattle Seattle Seattle Seattle Seattle Seattle Seattle Seattle Seattle Seattle Seattle Seattle Seattle Seattle Seattle Seattle Seattle Seattle Seattle Seattle Seattle Seattle Seattle Seattle Seattle Seattle Seattle Seattle Seattle Seattle Seattle Seattle Seattle Seattle Seattle Seattle Seattle Seattle Seattle Seattle Seattle Seattle Seattle Seattle Seattle Seattle Seattle Seattle Seattle Seattle Seattle Seattle Seattle Seattle Seattle Seattle Seattle Seattle Seattle Seattle Seattle Seattle Seattle Seattle Seattle Seattle Seattle Seattle Seattle Seattle Seattle Seattle Seattle Seattle Seattle Seattle Seattle Seattle Seattle Seattle Seattle Seattle Seattle Seattle Seattle Seattle Seattle Seattle Seattle Seattle Seattle Seattle Seattle Seattle Seattle Seattle Seattle Seattle Seattle Seattle Seattle Seattle Seattle Seattle Seattle Seattle Seattle Seattle Seattle Seattle Seattle Seattle Seattle Seattle Seattle Seattle Seattle Seattle Seattle Seattle Seattle Seattle Seattle Seattle Seattle Seattle Seattle Seattle Seattle Seattle Seattle Seattle Seattle Sea	$\begin{array}{c} 48\\ 202\\ 0\\ 72\\ 0\\ 0\\ 27\\ 12\\ 39\\ 0\\ 8\\ 7\\ 114\\ 0\\ 0\\ 0\\ 38\\ 0\\ 0\\ 0\\ 90\\ 0\\ 0\\ 28\\ 95\\ 74\\ 44\\ 60\\ 63\\ 42\\ 64\\ 0\\ 3\\ 0\\ 66\end{array}$	$\begin{array}{c} 34\\ 0\\ 24\\ 69\\ 0\\ 10\\ 0\\ 15\\ 42\\ 0\\ 285\\ 22\\ 102\\ 28\\ 63\\ 21\\ 15\\ 0\\ 0\\ 84\\ 0\\ 63\\ 0\\ 141\\ 52\\ 48\\ 26\\ 35\\ 127\\ 21\\ 6\\ 38\end{array}$	$\begin{array}{c} 43\\ 0\\ 48\\ 50\\ 0\\ 247\\ 0\\ 31\\ 36\\ 13\\ 0\\ 16\\ 74\\ 135\\ 61\\ 33\\ 45\\ 36\\ 0\\ 89\\ 0\\ 0\\ 0\\ 144\\ 29\\ 55\\ 15\\ 58\\ 61\\ 16\\ 23\\ \end{array}$	$\begin{array}{c} 60\\ 0\\ 48\\ 33\\ 263\\ 45\\ 0\\ 12\\ 32\\ 0\\ 112\\ 5\\ 162\\ 0\\ 110\\ 22\\ 61\\ 55\\ 13\\ 62\\ 75\\ 24\\ 24\\ 86\\ 48\\ 61\\ 5\\ 53\\ 55\\ 32\\ \end{array}$	185 202 120 224 263 302 27 70 149 13 304 452 163 234 76 159 91 13 325 75 87 52 466 203 208 106 209 285 133
JSNS SIRIUS (T-AFS 8)NPGAJSNS SUMNERNZAUJSNS SUMNERNTIPJSNS SUMNERNIDRJSNS VANGUARD TAG 194NIDRJSNS YUKON (T-AO 202)NYUK/ASILTY BURKHANOVUZHC/EGA9VJS/ERNS DIAMOND9VRR/ERA ACORDE3EAG4/ICTORIAGBBA/ICTORIAGBBA/IRGINIA3EBW4/ICTORIAGBBA/IRAYAN GLORY3EH17/IVALACU2VALTER J. MCCARTHYWXU3434VASHINGTON HIGHWAYJKHHVASHINGTON SENATORDEAZVAVELETDVDJVESTERN BRIDGEC6J99VESTERN BRIDGEC6J99VESTERN BRIDGEC6O99VESTWARDWZL8190VESTWARD VENTUREKHBVESTWOOD ANETTEDVDMVESTWOOD FUIIS6BRVESTWOOD FUIIS6BRVESTWOOD FUIIS6BRVESTWOOD JAGOC6CW9VESTWOOD JAGOC6CW9VESTWOOD JAGAYCUYVULLAM E. CRAINELOR2VILLIAM E. CRAINELOR2VILLIAM E. CRAINELOR2VILLIAM E. CRAINSCIZUCATANXCUYVUCVERINEWZC4518VOLVERINEWZC4518ZUCATANXCUYZUM ANALANEDVPVVULLAM E. CRAINELOUSZIM ANALANEDVESZUCATANXCUYZUCATANXCUYZUCATANXCUYZUN ANALAN <td< td=""><td>Norfolk New Orleans New Orleans Seattle Houston Houston Seattle Miami Seattle Seattle Seattle Long Beach Seattle Baltimore Long Beach Miami Seattle Seattle Seattle Seattle Seattle Seattle Seattle Seattle Seattle Seattle Seattle Seattle Seattle Seattle Seattle Seattle Seattle Seattle Seattle Seattle Seattle Seattle Seattle Seattle Seattle Seattle Seattle Seattle Seattle Seattle Seattle Seattle Seattle Seattle Seattle Seattle Seattle Seattle Seattle Seattle Seattle Seattle Seattle Seattle Seattle Seattle Seattle Seattle Seattle Seattle Seattle Seattle Seattle Seattle Seattle Seattle Seattle Seattle Seattle Seattle Seattle Seattle Seattle Seattle Seattle Seattle Seattle Seattle Seattle Seattle Seattle Seattle Seattle Seattle Seattle Seattle Seattle Seattle Seattle Seattle Seattle Seattle Seattle Seattle Seattle Seattle Seattle Seattle Seattle Seattle Seattle Seattle Seattle Seattle Seattle Seattle Seattle Seattle Seattle Seattle Seattle Seattle Seattle Seattle Seattle Seattle Seattle Seattle Seattle Seattle Seattle Seattle Seattle Seattle Seattle Seattle Seattle Seattle Seattle Seattle Seattle Seattle Seattle Seattle Seattle Seattle Seattle Seattle Seattle Seattle Seattle Seattle Seattle Seattle Seattle Seattle Seattle Seattle Seattle Seattle Seattle Seattle Seattle Seattle Seattle Seattle Seattle Seattle Seattle Seattle Seattle Seattle Seattle Seattle Seattle Seattle Seattle Seattle Seattle Seattle Seattle Seattle Seattle Seattle Seattle Seattle Seattle Seattle Seattle Seattle Seattle Seattle Seattle Seattle Seattle Seattle Seattle Seattle Seattle Seattle Seattle Seattle Seattle Seattle Seattle Seattle Seattle Seattle Seattle Seattle Seattle Seattle Seattle Seattle Seattle Seattle Seattle Seattle Seattle Seattle Seattle Seattle Seattle Seattle Seattle Seattle Seattle Seattle Seattle Seattle Seattle Seattle Seattle Seattle Seattle Seattle Seattle Seattle Seattle Seattle Seattle Seattle Seattle Seattle Seattle Seattle Seattle Seattle Seattle Seattle Seattle Seattle Seattle Seattle Seattle Seattle Seattle Seattle Se</td><td>$\begin{array}{c} 0\\ 72\\ 0\\ 0\\ 27\\ 12\\ 39\\ 0\\ 8\\ 7\\ 114\\ 0\\ 0\\ 0\\ 38\\ 0\\ 0\\ 0\\ 38\\ 0\\ 0\\ 0\\ 90\\ 0\\ 0\\ 28\\ 95\\ 74\\ 44\\ 60\\ 63\\ 42\\ 64\\ 0\\ 3\\ 0\\ \end{array}$</td><td>$\begin{array}{c} 24\\ 69\\ 0\\ 10\\ 0\\ 15\\ 42\\ 0\\ 285\\ 22\\ 102\\ 28\\ 63\\ 21\\ 15\\ 0\\ 0\\ 84\\ 0\\ 63\\ 0\\ 141\\ 52\\ 48\\ 26\\ 35\\ 127\\ 21\\ 6\end{array}$</td><td>$\begin{array}{c} 48\\ 50\\ 0\\ 247\\ 0\\ 31\\ 36\\ 13\\ 0\\ 16\\ 74\\ 135\\ 61\\ 33\\ 45\\ 36\\ 0\\ 89\\ 0\\ 0\\ 0\\ 89\\ 0\\ 0\\ 0\\ 144\\ 29\\ 55\\ 15\\ 58\\ 61\\ 16\\ \end{array}$</td><td>$\begin{array}{c} 48\\ 33\\ 263\\ 45\\ 0\\ 12\\ 32\\ 0\\ 111\\ 5\\ 162\\ 0\\ 110\\ 22\\ 61\\ 55\\ 13\\ 62\\ 75\\ 24\\ 24\\ 86\\ 48\\ 61\\ 5\\ 53\\ 55\\ 32\end{array}$</td><td>$\begin{array}{c} 120\\ 224\\ 263\\ 302\\ 27\\ 70\\ 149\\ 13\\ 304\\ 50\\ 452\\ 163\\ 234\\ 76\\ 159\\ 91\\ 13\\ 325\\ 75\\ 87\\ 75\\ 22\\ 466\\ 203\\ 208\\ 106\\ 209\\ 285\\ \end{array}$</td></td<>	Norfolk New Orleans New Orleans Seattle Houston Houston Seattle Miami Seattle Seattle Seattle Long Beach Seattle Baltimore Long Beach Miami Seattle Seattle Seattle Seattle Seattle Seattle Seattle Seattle Seattle Seattle Seattle Seattle Seattle Seattle Seattle Seattle Seattle Seattle Seattle Seattle Seattle Seattle Seattle Seattle Seattle Seattle Seattle Seattle Seattle Seattle Seattle Seattle Seattle Seattle Seattle Seattle Seattle Seattle Seattle Seattle Seattle Seattle Seattle Seattle Seattle Seattle Seattle Seattle Seattle Seattle Seattle Seattle Seattle Seattle Seattle Seattle Seattle Seattle Seattle Seattle Seattle Seattle Seattle Seattle Seattle Seattle Seattle Seattle Seattle Seattle Seattle Seattle Seattle Seattle Seattle Seattle Seattle Seattle Seattle Seattle Seattle Seattle Seattle Seattle Seattle Seattle Seattle Seattle Seattle Seattle Seattle Seattle Seattle Seattle Seattle Seattle Seattle Seattle Seattle Seattle Seattle Seattle Seattle Seattle Seattle Seattle Seattle Seattle Seattle Seattle Seattle Seattle Seattle Seattle Seattle Seattle Seattle Seattle Seattle Seattle Seattle Seattle Seattle Seattle Seattle Seattle Seattle Seattle Seattle Seattle Seattle Seattle Seattle Seattle Seattle Seattle Seattle Seattle Seattle Seattle Seattle Seattle Seattle Seattle Seattle Seattle Seattle Seattle Seattle Seattle Seattle Seattle Seattle Seattle Seattle Seattle Seattle Seattle Seattle Seattle Seattle Seattle Seattle Seattle Seattle Seattle Seattle Seattle Seattle Seattle Seattle Seattle Seattle Seattle Seattle Seattle Seattle Seattle Seattle Seattle Seattle Seattle Seattle Seattle Seattle Seattle Seattle Seattle Seattle Seattle Seattle Seattle Seattle Seattle Seattle Seattle Seattle Seattle Seattle Seattle Seattle Seattle Seattle Seattle Seattle Seattle Seattle Seattle Seattle Seattle Seattle Seattle Seattle Seattle Seattle Seattle Seattle Seattle Seattle Seattle Seattle Seattle Seattle Seattle Seattle Seattle Seattle Seattle Seattle Seattle Seattle Seattle Seattle Seattle Seattle Seattle Seattle Seattle Se	$\begin{array}{c} 0\\ 72\\ 0\\ 0\\ 27\\ 12\\ 39\\ 0\\ 8\\ 7\\ 114\\ 0\\ 0\\ 0\\ 38\\ 0\\ 0\\ 0\\ 38\\ 0\\ 0\\ 0\\ 90\\ 0\\ 0\\ 28\\ 95\\ 74\\ 44\\ 60\\ 63\\ 42\\ 64\\ 0\\ 3\\ 0\\ \end{array}$	$\begin{array}{c} 24\\ 69\\ 0\\ 10\\ 0\\ 15\\ 42\\ 0\\ 285\\ 22\\ 102\\ 28\\ 63\\ 21\\ 15\\ 0\\ 0\\ 84\\ 0\\ 63\\ 0\\ 141\\ 52\\ 48\\ 26\\ 35\\ 127\\ 21\\ 6\end{array}$	$\begin{array}{c} 48\\ 50\\ 0\\ 247\\ 0\\ 31\\ 36\\ 13\\ 0\\ 16\\ 74\\ 135\\ 61\\ 33\\ 45\\ 36\\ 0\\ 89\\ 0\\ 0\\ 0\\ 89\\ 0\\ 0\\ 0\\ 144\\ 29\\ 55\\ 15\\ 58\\ 61\\ 16\\ \end{array}$	$\begin{array}{c} 48\\ 33\\ 263\\ 45\\ 0\\ 12\\ 32\\ 0\\ 111\\ 5\\ 162\\ 0\\ 110\\ 22\\ 61\\ 55\\ 13\\ 62\\ 75\\ 24\\ 24\\ 86\\ 48\\ 61\\ 5\\ 53\\ 55\\ 32\end{array}$	$\begin{array}{c} 120\\ 224\\ 263\\ 302\\ 27\\ 70\\ 149\\ 13\\ 304\\ 50\\ 452\\ 163\\ 234\\ 76\\ 159\\ 91\\ 13\\ 325\\ 75\\ 87\\ 75\\ 22\\ 466\\ 203\\ 208\\ 106\\ 209\\ 285\\ \end{array}$
SNS SUMNERNZAUSNS SIPPECANOE (TAO-199NTIPSNS VANGUARD TAG 194NIDRSNS VANGUARD TAG 194NIDRSNS VANGUARD TAG 194NIDRSNS YUKON (T-AO 202)NYUKASILTY BURKHANOVUZHCEGA9VJSENUS DIAMOND9VRRERA ACORDE3EAG4ICTORIAGBBAIRGINIA3EBW4ISAYAN GLORY3EH17IVALACU2ALTER J. MCCARTHYWXU3434ASHINGTON HIGHWAYJKHHASHINGTON SENATORDEAZAVELETDVDJECOMAWSD7079ESTERN BRIDGEC6JQ9ESTERN LIONA8BNESTWARDWZL8190ESTWARD VENTUREKHIBESTWOOD ANETTEDVDMESTWOOD ANETTEDVDMESTWOOD FLUIS6BRESTWOOD HALLAS6BOESTWOOD HALLAS6BOESTWOOD HALLAS6BOESTWOOD MARIANNEDVPVILLIAM E. CRAINELOR2ILLIAM E. MUSSMAND50EOLVERINEWZC4518UCATANXCUYURIY OSTROVSKIYUAGJAGREB EXPRESS9HPL3ENTHELOU5M ADRIATIC4XFDM ADRIATIC4XFDM ADRIATIC4XFDM ADRIATIC4XFDM ADRIATIC4XFDM ADRIATIC4XFNM IBERIA4XFPM IBERIA4XFPM IBERIA4XFPM IBERIA4XFP<	New Orleans New Orleans New Orleans Seattle Houston Houston Seattle Miami Seattle Seattle Seattle Norfolk Cleveland Seattle Long Beach Seattle Baltimore Long Beach Miami Seattle Seattle Seattle Seattle Seattle Seattle Seattle Seattle Seattle Seattle Seattle Seattle Seattle Seattle Seattle Seattle Seattle Seattle Seattle Seattle Seattle Seattle Seattle Seattle Seattle Seattle Seattle Seattle Seattle Seattle Seattle Seattle Seattle Seattle Seattle Seattle Seattle Seattle Seattle Seattle Seattle Seattle Seattle Seattle Seattle Seattle Seattle Seattle Seattle Seattle Seattle Seattle Seattle Seattle Seattle Seattle Seattle Seattle Seattle Seattle Seattle Seattle Seattle Seattle Seattle Seattle Seattle Seattle Seattle Seattle Seattle Seattle Seattle Seattle Seattle Seattle Seattle Seattle Seattle Seattle Seattle Seattle Seattle Seattle Seattle Seattle Seattle Seattle Seattle Seattle Seattle Seattle Seattle Seattle Seattle Seattle Seattle Seattle Seattle Seattle Seattle Seattle Seattle Seattle Seattle Seattle Seattle Seattle Seattle Seattle Seattle Seattle Seattle Seattle Seattle Seattle Seattle Seattle Seattle Seattle Seattle Seattle Seattle Seattle Seattle Seattle Seattle Seattle Seattle Seattle Seattle Seattle Seattle Seattle Seattle Seattle Seattle Seattle Seattle Seattle Seattle Seattle Seattle Seattle Seattle Seattle Seattle Seattle Seattle Seattle Seattle Seattle Seattle Seattle Seattle Seattle Seattle Seattle Seattle Seattle Seattle Seattle Seattle Seattle Seattle Seattle Seattle Seattle Seattle Seattle Seattle Seattle Seattle Seattle Seattle Seattle Seattle Seattle Seattle Seattle Seattle Seattle Seattle Seattle Seattle Seattle Seattle Seattle Seattle Seattle Seattle Seattle Seattle Seattle Seattle Seattle Seattle Seattle Seattle Seattle Seattle Seattle Seattle Seattle Seattle Seattle Seattle Seattle Seattle Seattle Seattle Seattle Seattle Seattle Seattle Seattle Seattle Seattle Seattle Seattle Seattle Seattle Seattle Seattle Seattle Seattle Seattle Seattle Seattle Seattle Seattle Seattle Seattle Seattle Seat	$\begin{array}{c} 72\\ 0\\ 0\\ 27\\ 12\\ 39\\ 0\\ 8\\ 7\\ 114\\ 0\\ 0\\ 0\\ 38\\ 0\\ 0\\ 0\\ 38\\ 0\\ 0\\ 0\\ 0\\ 28\\ 95\\ 74\\ 44\\ 60\\ 63\\ 42\\ 64\\ 0\\ 3\\ 0\\ 0\end{array}$	$\begin{array}{c} 69\\ 0\\ 10\\ 0\\ 15\\ 42\\ 0\\ 285\\ 22\\ 102\\ 28\\ 63\\ 21\\ 15\\ 0\\ 0\\ 84\\ 0\\ 63\\ 0\\ 141\\ 52\\ 48\\ 26\\ 35\\ 127\\ 21\\ 6\end{array}$	$\begin{array}{c} 50\\ 0\\ 247\\ 0\\ 31\\ 36\\ 13\\ 0\\ 16\\ 74\\ 135\\ 61\\ 33\\ 45\\ 36\\ 0\\ 89\\ 0\\ 0\\ 0\\ 0\\ 144\\ 29\\ 55\\ 15\\ 58\\ 61\\ 16\\ \end{array}$	$\begin{array}{c} 33\\ 263\\ 45\\ 0\\ 12\\ 32\\ 0\\ 11\\ 5\\ 162\\ 0\\ 110\\ 22\\ 61\\ 55\\ 13\\ 62\\ 75\\ 24\\ 24\\ 86\\ 48\\ 61\\ 5\\ 53\\ 55\\ 32\end{array}$	224 263 302 27 700 149 13 304 452 163 234 76 159 91 1 3325 75 87 7 52 466 203 208 106 209 285
SNS TIPPECANOE (TAO-199NTIPINS VANGUARD TAG 194NIDRINS VUKON (T-AO 202)NYUKSILTY BURKHANOVUZHCIGA9VJSSILTY BURKHANOVUZHCIGA9VJSINUS DIAMOND9VRRIRA ACORDE3EAG4CTORIAGBBARGINIA3EBW4SAYAN GLORY3EHJ7VALACU2ALTER J. MCCARTHYWXU3434ASHINGTON HIGHWAYJKHHASHINGTON SENATORDEAZVAC6JQ9ESTERN BRIDGEC6JQ9ESTERN IONA8BNESTWARDWZL\$190ESTWARDWZL\$190ESTWARD VENTUREKHIBESTWOOD ALEINDAC6CE7ESTWOOD BELINDAC6GQ8ESTWOOD JAGOC6CW9ESTWOOD JAGOC6CW9ESTWOOD MARIANNEDVPVILFRED SYKESWC25932ILLIAM E. CRAINELOR2ILLIAM E. CRAINELOR2ILLIAM E. MUSSMAND5OEOLVERINEWZC4518JCATANXCUYMADRIATIC4XGRMADRIATIC4XGRMASIA4XFBMATLANTIC4XFBMATLANTIC4XFQMISRAEL4XGTMISRAEL4XGTMJAPAN4XGVMISRAEL4XGTMJAPAN4XGVMISRAEL4XGT	New Orleans Newark New Orleans Seattle Houston Seattle Miami Seattle Seattle Norfolk Cleveland Seattle Long Beach Seattle Baltimore Long Beach Miami Seattle Seattle Seattle Seattle Seattle Seattle Seattle Seattle Seattle Seattle Seattle Seattle Seattle Seattle Seattle Seattle Seattle Seattle Seattle Seattle Seattle Seattle Seattle Seattle Seattle Seattle Seattle Seattle Seattle Seattle Seattle Seattle Seattle Seattle Seattle Seattle Seattle Seattle Seattle Seattle Seattle Seattle Seattle Seattle Seattle Seattle Seattle Seattle Seattle Seattle Seattle Seattle Seattle Seattle Seattle Seattle Seattle Seattle Seattle Seattle Seattle Seattle Seattle Seattle Seattle Seattle Seattle Seattle Seattle Seattle Seattle Seattle Seattle Seattle Seattle Seattle Seattle Seattle Seattle Seattle Seattle Seattle Seattle Seattle Seattle Seattle Seattle Seattle Seattle Seattle Seattle Seattle Seattle Seattle Seattle Seattle Seattle Seattle Seattle Seattle Seattle Seattle Seattle Seattle Seattle Seattle Seattle Seattle Seattle Seattle Seattle Seattle Seattle Seattle Seattle Seattle Seattle Seattle Seattle Seattle Seattle Seattle Seattle Seattle Seattle Seattle Seattle Seattle Seattle Seattle Seattle Seattle Seattle Seattle Seattle Seattle Seattle Seattle Seattle Seattle Seattle Seattle Seattle Seattle Seattle Seattle Seattle Seattle Seattle Seattle Seattle Seattle Seattle Seattle Seattle Seattle Seattle Seattle Seattle Seattle Seattle Seattle Seattle Seattle Seattle Seattle Seattle Seattle Seattle Seattle Seattle Seattle Seattle Seattle Seattle Seattle Seattle Seattle Seattle Seattle Seattle Seattle Seattle Seattle Seattle Seattle Seattle Seattle Seattle Seattle Seattle Seattle Seattle Seattle Seattle Seattle Seattle Seattle Seattle Seattle Seattle Seattle Seattle Seattle Seattle Seattle Seattle Seattle Seattle Seattle Seattle Seattle Seattle Seattle Seattle Seattle Seattle Seattle Seattle Seattle Seattle Seattle Seattle Seattle Seattle Seattle Seattle Seattle Seattle Seattle Seattle Seattle Seattle Seattle Seattle Seattle Seattle S	$\begin{array}{c} 0\\ 0\\ 27\\ 12\\ 39\\ 0\\ 8\\ 7\\ 114\\ 0\\ 0\\ 0\\ 0\\ 38\\ 0\\ 0\\ 0\\ 38\\ 0\\ 0\\ 0\\ 0\\ 28\\ 95\\ 74\\ 44\\ 60\\ 63\\ 42\\ 64\\ 0\\ 3\\ 0\\ \end{array}$	$\begin{array}{c} 0\\ 10\\ 0\\ 15\\ 42\\ 0\\ 285\\ 22\\ 102\\ 28\\ 63\\ 21\\ 15\\ 0\\ 0\\ 84\\ 0\\ 63\\ 0\\ 141\\ 52\\ 48\\ 26\\ 35\\ 127\\ 21\\ 6\end{array}$	$\begin{array}{c} 0\\ 247\\ 0\\ 31\\ 36\\ 13\\ 0\\ 16\\ 74\\ 135\\ 61\\ 33\\ 45\\ 36\\ 0\\ 89\\ 0\\ 0\\ 0\\ 0\\ 144\\ 29\\ 55\\ 15\\ 58\\ 61\\ 16\\ \end{array}$	$\begin{array}{c} 263\\ 45\\ 0\\ 12\\ 32\\ 0\\ 11\\ 5\\ 162\\ 0\\ 110\\ 22\\ 61\\ 55\\ 13\\ 62\\ 75\\ 24\\ 24\\ 86\\ 48\\ 61\\ 5\\ 53\\ 55\\ 32\\ \end{array}$	263 302 27 700 149 13 304 50 452 163 234 76 159 91 13 325 75 87 52 466 203 208 106 209 285
SNS VANGUARD TAG 194NIDRSNS YUKON (T-AO 202)NYUKASILTY BURKHANOVUZHCEGA9VJSENUS DIAMOND9VRRERA ACORDE3EAG4(CTORIAGBBAIRGINIA3EBW4ISAYAN GLORY3EHJ7IVALACU2ALTER J. MCCARTHYWXU3434ASHINGTON HIGHWAYJKHHASHINGTON SENATORDEAZAVELETDVDJECOMAWSD7079ESTERN BRIDGEC6JQ9ESTERN BRIDGEC6JQ9ESTERN BRIDGEC6OQ8ESTWARDWZL8190ESTWOOD ANETTEDVDMESTWOOD FUJIS6BRESTWOOD FUJIS6BRESTWOOD FUJIS6BRESTWOOD JAGOC6CW9ESTWOOD JAGOC6CW9ESTWOOD JAGOC6CW9ESTWOOD JAGOCCSW9ILLIAM E. CRAINELOR2ILLIAM E. CRAINELOR2ILLIAM E. CRAINELOR2ILLIAM E. WUSSMANDSOEOUVERINEWZC4518UCATANXCUYURIY OSTROVSKIYUAGJAGREB EXPRESS9HPL3SITHHELOU5M ADRIATIC4XGRM ATLANTIC4XFBM ATLANTIC4XFRM ATLANTIC4XFRM ATLANTIC4XFRM CANADA4XFRM IBERIA4XFRM IBERIA4XFRM IBERIA4XGTMJAPAN4XGVM KEELUNG4XII	Newark New Orleans Seattle Houston Seattle Miami Seattle Seattle Norfolk Cleveland Seattle Long Beach Seattle Baltimore Long Beach Miami Seattle Seattle Seattle Seattle Seattle Seattle Seattle Seattle Seattle Seattle Seattle Seattle Seattle Seattle Seattle Seattle Seattle Seattle Seattle Seattle Seattle Seattle Seattle Seattle Seattle Seattle Seattle Seattle Seattle Seattle Seattle Seattle Seattle Seattle Seattle Seattle Seattle Seattle Seattle Seattle Seattle Seattle Seattle Seattle Seattle Seattle Seattle Seattle Seattle Seattle Seattle Seattle Seattle Seattle Seattle Seattle Seattle Seattle Seattle Seattle Seattle Seattle Seattle Seattle Seattle Seattle Seattle Seattle Seattle Seattle Seattle Seattle Seattle Seattle Seattle Seattle Seattle Seattle Seattle Seattle Seattle Seattle Seattle Seattle Seattle Seattle Seattle Seattle Seattle Seattle Seattle Seattle Seattle Seattle Seattle Seattle Seattle Seattle Seattle Seattle Seattle Seattle Seattle Seattle Seattle Seattle Seattle Seattle Seattle Seattle Seattle Seattle Seattle Seattle Seattle Seattle Seattle Seattle Seattle Seattle Seattle Seattle Seattle Seattle Seattle Seattle Seattle Seattle Seattle Seattle Seattle Seattle Seattle Seattle Seattle Seattle Seattle Seattle Seattle Seattle Seattle Seattle Seattle Seattle Seattle Seattle Seattle Seattle Seattle Seattle Seattle Seattle Seattle Seattle Seattle Seattle Seattle Seattle Seattle Seattle Seattle Seattle Seattle Seattle Seattle Seattle Seattle Seattle Seattle Seattle Seattle Seattle Seattle Seattle Seattle Seattle Seattle Seattle Seattle Seattle Seattle Seattle Seattle Seattle Seattle Seattle Seattle Seattle Seattle Seattle Seattle Seattle Seattle Seattle Seattle Seattle Seattle Seattle Seattle Seattle Seattle Seattle Seattle Seattle Seattle Seattle Seattle Seattle Seattle Seattle Seattle Seattle Seattle Seattle Seattle Seattle Seattle Seattle Seattle Seattle Seattle Seattle Seattle Seattle Seattle Seattle Seattle Seattle Seattle Seattle Seattle Seattle Seattle Seattle Seattle Seattle Seattle Seattle Seat	$\begin{array}{c} 0\\ 27\\ 12\\ 39\\ 0\\ 8\\ 7\\ 114\\ 0\\ 0\\ 0\\ 0\\ 38\\ 0\\ 0\\ 0\\ 38\\ 0\\ 0\\ 0\\ 90\\ 0\\ 0\\ 28\\ 95\\ 74\\ 44\\ 60\\ 63\\ 42\\ 64\\ 0\\ 3\\ 0\\ \end{array}$	$\begin{array}{c} 10\\ 0\\ 15\\ 42\\ 0\\ 285\\ 22\\ 102\\ 28\\ 63\\ 21\\ 15\\ 0\\ 84\\ 0\\ 63\\ 0\\ 141\\ 52\\ 48\\ 26\\ 35\\ 127\\ 21\\ 6\end{array}$	$\begin{array}{c} 247\\ 0\\ 31\\ 36\\ 13\\ 0\\ 16\\ 74\\ 135\\ 61\\ 33\\ 45\\ 36\\ 0\\ 89\\ 0\\ 0\\ 0\\ 0\\ 144\\ 29\\ 55\\ 15\\ 58\\ 61\\ 16\\ \end{array}$	$\begin{array}{c} 45\\ 0\\ 12\\ 32\\ 0\\ 111\\ 5\\ 162\\ 0\\ 110\\ 22\\ 61\\ 55\\ 13\\ 62\\ 75\\ 24\\ 24\\ 86\\ 48\\ 61\\ 5\\ 53\\ 55\\ 32\end{array}$	302 27 70 149 13 304 50 452 163 234 76 76 75 91 13 325 75 87 75 2466 203 208 106 209 285
SNS YUKON (T-AO 202)NYUKSSILTY BURKHANOVUZHCEGA9VISENUS DIAMOND9VRRERA ACORDE3EAG4(CTORIAGBBARGINIA3EBW4SAYAN GLORY3EH17IVALACU2ALTER J. MCCARTHYWXU3434ASHINGTON HIGHWAYJKHHASHINGTON SENATORDEAZAVELETDVDJECOMAWSD7079ESTERN BRIDGEC6J09ESTERN LIONA8BNESTWARDWZL8190ESTWARD VENTUREKHJBESTWOOD ANETTEDVDMESTWOOD ALLAS6BRESTWOOD FUJIS6BRESTWOOD JAGOC6CW9ESTWOOD JAGOC6CW9ESTWOOD MARIANNEDVPVILLIAM E. MUSSMANDSOEOLVERINEWZC4518JCATANXCUYURIY OSTROVSKIYUAGJVARDA4XFBM ADRIATIC4XFBM ATLANTIC4XFBM ATLANTIC4XFQM CINADA4XFQM CINADA4XFQM IBERIA4XFNM IBERIA4XFQM IBAAL4XFQM IBAAL4XGXMITALIA4XGTMJAPAN4XGVMAREL4XGVMIAACA4XGVMIAALCA4XGVMIAALANTIC4XFPMISAAL4XFPMISAAL4XFPMISAAL4XFPMISAAL4XFPMISAAL4XFPMISAAL4XFP<	New Orleans Seattle Houston Seattle Miami Seattle Seattle Seattle Seattle Long Beach Seattle Baltimore Long Beach Miami Seattle Seattle Seattle Seattle Seattle Seattle Seattle Seattle Seattle Seattle Seattle Seattle Seattle Seattle Seattle Seattle Seattle Seattle Seattle Seattle Seattle Seattle Seattle Seattle Seattle Seattle Seattle Seattle Seattle Seattle Seattle Seattle Seattle Seattle Seattle Seattle Seattle Seattle Seattle Seattle Seattle Seattle Seattle Seattle Seattle Seattle Seattle Seattle Seattle Seattle Seattle Seattle Seattle Seattle Seattle Seattle Seattle Seattle Seattle Seattle Seattle Seattle Seattle Seattle Seattle Seattle Seattle Seattle Seattle Seattle Seattle Seattle Seattle Seattle Seattle Seattle Seattle Seattle Seattle Seattle Seattle Seattle Seattle Seattle Seattle Seattle Seattle Seattle Seattle Seattle Seattle Seattle Seattle Seattle Seattle Seattle Seattle Seattle Seattle Seattle Seattle Seattle Seattle Seattle Seattle Seattle Seattle Seattle Seattle Seattle Seattle Seattle Seattle Seattle Seattle Seattle Seattle Seattle Seattle Seattle Seattle Seattle Seattle Seattle Seattle Seattle Seattle Seattle Seattle Seattle Seattle Seattle Seattle Seattle Seattle Seattle Seattle Seattle Seattle Seattle Seattle Seattle Seattle Seattle Seattle Seattle Seattle Seattle Seattle Seattle Seattle Seattle Seattle Seattle Seattle Seattle Seattle Seattle Seattle Seattle Seattle Seattle Seattle Seattle Seattle Seattle Seattle Seattle Seattle Seattle Seattle Seattle Seattle Seattle Seattle Seattle Seattle Seattle Seattle Seattle Seattle Seattle Seattle Seattle Seattle Seattle Seattle Seattle Seattle Seattle Seattle Seattle Seattle Seattle Seattle Seattle Seattle Seattle Seattle Seattle Seattle Seattle Seattle Seattle Seattle Seattle Seattle Seattle Seattle Seattle Seattle Seattle Seattle Seattle Seattle Seattle Seattle Seattle Seattle Seattle Seattle Seattle Seattle Seattle Seattle Seattle Seattle Seattle Seattle Seattle Seattle Seattle Seattle Seattle Seattle Seattle Seattle Seattle Seattle Seattle Seattl	$\begin{array}{c} 27\\ 12\\ 39\\ 0\\ 8\\ 7\\ 114\\ 0\\ 0\\ 0\\ 38\\ 0\\ 0\\ 0\\ 38\\ 0\\ 0\\ 0\\ 28\\ 95\\ 74\\ 44\\ 60\\ 63\\ 42\\ 64\\ 0\\ 3\\ 0\\ \end{array}$	$\begin{array}{c} 0\\ 15\\ 42\\ 0\\ 285\\ 22\\ 102\\ 28\\ 63\\ 21\\ 15\\ 0\\ 0\\ 84\\ 0\\ 63\\ 0\\ 141\\ 52\\ 48\\ 26\\ 35\\ 127\\ 21\\ 6\end{array}$	$\begin{array}{c} 0\\ 31\\ 36\\ 13\\ 0\\ 16\\ 74\\ 135\\ 61\\ 33\\ 45\\ 36\\ 0\\ 89\\ 0\\ 0\\ 0\\ 0\\ 144\\ 29\\ 55\\ 15\\ 58\\ 61\\ 16\\ \end{array}$	$\begin{array}{c} 0\\ 12\\ 32\\ 0\\ 11\\ 5\\ 162\\ 0\\ 110\\ 22\\ 61\\ 55\\ 13\\ 62\\ 75\\ 24\\ 24\\ 86\\ 48\\ 61\\ 5\\ 53\\ 55\\ 32\\ \end{array}$	27 70 149 13 304 50 452 163 234 76 159 91 13 325 75 87 75 52 466 203 208 106 209 285
ASILTY BURKHANOVUZHCEGA9VJSENUS DIAMOND9VRRENUS DIAMOND9VRRENUS DIAMOND9VRRICTORIAGBBAICTORIAGBBAIRGINIA3EBW4ISAYAN GLORY3EHI7IVALACU2ALTER J. MCCARTHYWXU3434ASHINGTON HIGHWAYJKHHASHINGTON SENATORDEAZAVELETDVDJECOMAWSD7079ESTERN BRIDGEC6JQ9ESTERN BRIDGEC6JQ9ESTERN DATORA8BNESTWARDWZL8190ESTWARDWZL8190ESTWARD VENTUREKHIBESTWOOD ANETTEDVDMESTWOOD CLEOC6OQ8ESTWOOD FUJIS6BRESTWOOD JAGOC6CW9ESTWOOD MARIANNEDVPVILFRED SYKESWC5932ILLIAM E. CRAINELOR2ILLIAM E. MUSSMAND5OEOLVERINEWZC4518UCATANXCUYURY OSTROVSKIYUAGJAGREB EXPRESS9HPL3SINTHELOU5M ADRIATIC4XFBM ATLANTC4XFBM ASIA4XFBM ATLANTC4XFRM IBERIA4XGRM IBERIA4XGTM IBERIA4XGTM IBERIA4XGTM JAPAN4XGVM KEELUNG4XII	Seattle Houston Seattle Miami Seattle Seattle Seattle Long Beach Seattle Baltimore Long Beach Miami Seattle Seattle Seattle Seattle Seattle Seattle Seattle Seattle Seattle Seattle Seattle Seattle Seattle Seattle Seattle Seattle Seattle Seattle Seattle Seattle Seattle Seattle Seattle Seattle Seattle Seattle Seattle Seattle Seattle Seattle Seattle Seattle Seattle Seattle Seattle Seattle Seattle Seattle Seattle Seattle Seattle Seattle Seattle Seattle Seattle Seattle Seattle Seattle Seattle Seattle Seattle Seattle Seattle Seattle Seattle Seattle Seattle Seattle Seattle Seattle Seattle Seattle Seattle Seattle Seattle Seattle Seattle Seattle Seattle Seattle Seattle Seattle Seattle Seattle Seattle Seattle Seattle Seattle Seattle Seattle Seattle Seattle Seattle Seattle Seattle Seattle Seattle Seattle Seattle Seattle Seattle Seattle Seattle Seattle Seattle Seattle Seattle Seattle Seattle Seattle Seattle Seattle Seattle Seattle Seattle Seattle Seattle Seattle Seattle Seattle Seattle Seattle Seattle Seattle Seattle Seattle Seattle Seattle Seattle Seattle Seattle Seattle Seattle Seattle Seattle Seattle Seattle Seattle Seattle Seattle Seattle Seattle Seattle Seattle Seattle Seattle Seattle Seattle Seattle Seattle Seattle Seattle Seattle Seattle Seattle Seattle Seattle Seattle Seattle Seattle Seattle Seattle Seattle Seattle Seattle Seattle Seattle Seattle Seattle Seattle Seattle Seattle Seattle Seattle Seattle Seattle Seattle Seattle Seattle Seattle Seattle Seattle Seattle Seattle Seattle Seattle Seattle Seattle Seattle Seattle Seattle Seattle Seattle Seattle Seattle Seattle Seattle Seattle Seattle Seattle Seattle Seattle Seattle Seattle Seattle Seattle Seattle Seattle Seattle Seattle Seattle Seattle Seattle Seattle Seattle Seattle Seattle Seattle Seattle Seattle Seattle Seattle Seattle Seattle Seattle Seattle Seattle Seattle Seattle Seattle Seattle Seattle Seattle Seattle Seattle Seattle Seattle Seattle Seattle Seattle Seattle Seattle Seattle Seattle Seattle Seattle Seattle Seattle Seattle Seattle Seattle Seattle Seattle Se	$ \begin{array}{c} 12\\ 39\\ 0\\ 8\\ 7\\ 114\\ 0\\ 0\\ 0\\ 0\\ 90\\ 0\\ 0\\ 28\\ 95\\ 74\\ 44\\ 60\\ 63\\ 42\\ 64\\ 0\\ 3\\ 0\\ 0\\ 0\\ 0\\ 0\\ 0\\ 0\\ 0\\ 0\\ 0\\ 0\\ 0\\ 0\\$	$ \begin{array}{c} 15\\ 42\\ 0\\ 285\\ 22\\ 102\\ 28\\ 63\\ 21\\ 15\\ 0\\ 0\\ 84\\ 0\\ 63\\ 0\\ 141\\ 52\\ 48\\ 26\\ 35\\ 127\\ 21\\ 6\\ \end{array} $	$\begin{array}{c} 31\\ 36\\ 13\\ 0\\ 16\\ 74\\ 135\\ 61\\ 33\\ 45\\ 36\\ 0\\ 89\\ 0\\ 0\\ 0\\ 0\\ 144\\ 29\\ 55\\ 15\\ 58\\ 61\\ 16\\ \end{array}$	$ \begin{array}{c} 12\\32\\0\\11\\5\\162\\0\\110\\22\\61\\55\\13\\62\\75\\24\\24\\86\\48\\61\\5\\53\\55\\32\end{array} $	70 149 13 304 50 452 163 234 76 159 91 13 325 75 87 7 52 466 203 208 106 209 285
EGA9VJSENUS DIAMOND9VRRENUS DIAMOND9VRRERA ACORDE3EAG4ICTORIAGBBAIRGINIA3EBW4ISAYAN GLORY3EHJ7IVALACU2ALTER J. MCCARTHYWXU3434ASHINGTON HIGHWAYJKHHASHINGTON SENATORDEAZAVELETDVDJECOMAWSD7079ESTERN BRIDGEC6JQ9ESTERN BRIDGEC6JQ9ESTERN LIONA8BNESTWARDWZL8190ESTWARD VENTUREKHBESTWOOD ANETTEDVDMESTWOOD FUJIS6BRESTWOOD FUJIS6BRESTWOOD FUJIS6BRESTWOOD JAGOC6CW9ESTWOOD JAGOC6CW9ESTWOOD MARIANNEDVPVILLIAM E. CRAINEJOR2ILLIAM E. MUSSMAND50EOLVERINEWZC4518UCATANXCUYURIY OSTROVSKIYUAGJAGREB EXPRESS9HPL3ENITHELOU5M ADRIATIC4XFBM ATLANTIC4XFBM ATLANTIC4XFPM CANADA4XGXM EUROPA4XGXM IBERIA4XFPM IBRIA4XFPM ISRAEL4XGVM JAPAN4XGVM KEELUNG4XII	Houston Houston Seattle Seattle Seattle Norfolk Cleveland Seattle Long Beach Seattle Baltimore Long Beach Miami Seattle Seattle Seattle Seattle Seattle Seattle Seattle Seattle Seattle Seattle Seattle Seattle Seattle Seattle Seattle Seattle Seattle Seattle Seattle Seattle Seattle Seattle Seattle Seattle Seattle Seattle Seattle Seattle Seattle Seattle Seattle Seattle Seattle Seattle Seattle Seattle Seattle Seattle Seattle Seattle Seattle Seattle Seattle Seattle Seattle Seattle Seattle Seattle Seattle Seattle Seattle Seattle Seattle Seattle Seattle Seattle Seattle Seattle Seattle Seattle Seattle Seattle Seattle Seattle Seattle Seattle Seattle Seattle Seattle Seattle Seattle Seattle Seattle Seattle Seattle Seattle Seattle Seattle Seattle Seattle Seattle Seattle Seattle Seattle Seattle Seattle Seattle Seattle Seattle Seattle Seattle Seattle Seattle Seattle Seattle Seattle Seattle Seattle Seattle Seattle Seattle Seattle Seattle Seattle Seattle Seattle Seattle Seattle Seattle Seattle Seattle Seattle Seattle Seattle Seattle Seattle Seattle Seattle Seattle Seattle Seattle Seattle Seattle Seattle Seattle Seattle Seattle Seattle Seattle Seattle Seattle Seattle Seattle Seattle Seattle Seattle Seattle Seattle Seattle Seattle Seattle Seattle Seattle Seattle Seattle Seattle Seattle Seattle Seattle Seattle Seattle Seattle Seattle Seattle Seattle Seattle Seattle Seattle Seattle Seattle Seattle Seattle Seattle Seattle Seattle Seattle Seattle Seattle Seattle Seattle Seattle Seattle Seattle Seattle Seattle Seattle Seattle Seattle Seattle Seattle Seattle Seattle Seattle Seattle Seattle Seattle Seattle Seattle Seattle Seattle Seattle Seattle Seattle Seattle Seattle Seattle Seattle Seattle Seattle Seattle Seattle Seattle Seattle Seattle Seattle Seattle Seattle Seattle Seattle Seattle Seattle Seattle Seattle Seattle Seattle Seattle Seattle Seattle Seattle Seattle Seattle Seattle Seattle Seattle Seattle Seattle Seattle Seattle Seattle Seattle Seattle Seattle Seattle Seattle Seattle Seattle Seattle Seattle Seattle Seattle Seattle Seattl	$\begin{array}{c} 39\\ 0\\ 8\\ 7\\ 114\\ 0\\ 0\\ 0\\ 0\\ 38\\ 0\\ 0\\ 0\\ 90\\ 0\\ 0\\ 0\\ 28\\ 95\\ 74\\ 44\\ 60\\ 63\\ 42\\ 64\\ 0\\ 3\\ 0\\ 0\end{array}$	$\begin{array}{c} 42\\ 0\\ 285\\ 22\\ 102\\ 28\\ 63\\ 21\\ 15\\ 0\\ 0\\ 84\\ 0\\ 63\\ 0\\ 141\\ 52\\ 48\\ 26\\ 35\\ 127\\ 21\\ 6\end{array}$	$\begin{array}{c} 36\\ 13\\ 0\\ 16\\ 74\\ 135\\ 61\\ 33\\ 45\\ 36\\ 0\\ 89\\ 0\\ 0\\ 0\\ 0\\ 0\\ 144\\ 29\\ 55\\ 15\\ 58\\ 61\\ 16\\ \end{array}$	$\begin{array}{c} 32\\ 0\\ 11\\ 5\\ 162\\ 0\\ 110\\ 22\\ 61\\ 55\\ 13\\ 62\\ 75\\ 24\\ 24\\ 86\\ 48\\ 61\\ 5\\ 53\\ 55\\ 32\end{array}$	149 13 304 50 452 234 76 159 91 13 325 75 87 52 466 203 208 106 209 285
ENUS DIAMOND9VRRERA ACORDE3EAG4ICTORIAGBBAIRGINIA3EBW4ISAYAN GLORY3EHJ7IVALACU2ALTER J. MCCARTHYWXU3434ASHINGTON HIGHWAYJKHHASHINGTON SENATORDEAZAVELETDVDJECOMAWSD7079ESTERN BRIDGEC6JQ9ESTERN LIONA8BNESTWARDWZL8190ESTWARD VENTUREKHBESTWOOD ANETTEDVDMESTWOOD FUIS6BRESTWOOD FUIS6BRESTWOOD FUIS6BRESTWOOD FUIS6BRESTWOOD JAGOC6CW9ESTWOOD JAGOC6CW9ESTWOOD MARIANNEDVPVILLIAM E. CRAINELOR2ILLIAM E. CRAINUAGJAGREB EXPRESS9HPL3SINTHELOU5M ADRIATIC4XFBM ADRIATIC4XFBM ADRIATIC4XFBM ADRIATIC4XFBM ADRIATIC4XFPM CANADA4XGXM MATLANTIC4XFPM CANADA4XGXM IBERIA4XFPM ISRAEL4XGVM JAPAN4XGVM KEELUNG4XII	Houston Seattle Miami Seattle Seattle Norfolk Cleveland Seattle Long Beach Seattle Baltimore Long Beach Miami Seattle Seattle Seattle Seattle Seattle Seattle Seattle Seattle Seattle Seattle Seattle Seattle Seattle Seattle Seattle Seattle Seattle Seattle Seattle Seattle Seattle Seattle Seattle Seattle Seattle Seattle Seattle Seattle Seattle Seattle Seattle Seattle Seattle Seattle Seattle Seattle Seattle Seattle Seattle Seattle Seattle Seattle Seattle Seattle Seattle Seattle Seattle Seattle Seattle Seattle Seattle Seattle Seattle Seattle Seattle Seattle Seattle Seattle Seattle Seattle Seattle Seattle Seattle Seattle Seattle Seattle Seattle Seattle Seattle Seattle Seattle Seattle Seattle Seattle Seattle Seattle Seattle Seattle Seattle Seattle Seattle Seattle Seattle Seattle Seattle Seattle Seattle Seattle Seattle Seattle Seattle Seattle Seattle Seattle Seattle Seattle Seattle Seattle Seattle Seattle Seattle Seattle Seattle Seattle Seattle Seattle Seattle Seattle Seattle Seattle Seattle Seattle Seattle Seattle Seattle Seattle Seattle Seattle Seattle Seattle Seattle Seattle Seattle Seattle Seattle Seattle Seattle Seattle Seattle Seattle Seattle Seattle Seattle Seattle Seattle Seattle Seattle Seattle Seattle Seattle Seattle Seattle Seattle Seattle Seattle Seattle Seattle Seattle Seattle Seattle Seattle Seattle Seattle Seattle Seattle Seattle Seattle Seattle Seattle Seattle Seattle Seattle Seattle Seattle Seattle Seattle Seattle Seattle Seattle Seattle Seattle Seattle Seattle Seattle Seattle Seattle Seattle Seattle Seattle Seattle Seattle Seattle Seattle Seattle Seattle Seattle Seattle Seattle Seattle Seattle Seattle Seattle Seattle Seattle Seattle Seattle Seattle Seattle Seattle Seattle Seattle Seattle Seattle Seattle Seattle Seattle Seattle Seattle Seattle Seattle Seattle Seattle Seattle Seattle Seattle Seattle Seattle Seattle Seattle Seattle Seattle Seattle Seattle Seattle Seattle Seattle Seattle Seattle Seattle Seattle Seattle Seattle Seattle Seattle Seattle Seattle Seattle Seattle Seattle Seattle Seattle Seattle	$\begin{array}{c} 0\\ 8\\ 7\\ 114\\ 0\\ 0\\ 0\\ 38\\ 0\\ 90\\ 0\\ 0\\ 0\\ 28\\ 95\\ 74\\ 44\\ 60\\ 63\\ 42\\ 64\\ 0\\ 3\\ 0\\ \end{array}$	$\begin{array}{c} 0\\ 285\\ 22\\ 102\\ 28\\ 63\\ 21\\ 15\\ 0\\ 0\\ 84\\ 0\\ 63\\ 0\\ 141\\ 52\\ 48\\ 26\\ 35\\ 127\\ 21\\ 6\end{array}$	$ \begin{array}{r} 13 \\ 0 \\ 16 \\ 74 \\ 135 \\ 61 \\ 33 \\ 45 \\ 36 \\ 0 \\ 0 \\ 89 \\ 0 \\ 0 \\ 0 \\ 144 \\ 29 \\ 55 \\ 15 \\ 58 \\ 61 \\ 16 \\ \end{array} $	$\begin{array}{c} 0\\ 11\\ 5\\ 162\\ 0\\ 110\\ 22\\ 61\\ 55\\ 13\\ 62\\ 75\\ 24\\ 24\\ 86\\ 48\\ 61\\ 5\\ 53\\ 55\\ 32\\ \end{array}$	13 304 50 452 163 234 76 159 91 11 3325 75 87 52 466 203 208 106 209 285
ERA ACORDE3EAG4ICTORIAGBBAIRGINIA3EBW4IRGINIA3EHJ7IVALACU2VALACU2ALTER J. MCCARTHYWXU3434ASHINGTON HIGHWAYJKHHASHINGTON SENATORDEAZAVELETDVDJ'ECOMAWSD7079'ESTERN BRIDGEC6JQ9'ESTERN BRIDGEC6JQ9'ESTWARD VENTUREKHB'ESTWARD VENTUREKHB'ESTWOOD ANETTEDVDM'ESTWOOD CLEOC6OQ8'ESTWOOD FUIS6BR'ESTWOOD FUIS6BR'ESTWOOD JAGOC6CW9'ESTWOOD MARIANNEDVPV'ILLIAM E. CRAINELOR2'ILLIAM E. MUSSMAND5OE'OLVERINEWZC4518UCATANXCUYVIRTY OSTROVSKIYUAGJ'AGREB EXPRESS9HPL3ENTTHELOU5IM ADRIATIC4XFBIM ATLANTIC4XFBIM ATLANTIC4XFBIM ATLANTIC4XFDIM ATLANTIC4XFNIM IBERIA4XFPIM IBERIA4XFPIM IBERIA4XFPIM JAPAN4XGVIM JAPAN4XGVIM KEELUNG4XII	Seattle Miami Seattle Seattle Norfolk Cleveland Seattle Long Beach Seattle Baltimore Long Beach Miami Seattle Seattle Seattle Seattle Seattle Seattle Seattle Seattle Seattle Seattle Seattle Seattle Seattle Seattle Seattle Seattle Seattle Seattle Seattle Seattle Seattle Seattle Seattle Seattle Seattle Seattle Seattle Seattle Seattle Seattle Seattle Seattle Seattle Seattle Seattle Seattle Seattle Seattle Seattle Seattle Seattle Seattle Seattle Seattle Seattle Seattle Seattle Seattle Seattle Seattle Seattle Seattle Seattle Seattle Seattle Seattle Seattle Seattle Seattle Seattle Seattle Seattle Seattle Seattle Seattle Seattle Seattle Seattle Seattle Seattle Seattle Seattle Seattle Seattle Seattle Seattle Seattle Seattle Seattle Seattle Seattle Seattle Seattle Seattle Seattle Seattle Seattle Seattle Seattle Seattle Seattle Seattle Seattle Seattle Seattle Seattle Seattle Seattle Seattle Seattle Seattle Seattle Seattle Seattle Seattle Seattle Seattle Seattle Seattle Seattle Seattle Seattle Seattle Seattle Seattle Seattle Seattle Seattle Seattle Seattle Seattle Seattle Seattle Seattle Seattle Seattle Seattle Seattle Seattle Seattle Seattle Seattle Seattle Seattle Seattle Seattle Seattle Seattle Seattle Seattle Seattle Seattle Seattle Seattle Seattle Seattle Seattle Seattle Seattle Seattle Seattle Seattle Seattle Seattle Seattle Seattle Seattle Seattle Seattle Seattle Seattle Seattle Seattle Seattle Seattle Seattle Seattle Seattle Seattle Seattle Seattle Seattle Seattle Seattle Seattle Seattle Seattle Seattle Seattle Seattle Seattle Seattle Seattle Seattle Seattle Seattle Seattle Seattle Seattle Seattle Seattle Seattle Seattle Seattle Seattle Seattle Seattle Seattle Seattle Seattle Seattle Seattle Seattle Seattle Seattle Seattle Seattle Seattle Seattle Seattle Seattle Seattle Seattle Seattle Seattle Seattle Seattle Seattle Seattle Seattle Seattle Seattle Seattle Seattle Seattle Seattle Seattle Seattle Seattle Seattle Seattle Seattle Seattle Seattle Seattle Seattle Seattle Seattle Seattle Seattle Seattle Seattle Seattle	$\begin{array}{c} 8\\ 7\\ 114\\ 0\\ 0\\ 0\\ 38\\ 0\\ 0\\ 90\\ 0\\ 0\\ 28\\ 95\\ 74\\ 44\\ 60\\ 63\\ 42\\ 64\\ 0\\ 3\\ 0\\ \end{array}$	$\begin{array}{c} 285\\ 22\\ 102\\ 28\\ 63\\ 21\\ 15\\ 0\\ 0\\ 84\\ 0\\ 63\\ 0\\ 141\\ 52\\ 48\\ 26\\ 35\\ 127\\ 21\\ 6\end{array}$	$\begin{array}{c} 0 \\ 16 \\ 74 \\ 135 \\ 61 \\ 33 \\ 45 \\ 36 \\ 0 \\ 89 \\ 0 \\ 0 \\ 0 \\ 0 \\ 0 \\ 144 \\ 29 \\ 55 \\ 15 \\ 55 \\ 15 \\ 58 \\ 61 \\ 16 \end{array}$	$ \begin{array}{c} 11\\ 5\\ 162\\ 0\\ 110\\ 22\\ 61\\ 55\\ 13\\ 62\\ 75\\ 24\\ 24\\ 86\\ 48\\ 61\\ 5\\ 53\\ 55\\ 32\\ \end{array} $	304 50 452 163 234 76 159 91 13 325 75 75 75 75 2466 203 208 106 209 285
ICTORIAGBBAIRGINIA3EBW4ISAYAN GLORY3EHJ7ISAYAN GLORY3EHJ7IVALACU2ALTER J. MCCARTHYWXU3434ASHINGTON HIGHWAYJKHHASHINGTON SENATORDEAZAVELETDVDJECOMAWSD7079ESTERN BRIDGEC6JQ9ESTERN LIONA8BNESTWARD VENTUREKHBESTWOOD ANETTEDVDMESTWOOD ALETTEDVDMESTWOOD CLEOC6OQ8ESTWOOD FUJIS6BRESTWOOD FUJIS6BRESTWOOD JAGOC6CW9ESTWOOD MARIANNEDVPVILLIAM E. CRAINELOR2ILLIAM E. CRAINSOEOUVERINEWZC4518UCATANXCUYURIY OSTROVSKIYUAGJMARIELA4XFBMATLANTIC4XIOM ADRIATIC4XGRM ATLANTIC4XFBM ATLANTIC4XFDM ATLANTIC4XFNM IBERIA4XFPM ISRAEL4XGXM JAPAN4XGVM KEELUNG4XII	Miami Seattle Seattle Norfolk Cleveland Seattle Long Beach Seattle Baltimore Long Beach Miami Seattle Seattle Seattle Seattle Seattle Seattle Seattle Seattle Seattle Seattle Seattle Seattle Seattle Seattle Seattle Seattle Seattle Seattle Seattle Seattle Seattle Seattle Seattle Seattle Seattle Seattle Seattle Seattle Seattle Seattle Seattle Seattle Seattle Seattle Seattle Seattle Seattle Seattle Seattle Seattle Seattle Seattle Seattle Seattle Seattle Seattle Seattle Seattle Seattle Seattle Seattle Seattle Seattle Seattle Seattle Seattle Seattle Seattle Seattle Seattle Seattle Seattle Seattle Seattle Seattle Seattle Seattle Seattle Seattle Seattle Seattle Seattle Seattle Seattle Seattle Seattle Seattle Seattle Seattle Seattle Seattle Seattle Seattle Seattle Seattle Seattle Seattle Seattle Seattle Seattle Seattle Seattle Seattle Seattle Seattle Seattle Seattle Seattle Seattle Seattle Seattle Seattle Seattle Seattle Seattle Seattle Seattle Seattle Seattle Seattle Seattle Seattle Seattle Seattle Seattle Seattle Seattle Seattle Seattle Seattle Seattle Seattle Seattle Seattle Seattle Seattle Seattle Seattle Seattle Seattle Seattle Seattle Seattle Seattle Seattle Seattle Seattle Seattle Seattle Seattle Seattle Seattle Seattle Seattle Seattle Seattle Seattle Seattle Seattle Seattle Seattle Seattle Seattle Seattle Seattle Seattle Seattle Seattle Seattle Seattle Seattle Seattle Seattle Seattle Seattle Seattle Seattle Seattle Seattle Seattle Seattle Seattle Seattle Seattle Seattle Seattle Seattle Seattle Seattle Seattle Seattle Seattle Seattle Seattle Seattle Seattle Seattle Seattle Seattle Seattle Seattle Seattle Seattle Seattle Seattle Seattle Seattle Seattle Seattle Seattle Seattle Seattle Seattle Seattle Seattle Seattle Seattle Seattle Seattle Seattle Seattle Seattle Seattle Seattle Seattle Seattle Seattle Seattle Seattle Seattle Seattle Seattle Seattle Seattle Seattle Seattle Seattle Seattle Seattle Seattle Seattle Seattle Seattle Seattle Seattle Seattle Seattle Seattle Seattle Seattle Seattle Seattle Seattle Seattle	$\begin{array}{c} 7\\ 114\\ 0\\ 0\\ 0\\ 38\\ 0\\ 0\\ 90\\ 0\\ 0\\ 28\\ 95\\ 74\\ 44\\ 60\\ 63\\ 42\\ 64\\ 0\\ 3\\ 0\\ \end{array}$	$\begin{array}{c} 22\\ 102\\ 28\\ 63\\ 21\\ 15\\ 0\\ 0\\ 84\\ 0\\ 63\\ 0\\ 141\\ 52\\ 48\\ 26\\ 35\\ 127\\ 21\\ 6\end{array}$	$ \begin{array}{r} 16 \\ 74 \\ 135 \\ 61 \\ 33 \\ 45 \\ 36 \\ 0 \\ 89 \\ 0 \\ 0 \\ 0 \\ 144 \\ 29 \\ 55 \\ 15 \\ 58 \\ 61 \\ 16 \\ \end{array} $	$5 \\ 162 \\ 0 \\ 110 \\ 22 \\ 61 \\ 55 \\ 13 \\ 62 \\ 75 \\ 24 \\ 24 \\ 86 \\ 48 \\ 61 \\ 5 \\ 53 \\ 55 \\ 32$	50 452 163 234 76 159 91 13 325 75 87 75 2466 203 208 106 209 285
IRGINIA3EBW4ISAYAN GLORY3EHJ7IVALACU2ALTER J. MCCARTHYWXU3434ASHINGTON HIGHWAYJKHHASHINGTON SENATORDEAZAVELETDVDJECOMAWSD7079ECOMAC6JQ9ESTERN BRIDGEC6JQ9ESTERN LIONA8BNESTWARDWZL8190ESTWARD VENTUREKHJBESTWOOD ANETTEDVDMESTWOOD BELINDAC6CE7ESTWOOD FUJIS6BRESTWOOD FUJIS6BRESTWOOD JAGOC6CW9ESTWOOD JAGOC6CW9ESTWOOD JAGOC6CW9ESTWOOD MARIANNEDVPVILFRED SYKESWC5932ILLIAM E. MUSSMAND5OEOLVERINEWZC4518UCATANXCUYURIY OSTROVSKIYUAGJAGREB EXPRESS9HPL3SINTHELOU5M ADRIATIC4XGRM ASIA4XFBM ATLANTIC4XFDM ADRIATIC4XFNM IBERIA4XFNM IBERIA4XFNM IBERIA4XGVM JAPAN4XGVM KEELUNG4XII	Seattle Seattle Norfolk Cleveland Seattle Long Beach Seattle Baltimore Long Beach Miami Seattle Seattle Seattle Seattle Seattle Seattle Seattle Seattle Seattle Seattle Seattle Seattle Seattle Seattle Seattle Seattle Seattle Seattle Seattle Seattle Seattle Seattle Seattle Seattle Seattle Seattle Seattle Seattle Seattle Seattle Seattle Seattle Seattle Seattle Seattle Seattle Seattle Seattle Seattle Seattle Seattle Seattle Seattle Seattle Seattle Seattle Seattle Seattle Seattle Seattle Seattle Seattle Seattle Seattle Seattle Seattle Seattle Seattle Seattle Seattle Seattle Seattle Seattle Seattle Seattle Seattle Seattle Seattle Seattle Seattle Seattle Seattle Seattle Seattle Seattle Seattle Seattle Seattle Seattle Seattle Seattle Seattle Seattle Seattle Seattle Seattle Seattle Seattle Seattle Seattle Seattle Seattle Seattle Seattle Seattle Seattle Seattle Seattle Seattle Seattle Seattle Seattle Seattle Seattle Seattle Seattle Seattle Seattle Seattle Seattle Seattle Seattle Seattle Seattle Seattle Seattle Seattle Seattle Seattle Seattle Seattle Seattle Seattle Seattle Seattle Seattle Seattle Seattle Seattle Seattle Seattle Seattle Seattle Seattle Seattle Seattle Seattle Seattle Seattle Seattle Seattle Seattle Seattle Seattle Seattle Seattle Seattle Seattle Seattle Seattle Seattle Seattle Seattle Seattle Seattle Seattle Seattle Seattle Seattle Seattle Seattle Seattle Seattle Seattle Seattle Seattle Seattle Seattle Seattle Seattle Seattle Seattle Seattle Seattle Seattle Seattle Seattle Seattle Seattle Seattle Seattle Seattle Seattle Seattle Seattle Seattle Seattle Seattle Seattle Seattle Seattle Seattle Seattle Seattle Seattle Seattle Seattle Seattle Seattle Seattle Seattle Seattle Seattle Seattle Seattle Seattle Seattle Seattle Seattle Seattle Seattle Seattle Seattle Seattle Seattle Seattle Seattle Seattle Seattle Seattle Seattle Seattle Seattle Seattle Seattle Seattle Seattle Seattle Seattle Seattle Seattle Seattle Seattle Seattle Seattle Seattle Seattle Seattle Seattle Seattle Seattle Seattle Seattle Seattle Seattl	$ \begin{array}{c} 114\\ 0\\ 0\\ 0\\ 38\\ 0\\ 0\\ 90\\ 0\\ 28\\ 95\\ 74\\ 44\\ 60\\ 63\\ 42\\ 64\\ 0\\ 3\\ 0\\ \end{array} $	$102 \\ 28 \\ 63 \\ 21 \\ 15 \\ 0 \\ 0 \\ 84 \\ 0 \\ 63 \\ 0 \\ 141 \\ 52 \\ 48 \\ 26 \\ 35 \\ 127 \\ 21 \\ 6 \\ $	$\begin{array}{c} 74\\ 135\\ 61\\ 33\\ 45\\ 36\\ 0\\ 89\\ 0\\ 0\\ 0\\ 0\\ 144\\ 29\\ 55\\ 15\\ 58\\ 61\\ 16\\ \end{array}$	$ \begin{array}{c} 162\\ 0\\ 110\\ 22\\ 61\\ 55\\ 13\\ 62\\ 75\\ 24\\ 24\\ 86\\ 48\\ 61\\ 5\\ 53\\ 55\\ 32\end{array} $	452 163 234 76 159 91 13 325 75 87 52 466 203 208 106 209 285
ISAYAN GLORY3EHJ7IVALACU2ALTER J. MCCARTHYWXU3434ASHINGTON HIGHWAYJKHHASHINGTON SENATORDEAZAVELETDVDJTECOMAWSD7079TESTERN BRIDGEC6lQ9TESTERN LIONA8BNTESTWARDWZL8190TESTWARD VENTUREKHJBTESTWOOD ANETTEDVDMTESTWOOD ANETTEDVDMTESTWOOD FUJIS6BRTESTWOOD FUJIS6BRTESTWOOD JAGOC6CW9TESTWOOD JAGOC6CW9TULIAM E. CRAINELOR2TILLIAM E. CRAINELOR2TULIAM E. CRAINSOEVOLVERINEWZC4518UCATANXCUYURY OSTROVSKIYUAGJAGREB EXPRESS9HPL3ENTTHELOU5IM ADRIATIC4XFBIM ADRIATIC4XFBIM ATLANTIC4XFBIM ATLANTIC4XFBIM ATLANTIC4XFRIM MARIANA4XFRIM ATLANTIC4XFNIM BERIA4XFNIM IBERIA4XFNIM IBERIA4XGVIM JAPAN4XGVIM ISRAEL4XGVIM JAPAN4XGVIM KEELUNG4XII	Seattle Norfolk Cleveland Seattle Long Beach Seattle Baltimore Long Beach Miami Seattle Seattle Seattle Seattle Seattle Seattle Seattle Seattle Seattle Seattle Seattle Seattle Seattle Seattle Seattle Seattle Seattle Seattle Seattle Seattle Seattle Seattle Seattle Seattle Seattle Seattle Seattle Seattle Seattle Seattle Seattle Seattle Seattle Seattle Seattle Seattle Seattle Seattle Seattle Seattle Seattle Seattle Seattle Seattle Seattle Seattle Seattle Seattle Seattle Seattle Seattle Seattle Seattle Seattle Seattle Seattle Seattle Seattle Seattle Seattle Seattle Seattle Seattle Seattle Seattle Seattle Seattle Seattle Seattle Seattle Seattle Seattle Seattle Seattle Seattle Seattle Seattle Seattle Seattle Seattle Seattle Seattle Seattle Seattle Seattle Seattle Seattle Seattle Seattle Seattle Seattle Seattle Seattle Seattle Seattle Seattle Seattle Seattle Seattle Seattle Seattle Seattle Seattle Seattle Seattle Seattle Seattle Seattle Seattle Seattle Seattle Seattle Seattle Seattle Seattle Seattle Seattle Seattle Seattle Seattle Seattle Seattle Seattle Seattle Seattle Seattle Seattle Seattle Seattle Seattle Seattle Seattle Seattle Seattle Seattle Seattle Seattle Seattle Seattle Seattle Seattle Seattle Seattle Seattle Seattle Seattle Seattle Seattle Seattle Seattle Seattle Seattle Seattle Seattle Seattle Seattle Seattle Seattle Seattle Seattle Seattle Seattle Seattle Seattle Seattle Seattle Seattle Seattle Seattle Seattle Seattle Seattle Seattle Seattle Seattle Seattle Seattle Seattle Seattle Seattle Seattle Seattle Seattle Seattle Seattle Seattle Seattle Seattle Seattle Seattle Seattle Seattle Seattle Seattle Seattle Seattle Seattle Seattle Seattle Seattle Seattle Seattle Seattle Seattle Seattle Seattle Seattle Seattle Seattle Seattle Seattle Seattle Seattle Seattle Seattle Seattle Seattle Seattle Seattle Seattle Seattle Seattle Seattle Seattle Seattle Seattle Seattle Seattle Seattle Seattle Seattle Seattle Seattle Seattle Seattle Seattle Seattle Seattle Seattle Seattle Seattle Seattle Seattle Seattle Seattle Seattl	$\begin{array}{c} 0\\ 0\\ 0\\ 38\\ 0\\ 0\\ 90\\ 0\\ 0\\ 28\\ 95\\ 74\\ 44\\ 60\\ 63\\ 42\\ 64\\ 0\\ 3\\ 0\\ \end{array}$	$\begin{array}{c} 28\\ 63\\ 21\\ 15\\ 0\\ 0\\ 84\\ 0\\ 63\\ 0\\ 141\\ 52\\ 48\\ 26\\ 35\\ 127\\ 21\\ 6\end{array}$	$ \begin{array}{r} 135 \\ 61 \\ 33 \\ 45 \\ 36 \\ 0 \\ 89 \\ 0 \\ 0 \\ 0 \\ 144 \\ 29 \\ 55 \\ 15 \\ 58 \\ 61 \\ 16 \\ \end{array} $	$\begin{array}{c} 0\\ 110\\ 22\\ 61\\ 55\\ 13\\ 62\\ 75\\ 24\\ 24\\ 86\\ 48\\ 61\\ 5\\ 53\\ 55\\ 32\\ \end{array}$	163 234 76 159 91 13 325 75 87 52 466 203 208 106 209 285
IVALACU2ALTER J. MCCARTHYWXU3434ASHINGTON HIGHWAYJKHHASHINGTON SENATORDEAZAVELETDVDJECOMAWSD7079ESTERN BRIDGEC6JQ9ESTERN BRIDGEC6JQ9ESTERN LIONA8BNESTWARDWZL8190ESTWARD VENTUREKHIBESTWOOD ANETTEDVDMESTWOOD GLEINDAC6CE7ESTWOOD FUJIS6BRESTWOOD FUJIS6BRESTWOOD FUJIS6BRESTWOOD JAGOC6CW9ESTWOOD MARIANNEDVPVILLIAM E. CRAINELOR2ILLIAM E. MUSSMAND5OEOLVERINEWZC4518UCATANXCUYURIY OSTROVSKIYUAGJMARIANICA4XGRM ASIA4XFBM ATLANTIC4XIOM AARIAA4XFBM ATLANTIC4XFDM ASIA4XFQM IBERIA4XGXM IBERIA4XGYM JAPAN4XGVM KEELUNG4XII	Norfolk Cleveland Seattle Long Beach Seattle Baltimore Long Beach Miami Seattle Seattle Seattle Seattle Seattle Seattle Seattle Seattle Seattle Seattle Seattle Seattle Seattle Seattle Seattle Seattle Seattle Seattle Seattle Seattle Seattle Seattle Seattle Seattle Seattle Seattle Seattle Seattle Seattle Seattle Seattle Seattle Seattle Seattle Seattle Seattle Seattle Seattle Seattle Seattle Seattle Seattle Seattle Seattle Seattle Seattle Seattle Seattle Seattle Seattle Seattle Seattle Seattle Seattle Seattle Seattle Seattle Seattle Seattle Seattle Seattle Seattle Seattle Seattle Seattle Seattle Seattle Seattle Seattle Seattle Seattle Seattle Seattle Seattle Seattle Seattle Seattle Seattle Seattle Seattle Seattle Seattle Seattle Seattle Seattle Seattle Seattle Seattle Seattle Seattle Seattle Seattle Seattle Seattle Seattle Seattle Seattle Seattle Seattle Seattle Seattle Seattle Seattle Seattle Seattle Seattle Seattle Seattle Seattle Seattle Seattle Seattle Seattle Seattle Seattle Seattle Seattle Seattle Seattle Seattle Seattle Seattle Seattle Seattle Seattle Seattle Seattle Seattle Seattle Seattle Seattle Seattle Seattle Seattle Seattle Seattle Seattle Seattle Seattle Seattle Seattle Seattle Seattle Seattle Seattle Seattle Seattle Seattle Seattle Seattle Seattle Seattle Seattle Seattle Seattle Seattle Seattle Seattle Seattle Seattle Seattle Seattle Seattle Seattle Seattle Seattle Seattle Seattle Seattle Seattle Seattle Seattle Seattle Seattle Seattle Seattle Seattle Seattle Seattle Seattle Seattle Seattle Seattle Seattle Seattle Seattle Seattle Seattle Seattle Seattle Seattle Seattle Seattle Seattle Seattle Seattle Seattle Seattle Seattle Seattle Seattle Seattle Seattle Seattle Seattle Seattle Seattle Seattle Seattle Seattle Seattle Seattle Seattle Seattle Seattle Seattle Seattle Seattle Seattle Seattle Seattle Seattle Seattle Seattle Seattle Seattle Seattle Seattle Seattle Seattle Seattle Seattle Seattle Seattle Seattle Seattle Seattle Seattle Seattle Seattle Seattle Seattle Seattle Seattle Seattle Seattle Seattl	$\begin{array}{c} 0\\ 0\\ 38\\ 0\\ 0\\ 90\\ 0\\ 0\\ 28\\ 95\\ 74\\ 44\\ 60\\ 63\\ 42\\ 64\\ 0\\ 3\\ 0\\ \end{array}$	$\begin{array}{c} 63\\ 21\\ 15\\ 0\\ 0\\ 84\\ 0\\ 63\\ 0\\ 141\\ 52\\ 48\\ 26\\ 35\\ 127\\ 21\\ 6\end{array}$	$\begin{array}{c} 61\\ 33\\ 45\\ 36\\ 0\\ 89\\ 0\\ 0\\ 0\\ 144\\ 29\\ 55\\ 15\\ 58\\ 61\\ 16\\ \end{array}$	110 22 61 55 13 62 75 24 24 86 48 61 5 53 55 32	234 76 159 91 13 325 75 87 52 466 203 208 106 209 285
ALTER J. MCCARTHYWXU3434ASHINGTON HIGHWAYJKHHASHINGTON SENATORDEAZAVELETDVDJECOMAWSD7079ESTERN BRIDGEC6JQ9ESTERN BRIDGEC6JQ9ESTERN LIONA8BNESTWARDWZL8190ESTWARD VENTUREKHJBESTWOOD ANETTEDVDMESTWOOD BELINDAC6CE7ESTWOOD CLEOC60Q8ESTWOOD FUJIS6BRESTWOOD JAGOC6CW9ESTWOOD JAGOC6CW9ESTWOOD MARIANNEDVPVILFRED SYKESWC5932ILLIAM E. CRAINELOR2ILLIAM E. MUSSMAND50EOLVERINEWZC4518UCATANXCUYURIY OSTROVSKIYUAGJAGRE EXPRESS9HPL3ENITHELOU5M ADRIATIC4XGRM ASIA4XFBM ATLANTIC4XFDM ASIA4XFRM IBERIA4XFNM IBERIA4XFNM IBERIA4XGVM JAPAN4XGVM KEELUNG4XII	Cleveland Seattle Long Beach Seattle Baltimore Long Beach Miami Seattle Seattle Seattle Seattle Seattle Seattle Seattle Seattle Seattle Seattle Seattle Seattle Seattle Seattle Seattle Seattle Seattle Seattle Seattle Seattle Seattle Seattle Seattle Seattle Seattle Seattle Seattle Seattle Seattle Seattle Seattle Seattle Seattle Seattle Seattle Seattle Seattle Seattle Seattle Seattle Seattle Seattle Seattle Seattle Seattle Seattle Seattle Seattle Seattle Seattle Seattle Seattle Seattle Seattle Seattle Seattle Seattle Seattle Seattle Seattle Seattle Seattle Seattle Seattle Seattle Seattle Seattle Seattle Seattle Seattle Seattle Seattle Seattle Seattle Seattle Seattle Seattle Seattle Seattle Seattle Seattle Seattle Seattle Seattle Seattle Seattle Seattle Seattle Seattle Seattle Seattle Seattle Seattle Seattle Seattle Seattle Seattle Seattle Seattle Seattle Seattle Seattle Seattle Seattle Seattle Seattle Seattle Seattle Seattle Seattle Seattle Seattle Seattle Seattle Seattle Seattle Seattle Seattle Seattle Seattle Seattle Seattle Seattle Seattle Seattle Seattle Seattle Seattle Seattle Seattle Seattle Seattle Seattle Seattle Seattle Seattle Seattle Seattle Seattle Seattle Seattle Seattle Seattle Seattle Seattle Seattle Seattle Seattle Seattle Seattle Seattle Seattle Seattle Seattle Seattle Seattle Seattle Seattle Seattle Seattle Seattle Seattle Seattle Seattle Seattle Seattle Seattle Seattle Seattle Seattle Seattle Seattle Seattle Seattle Seattle Seattle Seattle Seattle Seattle Seattle Seattle Seattle Seattle Seattle Seattle Seattle Seattle Seattle Seattle Seattle Seattle Seattle Seattle Seattle Seattle Seattle Seattle Seattle Seattle Seattle Seattle Seattle Seattle Seattle Seattle Seattle Seattle Seattle Seattle Seattle Seattle Seattle Seattle Seattle Seattle Seattle Seattle Seattle Seattle Seattle Seattle Seattle Seattle Seattle Seattle Seattle Seattle Seattle Seattle Seattle Seattle Seattle Seattle Seattle Seattle Seattle Seattle Seattle Seattle Seattle Seattle Seattle Seattle Seattle Seattle Seattle Seattle Seattl	$\begin{array}{c} 0\\ 38\\ 0\\ 0\\ 90\\ 0\\ 0\\ 28\\ 95\\ 74\\ 44\\ 60\\ 63\\ 42\\ 64\\ 0\\ 3\\ 0\\ \end{array}$	$21 \\ 15 \\ 0 \\ 84 \\ 0 \\ 63 \\ 0 \\ 141 \\ 52 \\ 48 \\ 26 \\ 35 \\ 127 \\ 21 \\ 6$	$\begin{array}{c} 33\\ 45\\ 36\\ 0\\ 89\\ 0\\ 0\\ 0\\ 144\\ 29\\ 55\\ 15\\ 58\\ 61\\ 16\\ \end{array}$	22 61 55 13 62 75 24 24 86 48 61 5 53 55 32	76 159 91 13 325 75 87 52 466 203 208 106 209 285
ASHINGTON HIGHWAYJKHHASHINGTON SENATORDEAZAVELETDVDJ'ECOMAWSD7079'ECOMAWSD7079'ESTERN BRIDGEC61Q9'ESTERN LIONA8BN'ESTWARDWZL8190'ESTWARD VENTUREKHJB'ESTWOOD ANETTEDVDM'ESTWOOD BELINDAC6CE7'ESTWOOD GLEOC60Q8'ESTWOOD HUJIS6BR'ESTWOOD JAGOC6CW9'ESTWOOD MARIANNEDVPV'ILFRED SYKESWC5932'ILLIAM E. CRAINELOR2'ILLIAM E. MUSSMAND50E'OLVERINEWZC4518UCATANXCUYURIY OSTROVSKIYUAGJAGREB EXPRESS9HPL3ENITHELOU5IM ADRIATIC4XGRIM ASIA4XFBIM ATLANTIC4XFDIM ATLANTIC4XFNIM BERIA4XFNIM IBERIA4XFNIM IBERIA4XGXIM JAPAN4XGVIM JAPAN4XGVIM KEELUNG4XII	Seattle Long Beach Seattle Baltimore Long Beach Miami Seattle Seattle Seattle Seattle Seattle Seattle Seattle Seattle Seattle Seattle Seattle Seattle Seattle Seattle Seattle Seattle Seattle Seattle Seattle Seattle Seattle Seattle Seattle Seattle Seattle Seattle Seattle Seattle Seattle Seattle Seattle Seattle Seattle Seattle Seattle Seattle Seattle Seattle Seattle Seattle Seattle Seattle Seattle Seattle Seattle Seattle Seattle Seattle Seattle Seattle Seattle Seattle Seattle Seattle Seattle Seattle Seattle Seattle Seattle Seattle Seattle Seattle Seattle Seattle Seattle Seattle Seattle Seattle Seattle Seattle Seattle Seattle Seattle Seattle Seattle Seattle Seattle Seattle Seattle Seattle Seattle Seattle Seattle Seattle Seattle Seattle Seattle Seattle Seattle Seattle Seattle Seattle Seattle Seattle Seattle Seattle Seattle Seattle Seattle Seattle Seattle Seattle Seattle Seattle Seattle Seattle Seattle Seattle Seattle Seattle Seattle Seattle Seattle Seattle Seattle Seattle Seattle Seattle Seattle Seattle Seattle Seattle Seattle Seattle Seattle Seattle Seattle Seattle Seattle Seattle Seattle Seattle Seattle Seattle Seattle Seattle Seattle Seattle Seattle Seattle Seattle Seattle Seattle Seattle Seattle Seattle Seattle Seattle Seattle Seattle Seattle Seattle Seattle Seattle Seattle Seattle Seattle Seattle Seattle Seattle Seattle Seattle Seattle Seattle Seattle Seattle Seattle Seattle Seattle Seattle Seattle Seattle Seattle Seattle Seattle Seattle Seattle Seattle Seattle Seattle Seattle Seattle Seattle Seattle Seattle Seattle Seattle Seattle Seattle Seattle Seattle Seattle Seattle Seattle Seattle Seattle Seattle Seattle Seattle Seattle Seattle Seattle Seattle Seattle Seattle Seattle Seattle Seattle Seattle Seattle Seattle Seattle Seattle Seattle Seattle Seattle Seattle Seattle Seattle Seattle Seattle Seattle Seattle Seattle Seattle Seattle Seattle Seattle Seattle Seattle Seattle Seattle Seattle Seattle Seattle Seattle Seattle Seattle Seattle Seattle Seattle Seattle Seattle Seattle Seattle Seattle Seattle Seattle Seattle	$ \begin{array}{c} 38\\0\\0\\90\\0\\28\\95\\74\\44\\60\\63\\42\\64\\0\\3\\0\end{array} $	$ 15 \\ 0 \\ 84 \\ 0 \\ 63 \\ 0 \\ 141 \\ 52 \\ 48 \\ 26 \\ 35 \\ 127 \\ 21 \\ 6 \\ \end{cases} $	$ \begin{array}{r} 45\\ 36\\ 0\\ 89\\ 0\\ 0\\ 144\\ 29\\ 55\\ 15\\ 58\\ 61\\ 16\\ \end{array} $	61 55 13 62 75 24 24 86 48 61 5 53 55 32	159 91 13 325 75 87 52 466 203 208 106 209 285
ASHINGTON SENATORDEAZAVELETDVDJAVELETDVDJECOMAWSD7079ECOMAWSD7079ESTERN BRIDGEC6JQ9ESTERN LIONA8BNESTWARDWZL8190ESTWARD VENTUREKHJBESTWOOD ANETTEDVDMESTWOOD BELINDAC6CE7ESTWOOD FUJIS6BRESTWOOD FUJIS6BRESTWOOD JAGOC6CW9ESTWOOD JAGOC6CW9ESTWOOD MARIANNEDVPVILFRED SYKESWC5932ILLIAM E. MUSSMAND5OEOLVERINEWZC4518UCATANXCUYURIY OSTROVSKIYUAGJAGREB EXPRESS9HPL3SINTHELOU5M ADRIATIC4XFBM ATLANTIC4XFBM ATLANTIC4XFDM IBERIA4XFNM IBERIA4XFNM IBERIA4XGXM JAPAN4XGVM KEELUNG4XII	Long Beach Seattle Seattle Baltimore Long Beach Miami Seattle Seattle Seattle Seattle Seattle Seattle Seattle Seattle Seattle Seattle Seattle Seattle Seattle Seattle Seattle Seattle Seattle Seattle Seattle Seattle Seattle Seattle Seattle Seattle Seattle Seattle Seattle Seattle Seattle Seattle Seattle Seattle Seattle Seattle Seattle Seattle Seattle Seattle Seattle Seattle Seattle Seattle Seattle Seattle Seattle Seattle Seattle Seattle Seattle Seattle Seattle Seattle Seattle Seattle Seattle Seattle Seattle Seattle Seattle Seattle Seattle Seattle Seattle Seattle Seattle Seattle Seattle Seattle Seattle Seattle Seattle Seattle Seattle Seattle Seattle Seattle Seattle Seattle Seattle Seattle Seattle Seattle Seattle Seattle Seattle Seattle Seattle Seattle Seattle Seattle Seattle Seattle Seattle Seattle Seattle Seattle Seattle Seattle Seattle Seattle Seattle Seattle Seattle Seattle Seattle Seattle Seattle Seattle Seattle Seattle Seattle Seattle Seattle Seattle Seattle Seattle Seattle Seattle Seattle Seattle Seattle Seattle Seattle Seattle Seattle Seattle Seattle Seattle Seattle Seattle Seattle Seattle Seattle Seattle Seattle Seattle Seattle Seattle Seattle Seattle Seattle Seattle Seattle Seattle Seattle Seattle Seattle Seattle Seattle Seattle Seattle Seattle Seattle Seattle Seattle Seattle Seattle Seattle Seattle Seattle Seattle Seattle Seattle Seattle Seattle Seattle Seattle Seattle Seattle Seattle Seattle Seattle Seattle Seattle Seattle Seattle Seattle Seattle Seattle Seattle Seattle Seattle Seattle Seattle Seattle Seattle Seattle Seattle Seattle Seattle Seattle Seattle Seattle Seattle Seattle Seattle Seattle Seattle Seattle Seattle Seattle Seattle Seattle Seattle Seattle Seattle Seattle Seattle Seattle Seattle Seattle Seattle Seattle Seattle Seattle Seattle Seattle Seattle Seattle Seattle Seattle Seattle Seattle Seattle Seattle Seattle Seattle Seattle Seattle Seattle Seattle Seattle Seattle Seattle Seattle Seattle Seattle Seattle Seattle Seattle Seattle Seattle Seattle Seattle Seattle Seattle Seattle Seattle Seattle	$\begin{array}{c} 0\\ 0\\ 90\\ 0\\ 28\\ 95\\ 74\\ 44\\ 60\\ 63\\ 42\\ 64\\ 0\\ 3\\ 0\\ \end{array}$	$\begin{array}{c} 0 \\ 0 \\ 84 \\ 0 \\ 63 \\ 0 \\ 141 \\ 52 \\ 48 \\ 26 \\ 35 \\ 127 \\ 21 \\ 6 \end{array}$	$36 \\ 0 \\ 89 \\ 0 \\ 0 \\ 0 \\ 144 \\ 29 \\ 55 \\ 15 \\ 58 \\ 61 \\ 16 \\ 16 \\ 16 \\ 10 \\ 10 \\ 10 \\ 10$	55 13 62 75 24 24 86 48 61 5 53 55 32	91 13 325 75 87 52 466 203 208 106 209 285
AVELETDVDJECOMAWSD7079ESTERN BRIDGEC6JQ9ESTERN LIONA8BNESTWARDWZL8190ESTWARD VENTUREKHJBESTWOOD ANETTEDVDMESTWOOD BELINDAC6CE7ESTWOOD CLEOC6OQ8ESTWOOD FUJIS6BRESTWOOD JAGOC6CW9ESTWOOD MARIANNEDVPVILLIAM E. CRAINELOR2ILLIAM E. MUSSMAND5OEOLVERINEWZC4518UCATANXCUYURIY OSTROVSKIYUAGJAGREB EXPRESS9HPL3ENTHELOU5M ADRIATIC4XFBM ATLANTIC4XFRM ATLANTIC4XFRM IBERIA4XFNM IBERIA4XFPM ISRAEL4XGXM JAPAN4XGVM KEELUNG4XII	Seattle Seattle Baltimore Long Beach Miami Seattle Seattle Seattle Seattle Seattle Seattle Seattle Seattle Seattle Seattle Chicago Oakland Seattle	$\begin{array}{c} 0\\ 90\\ 0\\ 28\\ 95\\ 74\\ 44\\ 60\\ 63\\ 42\\ 64\\ 0\\ 3\\ 0\\ \end{array}$	$\begin{array}{c} 0 \\ 84 \\ 0 \\ 63 \\ 0 \\ 141 \\ 52 \\ 48 \\ 26 \\ 35 \\ 127 \\ 21 \\ 6 \end{array}$	$\begin{array}{c} 0\\ 89\\ 0\\ 0\\ 0\\ 144\\ 29\\ 55\\ 15\\ 58\\ 61\\ 16\\ \end{array}$	13 62 75 24 24 24 86 48 61 5 53 55 32	13 325 75 87 52 466 203 208 106 209 285
TECOMAWSD7079TESTERN BRIDGEC6JQ9TESTERN LIONA8BNTESTWARDWZL8190TESTWARD VENTUREKHIBTESTWOOD ANETTEDVDMTESTWOOD ANETTEDVDMTESTWOOD GELINDAC6CE7TESTWOOD CLEOC60Q8TESTWOOD FUJIS6BRTESTWOOD JAGOC6CW9TESTWOOD MARIANNEDVPVTILFRED SYKESWC5932TILLIAM E. CRAINELOR2TILLIAM E. MUSSMAND5OEOOLVERINEWZC4518UCATANXCUYURIY OSTROVSKIYUAGJAGREB EXPRESS9HPL3ENITHELOU5IM ADRIATIC4XIOIM AASIA4XFBIM AASIA4XFQIM GANADA4XFQIM GINA4XFQIM IBERIA4XFQIM IBERIA4XGXIM JAPAN4XGVIM KEELUNG4XII	Seattle Baltimore Long Beach Miami Seattle Seattle Seattle Seattle Seattle Seattle Seattle Seattle Seattle Seattle Seattle Seattle Seattle Seattle Seattle Seattle Seattle Seattle	$\begin{array}{c} 90 \\ 0 \\ 0 \\ 28 \\ 95 \\ 74 \\ 44 \\ 60 \\ 63 \\ 42 \\ 64 \\ 0 \\ 3 \\ 0 \end{array}$	84 0 63 0 141 52 48 26 35 127 21 6	89 0 0 144 29 55 15 58 61 16	62 75 24 24 86 48 61 5 53 55 32	325 75 87 52 466 203 208 106 209 285
TESTERN BRIDGEC6JQ9TESTERN LIONA8BNTESTWARDWZL8190TESTWARD VENTUREKHJBTESTWOOD ANETTEDVDMTESTWOOD BELINDAC6CE7TESTWOOD CLEOC60Q8TESTWOOD FUJIS6BRTESTWOOD HALLAS6BOTESTWOOD JAGOC6CW9TESTWOOD MARIANNEDVPVTILFRED SYKESWC5932TILLIAM E. CRAINELOR2TILLIAM E. CRAINDSOEOUVERINEWZC4518UCATANXCUYURIY OSTROVSKIYUAGJAGREB EXPRESS9HPL3ENITHELOU5IM ADRIATIC4XIOIM AASIA4XFBIM AATLANTIC4XFQIM CANADA4XFQIM IBERIA4XFNIM IBERIA4XFNIM IBERIA4XGXIM JAPAN4XGVIM JAPAN4XGVIM KEELUNG4XII	Baltimore Long Beach Miami Seattle Seattle Seattle Seattle Seattle Seattle Seattle Seattle Seattle Seattle Seattle Seattle Chicago Oakland Seattle	$\begin{array}{c} 0 \\ 0 \\ 28 \\ 95 \\ 74 \\ 44 \\ 60 \\ 63 \\ 42 \\ 64 \\ 0 \\ 3 \\ 0 \end{array}$	0 63 0 141 52 48 26 35 127 21 6	$ \begin{array}{c} 0 \\ 0 \\ 144 \\ 29 \\ 55 \\ 15 \\ 58 \\ 61 \\ 16 \\ \end{array} $	75 24 24 86 48 61 5 53 55 32	75 87 52 466 203 208 106 209 285
ESTERN LIONA8BNESTWARDWZL8190ESTWARD VENTUREKHJBESTWOOD ANETTEDVDMESTWOOD BELINDAC6CE7ESTWOOD CLEOC6OQ8ESTWOOD HUJIS6BRESTWOOD HALAS6BOESTWOOD MARIANNEDVPVILFRED SYKESWC5932ILLIAM E. CRAINELOR2UCATANXCUYURIY OSTROVSKIYUAGJAGREB EXPRESS9HPL3ENITHELOU5M ADRIATIC4XIOM ASIA4XFBM ATLANTIC4XGRM EUROPA4XFNM IBERIA4XFPM ISRAEL4XGXM JAPAN4XGVM KEELUNG4XII	Long Beach Miami Seattle Seattle Seattle Seattle Seattle Seattle Seattle Seattle Seattle Chicago Oakland Seattle	$\begin{array}{c} 0\\ 28\\ 95\\ 74\\ 44\\ 60\\ 63\\ 42\\ 64\\ 0\\ 3\\ 0\end{array}$	63 0 141 52 48 26 35 127 21 6	0 0 144 29 55 15 58 61 16	24 24 86 48 61 5 53 55 32	87 52 466 203 208 106 209 285
ESTWARDWZL8190ESTWARD VENTUREKHJBESTWOOD ANETTEDVDMESTWOOD BELINDAC6CE7ESTWOOD CLEOC6OQ8ESTWOOD FUJIS6BRESTWOOD HALLAS6BOESTWOOD JAGOC6CW9ESTWOOD MARIANNEDVPVILFRED SYKESWC5932ILLIAM E. CRAINELOR2ILLIAM E. MUSSMAND5OE'OLVERINEWZC4518UCATANXCUYURTY OSTROVSKIYUAGJAGREB EXPRESS9HPL3ENITHELOU5M ADRIATIC4XGRM ASIA4XFBM ATLANTIC4XFDM ELOPA4XFNM IBERIA4XFNM IBERIA4XGXM JAPAN4XGVM JAPAN4XGVM KEELUNG4XII	Miami Seattle Seattle Seattle Seattle Seattle Seattle Seattle Seattle Chicago Oakland Seattle	$28 \\ 95 \\ 74 \\ 44 \\ 60 \\ 63 \\ 42 \\ 64 \\ 0 \\ 3 \\ 0$	0 141 52 48 26 35 127 21 6	0 144 29 55 15 58 61 16	24 86 48 61 5 53 55 32	52 466 203 208 106 209 285
TESTWARD VENTUREKHJBTESTWOOD ANETTEDVDMTESTWOOD BELINDAC6CE7TESTWOOD CLEOC6OQ8TESTWOOD FUJIS6BRTESTWOOD JAGOC6CW9TESTWOOD MARIANNEDVPVTILFRED SYKESWC5932TILLIAM E. CRAINELOR2TILLIAM E. MUSSMAND5OEOOLVERINEWZC4518UCATANXCUYURY OSTROVSKIYUAGJAGREB EXPRESS9HPL3ENTTHELOU5IM ADRIATIC4XGRIM ASIA4XFBIM ATLANTIC4XFDIM CANADA4XGSIM BERIA4XFNIM IBERIA4XFPIM IBERIA4XGTIM JAPAN4XGVIM JAPAN4XGVIM KEELUNG4XII	Miami Seattle Seattle Seattle Seattle Seattle Seattle Seattle Seattle Chicago Oakland Seattle	95744460634264030	141 52 48 26 35 127 21 6	144 29 55 15 58 61 16	86 48 61 5 53 55 32	466 203 208 106 209 285
ESTWOOD ANETTEDVDMESTWOOD BELINDAC6CE7ESTWOOD CLEOC6OQ8ESTWOOD FUJIS6BRESTWOOD JAGOC6CW9ESTWOOD MALLAS6BOESTWOOD MARIANNEDVPVILFRED SYKESWCS932ILLIAM E. CRAINELOR2ILLIAM E. MUSSMAND5OEOLVERINEWZC4518UCATANXCUYURIY OSTROVSKIYUAGJAGREB EXPRESS9HPL3ENITHELOU5M ADRIATIC4XIOM ASIA4XFBM ATLANTIC4XFQM CANADA4XFQM EUROPA4XFNM IBERIA4XGXM JAPAN4XGVM KEELUNG4XII	Seattle Seattle Seattle Seattle Seattle Seattle Chicago Oakland Seattle	74 44 60 63 42 64 0 3 0	52 48 26 35 127 21 6	29 55 15 58 61 16	48 61 5 53 55 32	203 208 106 209 285
ESTWOOD BELINDAC6CE7ESTWOOD CLEOC60Q8ESTWOOD FUJIS6BRESTWOOD HALLAS6BOESTWOOD MARIANNEDVPVESTWOOD MARIANNEDVPVILLIAM E. CRAINELOR2ILLIAM E. CRAINDSOEOUVERINEWZC4518UCATANXCUYURIY OSTROVSKIYUAGJM ADRIATIC4XIOM AARLANTIC4XGRM ATLANTIC4XFDM CANADA4XFQM IBERIA4XFNM IBERIA4XFNM JAPAN4XGVM KEELUNG4XII	Seattle Seattle Seattle Seattle Seattle Chicago Oakland Seattle	44 60 63 42 64 0 3 0	48 26 35 127 21 6	55 15 58 61 16	61 5 53 55 32	208 106 209 285
TESTWOOD CLEOC60Q8TESTWOOD FUJIS6BRTESTWOOD HALLAS6BOTESTWOOD MARIANNEDVPVTESTWOOD MARIANNEDVPVTILLIAM E. CRAINELOR2TILLIAM E. CRAINDSOE'OLVERINEWZC4518UCATANXCUYURIY OSTROVSKIYUAGJAGREB EXPRESS9HPL3ENITHELOU5IM AARIANTIC4XGRIM AARIANTIC4XFBIM ATLANTIC4XFQIM CONPA4XFNIM ERIA4XFNIM IBERIA4XFNIM IBERIA4XGXIM ISRAEL4XGVIM JAPAN4XGVIM KEELUNG4XII	Seattle Seattle Seattle Seattle Chicago Oakland Seattle		26 35 127 21 6	15 58 61 16	5 53 55 32	106 209 285
TESTWOOD FUJIS6BRTESTWOOD FUJIS6BRTESTWOOD JAGOC6CW9TESTWOOD MARIANNEDVPVTILFRED SYKESWCS932TILLIAM E. CRAINELOR2TILLIAM E. MUSSMAND5OEYOLVERINEWZC4518UCATANXCUYURIY OSTROVSKIYUAGJAGREB EXPRESS9HPL3ENTTHELOU5IM ADRIATIC4XIOIM ASIA4XFBIM ATLANTIC4XFDIM CANADA4XFQIM ERIA4XFNIM IBERIA4XFPIM IBERIA4XGTIM JAPAN4XGVIM AKAGN4XGVIM JAPAN4XGV	Seattle Seattle Seattle Seattle Chicago Oakland Seattle	63 42 64 0 3 0	35 127 21 6	58 61 16	53 55 32	209 285
ESTWOOD FUJIS6BRESTWOOD FUJIS6BOESTWOOD JAGOC6CW9ESTWOOD MARIANNEDVPVILFRED SYKESWCS932ILLIAM E. CRAINELOR2ILLIAM E. MUSSMAND50E'OLVERINEWZC4518UCATANXCUYURTY OSTROVSKIYUAGJAGREB EXPRESS9HPL3ENITHELOU5M ADRIATIC4XIGM ASIA4XFBIM ATLANTIC4XFDM ELOOPA4XFNM IBERIA4XFPM ISRAEL4XGXM JAPAN4XGVM JAPAN4XGV	Seattle Seattle Seattle Chicago Oakland Seattle	42 64 0 3 0	127 21 6	61 16	55 32	285
TESTWOOD HALLAS6BOTESTWOOD JAGOC6CW9TESTWOOD MARIANNEDVPVTILFRED SYKESWC5932TILIAM E. CRAINELOR2TILLIAM E. MUSSMAND5OEYOLVERINEWZC4518UCATANXCUYURIY OSTROVSKIYUAGJAGREB EXPRESS9HPL3ENTTHELOU5IM ADRIATIC4XIOIM ASIA4XFBIM CANADA4XSQIM CHINA4XFQIM BERIA4XFNIM IBERIA4XGXIM JAPAN4XGVIM JAPAN4XGVIM KEELUNG4XII	Seattle Seattle Seattle Chicago Oakland Seattle	64 0 3 0	21 6	16	32	
ESTWOOD MARIANNEDVPVILFRED SYKESWC5932ILLIAM E. CRAINELOR2ILLIAM E. MUSSMAND50EOLVERINEWZC4518UCATANXCUYURIY OSTROVSKIYUAGJAGREB EXPRESS9HPL3ENITHELOU5M ADRIATIC4XIOM ASIA4XFBM CHINA4XGRM EUROPA4XFNM IBERIA4XFNMISRAEL4XGXM JAPAN4XGVM JAPAN4XGV	Seattle Chicago Oakland Seattle	0 3 0	6			133
ESTWOOD MARIANNEDVPVILFRED SYKESWC5932ILLIAM E. CRAINELOR2ILLIAM E. MUSSMAND50EOLVERINEWZC4518UCATANXCUYURIY OSTROVSKIYUAGJAGREB EXPRESS9HPL3ENITHELOU5M ADRIATIC4XIOM ASIA4XFBM CANADA4XGRM CINA4XFQM EUROPA4XFNM IBERIA4XFPMITALIA4XGXM JAPAN4XGVM JAPAN4XGV	Chicago Oakland Seattle	3 0		23		
ILLIAM E. CRAINELOR2ILLIAM E. MUSSMAND50EOLVERINEWZC4518UCATANXCUYUCATANXCUYURIY OSTROVSKIYUAGJAGREB EXPRESS9HPL3ENITHELOU5M ADRIATIC4XIOM ASIA4XFBIM ATLANTIC4XFDM CANADA4XGSM ERICA4XFNM BERIA4XFNM IBERIA4XFPM JAMAICA4XGTM JAPAN4XGVM KEELUNG4XII	Oakland Seattle	0	38		22	51
TILLIAM E. CRAINELOR2TILLIAM E. MUSSMAND50EYOLVERINEWZC4518UCATANXCUYUCATANXCUYURIY OSTROVSKIYUAGJAGREB EXPRESS9HPL3ENITHELOU5IM ADRIATIC4XGRIM ASIA4XFBIM ATLANTIC4XFDIM CANADA4XFQIM ERICA4XFNIM BERIA4XFNIM IBERIA4XFPIM ISRAEL4XGTIM JAPAN4XGVIM KEELUNG4XI	Oakland Seattle	0		46	52	139
YILLIAM E. MUSSMAND50EYOLVERINEWZC4518YOLVERINEWZC4518UCATANXCUYURIY OSTROVSKIYUAGJAGREB EXPRESS9HPL3ENITHELOU5IM ADRIATIC4XIOIM AMERICA4XGRIM ATLANTIC4XFBIM ATLANTIC4XFQIM CHNA4XFQIM EUROPA4XFNIM IBERIA4XFPIM ISRAEL4XGXIM ITALIA4XFEIM JAPAN4XGVIM AARICA4XFEIM JAPAN4XI	Seattle	66	32	0	0	32
OLVERINEWZC4518UCATANXCUYUCATANXCUYURIY OSTROVSKIYUAGJAGREB EXPRESS9HPL3ENITHELOU5M ADRIATIC4XIOM AMERICA4XGRM ASIA4XFBM CANADA4XGSM CHINA4XFQM IBERIA4XFPM ISAEL4XGXM ITALIA4XGXM JAPAN4XGVM KEELUNG4XII		00	42	57	46	211
UCATANXCUYURIY OSTROVSKIYUAGJAGREB EXPRESS9HPL3ENITHELOU5IM ADRIATIC4XIOIM AMERICA4XGRIM ASIA4XFBIM ATLANTIC4XFQIM CHINA4XFQIM EUROPA4XFNIM IBERIA4XGXIM JAPAN4XGVIM JAPAN4XGV		0	68	11	21	100
URIY OSTROVSKIYUAGJAGREB EXPRESS9HPL3ENITHELOU5IM ADRIATIC4XIOIM ADRIATIC4XGRIM ASIA4XFBIM ATLANTIC4XFQIM CANADA4XFQIM CHINA4XFNIM IBERIA4XFNIM ISRAEL4XGXIM JAPAN4XGVIM KEELUNG4XFE	Houston	39	130	20	28	217
AGREB EXPRESS9HPL3ENITHELOU5IM ADRIATIC4XIOIM ADRIATIC4XGRIM ASIA4XFBIM ATLANTIC4XFDIM CANADA4XGSIM CHINA4XFNIM EUROPA4XFNIM IBERIA4XGXIM ISRAEL4XGTIM JAPAN4XGVIM KEELUNG4XII	Seattle	79	189	81	82	431
ENITH ELOU5 IM ADRIATIC 4XIO IM AMERICA 4XGR IM ASIA 4XFB IM ATLANTIC 4XFD IM CANADA 4XGS IM CHINA 4XFQ IM EUROPA 4XFN IM IBERIA 4XFP IM ISRAEL 4XGX IM ITALIA 4XGT IM JAPAN 4XGV IM KEELUNG 4XII	Norfolk	9	0	0	0	.51
IM ADRIATIC4XIOIM ADRIATIC4XGRIM AMERICA4XGRIM ASIA4XFBIM ATLANTIC4XFDIM CANADA4XGSIM CHINA4XFQIM EUROPA4XFNIM IBERIA4XGXIM ITALIA4XGTIM JAPAN4XGVIM KEELUNG4XII	Miami	0	11	3	7	21
M AMERICA4XGRM ASIA4XFBM ATLANTIC4XFDM CANADA4XGSM CHINA4XFQM EUROPA4XFNM IBERIA4XFPM ITALIA4XGXM JAPAN4XGVM KEELUNG4XII	Long Beach	0	36	23	5	64
IM ASIA4XFBIM ATLANTIC4XFDIM CANADA4XGSIM CHINA4XFQIM EUROPA4XFNIM IBERIA4XFPIM ISRAEL4XGXIM JAMAICA4XFEIM JAPAN4XGVIM KEELUNG4XII	Newark	17	5	22	38	82
IM ATLANTIC4XFDIM CANADA4XGSIM CHINA4XFQIM EUROPA4XFNIM IBERIA4XFPIM ISRAEL4XGTIM ITALIA4XGTIM JAPAN4XGVIM KEELUNG4XII	New Orleans	52	68	48	22	190
IM CANADA4XGSIM CHINA4XFQIM EUROPA4XFNIM IBERIA4XFPIM ISRAEL4XGXIM ITALIA4XGTIM JAPAN4XGVIM KEELUNG4XII	New York City	26	33	20	55	134
M CHINA 4XFQ M EUROPA 4XFN M IBERIA 4XFP M ISRAEL 4XGX M ITALIA 4XGT M JAMAICA 4XFE M JAPAN 4XGV M KEELUNG 4XII	Norfolk	55	33	29	41	158
IM EUROPA4XFNIM IBERIA4XFPIM ISRAEL4XGXM ITALIA4XGTIM JAMAICA4XFEIM JAPAN4XGVM KEELUNG4XII	New York City	48	0	0	0	48
M IBERIA 4XFP M ISRAEL 4XGX M ITALIA 4XGT M JAMAICA 4XFE M JAPAN 4XGV M KEELUNG 4XII	New York City	31	26	9	22	88
M ISRAEL4XGXM ITALIA4XGTM JAMAICA4XFEM JAPAN4XGVM KEELUNG4XII	New York City	21	0	0	0	21
M ITALIA 4XGT M JAMAICA 4XFE M JAPAN 4XGV M KEELUNG 4XII	New Orleans	23	21	31	42	117
M JAMAICA 4XFE M JAPAN 4XGV M KEELUNG 4XII	New Orleans	69	21	39	42	146
M JAPAN 4XGV M KEELUNG 4XII	New York City	21	19	52	30	140
M KEELUNG 4XII	Baltimore	63	56	33	11	163
	Newark	0	7	3	27	37
M KOREA 4XGU	Miami	21	12	39	24	96
M MONTEVIDEO V2AG7	Norfolk	21	9	11	2 4 9	51
M SANTOS ELRJ6	Baltimore	39	50	53	32	174
M SAVANNAH 4XIL	Long Beach	0	19	17	2	38
M U.S.A. 4XFO	New York City	0	0	0	5	5
	New TOIK City					
tals May	New Tork City					35,031 44,390
Jun	New lork eny					
Jul	New Tork City					
Aug	New lock city					43,822 43,383

Period Total

166,626



April through August 1998

Weather observations are taken each hour during a 20-minute averaging period, with a sample taken every 0.67 seconds. The significant wave height is defined as the average height of the highest one-third of the waves during the average period each hour. The maximum significant wave height is the highest of those values for that month. At most stations, air temperature, water temperature, wind speed and direction are sampled once per second during an 8.0-minute averaging period each hour (moored buoys) and a 2.0-minute averaging period for fixed stations (C-MAN). Contact NDBC Data Systems Division, Bldg. 1100, SSC, Mississippi 39529 or phone (601) 688-1720 for more details.

BUOY	LAT	LONG	OBS	MEAN AIR TP (C)	MEAN SEA TP (C)	MEAN SIG WAVE HT (M)	MAX SIG WAVE HT (M)	MAX SIG WAVE HT (DA/HR)	SCALAR MEAN WIND SPEED (KNOTS)	PREV WIND (DIR)	MAX WIND (KTS)	MAX WIND (DA/HR)	MEAN PRESS (MB)
April	1998												
41001	34.7N	072.6W	0718	18.0	20.0								1014.4
41004	32.5N	079.1W	0692	18.3		1.3	3.2	09/15	12.1	SW	30.7	30/21	1014.8
41008	31.4N	080.9W	0708	18.9	19.0	1.0	2.3	28/20	11.7	S	25.3	10/08	1015.3
41009	28.5N	080.2W	1426	21.9	22.1	1.3	3.2	11/19	12.5	S	29.3	11/19	1016.0
41010	28.9N	078.6W	1373	22.5	24.8	1.8	4.0	12/06	14.4	SE	26.8	09/12	1016.0
42001	25.9N	089.7W	0719	23.1	24.1	1.5	3.5	14/12	16.0	SE	29.0	27/10	1014.7
42002	25.9N	093.6W	0716	22.3	23.1	1.4	3.5	13/19	12.6	SE	27.4	13/04	1013.4
42003	25.9N	085.9W	0715		25.5	1.3	2.9	11/15	15.6	SE	33.8	30/10	1014.8
42007	30.1N	088.8W	0714	20.0	20.7	0.8	2.9	29/22	12.5	SE	34.4	29/22	1014.5
42019	27.9N	095.4W	0718	20.4	20.7	1.3	3.0	17/15	11.2	SE	26.8	17/13	1013.2
42020	26.9N	096.7W	0714	21.3	21.3	1.4	2.9	18/18	11.8	SE	24.9	17/13	1012.7
42035	29.3N	094.4W	0714	19.8	20.3	0.9	2.3	25/15	11.7	SE	26.4	29/11	1013.5
42036	28.5N	084.5W	0713	20.2	20.3	1.0	3.3	11/08	11.2	SE	27.8	30/08	1016.3
42039	28.8N	086.0W	0573	20.9	21.7	1.2	2.8	11/07	12.6	SE	35.9	30/03	1017.0
42040	29.2N	088.3W	0711	20.2	21.0	1.2	3.0	30/03	12.2	SE	28.0	29/23	1015.7
44004	38.5N	070.7W	0690	9.6	9.5	2.0	5.8	23/13	13.4	W	36.5	23/11	1013.1
44005	42.9N	068.9W	0713	5.5	4.6	1.4	4.7	24/03	10.7	SW	32.4	10/10	1011.7
44007	43.5N	070.2W	0718	6.5	5.6	0.9	4.1	24/04	9.9	Ν	31.7	24/02	1012.2
44008	40.5N	069.4W	0718	6.7	5.7	1.7	5.9	10/11	12.6	SW	35.4	10/11	1012.2
44009	38.5N	074.7W	0712	10.4	9.9	1.2	3.5	04/22	12.3	S	29.1	04/16	1013.1
44011	41.1N	066.6W	0712	5.9	4.6	2.0	7.1	10/20	13.4	SW	35.9	10/18	1011.9
44013	42.4N	070.7W	0717	7.2	5.9	0.9	4.1	24/00	9.2	SE	32.3	10/09	1011.5
44014	36.6N	074.8W	0531	10.9	9.4	1.5	3.3	23/07	10.9	S	27.0	09/21	1015.0
44025	40.3N	073.2W	0683	8.3	7.4	1.2	3.9	10/02	11.3	SW	34.6	10/00	1013.2
45001	48.1N	087.8W	0655	3.3	2.5	0.7	2.8	13/00	10.0	SW	26.0	13/00	1016.4
45002	45.3N	086.4W	0710	4.8	3.5	0.7	2.4	01/04	9.9	NE	28.0	01/02	1014.5
45003	45.3N	082.8W	0296	4.5	3.3	0.4	1.4	26/12	7.0	W	17.9	26/11	1019.1
45004	47.6N	086.6W	0647	3.4	2.9	0.7	3.4	17/18	10.0	SE	29.9	17/15	1016.9
45005	41.7N	082.4W	0717	7.5	6.8	0.7	3.9	10/00	9.9	NE	33.0	10/00	1013.9
45006	47.3N	089.9W	0676	3.8	2.2	0.8	2.7	07/21	9.0	NE	27.4	07/21	1016.4
45007	42.7N	087.0W	0713	5.5	4.1	0.7	2.7	09/21	9.6	Ν	27.6	26/14	1014.1
45008	44.3N	082.4W	0378	4.8	3.3	0.6	1.7	17/11	8.0	NE	23.5	17/11	1016.9



Continued from Page 85

BUOY	LAT	LONG	OBS	MEAN AIR TP (C)	MEAN SEA TP (C)	MEAN SIG WAVE HT (M)	MAX SIG WAVE HT (M)	MAX SIG WAVE HT (DA/HR)	SCALAR MEAN WIND SPEED (KNOTS)	PREV WIND (DIR)	MAX WIND (KTS)	MAX WIND (DA/HR)	MEAN PRESS (MB)
46001	56.3N	148.2W	0712	4.4	5.4	3.1	7.0	01/10	15.8	S	33.6	01/10	1004.5
46002	42.5N	130.3W	0709	9.5	10.7	2.9	6.0	10/19	13.0	NW	31.9	10/10	1018.6
46003	51.9N	155.9W	0164	4.2	4.6	2.3	3.5	29/09	13.8	NW	25.1	28/17	1007.7
46005	46.1N	131.0W	0714	8.4	9.6	2.9	6.9	07/06	13.2	S	26.8	20/14	1018.7
46011	34.9N	120.9W	0718	12.0	13.0	2.3	5.0	08/02	11.8	NW	27.8	25/04	1016.4
46013	38.2N	123.3W	0683	11.0	11.9	2.6	5.2	02/00	13.7	NW	30.1	11/21	1017.3
46014	39.2N	124.0W	0718	10.7	11.5	2.6	5.2	01/11	12.8	NW	28.6	30/23	1016.7
46023	34.7N	121.0W	0710	12.2	13.3	2.4	4.7	01/20	14.4	NW	32.3	25/04	1017.4
46045	33.8N	118.5W	0710	13.7	15.3	1.0	2.8	12/12	7.6	W	22.3	13/00	1015.7
46050 46054	44.6N 34.3N	124.5W 120.5W	0055 0700	12.2 12.1	12.3 12.7	1.7 2.1	2.5 4.5	28/21 01/21	9.9 14.8	N NW	19.6 31.9	29/03 25/06	1012.5 1016.2
46054	34.3N	120.3 W 120.7W	0700	12.1	12.7	1.7	4.3 2.2	29/08	14.8	NW	18.3	23/06	1016.2
51001	23.4N	162.3W	0708	22.1	23.2	2.6	4.7	11/03	14.9	NE	24.1	12/14	1023.2
51002	17.2N	157.8W	0715	23.7	24.7	2.8	4.7	11/16	17.7	NE	26.7	10/19	1019.0
91328	8.6N	149.7E	0463	28.0	2	2.0		11,10	8.7	NE	15.5	02/05	1011.5
91343	7.6N	155.2E	0714	28.2									1011.0
91352	6.2N	160.7E	0434	28.1									1013.3
91377	6.1N	172.1E	0468	27.9									1014.6
91411	8.3N	137.5E	0173	28.9									1011.6
91442	4.6N	168.7E	0713	27.9					13.6	NE	26.2	15/02	1012.1
ABAN6	44.3N	075.9W	0716	7.6	5.1				4.6	Ν	19.3	09/20	1014.3
ALSN6	40.5N	073.8W	0713	9.9		0.9	2.9	10/03	15.5	S	41.7	10/00	1013.2
BLIA2	60.8N	146.9W	1422	4.1					9.5	NE	30.3	28/07	1009.0
BURL1	28.9N	089.4W	0716	19.7					13.7	SE	47.2	29/01	1014.5
CARO3	43.3N	124.4W	0712	9.4					8.5	N	26.7	01/02	1018.0
CDRF1	29.1N	083.0W	0713	20.6	10.1	1.0	2.0	04/21	9.7	S	22.9	09/11	1016.1
CHLV2	36.9N	075.7W	0714	13.1	12.1	1.0	3.9	04/21	15.6	S	44.5	04/16	1014.3
CLKN7 CSBF1	34.6N	076.5W 085.4W	0713 0713	16.3 19.7					13.4 9.7	SW SE	29.8	04/21 22/23	1016.4 1016.3
DBLN6	29.7N 42.5N	085.4W 079.4W	0713	7.9					10.2	SW	29.2 33.1	09/22	1016.5
DESW1	47.7N	124.5W	0710	8.9					8.6	NW	31.1	10/23	1014.7
DPIA1	30.3N	088.1W	0711	19.5	20.8				13.2	SE	38.9	29/23	1015.4
DRYF1	24.6N	082.9W	0712	23.3	23.0				11.0	SE	24.5	11/14	1014.9
DSLN7	35.2N	075.3W	0714	14.8		1.8	4.4	05/05	18.3	SW	43.5	04/22	1014.1
DUCN7	36.2N	075.8W	0705	14.8		0.9	2.9	05/00	13.3	S	41.1	04/20	1015.9
FFIA2	57.3N	133.6W	0716	6.3					8.5	SE	24.9	05/17	
FPSN7	33.5N	077.6W	0710	17.7		1.4	4.1	09/19	15.9	SW	41.4	09/03	1014.2
FWYF1	25.6N	080.1W	0713	23.7	24.6				16.0	SE	30.3	11/06	1017.2
GDIL1	29.3N	090.0W	0713	20.5	22.8				11.5	SE	32.4	29/04	1015.0
GLLN6	43.9N	076.5W	0707	6.2					10.6	SW	31.7	17/23	1014.3
IOSN3	43.0N	070.6W	0712	7.3					12.5	NW	36.1	24/00	1011.9
KTNF1	29.8N	083.6W	0714	19.5					10.7	S	27.6	10/00	1015.6
LKWF1	26.6N	080.0W	0709	23.0	24.1				12.6	SE	25.7	11/22	1016.5
LONF1 LPOI1	24.9N 48.1N	080.9W 116.5W	0718 0713	24.1 7.8	25.0 6.1				13.7 4.5	SE S	24.6 33.6	12/04 24/01	1015.9
MDRM1	44.0N	068.1W	0712	5.3	0.1				4.5	5	55.0	24/01	1011.5
MISM1	43.8N	068.9W	0712	5.4					14.2	Ν	40.0	24/04	1011.5
MLRF1	25.0N	080.4W	0714	23.9	24.7				14.2	SE	26.6	11/03	1011.4
MRKA2	61.1N	146.7W	1428	3.6					6.1	NE	20.3	28/08	1010.3
NWPO3	44.6N	124.1W	0714	8.9					8.2	Е	28.5	11/06	1018.1
PILM4	48.2N	088.4W	0711	3.8					11.7	NE	36.8	01/04	1017.0
POTA2	61.1N	146.7W	1422	3.5					10.2	NE	22.4	17/14	1008.9
PTAC1	39.0N	123.7W	0715	10.1					10.6	Ν	27.3	12/01	1016.7
PTAT2	27.8N	097.1W	0710	20.8	21.7				12.9	SE	28.9	17/12	1013.4
PTGC1	34.6N	120.7W	0710	11.7					14.8	Ν	39.2	12/05	1017.7
ROAM4	47.9N	089.3W	0561	4.9	2.6				12.1	NE	33.8	01/04	1015.6
SANF1	24.5N	081.9W	0715	23.9	24.3				13.6	SE	25.8	11/06	1015.9
SAUF1	29.9N	081.3W	0717	20.3	19.2				10.0	S	23.0	28/23	1016.2
SBIO1	41.6N	082.8W	0710	9.0	0.0				9.7	NE	25.4	17/08	1013.8
SGNW3 SISW1	43.8N	087.7W 122.9W	0714 0719	6.4	8.0				10.9	N W	32.6	09/17	10176
SISW1 SMKF1	48.3N 24.6N	122.9W 081.1W	0719 0715	9.3 24.3	25.0				8.5 15.5	SE	30.6 28.1	24/11 11/09	1017.6 1016.3
SMKF1 SPGF1	24.61N 26.7N	081.1W 079.0W	0715	24.3	23.0				15.5	SE	28.1	11/09	1016.3
SRST2	20.7N 29.7N	079.0W 094.1W	0708	19.1					11.0	SE	27.6	27/04	1016.1
STDM4	47.2N	094.1W 087.2W	0710	4.6					13.2	NE	40.9	01/04	1015.6
SUPN6	44.5N	075.8W	0709	7.7	5.8				9.0	N	27.5	17/18	1013.5
THIN6	44.3N	075.0W	0544	8.2	2.0				2.0		21.0		
					12.8				10.7	S	25.0		10145
TPLM2	38.9N	076.4W	0698	13.3	12.0				10.7	3	35.9	27/00	1014.5



Continued from Page 86

VENF1 WPOW1 May 1	27.1N 47.7N	082.5W 122.4W	0712			(M)	(M)	(DA/HR)	(KNOTS)	(DIR)	(KTS)	(DA/HR)	(MB)
41001	908		0318	21.3 8.3	23.3				10.9 8.4	S S	27.3 22.8	19/14 11/21	1017.3 1014.1
	.,,,,,,,,,,,,,,,,,,,,,,,,,,,,,,,,,,,,,,												
	34.7N	072.6W	0745	21.5	22.4								1011.4
41002	32.3N	072.8W	0743	21.3	22.4	1.7	4.9	13/23	12.5	SW	31.9	08/09	1011.4
41004	32.5N	079.1W	0730	23.0	21.2	0.9	2.5	01/00	9.1	SW	21.8	03/22	1012.2
41008	31.4N	080.9W	0736	23.8	23.6	0.7	1.6	01/00	9.4	S	22.3	11/02	1013.1
41009	28.5N	080.2W	1472	24.7	24.6	0.8	2.5	14/19	8.9	S	26.6	04/20	1014.3
41010	28.9N	078.6W	1451	25.1	25.8	1.2	4.0	14/16	10.9	S	31.3	04/23	1014.2
42001	25.9N	089.7W	0731	25.5		0.8	3.1	09/16	10.1	SE	35.2	09/15	1014.1
42002	25.9N	093.6W	0741	25.2	25.5	0.8	2.6	09/12	10.6	SE	27.6	09/07	1012.8
42003	25.9N	085.9W	0737	26.1	26.4	0.7	1.7	08/15	9.0	SE	23.9	27/09	1014.2
42007	30.1N	088.8W	0735	25.3	25.9	0.4	1.3	10/03	9.5	SW	20.4	10/03	1013.3
42019	27.9N	095.4W	0739	24.3	24.3	0.9	1.9	10/01	9.4	SE	20.0	15/01	1011.8
42020 42035	26.9N 29.3N	096.7W 094.4W	0740 0741	24.8 24.6	24.6 24.8	1.0 0.8	2.2 1.6	15/01 22/10	11.1 10.7	SE SE	22.9 21.6	15/08 09/06	1011.0 1012.1
42035	29.5N	094.4W	0741	24.0	24.8	0.8	1.0	10/17	6.9	SW	17.5	01/14	1012.1
42039	28.8N	084.9W	0733	24.9	25.3	0.6	2.2	10/17	7.7	SW	19.2	08/08	1015.6
42040	29.2N	088.3W	0735	25.0	25.6	0.6	2.1	10/05	8.8	SW	19.2	11/02	1014.8
44004	38.5N	070.7W	0571	16.6	16.6	1.4	5.9	13/07	10.4	SE	29.0	12/23	1011.1
44005	42.9N	068.9W	0741	8.9	7.4	1.3	4.4	13/05	10.0	S	23.9	11/10	1012.2
44007	43.5N	070.2W	0734	10.7	9.0	1.0	3.1	11/16	8.6	S	25.8	12/05	1012.6
44008	40.5N	069.4W	0738	10.0	8.3	1.5	4.8	12/20	10.4	SW	27.8	12/00	1012.1
44009	38.5N	074.7W	0729	14.1	13.5	1.2	4.2	12/19	10.5	S	29.3	09/20	1011.1
44011	41.1N	066.6W	0738	8.8	7.0	1.6	4.8	13/06					1012.7
44013	42.4N	070.7W	0732	11.9	10.2	0.9	4.0	11/21	9.7	NE	27.0	10/15	1011.4
44014	36.6N	074.8W	0741	14.2	12.7	1.2	4.9	13/18	9.1	S	26.0	01/18	1010.9
44025	40.3N	073.2W	0705	12.2	11.1	1.2	4.0	12/18	11.0	NE	31.3	09/16	1012.0
45001	48.1N 45.3N	087.8W 086.4W	0731 0732	5.7 9.5	3.4 7.4	0.6 0.5	2.6	17/00	9.5 8.6	NE NE	25.3 22.3	17/01 16/14	1012.1 1011.3
45002 45003	45.3N 45.3N	080.4 W	0732	9.3 7.5	4.6	0.3	1.8 2.1	16/14 31/18	8.1	SE	22.5	31/17	1011.3
45004	47.6N	086.6W	0723	5.6	3.5	0.4	2.1	17/06	8.8	SE	25.5	31/19	1012.2
45005	41.7N	082.4W	0736	15.7	14.8	0.4	1.4	08/19	7.8	NE	20.6	31/11	1012.5
45006	47.3N	089.9W	0736	6.1	2.4	0.5	2.0	08/11	9.2	E	24.5	07/16	1006.7
45007	42.7N	087.0W	0736	11.3	9.2	0.5	1.6	08/22	7.8	N	25.6	31/08	1012.2
45008	44.3N	082.4W	0737	9.1	6.3	0.4	2.1	31/13	8.6	Ν	30.3	31/11	1012.3
46001	56.3N	148.2W	0734	5.9	6.4	2.4	5.5	09/05	14.5	SW	29.1	08/23	1010.1
46002	42.5N	130.3W	0736	10.9	12.0	2.3	5.8	02/06	13.4	NW	28.6	02/01	1017.2
46003	51.9N	155.9W	0717	5.1	5.1	2.7	6.8	06/12	15.6	NE	29.5	08/13	1012.8
46005	46.1N	131.0W	0730	9.7	10.7	2.3	6.0	14/22	11.4	NW	26.8	14/12	1017.8
46006	40.9N	137.5W	0688	10.5	11.3	2.5	5.7	01/21	14.6	Ν	29.3	01/18	1021.5
46011	34.9N	120.9W	0740	13.0	13.1	1.9	3.9	02/11	12.4	NW	24.3	22/04	1015.5
46013	38.2N	123.3W	0724	12.3	12.4	2.1	5.3	02/03	13.2	NW	28.2	08/23	1016.2
46014	39.2N	124.0W 121.0W	0741	12.1	12.5	2.0	4.5	28/17	11.4	NW	29.7	01/13	1015.3
46023 46025	34.7N 33.8N	121.0W 119.1W	0734 0733	13.2 15.3	13.6 16.6	2.1 1.4	4.4 3.3	02/11 02/15	15.3 7.5	NW W	28.0 22.7	01/18 26/11	1016.6 1015.9
46029	46.1N	119.1W 124.5W	0733	11.5	12.6	1.4	4.4	15/06	11.3	NW	24.3	14/12	1015.6
46035	56.9N	177.8W	0722	0.9	2.8	2.2	6.7	18/07	17.6	N	36.7	17/21	1002.3
46045	33.8N	118.5W	0741	15.5	16.8	1.1	2.4	02/16	6.7	w	18.1	12/22	1015.2
46050	44.6N	124.5W	0741	12.1	12.6	2.0	4.6	15/08	9.9	N	25.3	14/14	1015.5
46053	34.2N	119.9W	0739	13.9	13.9	1.2	2.8	02/13	10.7	W	23.9	26/22	1015.5
46054	34.3N	120.5W	0733	13.0	12.8	1.8	4.2	02/13	15.5	NW	25.8	21/07	1015.4
46059	38.0N	130.0W	0739		13.7	2.3	4.9	01/11	13.5	NW	29.1	12/15	
46060	60.6N	146.8W	1478	6.5	7.4	0.6	3.2	09/22	11.7	Е	39.6	09/21	1011.3
46061	60.2N	146.8W	1478	6.7	7.5	1.3	5.0	10/00	11.7	SE	37.9	09/21	1011.4
46062	35.1N	121.0W	0718	13.1	13.1	1.9	5.0	02/11	13.0	NW	24.9	10/04	1015.7
46063	34.3N	120.7W	0734	13.5	13.5	2.1	4.5	02/11	14.7	NW	25.3	20/12	1015.5
51001	23.4N	162.3W	0741	22.4	23.2	2.4	4.3	02/13	15.6	Е	22.0	02/02	1021.7
51002	17.2N	157.8W	0738	24.0	24.8	2.4	3.6	22/14	17.1	NE	24.6	21/09	1018.0
51003	19.1N	160.8W	0741	23.8	24.7	2.3	3.4	23/20	13.5	NE	20.8	02/09	1017.8
51004	17.4N	152.5W	0049	24.0	24.6	2.3	2.7	30/08	15.8	E	19.8	30/07	1018.7
51028	0.0N	153.9W	0715	27.4	27.9	2.0	3.3	24/13	8.4	NE	20.8	11/10	1010.5
91328	8.6N	149.7E	0474	28.3					7.9	NE	15.5	17/05	1010.1
91343 91352	7.6N 6.2N	155.2E 160.7E	0731 0426	28.4 28.1									1009.9 1012.0



Continued from Page 87

BUOY	LAT	LONG	OBS	MEAN AIR TP (C)	MEAN SEA TP (C)	MEAN SIG WAVE HT (M)	MAX SIG WAVE HT (M)	MAX SIG WAVE HT (DA/HR)	SCALAR MEAN WIND SPEED (KNOTS)	PREV WIND (DIR)	MAX WIND (KTS)	MAX WIND (DA/HR)	MEAN PRESS (MB)
91374	8.7N	171.2E	0738	27.5					6.5	NE	12.9	30/17	1011.6
91377	6.1N	172.1E	0429	28.1					0.0	112	12.7	50111	1013.2
91411	8.3N	137.5E	0243	29.2									1009.9
ABAN6	44.3N	075.9W	0743	15.1	10.1				3.8	Ν	19.8	31/15	1012.3
ALSN6	40.5N	073.8W	0738	14.6		1.0	2.9	09/19	14.7	S	42.2	31/22	1011.9
BLIA2	60.8N	146.9W	1464	6.1					7.1	NE	27.8	04/03	1012.1
BURL1	28.9N	089.4W	0730	24.7		0.0	2.2	02/14	9.3	SW	22.3	09/21	1013.6
BUZM3 CARO3	41.4N 43.3N	071.0W 124.4W	0733 0734	12.2 11.3		0.9	3.3	02/14	14.9 8.1	SW N	35.1 25.6	10/23 14/17	1013.0 1016.3
CDRF1	45.5N 29.1N	083.0W	0734	25.1					7.8	W	20.8	27/14	1016.5
CHLV2	36.9N	075.7W	0740	17.6	16.4	0.8	2.8	14/01	13.3	s	37.7	05/09	1012.0
CLKN7	34.6N	076.5W	0739	20.1					10.4	SW	35.8	05/04	1013.6
CSBF1	29.7N	085.4W	0730	24.4					7.8	SW	22.2	11/02	1014.8
DBLN6	42.5N	079.4W	0734	15.5					8.3	SW	25.6	31/21	1012.3
DESW1	47.7N	124.5W	0725	11.0					6.6	NW	23.6	14/12	1014.6
DISW3	47.1N	090.7W	0734	10.0					10.4	NE	33.2	05/01	1011.5
DPIA1	30.3N	088.1W	0738	25.1	26.3				8.8	SW	23.9	09/22	1014.1
DRYF1	24.6N	082.9W	0737	25.4	24.1	1.0		1.510.8	6.1	NE	24.6	05/01	1014.1
DSLN7 DUCN7	35.2N 36.2N	075.3W 075.8W	0732 0735	18.9 19.0		1.0 0.8	1.7 3.1	16/02 13/14	14.6	SW SW	42.2	01/13 12/23	1011.3 1013.4
FBIS1	36.2N 32.7N	075.8W 079.9W	0735 0739	23.3		0.8	5.1	15/14	11.5 7.6	SW	31.2 18.0	12/23 18/04	1013.4
FBIST FFIA2	57.3N	133.6W	0739	23.3 9.1					6.9	SW	22.8	06/17	1013.2
FPSN7	33.5N	077.6W	0732	22.0		1.1	3.6	01/06	12.5	SW	47.6	01/05	1013.5
FWYF1	25.6N	080.1W	0724	26.2	26.4		5.0	01/00	11.0	s	43.9	02/00	1011.4
GDIL1	29.3N	090.0W	0735	25.8	28.6				8.5	SE	20.0	10/06	1014.0
GLLN6	43.9N	076.5W	0739	13.9					9.7	SE	38.8	31/16	1012.1
IOSN3	43.0N	070.6W	0737	12.1					12.7	NE	30.2	11/16	1011.9
KTNF1	29.8N	083.6W	0739	24.4					10.2	SW	27.8	04/15	1013.9
LKWF1	26.6N	080.0W	0734	25.5	25.6				8.0	SE	24.4	05/22	1015.0
LONF1	24.9N	080.9W	0737	26.8	28.6				8.3	SE	31.2	01/23	1014.8
LPOI1	48.1N	116.5W	0735	12.3	10.7				6.0	S	24.7	14/00	
MDRM1	44.0N	068.1W	0732	8.6									1012.5
MISM1	43.8N	068.9W	0736	9.1					13.7	SW	36.0	02/16	1012.1
MLRF1	25.0N	080.4W	0731	26.1	26.3				8.6	SE	26.2	05/02	1015.2
MRKA2 NWPO3	61.1N	146.7W 124.1W	1449 0733	6.1					6.0 8.0	NE	23.9	22/21	1013.1 1016.1
NWP05 PILM4	44.6N 48.2N	088.4W	0735	11.2 7.4					11.1	N NE	28.8 37.5	14/17 16/22	1013.4
POTA2	40.21N	146.7W	1470	5.9					7.3	NE	23.7	24/13	1013.4
PTAC1	39.0N	123.7W	0731	11.9					9.7	N	32.6	01/11	1011.0
PTAT2	27.8N	097.1W	0724	24.7	26.2				13.0	SE	24.1	09/09	1011.5
PTGC1	34.6N	120.7W	0734	13.0					15.5	Ν	29.3	17/13	1016.9
ROAM4	47.9N	089.3W	0615	9.2	4.3				11.9	NE	36.1	16/18	1011.7
SANF1	24.5N	081.9W	0739	26.0	25.9				7.7	Е	32.5	05/01	1015.1
SAUF1	29.9N	081.3W	0737	24.6	23.4				7.9	W	22.8	04/18	1014.4
SBIO1	41.6N	082.8W	0733	17.3					8.1	NE	29.0	31/12	1011.2
SGNW3	43.8N	087.7W	0738	13.3					11.0	Ν	28.1	08/18	
SISW1	48.3N	122.9W	0730	10.9					9.5	SW	32.1	14/17	1014.6
SMKF1	24.6N	081.1W	0737	26.5	27.1				8.4	E	34.3	01/23	1015.3
SPGF1	26.7N	079.0W	0734	25.8					8.4	S	24.7	05/00	1014.6
SRST2 STDM4	29.7N 47.2N	094.1W 087.2W	0730 0738	24.7 9.4					11.7 14.2	S SE	21.9 33.2	03/13 15/03	1013.6 1012.1
STDM4 SUPN6	47.2N 44.5N	087.2W 075.8W	0738	9.4 15.3	11.0				6.9	SE N	33.2 31.9	31/18	1012.1
THIN6	44.3N	075.8W	0734	15.5	11.0				0.7	- 1	51.7	51/10	1011.0
TPLM2	38.9N	076.4W	0730	18.6	17.7				9.4	S	25.5	10/02	1012.5
TTIW1	48.4N	124.7W	0739	10.3	• / • /				9.0	SW	38.9	02/07	1012.5
VENF1	27.1N	082.5W	0501	23.6	23.9				8.2	NW	23.7	04/20	1015.5
WPOW1	47.7N	122.4W	0711	11.8					9.5	S	26.3	15/12	1014.9
June	1998												
41001	34.7N	072.6W	0709	24.3	24.9					ar			1013.0
41002	32.3N	075.2W	0711	26.6	26.8	1.1	2.6	16/04	11.0	SW	23.5	30/23	1013.9
41004	32.5N	079.1W	0711	26.7	07.0	0.8	2.0	15/18	10.6	SW	28.8	11/00	1013.4
41008	31.4N	080.9W	0709	27.2	27.0	0.6	1.5	10/06	10.4	SW	25.1	19/22	1014.5
41009	28.5N	080.2W	1389	27.7	27.7	0.5	1.3	08/06	9.0	S	18.5	17/04	1016.1
41010 42001	28.9N 25.9N	078.6W 089.7W	0683 0713	27.0 28.0	27.5	1.0 1.0	1.9 3.4	06/18 25/14	10.6 11.7	SW SE	17.9 32.3	14/04 25/10	1015.1 1015.0
42001	25.9N 25.9N	089.7W	0715	28.0	28.7	1.0	2.2	23/14 27/18	11.7	SE	25.1	23/10	1013.0
.2002	20.711	575.011	0110	20.0	20.7	1.2	2.2	27/10	17.0	5L	20.1	27710	1013.0



Continued from Page 88

BUOY	LAT	LONG	OBS	MEAN AIR TP (C)	MEAN SEA TP (C)	MEAN SIG WAVE HT (M)	MAX SIG WAVE HT (M)	MAX SIG WAVE HT (DA/HR)	SCALAR MEAN WIND SPEED (KNOTS)	PREV WIND (DIR)	MAX WIND (KTS)	MAX WIND (DA/HR)	MEAN PRESS (MB)
42003	25.9N	085.9W	0716	28.5	29.4				8.2	Е	22.0	25/02	1016.0
42003	30.1N	088.8W	0710	27.5	28.2	0.4	1.4	25/17	10.1	S	28.2	06/05	1015.3
42019	27.9N	095.4W	0714	27.8	28.0	1.3	2.4	09/09	13.5	SE	24.5	11/07	1012.3
42020	26.9N	096.7W	0713	27.9	27.6	1.3	2.3	11/08	13.5	SE	23.3	11/08	1011.5
42035	29.3N	094.4W	0714	28.0	28.4	1.2	2.1	09/09	14.1	S	26.2	28/23	1013.0
42036	28.5N	084.5W	0711	28.5	29.0	0.6	2.0	09/10	8.1	SW	20.0	06/11	1016.9
42039	28.8N	086.0W	0716	28.5	29.2	0.6	1.6	06/12	8.3	SW	25.6	06/09	1017.6
42040	29.2N	088.3W	0710	28.2	29.2	0.8	2.2	25/13	9.7	SW	30.7	25/11	1016.7
44004	38.5N	070.7W	0718	19.9	20.7	1.3	3.1	14/00	11.1	W	23.3	28/06	1011.5
44005 44007	42.9N	068.9W	0716	12.1	10.4 12.0	1.1 0.8	4.1	14/22 14/16	9.4 8.9	S S	31.3	27/20 14/16	1010.1 1010.2
44007 44008	43.5N 40.5N	070.2W 069.4W	0713 0719	13.2 13.5	12.0	1.2	4.3 4.5	14/10	8.9 9.4	S	32.8 28.4	14/10	1010.2
44008	38.5N	074.7W	0708	19.4	18.7	0.8	2.1	28/13	9.0	S	32.1	16/03	1011.2
44011	41.1N	066.6W	0717	12.8	11.1	1.3	3.9	14/22	210	5	52.1	10/05	1011.8
44013	42.4N	070.7W	0714	14.2	12.4	0.6	2.7	14/14	8.0	SE	25.1	14/12	1009.4
44014	36.6N	074.8W	0715	21.4	20.4	0.8	2.2	16/10	7.9	S	18.8	04/02	1011.5
44025	40.3N	073.2W	0685	17.9	17.3	0.9	2.1	14/10	10.8	S	24.3	03/05	1011.2
45001	48.1N	087.8W	0709	8.3	5.9	0.5	1.5	03/20	8.6	SW	19.2	02/22	1009.9
45002	45.3N	086.4W	0714	14.2	13.1	0.5	3.0	01/23	8.5	S	29.0	01/20	1008.9
45003	45.3N	082.8W	0706	11.9	10.3	0.5	2.1	01/01	8.4	W	24.9	01/01	1009.7
45004	47.6N	086.6W	0714	8.7	6.6	0.4	1.7	12/14	8.4	W	23.7	12/14	1010.6
45005	41.7N	082.4W	0714	19.5	19.7	0.4	1.4	05/08	9.0	S	25.6	26/09	1010.4
45007	42.7N	087.0W	0713	15.4	14.2	0.4	2.1	02/21	7.7	S	27.6	02/17	1011.2
45008	44.3N	082.4W	0563	12.1	10.7	0.5	2.2	02/22	7.6	NW	29.5	02/20	1010.7
46001	56.3N	148.2W	0708	8.3	8.7	2.1	5.2	08/16	13.6	W	27.0	20/21	1017.2
46002	42.5N	130.3W	0711	12.4	13.5	2.1	3.8	12/05	14.6	NW	24.5	11/15	1022.5
46003	51.9N	155.9W 131.0W	0646 0710	7.1	6.8 12.2	2.1 2.0	7.9 3.9	07/19	14.2 14.0	SW NW	54.6	07/16 24/14	1017.5
46005 46006	46.1N 40.9N	131.0W 137.5W	0710	11.3 12.9	12.2	1.6	2.8	25/10 25/02	11.4	N	23.3 19.2	24/14	1023.1 1028.5
46008	40.9N 34.9N	137.3W 120.9W	0324	12.9	13.9	1.0	3.7	16/23	9.2	NW	24.9	30/21	1028.5
46012	37.4N	122.7W	0310	13.3	14.5	1.7	2.6	26/20	9.7	NW	19.4	30/07	1015.4
46013	38.2N	123.3W	0704	12.7	12.3	1.9	4.4	16/17	11.7	NW	31.1	16/15	1015.4
46014	39.2N	124.0W	0719	12.6	12.4	2.1	4.3	16/22	11.8	NW	30.9	16/17	1015.0
46023	34.7N	121.0W	0701	14.3	14.4	1.7	3.6	17/06	10.9	NW	29.1	30/22	1015.9
46025	33.8N	119.1W	0703	16.5	18.1	1.0	2.0	03/09	7.0	W	22.0	03/05	1015.0
46027	41.9N	124.4W	0019	11.1	10.5	1.0	1.1	30/21	6.1	NW	8.0	30/09	1020.3
46029	46.1N	124.5W	0716	12.9	14.1	1.8	3.7	12/18	9.7	NW	21.2	16/05	1017.6
46035	56.9N	177.8W	0699	4.1	4.5	1.4	4.5	06/01	12.2	Ν	31.9	05/19	1009.0
46041	47.4N	124.5W	0484	12.5	12.9	1.7	3.4	12/13	8.1	NW	21.0	15/12	1018.1
46042	36.8N	122.4W	0310	13.6	14.4	2.1	3.4	17/23	11.5	NW	22.0	27/02	1015.8
46045	33.8N	118.5W	0719	16.6	17.6	0.8	1.5	03/04	5.8	SW	12.8	03/01	1014.2
46050	44.6N	124.5W	0716	13.6	13.4	1.9	4.2	12/21	10.7	N	22.2	28/06	1018.1
46053	34.2N	119.9W	0716	15.0	15.5	0.9	1.9	29/01	9.9	W	24.3	02/22	1014.6
46054 46059	34.3N 38.0N	120.5W 130.0W	0719 0717	14.5	13.9 14.5	1.5 2.1	3.3 4.1	30/23 12/23	13.7 15.2	NW N	30.7 25.1	30/09 11/14	1014.7
46060	60.6N	146.8W	1366	10.5	10.8	0.5	1.3	08/21	7.4	E	22.9	08/03	1017.8
46061	60.2N	146.8W	1429	10.5	10.5	1.0	3.4	21/11	7.6	E	27.2	21/10	1017.3
46062	35.1N	121.0W	0705	14.4	14.7	1.7	4.3	17/00	10.6	NW	27.2	30/20	1015.0
46063	34.3N	120.7W	0709	14.2	14.0	1.8	3.4	17/07	12.4	NW	27.2	30/07	1014.8
51001	23.4N	162.3W	0717	23.8	24.7	1.9	3.5	23/02	14.6	Е	22.0	22/19	1019.6
51002	17.2N	157.8W	0717	24.6	25.4	2.1	3.1	25/10	15.5	NE	23.3	24/10	1016.7
51003	19.1N	160.8W	0718	24.9	25.7	2.0	3.0	24/11	11.7	NE	19.2	22/20	1016.3
51004	17.4N	152.5W	0715	24.4	25.0	2.1	3.2	24/15	14.8	Е	23.0	22/21	1017.4
51028	0.0N	153.9W	0705	25.0	25.2	1.8	3.5	11/00	10.2	Е	16.7	09/09	1011.3
91328	8.6N	149.7E	0452	28.3					7.2	NE	13.6	03/19	1009.6
91343	7.6N	155.2E	0714	28.3									1009.4
91352	6.2N	160.7E	0403	27.8									1011.7
91374	8.7N	171.2E	0714	28.0					6.5	NE	16.4	25/09	1010.7
91377	6.1N	172.1E	0437	28.0									1012.9
91411	8.3N	137.5E	0239	28.2	14.0				2.4	0	15.0	02/15	1009.6
ABAN6	44.3N	075.9W	0710	18.1	16.2	0.7	2.0	15/01	3.6	S	15.9	02/15	1009.7
ALSN6 BLIA2	40.5N 60.8N	073.8W 146.9W	0713	18.7 10.2		0.7	2.0	15/01	14.3 5.9	W NW	35.2 19.9	01/00 21/15	1010.9 1018.3
BURL1	28.9N	089.4W	1427 0708	28.1					5.9 11.8	S	30.7	21/15 27/12	1018.3
BUZM3	41.4N	089.4 W 071.0W	0708	15.8		0.4	1.9	01/01	13.6	S	30.7	27/12	1013.6
	43.3N	124.4W	0711	12.3		0.4	1.7	51/01	8.0	N	21.8	24/20	1011.5
CARO3									0.0	- 1	21.0	2.20	
CARO3 CDRF1			0711	28.3					8.2	W	22.0	24/01	1016.4
CARO3 CDRF1 CHLV2	29.1N 36.9N	083.0W 075.7W	0711 0712	28.3 22.9	21.2	0.6	1.7	28/18	8.2 11.4	W S	22.0 30.2	24/01 17/00	1016.4 1012.3



Continued from Page 89

BUOY	LAT	LONG	OBS	MEAN AIR TP (C)	MEAN SEA TP (C)	MEAN SIG WAVE HT (M)	MAX SIG WAVE HT (M)	MAX SIG WAVE HT (DA/HR)	SCALAR MEAN WIND SPEED (KNOTS)	PREV WIND (DIR)	MAX WIND (KTS)	MAX WIND (DA/HR)	MEAN PRESS (MB)
CSBF1	29.7N	085.4W	0713	27.3					7.4	W	25.0	06/10	1016.8
DBLN6	42.5N	079.4W	0707	18.4					9.2	SW	29.6	26/20	1010.0
DESW1	47.7N	124.5W	0704	12.5					7.6	NW	25.1	15/14	1017.1
DISW3	47.1N	090.7W	0708	12.9					9.2	SW	42.8	25/11	1009.8
DPIA1	30.3N	088.1W	0712	27.7	29.3				8.7	SW	29.6	06/06	1016.2
DRYF1	24.6N	082.9W	0697	29.1	28.9				5.9	Е	16.1	23/03	1015.8
DSLN7	35.2N	075.3W	0715	25.0		0.7	1.3	14/14	12.2	SW	37.4	19/20	1011.9
DUCN7	36.2N	075.8W	0709	24.2		0.4	1.3	28/22	10.0	SW	30.5	16/03	1013.8
FBIS1	32.7N	079.9W 133.6W	0714 0717	26.9					7.9	SW SW	25.2	10/18 14/22	1014.5 1017.3
FFIA2 FPSN7	57.3N 33.5N	077.6W	0705	12.3 26.2		0.9	2.4	15/23	6.3 13.1	SW	20.8 38.7	20/00	1017.3
FWYF1	25.6N	077.0W 080.1W	0700	28.9	29.2	0.9	2.4	15/25	9.6	E	27.3	23/09	1012.4
GDIL1	29.3N	090.0W	0712	28.4	30.9				9.7	S	24.7	25/17	1016.0
GLLN6	43.9N	076.5W	0713	17.0					12.4	W	34.0	03/19	1009.7
IOSN3	43.0N	070.6W	0711	14.3					12.0	SE	34.7	05/00	1009.6
KTNF1	29.8N	083.6W	0704	27.4					10.7	SW	28.6	06/11	1015.9
LKWF1	26.6N	080.0W	0709	28.0	28.3				7.7	SE	20.8	30/21	1016.8
LONF1	24.9N	080.9W	0175	29.1	31.6				6.5	NW	13.3	02/01	1015.3
LPOI1	48.1N	116.5W	0410	15.4	13.7				6.7	S	20.8	15/04	1013.3
MDRM1	44.0N	068.1W	0709	11.1									1010.2
MISM1	43.8N	068.9W	0714	11.3					13.7	S	38.9	14/18	1009.7
MLRF1	25.0N	080.4W	0710	28.9	29.4				7.7	SE	21.2	09/05	1017.1
MRKA2	61.1N	146.7W	1418	10.0					7.6	NE	20.9	25/00	1018.6
NWPO3 PILM4	44.6N 48.2N	124.1W 088.4W	0716 0697	12.1 10.7					7.4 11.3	N W	25.6 31.0	01/02 21/23	1018.7 1011.2
PILM4 POTA2	48.2N 61.1N	146.7W	1416	10.7					6.7	NE	20.5	21/25	1011.2
PTAC1	39.0N	140.7W	0712	12.6					9.0	N	20.5	16/10	1017.7
PTAT2	27.8N	097.1W	0702	12.0	29.4				16.3	SE	33.0	16/01	1012.0
PTGC1	34.6N	120.7W	0711	13.7	27.1				14.3	N	31.7	30/09	1012.0
ROAM4	47.9N	089.3W	0661	12.5	7.9				11.1	NE	32.2	19/06	1009.8
SANF1	24.5N	081.9W	0715	28.9	29.3				7.1	Е	21.5	10/05	1016.9
SAUF1	29.9N	081.3W	0711	28.0	25.8				8.7	W	27.7	20/01	1016.0
SBIO1	41.6N	082.8W	0700	20.5					9.6	NW	47.0	12/23	1010.5
SGNW3	43.8N	087.7W	0714	16.6					9.1	S	31.1	02/16	1010.0
SISW1	48.3N	122.9W	0713	12.0					9.4	W	38.0	16/01	1016.7
SMKF1	24.6N	081.1W	0717	29.4	30.3				7.6	Е	20.9	23/12	1017.1
SPGF1	26.7N	079.0W	0712	28.4					7.9	SW	20.1	26/22	1016.4
SRST2	29.7N	094.1W	0710	27.9					14.9	S	29.5	16/03	1014.6
STDM4 SUPN6	47.2N 44.5N	087.2W 075.8W	0715 0698	12.4 17.9	16.7				13.2 7.8	NW SW	30.7 27.3	12/11 03/18	1009.9 1009.0
THIN6	44.3N	075.0W	0706	17.9	10.7				7.0	511	21.5	05/10	1002.0
TPLM2	38.9N	076.4W	0711	21.8	21.7				9.5	S	26.3	02/19	1012.4
TTIW1	48.4N	124.7W	0705	11.4					9.8	S	28.9	22/20	1017.6
VENF1	27.1N	082.5W	0580	28.0	28.6				7.1	NW	18.6	25/00	1017.9
WPOW1	47.7N	122.4W	0687	13.7					8.5	S	23.9	24/18	1016.7
July 1	998												
41001	34.7N	072.6W	0714	26.4	26.7	1.6	3.6	18/00	13.0	SW	23.9	17/23	1016.0
41002	32.3N	075.2W	0734	27.7	28.1	1.5	2.9	01/06	12.6	SW	25.5	01/04	1016.3
41004	32.5N	079.1W	0732	27.9		1.1	2.2	01/05	12.7	SW	24.5	01/04	1014.8
41008	31.4N	080.9W	0733	28.0	28.5	0.8	1.8	13/02	12.2	SW	33.0	23/23	1015.4
41009	28.5N	080.2W	1465	27.9	28.2	0.6	1.4	15/01	8.8	SW	21.6	07/22	1016.9
41010	28.9N	078.6W	0778	29.1	29.7	1.0	1.6	15/17	9.0	S	20.0	22/14	1017.6
42001	25.9N	089.7W	0740	29.2		0.6	3.3	02/08	8.1	E	30.1	02/07	1016.4
42002	25.9N	093.6W	0740	29.2	30.0	0.8	3.0	03/09	10.3	SE	34.4	03/08	1016.3
42003	25.9N	085.9W	0731	29.1	30.1	0.6	1.0	24/14	7.3	E	28.4	11/21	1016.8
42007 42019	30.1N 27.9N	088.8W 095.4W	0736 0735	28.8 28.8	29.5 29.3	0.3 0.8	0.9 2.8	10/12 03/17	8.6	SW	25.5	10/21	1016.1 1015.4
42019 42020	27.9N 26.9N	095.4W 096.7W	0735 0740	28.8	29.3 29.0	1.0	2.8	03/17	12.1	SE	20.8	03/06	1015.4
42020	20.9N 29.3N	096.7W 094.4W	0740	28.8	29.0	0.7	2.3	03/20	10.6	SE	20.8	03/08	1014.7
42035	29.5N 28.5N	094.4W 084.5W	0735	29.2	29.0	0.7	1.8	11/03	7.6	SW	24.5	10/12	1015.5
42039	28.8N	086.0W	0735	29.3	30.4	0.5	1.9	10/22	7.8	W	23.5	12/21	1018.1
42040	29.2N	088.3W	0738	29.0	30.2	0.4	1.7	03/01	7.9	W	27.4	14/18	1017.5
44004	38.5N	070.7W	0740	22.7	22.7	1.1	3.0	01/06	8.8	SW	24.9	31/21	1015.1
			0735		17.3				9.2	S	22.5	23/20	1012.1
44005	42.9N	068.9W	0755	18.2	17.5	1.0	2.4	29/16	9.4	3	22.3	23/20	
	42.9N 43.5N	068.9W 070.2W	0733	18.2	17.5	0.7	1.5	29/16 28/02	7.5	S	19.2	28/01	1012.2



Continued from Page 90

BUOY	LAT	LONG	OBS	MEAN AIR TP (C)	MEAN SEA TP (C)	MEAN SIG WAVE HT (M)	MAX SIG WAVE HT (M)	MAX SIG WAVE HT (DA/HR)	SCALAR MEAN WIND SPEED (KNOTS)	PREV WIND (DIR)	MAX WIND (KTS)	MAX WIND (DA/HR)	MEAN PRESS (MB)
44009	38.5N	074.7W	0732	23.2	22.7	0.8	2.4	31/16	7.6	S	24.3	31/15	1014.3
44011	41.1N	066.6W	0731	16.2	14.8	1.1	3.6	01/04	6.7	S	22.0	31/21	1014.3
44013	42.4N	070.7W	0735	19.1	17.2	0.4	0.9	05/21	7.2	S	19.6	01/22	1011.9
44014	36.6N	074.8W	0737	25.1	25.0	0.9	2.1	31/22	9.6	SW	25.6	26/14	1014.2
44025	40.3N	073.2W	0738	22.5	22.1	0.8	1.8	01/09	8.8	S	22.7	31/07	1014.5
45001 45002	48.1N 45.3N	087.8W 086.4W	0726 0727	16.3 19.6	15.4 19.4	0.6 0.6	2.4 2.1	21/19 27/06	9.4 9.5	SW S	26.4 25.6	21/18 27/06	1013.1 1013.4
45002	45.3N	080.4 W	0729	19.0	19.4	0.5	2.1	23/21	9.4	W	25.0	23/20	1013.4
45004	47.6N	086.6W	0742	16.5	15.6	0.6	2.7	21/21	8.9	W	25.8	21/20	1013.9
45005	41.7N	082.4W	0740	22.9	23.7	0.4	1.6	22/13	9.1	SW	28.6	22/04	1014.4
45006	47.3N	089.9W	0741	17.0	18.2	0.5	2.5	15/06	9.2	W	22.7	15/03	1018.5
45007	42.7N	087.0W	0736	21.7	21.9	0.5	1.7	04/18	8.7	Ν	30.7	21/19	1015.7
45008	44.3N	082.4W	0221	19.7	19.8	0.5	1.9	24/00	9.2	NW	22.5	27/10	1014.4
46001	56.3N	148.2W	0728	11.4	12.1	1.3	2.6	20/09	9.3	SW	24.3	20/07	1013.3
46002	42.5N	130.3W	0728	15.1	15.6	1.7	2.7	03/07	12.6	NE	22.3	14/11	1020.2
46003 46005	51.9N 46.1N	155.9W 131.0W	0712 0727	9.4 14.1	9.4 14.3	1.6 1.7	4.0 3.7	17/07 16/19	12.1 11.9	W NW	28.2 26.2	16/06 14/19	1014.1 1020.1
46006	40.9N	137.5W	0514	16.5	17.2	1.6	3.3	14/09	11.5	N	24.5	15/23	1020.1
46011	34.9N	120.9W	0737	14.6	15.5	1.7	3.4	02/04	11.2	NW	25.8	01/18	1014.2
46012	37.4N	122.7W	0727	13.4	13.5	1.5	3.1	03/13	8.9	NW	21.4	02/02	1015.0
46013	38.2N	123.3W	0734	12.3	11.3	1.8	3.6	19/09	13.7	NW	30.7	04/01	1015.0
46014	39.2N	124.0W	0741	12.7	12.5	1.7	3.3	03/09	11.4	NW	27.2	04/03	1015.1
46022	40.7N	124.5W	0736	12.7	12.2	1.5	3.1	24/07	8.6	Ν	24.5	05/10	1017.0
46023	34.7N	121.0W	0730	14.5	15.4	1.8	3.8	02/02	13.3	NW	29.1	27/20	1014.7
46025	33.8N	119.1W	0728	17.8	19.4	1.1	2.0	02/05	5.9	W	15.7	26/02	1013.6
46027	41.9N	124.4W	0735	12.1	11.5	1.5	3.3	03/02	6.6	NW	29.9	05/23	1016.6
46029	46.1N	124.5W	0736	14.7	15.3	1.3	2.7	14/19 24/10	9.3 12.3	NW	24.3	14/18 02/14	1017.5 1017.1
46030 46035	40.4N 56.9N	124.5W 177.8W	0721 0708	11.6 7.1	10.3 7.6	1.6 1.2	3.2 3.9	31/04	11.5	N SE	22.7 27.8	21/17	1017.1
46041	47.4N	177.8W 124.5W	0708	13.8	13.8	1.2	2.8	14/22	7.8	NW	27.8	14/18	1012.5
46042	36.8N	122.4W	0736	13.6	13.7	1.7	3.3	03/12	11.9	NW	27.8	16/22	1015.2
46045	33.8N	118.5W	0738	18.6	20.5	0.8	1.6	02/05	5.5	SW	12.8	05/00	1012.8
46050	44.6N	124.5W	0740	15.1	15.1	1.5	3.1	21/02	9.9	Ν	22.3	20/18	1017.7
46053	34.2N	119.9W	0735	16.9	18.0	1.0	2.2	02/03	8.9	W	22.7	29/05	1013.2
46054	34.3N	120.5W	0736	15.8	16.2	1.8	3.5	02/03	15.7	NW	31.1	02/09	1013.1
46059	38.0N	130.0W	0732		16.6	1.7	2.9	03/12	12.6	NW	22.0	02/16	
46060	60.6N	146.8W	1463	13.0	13.6	0.3	1.0	05/17	7.4	E	22.3	22/15	1015.8
46061	60.2N	146.8W	1472	12.7	13.5	0.8	2.8	22/01	9.0	E	27.0	11/14	1015.2
46062 46063	35.1N 34.3N	121.0W 120.7W	0712 0730	14.3 14.9	15.3 15.6	1.7 1.9	3.3 3.7	02/01 02/02	12.6 15.1	NW NW	29.0 30.7	02/02 01/14	1013.8 1013.3
51001	23.4N	162.3W	0750	24.4	25.2	1.9	5.7	02/02	14.9	E	24.1	08/14	1015.5
51001	17.2N	157.8W	0739	25.1	25.8	2.1	3.0	06/22	15.8	SE	21.6	14/21	1016.7
51003	19.1N	160.8W	0740	25.4	26.1	1.9	3.1	07/16	13.1	NE	21.2	08/16	1017.3
51004	17.4N	152.5W	0739	24.9	25.7	2.0	2.7	12/17	14.8	NE	21.3	13/04	1017.0
51028	0.0N	153.9W	0719	23.9	23.7	1.7	2.8	10/04	10.2	NE	17.9	12/13	1012.0
91328	8.6N	149.7E	0501	28.3					4.8	NE	11.6	05/18	1009.7
91343	7.6N	155.2E	0622	28.2									1009.7
91352	6.2N	160.7E	0470	27.8									1012.2
91374	8.7N	171.2E	0734	27.4					5.5	NE	15.1	14/02	1010.9
91377 91411	6.1N 8.3N	172.1E 137.5E	0441 0356	27.9 28.5									1013.4 1009.3
ABAN6	44.3N	075.9W	0330	20.8	20.9				3.5	S	13.1	21/19	1009.3
ALSN6	40.5N	073.8W	0737	22.8	20.9	0.6	1.8	28/00	13.2	s	30.9	29/00	1013.5
BLIA2	60.8N	146.9W	1463	12.3				_0.00	6.0	NW	24.0	25/15	1016.4
BURL1	28.9N	089.4W	0723	29.3					8.9	W	24.7	14/18	1016.6
BUZM3	41.4N	071.0W	0727	20.3		0.4	1.2	01/11	11.3	SW	24.8	02/00	1014.4
CARO3	43.3N	124.4W	0729	13.3					6.8	Ν	28.6	14/21	1018.2
CDRF1	29.1N	083.0W	0740	28.8					7.2	W	16.9	22/00	1016.9
CHLV2	36.9N	075.7W	0739	25.1	24.2	0.7	1.5	26/16	10.0	SW	27.7	31/18	1015.3
CLKN7	34.6N	076.5W	0737	27.1					10.9	SW	24.9	18/02	1016.6
CSBF1	29.7N	085.4W	0724	27.6					6.1	W	22.3	31/14	1017.3
DBLN6	42.5N	079.4W	0730	21.8					8.4	SW	33.1	21/19	1014.8
DESW1 DISW3	47.7N 47.1N	124.5W 090.7W	0717 0736	13.8 18.7					9.2 9.4	NW SW	36.4 40.7	14/22 15/03	1017.3 1014.3
DISW3 DPIA1	47.1N 30.3N	090.7W 088.1W	0736	28.6	30.3				9.4 7.7	SW SW	40.7 30.1	10/03	1014.3
DRYF1	24.6N	082.9W	0618	29.5	30.4				8.0	E	18.7	23/07	1016.7
DSLN7	35.2N	075.3W	0733	26.5	55.4	0.9	1.4	14/23	13.7	SW	29.6	09/08	1010.7
DUCN7	36.2N	075.8W	0718	26.0		0.5	1.5	26/17	10.2	SW	25.7	26/15	1016.6
DUCIU													



Continued from Page 91

BUOY	LAT	LONG	OBS	MEAN AIR TP (C)	MEAN SEA TP (C)	MEAN SIG WAVE HT (M)	MAX SIG WAVE HT (M)	MAX SIG WAVE HT (DA/HR)	SCALAR MEAN WIND SPEED (KNOTS)	PREV WIND (DIR)	MAX WIND (KTS)	MAX WIND (DA/HR)	MEAN PRESS (MB)
FFIA2	57.3N	133.6W	0551	13.1					6.5	S	30.2	16/05	1016.8
FPSN7	33.5N	077.6W	0722	27.8		1.2	2.7	01/08	14.1	SW	34.0	01/07	1014.4
FWYF1	25.6N	080.1W	0732	29.2	30.2				10.1	Е	31.5	22/07	1018.4
GDIL1	29.3N	090.0W	0733	29.5	32.0				7.7	SW	25.2	14/17	1017.0
GLLN6	43.9N	076.5W	0734	21.0					11.2	SW	28.8	29/06	1013.3
IOSN3	43.0N	070.6W	0736	19.8					11.5	S	24.9	29/11	1011.8
KTNF1	29.8N	083.6W	0737	27.9					8.8	SW	27.9	04/02	1016.3
LKWF1	26.6N	080.0W	0738	28.3	29.0				7.1	SE	19.7	07/20	1017.6
LONF1	24.9N	080.9W	0627	29.5	31.1				8.1	Е	24.7	04/21	1016.8
MDRM1	44.0N	068.1W	0722	14.8								10.00	1012.1
MISM1	43.8N	068.9W	0732	15.7	20.4				12.7	S	30.0	10/22	1011.5
MLRF1 MRKA2	25.0N	080.4W	0727	29.2	30.4				9.1 7.7	SE NE	28.6	21/05	1017.6
NWPO3	61.1N 44.6N	146.7W 124.1W	1460 0726	11.6 13.5					7.5	N	24.9	06/09 21/03	1016.0 1018.3
PILM4	44.0N 48.2N	088.4W	0728	15.5					11.7	W	23.1 32.4	21/03	1018.5
POTA2	40.2IN 61.1N	146.7W	1459	11.8					6.5	NE	22.0	31/11	1014.5
PTAC1	39.0N	123.7W	0725	12.3					10.5	N	21.3	19/06	1015.0
PTAT2	27.8N	097.1W	0717	12.0	29.9				13.0	SE	22.8	03/23	1015.1
PTGC1	34.6N	120.7W	0734	14.1	27.7				16.7	N	32.0	01/14	1015.0
ROAM4	47.9N	089.3W	0664	17.0	14.0				7.4	SW	28.1	29/20	1013.9
SANF1	24.5N	081.9W	0739	29.2	30.2				9.6	E	28.5	12/21	1017.3
SAUF1	29.9N	081.3W	0731	27.9	27.8				7.4	SW	25.5	12/17	1016.9
SBI01	41.6N	082.8W	0730	23.4					8.5	SW	30.8	21/13	1014.4
SGNW3	43.8N	087.7W	0739	20.7					9.0	S	21.5	04/07	1015.1
SISW1	48.3N	122.9W	0728	13.1					8.7	W	28.7	11/01	1017.1
SMKF1	24.6N	081.1W	0656	29.5	30.8				10.2	Е	27.8	04/22	1017.5
SPGF1	26.7N	079.0W	0733	29.0					6.8	SE	19.7	14/21	1017.2
SRST2	29.7N	094.1W	0727	29.1					12.0	S	25.6	03/14	1016.9
STDM4	47.2N	087.2W	0737	18.3					11.7	W	32.0	21/21	1013.7
SUPN6	44.5N	075.8W	0730	20.7	21.3				7.1	S	17.1	01/18	1012.4
THIN6	44.3N	076.0W	0723	20.5									
TPLM2	38.9N	076.4W	0726	25.1	25.4				9.1	S	24.5	01/00	1015.5
TTIW1	48.4N	124.7W	0730	13.0					9.6	S	27.5	15/02	1017.9
VENF1	27.1N	082.5W	0538	27.7	30.2				7.2	W	22.0	11/20	1018.0
WPOW1	47.7N	122.4W	0723	16.2					7.6	NE	17.3	13/04	1017.0
Augus	st 1998												
41001	34.7N	072.6W	0558	27.0	27.8	1.5	5.3	26/20	9.4	Е	31.9	27/04	1017.5
41002	32.3N	075.2W	0737	27.6	28.6	1.7	9.7	26/02	10.8	SW	41.2	26/03	1017.5
41002	32.5N	079.1W	0710	26.9	20.0	1.3	6.2	26/02	10.0	NE	38.5	26/12	1015.3
41004	31.4N	080.9W	0731	27.6	27.6	0.9	2.7	02/00	10.4	NE	24.5	02/08	1015.8
41009	28.5N	080.2W	1448	28.4	28.9	1.0	4.0	25/15	8.4	SE	27.4	20/17	1016.1
41010	28.9N	078.6W	1472	29.0	30.0	1.5	6.0	24/20	9.4	NE	26.8	25/18	1016.1
42001	25.9N	089.7W	0738	29.3		0.6	2.8	31/22	9.4	Е	31.7	20/14	1014.5
42002	25.9N	093.6W	0743	29.5	30.5	0.7	3.1	31/22	9.2	Е	27.2	20/19	1014.7
42003	25.9N	085.9W	0738	29.0	30.2	0.5	1.6	20/08	8.0	Е	24.5	05/19	1014.9
42007	30.1N	088.8W	0734	28.9	30.1	0.5	1.9	21/16	8.3	Е	29.0	14/17	1015.3
42019	27.9N	095.4W	0741	28.8	29.8	0.7	4.4	22/04	9.1	SE	29.7	22/02	1014.3
42020	26.9N	096.7W	0742	28.9	29.2	0.7	2.9	22/05	9.9	SE	26.6	21/13	1014.0
42035	29.3N	094.4W	0736	29.3	30.7	0.6	3.0	21/23	8.8	S	27.8	22/01	1014.9
42036	28.5N	084.5W	0738	28.9	29.9	0.5	2.0	21/03	7.3	Е	26.6	20/16	1016.5
42039	28.8N	086.0W	0737	28.9	30.2	0.5	2.1	21/11	7.6	Е	31.3	19/12	1017.0
42040	29.2N	088.3W	0734	29.0	30.3	0.6	3.0	21/18	7.9	Е	26.6	19/16	1016.3
44004	38.5N	070.7W	0742	23.4	23.4	1.6	6.8	29/01	11.4	NE	34.4	29/00	1017.8
44005	42.9N	068.9W	0739	19.0	18.4	1.0	3.5	29/18	8.6	S	26.2	26/09	1016.9
44007	43.5N	070.2W	0739	17.4	17.3	0.6	1.8	29/22	7.4	S	17.9	10/21	1017.3
44008	40.5N	069.4W	0736	20.1	19.4	1.2	5.4	29/10	8.1	NE	23.9	29/13	1018.1
44009	38.5N	074.7W	0738	23.8	24.4	1.1	3.6	28/17	10.9	NE	30.5	28/16	1017.1
44011	41.1N	066.6W	0737	18.8	18.0	1.2	5.9	29/17	7.4	N	35.0	29/16	1018.4
44013	42.4N	070.7W	0741	18.2	16.4	0.4	1.6	29/17	6.5	S	20.6	29/11	1016.7
44014	36.6N	074.8W	0742	24.9	24.9	1.5	6.1	27/23	11.1	NE	37.3	28/01	1015.9
44025 45001	40.3N 48.1N	073.2W 087.8W	0737 0733	22.5 18.8	22.7 18.9	1.0	3.1 1.7	29/01 16/20	8.8 10.3	S SW	28.0	19/06 17/11	1017.7 1016.0
45001	45.3N	087.8W 086.4W	0733	21.1	21.7	0.6 0.5	1.7	20/08	10.5	S	25.1 26.8	14/23	1015.9
													1013.9
45003	45.3N	082.8W	0732	20.0	20.4	0.5	1.5	20/15	9.2	S	22.2	23/11	1017



Continued from Page 92

BUOY	LAT	LONG	OBS	MEAN AIR TP (C)	MEAN SEA TP (C)	MEAN SIG WAVE HT (M)	MAX SIG WAVE HT (M)	MAX SIG WAVE HT (DA/HR)	SCALAR MEAN WIND SPEED (KNOTS)	PREV WIND (DIR)	MAX WIND (KTS)	MAX WIND (DA/HR)	MEAN PRESS (MB)
45004	47.6N	086.6W	0740	18.6	18.5	0.6	1.9	17/16	9.8	S	22.7	17/16	1016.9
45005	41.7N	082.4W	0739	23.0	23.8	0.4	1.4	19/02	8.6	SW	24.1	25/14	1017.0
45006	47.3N	089.9W	0742	19.5	19.3	0.5	1.6	24/01	9.8	NE	29.1	29/07	1016.1
45007	42.7N	087.0W	0736	22.6	23.2	0.5	2.0	16/00	9.0	S	19.6	15/23	1017.4
45008	44.3N	082.4W	0740	21.0	21.1	0.5	1.9	18/08	8.9	Ν	24.1	18/07	1017.3
46001	56.3N	148.2W	0735	12.4	13.2	2.0	8.2	31/22	12.4	W	29.3	31/04	1011.7
46002	42.5N	130.3W	0741	17.3	18.1	1.5	2.6	30/19	10.5	Ν	20.4	23/07	1022.7
46003	51.9N	155.9W	0741	11.1	11.6	2.1	5.6	31/16	15.0	W	31.7	31/14	1016.5
46005	46.1N	131.0W	0735	16.2	16.9	1.4	2.5	09/07	9.6	NW	20.4	05/11	1022.8
46006	40.9N	137.5W	0514	18.6	19.2	1.4	2.2	09/02	9.5	Ν	18.1	02/12	1024.1
46011	34.9N	120.9W	0744	15.6	17.1	1.8	3.3	08/00	11.2	NW	23.5	23/23	1014.0
46012	37.4N	122.7W	0735	13.6	14.5	1.7	3.2	07/14	9.4	NW	20.0	23/02	1014.8
46013	38.2N	123.3W	0733	12.4	12.5	2.0	3.6	06/22	15.4	NW	29.3	07/01	1014.7
46014	39.2N	124.0W	0738	12.4	11.9	2.0	3.6	07/03	13.6	NW	27.2	17/00	1014.8
46022	40.7N	124.5W	0738	13.0	12.4	1.7	3.2	08/04	9.3	N	20.8	08/10	1017.2
46023 46025	34.7N 33.8N	121.0W 119.1W	0738 0729	15.4 19.2	17.1 20.6	1.8 1.1	3.0 1.9	07/22 04/21	13.8 5.9	NW W	26.2 15.2	23/23 05/00	1014.6 1013.5
46025	37.8N	119.1 W 122.8W	0729	19.2	13.7	1.1	2.3	23/04	11.8	NW	23.7	23/04	1013.5
46020	41.9N	122.8 W 124.4W	0360	12.7	11.9	1.4	3.4	08/00	6.8	NW	32.6	07/22	1014.5
46027	41.9N 35.7N	124.4 W 121.9W	0300	12.2	11.9	2.1	3.4	29/06	16.9	NW	28.0	23/04	1010.8
46028	46.1N	121.5W	0743	15.8	16.0	1.2	2.3	30/23	9.0	N	21.0	31/06	1015.4
46030	40.4N	124.5W	0743	12.2	10.9	1.8	3.0	15/04	14.4	N	25.1	05/13	1017.1
46035	56.9N	177.8W	0718	8.3	8.6	1.9	5.5	16/11	14.9	SW	35.8	25/02	1012.0
46041	47.4N	124.5W	0740	14.4	14.0	1.1	2.2	24/02	7.2	NW	20.0	13/02	1012.0
46042	36.8N	124.5 W	0740	14.2	15.2	1.9	3.2	17/06	12.9	NW	25.6	29/00	1012.0
46045	33.8N	118.5W	0741	19.5	20.6	0.7	1.4	19/05	4.8	SW	11.9	18/22	1012.6
46050	44.6N	124.5W	0743	15.6	14.4	1.5	2.7	31/06	11.7	N	21.4	30/07	1019.3
46053	34.2N	119.9W	0687	17.6	19.4	0.9	1.8	24/03	9.6	W	20.8	18/03	1013.4
46054	34.3N	120.5W	0735	16.3	17.3	1.7	2.7	07/23	17.3	NW	31.1	18/01	1012.7
46059	38.0N	130.0W	0739		18.4	1.7	2.7	31/22	12.1	Ν	20.8	24/15	
46060	60.6N	146.8W	1479	12.6	14.0	0.4	1.9	31/21	9.8	Е	31.3	31/20	1012.7
46061	60.2N	146.8W	1472	12.6	13.6	1.0	4.5	31/23	10.2	Е	37.1	31/22	1012.0
46062	35.1N	121.0W	0724	15.3	16.8	1.8	3.0	07/18	12.4	NW	24.9	23/19	1013.6
46063	34.3N	120.7W	0739	15.8	16.8	1.9	3.1	23/16	16.0	NW	25.6	29/05	1013.0
51001	23.4N	162.3W	0740	25.2	26.1	2.0	3.1	23/22	14.5	Е	21.8	23/00	1018.4
51002	17.2N	157.8W	0737	25.9	26.5	2.2	3.4	19/18	14.2	NE	22.2	21/02	1015.6
51003	19.1N	160.8W	0574	26.0	26.7	1.8	2.8	24/02	11.4	NE	20.3	24/20	1016.3
51004	17.4N	152.5W	0741	25.7	26.3	2.1	3.6	23/23	14.3	NE	20.9	24/20	1016.0
51028	0.0N	153.9W	0713	23.2	23.0	2.0	3.0	04/16	10.7	Е	19.4	18/10	1012.3
91204	9.9N	139.7E	0512	49.5					5.6	NE	27.2	10/04	1010.0
91328	8.6N	149.7E	0511	28.1					4.4	NE	21.3	27/06	1009.5
91343	7.6N	155.2E	0503	28.2									1009.1
91352	6.2N	160.7E	0464	27.9									1011.9
91374	8.7N	171.2E	0737	27.4					4.4	NE	15.3	01/02	1010.5
91377	6.1N	172.1E	0447	28.0									1013.1
91411 ADANG	8.3N	137.5E	0383	28.5	21.4				26	c	14.1	19/10	1009.6
ABAN6	44.3N	075.9W 073.8W	0741	20.7	21.4	0.0	2.1	20/22	3.6	S S	14.1	18/19	1017.8
ALSN6	40.5N 60.8N	0/3.8W 146.9W	0738 1478	23.3		0.8	2.1	28/22	11.5 8.3	S N	33.1 31.3	19/05	1018.0 1013.4
BLIA2 BURL1	60.8N 28.9N	146.9W 089.4W	1478 0735	11.4 29.4					8.3 8.8	N E	31.3 29.9	31/16 15/21	1013.4 1015.3
BUZM3	28.9N 41.4N	089.4 W 071.0W	0735	29.4		0.5	2.1	26/08	10.3	S	30.0	19/07	1013.3
CARO3	43.3N	124.4W	0736	13.1		0.5	2.1	20/08	6.5	NE	20.3	28/20	1018.8
CDRF1	29.1N	083.0W	0750	28.0					7.4	NE	20.3	08/00	1015.5
CHLV2	29.1N 36.9N	085.0W	0741	28.0	24.4	1.0	3.5	28/15	13.4	NE	71.8	28/06	1010.4
CLKN7	34.6N	075.7W 076.5W	0742	24.0	24.4	1.0	2.2	20/1J	13.4	NE	58.6	28/08	1017.4
CSBF1	29.7N	085.4W	0734	28.3					6.0	NE	21.5	07/21	1017.5
DBLN6	42.5N	079.4W	0734	28.3					7.2	SW	30.2	25/17	1010.7
DESW1	47.7N	124.5W	0730	14.3					9.3	NW	31.9	13/01	1019.5
DISW3	47.1N	090.7W	0732	19.8					9.9	SW	23.3	17/12	1015.3
DPIA1	30.3N	088.1W	0732	28.7	30.8				8.2	E	22.1	21/15	1016.2
DRYF1	24.6N	082.9W	0735	29.5	30.8				7.1	E	23.3	19/20	1014.6
DSLN7	35.2N	075.3W	0737	25.8	5010	1.0	3.5	26/01	14.5	NE	63.0	27/19	1014.0
DUCN7	36.2N	075.8W	0726	25.4		0.9	2.9	27/20	12.3	NE	44.9	27/20	1018.5



Meteorological Services—Observations

U.S. Port Meteorological Officers

Headquarters

Vincent Zegowitz Voluntary Observing Ships Program Leader National Weather Service, NOAA 1325 East-West Hwy., Room 14112 Silver Spring, MD 20910 Tel: 301-713-1677 Ext. 129 Fax: 301-713-1598

Martin S. Baron VOS Assistant Program Leader National Weather Service, NOAA 1325 East-West Hwy., Room 14108 Silver Spring, MD 20910 Tel: 301-713-1677 Ext. 134 Fax: 301-713-1598

CDR. Tim Rulon GMDSS Program Manager National Weather Service, NOAA 1325 East-West Hwy., Room 14114 Silver Spring, MD 20910 Tel: 301-713-1677 Ext. 128 Fax: 301-713-1598 E-Mail: Timothy.Rulon@noaa.gov

Mary Ann Burke, Editor Mariners Weather Log 3030 70th Avenue Wilson, WI 54027 Tel and Fax: 715-772-3487 E-Mail: wvrs@discover-net.net

Atlantic Ports

Robert Drummond, PMO National Weather Service, NOAA 2550 Eisenhower Blvd, No. 312 P.O. Box 165504 Port Everglades, FL 33316 Tel: 954-463-4271 Fax/Tel: 954-462-8963

Lawrence Cain, PMO National Weather Service, NOAA 13701 Fang Rd. Jacksonville, FL 32218 Tel: 904-741-5186

Peter Gibino, PMO, Norfolk NWS-NOAA 200 World Trade Center Norfolk, VA 23510 Tel: 757-441-3415 Fax: 757-441-6051

James Saunders, PMO National Weather Service, NOAA Maritime Center I, Suite 287 2200 Broening Hwy. Baltimore, MD 21224-6623 Tel: 410-633-4709 Fax: 410-633-4713 E-mail: pmojim@erols.com

PMO, New Jersey National Weather Service, NOAA 110 Lower Main Street, Suite 201 South Amboy, NJ 08879-1367 Tel: 732-316-5409 Fax: 732-316-6543

Tim Kenefick, PMO, New York National Weather Service, NOAA 110 Lower Main Street, Suite 201 South Amboy, NJ 08879-1367 Tel: 732-316-5409 Fax: 732-316-6543

Great Lakes Ports

Amy Seeley, PMO National Weather Service, NOAA 333 West University Dr. Romeoville, IL 60441 Tel: 815-834-0600 Ext. 269 Fax: 815-834-0645

George Smith, PMO National Weather Service, NOAA Hopkins International Airport Federal Facilities Bldg. Cleveland, OH 44135 Tel: 216-265-2374 Fax: 216-265-2371 E-Mail: George.E.Smith@noaa.gov

Gulf of Mexico Ports

John Warrelmann, PMO National Weather Service, NOAA Int'l Airport, Moisant Field Box 20026 New Orleans, LA 70141 Tel: 504-589-4839

James Nelson, PMO National Weather Service, NOAA Houston Area Weather Office 1620 Gill Road Dickinson, TX 77539 Tel: 281-534-2640 x.277 Fax: 281-337-3798 E-mail: jim.nelson@noaa.gov

Pacific Ports

Derek Lee Loy Ocean Services Program Coordinator NWS Pacific Region HQ Grosvenor Center, Mauka Tower 737 Bishop Street, Suite 2200 Honolulu, HI 96813-3213 Tel: 808-532-6439 Fax: 808-532-5569

Robert Webster, PMO National Weather Service, NOAA 501 West Ocean Blvd., Room 4480 Long Beach, CA 90802-4213 Tel: 562-980-4090 Fax: 562-980-4089 Telex: 7402731/BOBW UC E-mail: bob.webster@noaa.gov

Robert Novak, PMO National Weather Service, NOAA 1301 Clay St., Suite 1190N Oakland, CA 94612-5217 Tel: 510-637-2960 Fax: 510-637-2961 Telex: 7402795/WPMO UC E-mail: w-wr-oak@noaa.gov

Patrick Brandow, PMO National Weather Service, NOAA 7600 Sand Point Way, N.E. Seattle, WA 98115-0070 Tel: 206-526-6100 Fax: 206-526-4571 or 6094 Telex: 7608403/SEA UC E-Mail: pat.brandow@noaa.gov

Gary Ennen National Weather Service, NOAA 600 Sandy Hook St., Suite 1 Kodiak, AK 99615 Tel: 907-487-2102 Fax: 907-487-9730

Lynn Chrystal, OIC National Weather Service, NOAA Box 427



Meteorological Services

Continued from Page 94

Valdez, AK 99686 Tel: 907-835-4505 Fax: 907-835-4598

Greg Matzen, Marine Program Mgr. W/AR1x2 Alaska Region National Weather Service 222 West 7th Avenue #23 Anchorage, AK 99513-7575 Tel: 907-271-3507

SEAS Field Representatives

Mr. Robert Decker Seas Logistics/ PMC 7600 Sand Point Way N.E. Seattle, WA 98115 Tel: 206-526-4280 Fax: 206-526-6365 Telex: 7408535 E-Mail: bob.decker@noaa.gov

Mr. Steven Cook NOAA-AOML United States GOOS Center 4301 Rickenbacker Causeway Miami, FL 33149 Tel: 305-361-4501 Fax: 305-361-4366 E-Mail: cook@aoml.noaa.gov

Mr. Robert Benway National Marine Fisheries Service 28 Tarzwell Dr. Narragansett, RI 02882 Tel: 401-782-3295 Fax: 401-782-3201

Mr. Jim Farrington SEAS Logistics/ A.M.C. 439 WestWork St. Norfolk, VA 23510 Tel: 757-441-3062 Fax: 757-441-6495

Mr. Warren Krug Atlantic Oceanographic & Met. Lab. 4301 Rickenbacker Causeway Miami, FL 33149 Tel: 305-361-4433 Fax: 305-361-4582 Telex: 744 7600 MCI

NIMA Fleet Liaison

Tom Hunter, Fleet Liaison Officer ATTN: GIMM (MS D-44) 4600 Sangamore Road Bethesda, MD 20816-5003 Tel: 301-227-3120 Fax: 301-227-4211

U.S. Coast Guard AMVER Center

Richard T. Kenney AMVER Maritime Relations Officer United States Coast Guard Battery Park Building New York, NY 10004 Tel: 212-668-7764 Fax: 212-668-7684 Telex: 127594 AMVERNYK

Other Port Meteorological Officers

Australia

Headquarters Tony Baxter Bureau of Meteorology 150 Lonsdale Street, 7th Floor Melbourne, VIC 3000 Tel: +613 96694651 Fax: +613 96694168

Melbourne

Michael T. Hills, PMA Victoria Regional Office Bureau of Meteorology, 26th Floor 150 Lonsdale Street Melbourne, VIC 3000 Tel: +613 66694982 Fax: +613 96632059

Fremantle

Captain Alan H. Pickles, PMA WA Regional Office 1100 Hay Street, 5th Floor West Perth WA 6005 Tel: +619 3356670 Fax: +619 2632297

Sydney

Captain E.E. (Taffy) Rowlands, PMA NSW Regional Office Bureau of Meteorology, Level 15 300 Elizabeth Street Sydney NSW 2000 Tel:+612 92961547 Fax: +612 92961589 Telex: AA24640

Canada

Randy Sheppard, PMO Environment Canada 1496 Bedford Highway, Bedford (Halifax) Nova Scotia B4A 1E5 902-426-6703

Denis Blanchard Environment Canada 100 Alexis Nihon Blvd., 3rd Floor Ville St. Laurent, (Montreal) Quebec H4M 2N6 Tel: 514-283-6325

D. Miller, PMO Environment Canada Bldg. 303, Pleasantville P.O. Box 21130, Postal Station "B" St. John's, Newfoundland A1A 5B2 Tel: 709-772-4798

Michael Riley, PMO Environment Canada Pacific and Yukon Region Suite 700, 1200 W. 73rd Avenue Vancouver, British Columbia V6P 6H9 Tel: 604-664-9136 Fax: 604-664-9195 E-Mail: Mike.Riley@ec.gc.ca

Ron Fordyce, Supt. Marine Data Unit Rick Shukster, PMO Environment Canada Port Meteorological Office 100 East Port Blvd. Hamilton, Ontario L8H 7S4 Tel: 905-312-0900 Fax: 905-312-0730

China

YU Zhaoguo Shanghai Meteorological Bureau 166 Puxi Road Shanghai, China

Denmark

Commander Lutz O. R. Niegsch PMO, Danish Meteorological Inst. Lyngbyvej 100, DK-2100 Copenhagen, Denmark Tel: +45 39157500 Fax: +45 39157300

United Kingdom

Headquarters Capt. Stuart M. Norwell,

Marine Superintendent, BD (OM) Meteorological Office, Met O (OM) Scott Building, Eastern Road Bracknell, Berks RG12 2PW

Meteorological Services

Continued from Page 95

Tel: +44-1344 855654 Fax: +44-1344 855921 Telex: 849801 WEABKA G

Bristol Channel Captain Austin P. Maytham, PMO P.O. Box 278, Companies House CrownWay, Cardiff CF4 3UZ Tel: + 44 1222 221423 Fax: +44 1222 225295

East England Captain John Steel, PMO Customs Bldg., Albert Dock Hull HU1 2DP Tel: +44 1482 320158 Fax: +44 1482 328957

Northeast England Captain Gordon Young, PMO Able House, Billingham Reach Industrial Estate, Cleveland TS23 IPX Tel: +44 1642 560993 Fax:+44 1642 562170

Northwest England Captain Jim Williamson, PMO Room 313, Royal Liver Building Liverpool L3 1JH Tel:+44 151 2366565 Fax: +44 151 2274762

Scotland and Northern Ireland Captain Peter J. Barratt, PMO Navy Buildings, Eldon St. Greenock, Strathclyde PA16 7SL Tel: +44 1475 724700 Fax: +44 1475 892879

Southeast England Captain Harry Gale, PMO Trident House, 21 Berth, Tilbury Dock Tilbury, Essex RM18 7HL Tel: +44 1375 859970 Fax: +44 1375 859972

Southwest England Captain Douglas R. McWhan, PMO 8 Viceroy House, Mountbatten Centre Millbrook Rd. East Southampton SO15 IHY Tel: +44 1703 220632 Fax: +44 1703 337341

France

Yann Prigent, PMO Station Mét., Noveau Semaphore



Quai des Abeilles, Le Havre Tel: +33 35422106 Fax: +33 35413119

P. Coulon Station Météorologique de Marseille-Port 12 rue Sainte Cassien 13002 Marseille Tel: +33 91914651 Ext. 336

Germany

Henning Hesse, PMO Wetterwarte, An der neuen Schleuse Bremerhaven Tel: +49 47172220 Fax: +49 47176647

Jurgen Guhne, PMO Deutscher Wetterdienst Seewetteramt Bernhard Nocht-Strasse 76 20359 Hamburg Tel: 040 3190 8826

Greece

George E. Kassimidis, PMO Port Office, Piraeus Tel: +301 921116 Fax: +3019628952

Hong Kong

C. F. Wong, PMO Hong Kong Observatory Unit 2613, 26/F, Miramar Tower 14/F Ocean Centre 1 Kimberly Road Kowloon, Hong Kong Tel: +852 2926 3100 Fax: +852 2375 7555

Israel

Hani Arbel, PMO Haifa Port Tel: 972 4 8664427

Aharon Ofir, PMO Marine Department Ashdod Port Tel: 972 8 8524956

Japan

Headquarters Marine Met. Div., Marine Dept. Japan Meteorological Agency 1-34 Otemachi, Chiyoda-ku Tokyo, 100 Japan Fax: 03-3211-6908

Port Meteorological Officer Kobe Marine Observatory 14-1, Nakayamatedori-7-chome Chuo-ku, Kobe, 650 Japan Fax: 078-361-4472

Port Meteorological Officer Nagoya Local Meteorological Obs. 2-18, Hiyori-cho, Chikusa-ku Nagoya, 464 Japan Fax: 052-762-1242

Port Meteorological Officer Yokohama Local Met. Observatory 99 Yamate-cho, Naka-ku, Yokohama, 231 Japan Fax: 045-622-3520

Kenya

Ali J. Mafimbo, PMO PO Box 98512 Mombasa, Kenya Tel: +254 1125685 Fax: +254 11433440

Malaysia

NG Kim Lai Assistant Meteorological Officer Malaysian Meteorological Service Jalan Sultan, 46667 Petaling Selangor, Malaysia

Mauritius

Mr. S Ragoonaden Meteorological Services St. Paul Road, Vacoas, Mauritius Tel: +230 6861031 Fax: +230 6861033

Netherlands

John W. Schaap, PMO KNMI/PMO-Office Wilhelminalaan 10, PO Box 201 3730 AE De Bilt, Netherlands Tel: +3130 2206391 Fax: +3130 210849 E-Mail: schaap@knmi.nl

New Zealand

Julie Fletcher, MMO MetService New Zealand Ltd.



Meteorological Services

Continued from Page 96

P.O. Box 722 Wellington, New Zealand Tel: +644 4700789 Fax: +644 4700772

Norway

Tor Inge Mathiesen, PMO Norwegian Meteorological Institute Allegaten 70, N-5007 Bergen, Norway Tel: +475 55236600 Fax: +475 55236703

Poland

Jozef Kowalewski,PMO Institute of Meteorology and Water Mgt. Maritime Branch ul.Waszyngtona 42, 81-342 Gdynia Poland Tel: +4858 6205221 Fax: +4858 6207101 E-mail: kowalews@stratus/imgw.gdynia.pl

Saudi Arabia

Mahmud Rajkhan, PMO National Met. Environment Centre Eddah Tel:+ 9662 6834444 Ext. 325

Singapore

Edmund Lee Mun San, PMO Meteorological Service, PO Box 8 Singapore Changi Airport Singapore 9181 Tel: +65 5457198 Fax: +65 5457192

South Africa

C. Sydney Marais, PMO c/o Weather Office Capt Town International Airport 7525 Tel: + 27219340450 Ext. 213 Fax: +27219343296

Gus McKay, PMO Meteorological Office Durban International Airpot 4029 Tel: +2731422960 Fax: +2731426830

Sweden

Morgan Zinderland SMHI S-601 76 Norrköping, Sweden

Meteorological Services - Forecasts

Headquarters

Laura Cook Marine Weather Services Program Manager National Weather Service 1325 East-West Highway, Room 14126 Silver Spring, MD 20910 Tel: 301-713-1677 x. 126 Fax: 301-713-1598

Richard May Assistant Marine Weather Services Program Manager National Weather Service 1325 East-West Highway, Room 14124 Silver Spring, MD 20910 Tel: 301-713-1677 x. 127 Fax: 301-713-1598 E-Mail: richard.may@noaa.gov

U.S. NWS Offices

Atlantic & Eastern Pacific Offshore & High Seas

David Feit National Centers for Environmental Prediction Marine Prediction Center Washington, DC 20233 Tel: 301-763-8442 Fax: 301-763-8085

Tropics

Chris Burr National Centers for Environmental Prediction Tropical Prediction Center 11691 Southwest 17th Street Miami, FL 33165 Tel: 305-229-4433 Fax: 305-553-1264 E-Mail: burr@nhc.noaa.gov

Central Pacific High Seas

Hans Rosendal National Weather Service Forecast Office 2525 Correa Road, Suite 250 Honolulu, HI 96822-2219 Tel: 808-973-5280 Fax: 808-973-5281

Alaska High Seas

Dave Percy National Weather Service 6930 Sand Lake Road Anchorage, AK 99502-1845 Tel: 907-266-5106 Fax: 907-266-5188

Coastal Atlantic

Robert Marine National Weather Service Forecast Office P.O. Box 1208 Gray, ME 04039 Tel: 207-688-3216

Tom Fair National Weather Service Forecast Office 445 Myles Standish Blvd. Taunton, MA 02780 Tel: 508-823-1900

Ingrid Amberger National Weather Service Forecast Office 175 Brookhaven Avenue Building NWS #1 Upton, NY 11973 Tel: 516-924-0499 (0227)

James A. Eberwine National Weather Service Forecast Office Philadelphia

Continued from Page 97

732 Woodlane Road Mount Holly, NJ 08060 Tel: 609-261-6600 ext. 238

Dewey Walston National Weather Service Forecast Office 44087 Weather Service Road Sterling, VA 20166 Tel: 703-260-0107

Neil Stuart National Weather Service Office 10009 General Mahone Hwy. Wakefield, VA 23888-2742 Tel: 804-899-4200 ext. 231

John Elardo National Weather Service Office 53 Roberts Road Newport, NC 28570 Tel: 919-223-5737

Doug Hoehler National Weather Service Forecast Office 2015 Gardner Road Wilmington, NC 28405 Tel: 910-762-4289

John F. Townsend National Weather Service Office 5777 South Aviation Avenue Charleston, SC 29406-6162 Tel: 803-744-0303 ext. 6 (forecaster) 803-744-0303 ext. 2 (marine weather recording)

Andrew Shashy National Weather Service Forecast Office 13701 Fang Road Jacksonville, FL 32218 Tel: 904-741-5186

Randy Lascody National Weather Service Office 421 Croton Road Melbourne, FL 32935 Tel: 407-254-6083

Michael O'Brien National Weather Service Forecast Office 11691 Southwest 17 Street Miami, FL 33165-2149 Tel: 305-229-4525

Great Lakes

Daron Boyce, Senior Marine Forecaster National Weather Service Forecast Office



Meteorological Services

Hopkins International Airport Cleveland, OH 44135 Tel: 216-265-2370 Fax: 216-265-2371

Tom Paone National Weather Service Forecast Office 587 Aero Drive Buffalo, NY 14225 Tel: 716-565-0204 (M-F 7am-5pm)

Tracy Packingham National Weather Service Office 5027 Miller Trunk Hwy. Duluth, MN 55811-1442 Tel: 218-729-0651

Dave Guenther National Weather Service Office 112 Airport Drive S. Negaunee, MI 49866 Tel: 906-475-5782

Jim Skowronski and Jill Last National Weather Service Office 2485 S. Pointe Road Green Bay, WI 54313-5522 Tel: 414-494-5845

Thomas Zajdel National Weather Service Forecast Office Milwaukee N3533 Hardscrabble Road Dousman, WI 53118-9409 Tel: 414-297-3243 Fax: 414-965-4296

Amy Seely National Weather Service Forecast Office 333 West University Drive Romeoville, IL 60446 Tel: 815-834-0673

Peter Chan National Weather Service Office 4899 S. Complex Drive, S.E. Grand Rapids, MI 49512-4034 Tel: 616-956-7180 or 949-0643

Scott Rozanski National Weather Service Office 8800 Passenheim Hill Road Gaylord, MI 49735-9454 Tel: 517-731-3384

Bill Hosman National Weather Service Forecast Office 9200 White Lake Road White Lake, MI 48386-1126 Tel: 248-625-3309 Fax: 248-625-4834

Coastal Gulf of Mexico

Constantine Pashos National Weather Service Forecast Office 2090 Airport Road New Braunfels, TX 78130 Tel: 210-606-3600

Len Bucklin National Weather Service Forecast Office 62300 Airport Road Slidell, LA 70460-5243 Tel: 504-522-7330

Steve Pfaff, Marine Focal Point National Weather Service Forecast Office 300 Pinson Drive Corpus Christi, TX 78406 Tel: 512-289-0959 Fax: 512-289-7823

Jim Bafnall National Weather Service Office 500 Airport Blvd., #115 Lake Charles, LA 70607 Tel: 318-477-3422 Fax: 318-474-8705

Eric Esbensen National Weather Service Office 8400 Airport Blvd., Building 11 Mobile, AL 36608 Tel: 334-633-6443 Fax: 334-607-9773

Paul Yura/Mark Jackson National Weather Service Office 20 South Vermillion Brownsville, TX 78521

Robert Van Hoven National Weather Service Office Houston 1620 Gill Road Dickenson, TX 77539 Tel: 281-337-5074 Fax: 281-337-3798

Greg Mollere, Marine Focal Point National Weather Service Forecast Office 3300 Capital Circle SW, Suite 227 Tallahassee, FL 32310 Tel: 904-942-8999 Fax: 904-942-9396

Dan Sobien National Weather Service Office Tampa Bay 2525 14th Avenue SE Ruskin, FL 33570



Meteorological Services

Continued from Page 98

Tel: 813-645-2323 Fax: 813-641-2619

Scott Stripling, Marine Focal Point National Weather Service Office Carr. 190 #4000 Carolina, Puerto Rico 00979 Tel: 787-253-4586 Fax: 787-253-7802 Scott.Stripling@noaa.gov

Coastal Pacific

William D. Burton National Weather Service Forecast Office Bin C15700 7600 Sand Point Way NE Seattle, WA 98115 Tel: 206-526-6095 ext. 231 Fax: 206-526-6094

Stephen R. Starmer National Weather Service Forecast Office 5241 NE 122nd Avenue Portland, OR 97230-1089 Tel: 503-326 2340 ext. 231 Fax: 503-326-2598

National Weather Service Office 4003 Cirrus Drive Medford, OR 97504 Tel: 503-776-4303 Fax: 503-776-4344

Bill Forwood National Weather Service Office 300 Startare Drive Eureka, CA 95501 Tel: 707-443-5610 Fax: 707-443-6195

Jeff Kopps National Weather Service Forecast Office 21 Grace Hopper Avenue, Stop 5 Monterey, CA 93943-5505 Tel: 408-656-1717 Fax: 408-656-1747

John Henderson National Weather Service Forecast Office 520 North Elevar Street Oxnard, CA 93030 Tel: 805-988-6615 Fax: 805-988-6613 Mark Moede National Weather Service Office 11440 West Bernardo Ct., Suite 230 San Diego, CA 92127-1643 Tel: 619-675-8700 Fax: 619-675-8712

Andrew Brewington National Weather Service Forecast Office 6930 Sand Lake Road Anchorage, AK 95502-1845 tel: 907-266-5105

Dave Hefner National Weather Service Forecast Office Intl. Arctic Research Ctr. Bldg./UAF P.O. Box 757345 Fairbanks, AK 99701-6266 Tel: 907-458-3700 Fax: 907-450-3737

Robert Kanan National Weather Service Forecast Office 8500 Mendenhall Loop Road Juneau, AK 99801 Tel and Fax: 907-790-6827

Guam Tel: 011-671-632-1010J

_	

United States Government INFORMATION

Order Processing Code: * 5862 Credit card orders are welcome!

Fax your orders (202) 512-2250 Phone your orders (202) 512-1800

YES, plea	ase send subscriptions	s to:
	Mariners Weather L	og (MWL) at \$10.00 (\$12.50 foreign) per year (3 issues).
	y order is \$ hipping & handling and is subject to change.	For privacy protection, check the box below: Do not make my name available to other mailers
		Check method of payment:
Name or title Company name	(Please type or print) Room, floor, suite	Check payable to: Superintendent of Documents GPO Deposit Account
Street address City	/ / State Zip code+4	VISA MasterCard Discover
Daytime phone including		(expiration date)
Purchase order number		Authorizing signature 12/97

Mail to: Superintendent of Documents, PO Box 371954, Pittsburgh PA 15250-7954 Important: Please include this completed order form with your remittance. Thank you for your order!

U.S. Department of Commerce National Oceanic and Atmospheric Administration 1315 East-West Highway Distribution Unit

Silver Spring, MD 20910 Attn: Mariners Weather Log

Address Correction Requested OFFICIAL BUSINESS PENALTY FOR PRIVATE USE \$300 **Book Rate**

In this Issue:

Why Are the Tides So Predictable?	21
Marine Familiarization Float on Board the S/S ARCO FAIRBANKS	28
Northeast Pacific Cooperative Drifter Program	30
VOS Program Awards and Presentations Gallery	66